

Eastwood Town Centre Transport Management and Access Plan

Final Report

Prepared for



October 2008



Cardno Eppell Olsen Pty Ltd

ABN 82 095 614 154

www.eo.com.au

Sydney Office Level 3, 910 Pacific Highway Gordon NSW 2072 T (02) 9496 7700 F (02) 9499 3902

Wollongong Office 278 Keira Street Wollongong NSW 2500 T 1300 369 093 Brisbane Office Level 1, 9 Gardner Close Milton QLD 4064 T (07) 3310 2401 F (07) 3369 9722

Gold Coast Office Suite 2/20 Nerang Street Nerang Q 4211 T (07) 5502 1585 F (07) 5502 1586

Document Control

Eastwood TMAP Final Report

Version	Date	Author		Reviewer	
VEISIOII	Date	Name	Initials	Name Init	
Preliminary Draft	30 November 2007	Jason Scoufis / Clement Lim/Benny Chen JS/CL/BC		Anissa Levy	AL
Final Draft	17 April 2008	Jason Scoufis / Clement Lim/Benny Chen JS/CL/BC Ani		Anissa Levy	AL
Final Draft April 08	29 th April 2008	Jason Scoufis / Clement Lim/Benny Chen	JS/CL/BC	Anissa Levy	AL
Final Draft May 08	19 th May 2008	May 2008 Jason Scoufis / Lynsey McGarvey		Anissa Levy	AL
Final Report October 08	7 th October 2008	Jason Scoufis /		Anissa Levy	AL

Council Review (at Committee of the Whole)		
Version	Date	
Final Draft	06 May 2008	
Final Report	14 October 2008	

TABLE OF CONTENTS



Contents

Page Number

4 4 5
4 4 5
4 5
5
c
o
6
6
6
8
8
9
9
9
9
9
11 11
11
12
12
14
14
18
18
20
21
21
23
23
25
25
26
26
28
28 29
30
31
31



	8.6	Construction of the AM and PM peak Hour Prior Matrix	35
	8.7	Bus Routes	38
	8.8	Calibration of the Eastwood Transport Model	38
9.0	TRA	NSPORT & ROAD NETWORK SCENARIO TESTING	41
10.0	DES	CRIPTION OF MATRIX SCENARIOS IN SATURN	45
	10.1	Development Trips	46
	10.2	Assessing the Traffic Effects of Increased Public Transport Usage	50
		10.2.1 AM PEAK HOUR	50
		10.2.2 PM PEAK HOUR	50
44.0		Global Statistics	53
11.0		ION ASSESSMENT	54
		Option 1 – Bus Priority Measures	54
		Option 1a – Modified Bus Priority Measures	54
		Option 2 – Closure of The Avenue	67
		Option 3 – Extend Trelawney Street	67
		Option 4 – Hillview Lane Two-Way	67
		Option 5 – Right Turn from Trelawney Street	86
40.0		Option 6 – Left turn lane into West Parade	86
12.0		RA INTERSECTION ASSESSMENT	
13.0		ESTRIAN ACCESS AND MOBILITY PLAN Land Use Releases and Traffic Volume Growth	105
			105
		Existing Situation Constraints	105
		Opportunities	100
		Bike Plan	107
14.0		OURAGING PUBLIC TRANSPORT, CYCLING AND WALKING	.107
14.0		Way-Finding Signage	110
		End of Trip Facilities	110
		Local Bus Priority Measures	110
		Improve Passenger Facilities	111
		Walking and Cycling Networks	111
		Travel Behaviour Change Programs	112
		Bicycle User Groups	112
		Employee Travel Program/Green Travel Plans	113
		Car Pooling	113
		New Resident Transport Information Packages	114
		1 Car Sharing	115
15.0		INEERING ACTION PLAN	.116
16.0		OMMENDED TRAFFIC MANAGEMENT PLAN	
		Install Roundabout at Hillview Road/West Parade/Bus Interchange (T1)	117
		Direction Signposting to West Parade (T2)	117
		Conversion of Hillview Lane to two way traffic (T3)	117
		Dedicated Left Turn Lane along Rutledge Street for (a) Eastbound and (b)	
		bound traffic (at Trelawney Street) (T4)	118
		Roundabout at the intersection of Glen Street and Shaftsbury Road (T5)	118
17.0		OMMENDED PEDESTRIAN ACCESS AND MOBILITY PLAN	.120



	17.1	Implementation of a 40 km/hr speed limit in Core CBD area (P1)	120
	17.2	Raised Marked Footcrossings (P2)	121
		Pedestrian/Cycle Overpass (P3)	121
		Shared Zones (P4)	121
		Wayfinding Signposting Strategy (P5)	122
		Road widening of Laneways (P6)	122
18.0		OMMENDED PUBLIC TRANSPORT PLAN	124
		Bus Lane in West Parade (PT1)	124
		Bus Only Lane in Ball Avenue (PT2)	124
		Bus Only Lane in East Parade (PT3)	125
		Bus Shelters (PT4)	125
		Bicycle Priority Measures (PT5)	125
19.0		OMMENDED PARKING MANAGEMENT PLAN	
		Additional car parking with redevelopment of sites (PK1)	128
		Glen Street Car Park Time Limits (PK2)	128
		East Parade Time Limits (PK3)	128
		Parking Directional Signposting to Glen Street Car Park (PK4)	128
		Parking Directional Signposting to other major public and private ca	
		wood (PK5)	129
		Line Marking of on-street parking spaces within Eastwood Town Ce	
			129
	19.7	Motorcycle/Scooter Parking (PK7)	129
Apper	ndices		
Append	A vik	Crash Data	A1-A12
Append		Saturn Modelling Background Data	B1-B11
Append		SIDRA Outputs	C1-C14
Append		Engineering Action Plan	D1-D2
Append	ט אוג	Engineering Action Flan	D1-D2
List of	f Table	<u>es</u>	
Table 3	.1:	Total number of recorded crashes 2003 to 2005	6
Table 3		Severity of Crashes	6
Table 3	.3:	Summary of Pedestrian Accidents	8
Table 3	.4:	Summary of Cyclist Accidents	8
Table 4	.1:	Off-street Parking Supply	16
Table 4	.2:	On-street Parking Supply	16
Table 4	.3:	Summary of Parking Supply	17
Table 7	.1:	Level of Service Criteria for Intersections	21
Table 7	.2:	Existing Intersection Performance	22
Table 7	.3:	Cordon Points	24
Table 7	.4:	Through Traffic AM Peak	24
Table 7	.5:	Through Traffic PM Peak	25



Eastwood TMAP Final Report

Table 7.6:	Parking Occupancy Combined	28
Table 7.7:	Available Parking	29
Table 8.1:	Number Plate Matching Survey	36
Table 8.2:	AM and PM peak Hour Trip Totals	37
Table 10.1:	AM Trip Numbers	46
Table 10.2:	PM Trip Numbers	46
Table 10.3:	Future Land use change	47
Table 10.4:	Scenario 1	49
Table 10.5:	Scenario 2	49
Table 10.6:	Global Statistics	53
Table 12.1:	Intersection Performance with 2027_Base Volumes	104
List of Figure	res_	
Figure 1	Study Area	2
Figure 2	Location of Crashes	7
Figure 3	Traffic & Pedestrian Management	10
Figure 4	Bus Movements	13
Figure 5	Parking Management	15
Figure 6	AM and PM weekday intersection counts	19
Figure 7	Parking Occupancy Survey	27
Figure 8	Saturn Network Model & Land Use Zones	32,39,40,43,44,48
Figure 9	2007 and 2027 Saturn base network plots	51,52
Figure 10	Option 1 Saturn Network Plots	55,56,57,58,59,60
Figure 11	Option 1A Saturn network Plots	61,62,63,64,65,66
Figure 12	Option 2 Saturn Network Plots	68,69,70,71,72,73
Figure 13	Option 3 Saturn Network Plots	74,75,76,77,78,79
Figure 14	Option 4 Saturn Network Plots	80,81,82,83,84,85
Figure 15	Option 5 Saturn Network Plots	87,88,89,90,91,92
Figure 16	Option 6 Saturn Network Plots	93,94,95,96,97,98
Figure 17	Option treatments	99,100
Figure 18	Recommended Traffic Management Plan	119
Figure 19	Recommended Pedestrian Access and Mobility Plan	123
Figure 20	Recommended Public Transport Plan	127
Figure 21	Recommended Parking Management Plan	130





EXECUTIVE SUMMARY

Introduction

Cardno Eppell Olsen was commissioned by the City of Ryde in May 2007 to undertake a Transport Management and Access Plan (TMAP) for Eastwood Town Centre.

The scope of work for this study requires the preparation of the following for the Eastwood Town Centre area:

- Preparation of a Traffic Management Plan to identify how best to support development and growth over the next 20 years taking into consideration key developments in the area:
- Preparation of a Parking Management Plan;
- Preparation of an Access Plan that takes into consideration existing pedestrian linkages and gives advice of new linkages (if required) to enhance pedestrian movements and reduce potential pedestrian clustering in the Town Centre;
- Ensure that new infrastructure (if required) adequately supports potential growth;
- Promote economically, environmentally and socially sustainable growth;
- Encourage alternative forms of transport (walking, cycling, public transport); and
- Link with the Ryde Integrated Transport and Land Use Strategy.

Existing Traffic Conditions

Analysis using SIDRA Intersection Analysis software showed that the intersections within the Town Centre are operating at a satisfactory Level of Service under existing control and traffic with the exception of the intersection of Rutledge Street/West Parade Ramp which has excessive delays for left turning vehicles leaving the town centre from the ramp turning into Rutledge Street heading eastbound and vehicles heading southbound on Blaxland Road at Balaclava Road making left turns and straight through which are exhibiting excessive delays in both the AM and PM peaks.

Existing Parking Conditions

A parking inventory was carried in July 2007 of on-street and off-street parking spaces within the Eastwood Town Centre in the area bounded by Rutledge Street, Shaftsbury Road, Wingate Avenue, Balaclava Road and Blaxland Road. The inventory detailed the location, time restriction and capacity of on and off-street parking areas available for public parking (both public and private parking).



A total of 957 off-street parking spaces are provided, with a further 902 on-street spaces in the CBD. In total, 1859 spaces were detailed. A parking occupancy survey was undertaken with the results as detailed below:

- High occupancy rate during peak hours at the off-street car parks at Woolworths (87%), Glen Street (86%), Rowe Street (94%) and Railway Parade (south) (100%) car parks with limited opportunities to find parking in these locations;
- All off-street parking areas have occupancy rates of greater than 50%.
- Most on-street surveyed locations have high parking occupancy during peak hours;
- Due to unrestricted parking limits, the road sections along Wingate Avenue (100%)
 First Avenue (100%) and Clive Road (97%) exhibit full occupancy; and
- High occupancy rates in the on-street road sections of Ethel Street (94%), Hillview Lane 94%), and Lakeside Road (86%).

Existing Pedestrian and Cycling Conditions

The major constraint to walking and cycling within Eastwood town centre is the rail line which travels through the area. The rail line separates east from west and provides limited crossing opportunities. Existing crossing opportunities (i.e. underpasses) are unattractive and poor in terms of safety and security. Some overlooking surveillance is provided on the northern underpass on the eastern side of the rail line. This surveillance is provided from the train station platforms and a small café outdoor eating area overlooking the underpass.

On the western side of the rail line, there is a much stronger focus on traffic movements rather than pedestrians and cyclists. The location of major roads carrying through traffic on this side of town creates this traffic dominance.

Other constraints identified for pedestrians and cyclists in Eastwood Town Centre are described below:

- Currently, both sides of the town centre present less active frontages to the train station. Key activity areas are located away from the train station;
- There are steep grades on some streets on the eastern side of the town centre which can be a barrier to some pedestrians and cyclists;
- There are high traffic volumes in key pedestrian activity areas on the western side of the town centre, which creates some conflict;
- The eastern side of the town centre is characterised by long blocks. This creates a less accessible and convenient walking environment;
- There is currently no clear visual connection between the eastern and western town centre precincts;
- Streets on the eastern side of the town centre are typically wide, making it difficult for pedestrians to safely and conveniently cross; and
- Traffic domination on streets surrounding the town centre does not encourage pedestrian and cycle access from surrounding residential areas.



Existing Public Transport Conditions

Eastwood is located within Contract Region 7, which extends from Chatswood west to Parramatta. State Transit operates the vast majority of bus services within this region, and all routes that serve Eastwood. Currently, ten routes operate either to or through Eastwood Town Centre.

Eastwood Railway Station is located on the Northern Line, 21km from Sydney Terminal. It is currently served by both suburban and interurban services. Suburban service frequency is generally half-hourly throughout the day, with additional services in both directions during peak periods. Generally every second interurban service stops at Eastwood, with the other interurban services stopping at Epping.

Eastwood is a major interchange between bus and rail services, particularly for Macquarie University students.

Assessment of Future Transport Conditions

In order to assess future substantial land use changes and road network options the Eastwood Transport Model (ETM) has been created using the SATURN modelling program.

A total of six road network changes have been assessed to determine whether they provide an improvement to the overall performance of the road network and also what local impact they have on intersection performance. The year 2027 has been assessed with the following options and land use assumptions as provided by Council:

- **OPTION 1:** Bus Priority Measures along both sides of Eastwood Station taking into consideration existing and future bus routes planned for the area including:
 - o converting the West Parade southbound ramp between West Parade and Rutledge Street to bus only;
 - o introducing an eastbound bus lane in Ball Avenue at Blaxland Road intersection; and
 - installing a southbound bus lane in Railway Parade at First Avenue and introducing a b-phase at the intersection;
- A modified bus priority road network was modelled (OPTION 1a) which included a bus
 only section of the West Parade ramp between the Eastwood Shopping Centre access
 and Rutledge Street, thus allowing all movements into and out of the Shopping centre
 access with the exception of the right turn out of the centre into west Parade;
- **OPTION 2:** Closure of The Avenue from Rowe Street to Progress Avenue and The Avenue to Trelawney Street to facilitate the extension of the Pedestrian Mall;
- OPTION 3: Extend Trelawney Street to Hillview Lane and Council's Glen Street Car Park:



- OPTION 4: Widen Hillview Lane to allow two-way traffic flow between Shaftsbury Road and West Parade;
- OPTION 5: Provision of Right Turn Lane at the intersection of Trelawney Street and Rutledge Street for northbound vehicles wishing to head eastbound; and
- OPTION 6: Provision of Left Turn from Rutledge Street onto off-ramp to West Parade for southbound vehicles along Rutledge Street.

The State Plan, A New Direction for NSW is about shaping the State's future. The Plan sets out clear targets for improved outcomes and service.

Every day in NSW almost two million passenger trips are taken on public transport. The people who use public transport expect a reliable, high quality and safe service. By providing a quality service and increased capacity, public transport will be able to attract an increasing share of journeys.

The target as set out in The State Plan is to increase the share of commuter trips made by public transport to and from the Sydney CBD during peak hours from 72% to 75% by 2016 and to increase the proportion of total journeys to work by public transport in the Sydney metropolitan region from 20%-22% to 25%. Given these targets we have assessed each of the above options under two public transport scenarios detailed below:

- Scenario 1 assumes a 20% discount on anticipated traffic volumes due to public transport; and
- **Scenario 2** assumes a 0% discount on anticipated traffic volumes due to public transport.

Periodic (five yearly) reviews of public transport mode splits will be undertaken to track progress against the existing mode split, provided by State Transit Authority (STA) and Railcorp trip counters. Should these reviews identify under-achievement of public transport mode split (i.e. a reduction as compared to previously measured levels), a "Contingency Plan" will be put into a place which includes the following actions:

- Lobby STA to review bus priority measures to and from Eastwood and to introduce new / additional improvements; and
- Lobby Railcorp to review the capacity of the rail service with the intention of increasing service capacity in peak periods.

ENGINEERING ACTION PLAN

An Engineering Action Plan has been developed to detail devices and engineering improvements for upgrading vehicular traffic, pedestrian access, cycling and road safety, in order to cater for the existing, 5 year, 10 year and 20 year horizon. The Engineering Action Plan is split into traffic management, pedestrian access, parking and public transport. The proposed works are listed below and detailed in the TMAP report:



Recommended Traffic Management Plan

- Installation of Roundabout at Hillview Road/West Parade/Bus Interchange (T1) to assist vehicle movements when the Rail/Bus Interchange at Eastwood is upgraded, with measures identified in the Eastwood Interchange Scoping Study;
- 2. Direction Signposting to West Parade (T2);
- 3. Conversion of Hillview Lane to two way traffic over time as development occurs (requires planning control changes) (T3);
- 4. Dedicated Left Turn Lane along Rutledge Street for (a) Eastbound and (b) westbound traffic (at Trelawney Street) (T4); and
- 5. Roundabout at the intersection of Glen Street and Shaftsbury Road (T5).

Recommended Pedestrian Access and Mobility Plan

- 1. Implementation of a 40 km/hr speed limit in Core CBD area (P1);
- 2. Raised Marked Foot-crossings at six (6) locations including The Avenue, Lakeside Road West Parade and railway Parade (P2);
- 3. Pedestrian/Cycle Overpass across rail corridor (P3);
- 4. Shared Zones at Hillview Lane and Coolgun Lane (P4);
- 5. Way-finding Signposting Strategy (P5); and
- 6. Road widening of Laneways (Hillview Lane and Coolgun Lane) (P6).

Recommended Public Transport Plan

- 1. Bus Lane in West Parade (PT1);
- 2. Bus Lane in Ball Avenue (PT2);
- 3. Bus Lane in East Parade (PT3);
- 4. Bus Shelters at eight locations (8) locations along Rutledge Street, First Avenue, Railway Parade and Ball Avenue (PT4); and
- 5. Bicycle Priority Measures (PT5)

Recommended Parking Management Plan

- 1. Additional carparking with redevelopment of sites (PK1);
- 2. Glen Street Car Park Time Limits (PK2);
- 3. East Parade Time Limits (PK3);
- 4. Directional signposting to Glen Street Car Park (PK4);
- 5. Directional signposting to other major public and private car parks in Eastwood (PK5);
- 6. Line Marking of on-street parking spaces within Eastwood Town Centre (PK6); and
- 7. Motorcycle/Scooter Parking (PK7).



INTRODUCTION & BACKGROUND

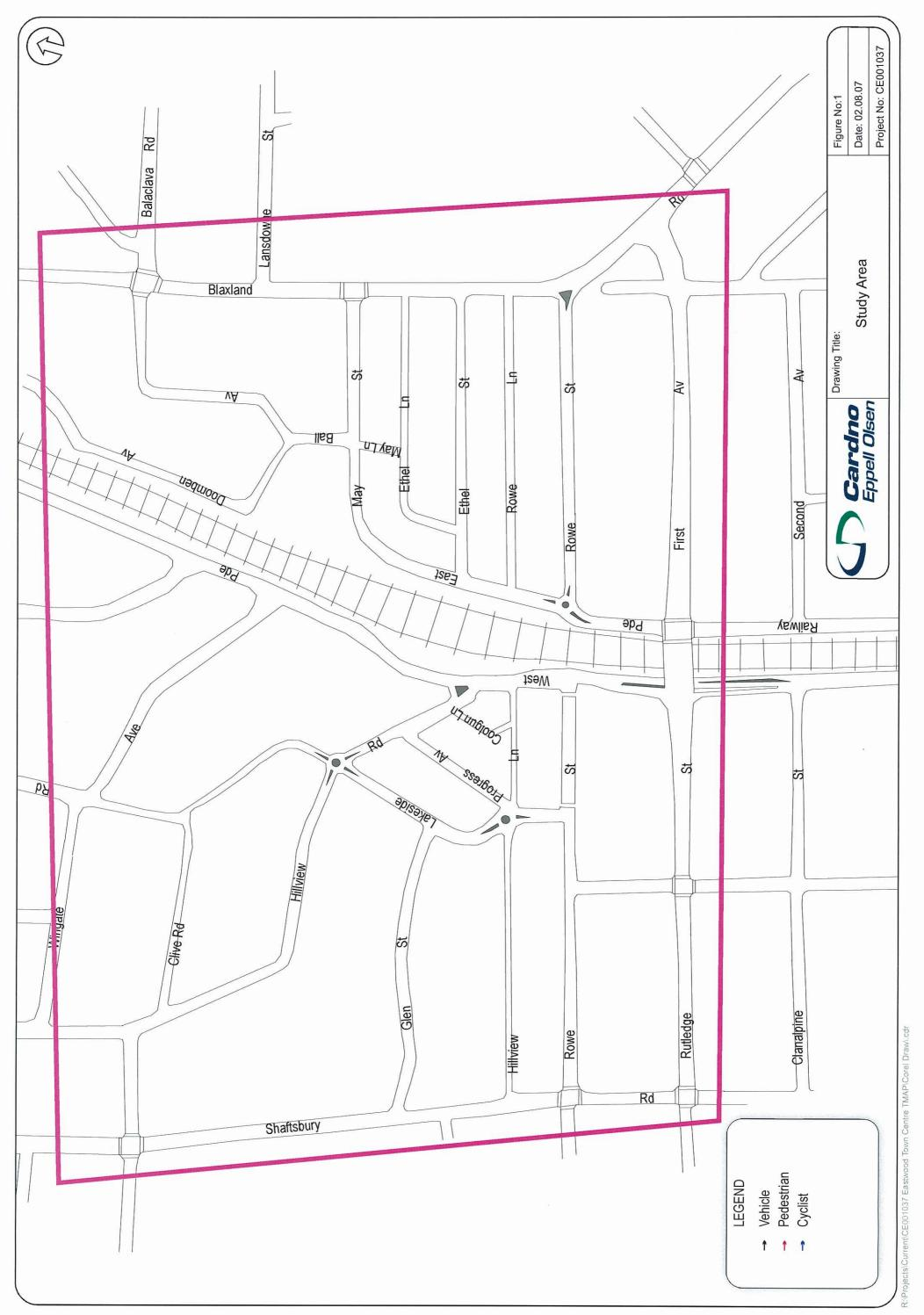


1.0 INTRODUCTION

Cardno Eppell Olsen was commissioned by City of Ryde in May 2007 to undertake a Transport Management and Access Plan (TMAP) for Eastwood Town Centre.

The scope of work for this study requires the preparation of the following for the Eastwood Town Centre area as illustrated in **Figure 1** as follows:

- Preparation of a Traffic Management Plan to identify how best to support development and growth over the next 20 years taking into consideration key developments in the area;
- Preparation of a Parking Management Plan;
- Preparation of an Access Plan that takes into consideration existing pedestrian linkages and gives advice of new linkages (if required) to enhance pedestrian movements and reduce potential pedestrian clustering in the Town Centre;
- Ensure that new infrastructure (if required) adequately supports potential growth;
- Promote economically, environmentally and socially sustainable growth;
- Encourage alternative forms of transport (walking, cycling, public transport); and
- Link with the Draft Ryde Integrated Transport and Land Use Strategy.





2.0 REVIEW OF BACKGROUND REPORTS

There are a large number of studies that have been undertaken in recent years which are relevant to this study. The following are of particular relevance, and these have been reviewed to understand strategic context and background to future plans:

- NSW Department of Planning, City of Cities: Metropolitan Strategy 2006;
- Draft Ryde Integrated Transport and Land Use Strategy (March 2007);
- Draft 2006 Eastwood Master Plan Review;
- DCP 2006:
- Ryde Bicycle Strategy and Master Plan 2007;
- LEP 110 Eastwood Urban Village;
- Letter from Railcorp regarding the possibility of a pedestrian overbridge across Eastwood Station; and
- Blaxland Road-Lane Cove Road, Ryde to Bridge Street, Epping Route Development Study –TTPA May 1994

The main findings of these reports are detailed below.

2.1 Draft Ryde Integrated Transport and Land Use Strategy (March 2007)

Ref. No.	Year/month	Author	Report
1	March 2007	PBAI	Centre Report for Eastwood

The report details the following constraints and opportunities;

Constraints

- The introduction of express trains may soon be limited with introduction of the new rail line /timetable:
- Flooding limits potential for redevelopment of Town Centre and closes train station due to flooding of pedestrian subway and ticketing area;
- Current road network is disjointed and there is local traffic congestion; and
- High demand for limited car parking spaces for both commuter and commercial parking.

Opportunities

- Development of a new pedestrian and cycle overpass over the railway line;
- Improve pedestrian amenity and connectivity and improve walkability of the Town Centre and links between station and parks;
- Potential for development of dormitory area for Macquarie Park with new rail line;
- Potential for improved pedestrian linkages with Brickpit and Mobbs Lane developments in Parramatta Council Local Government Area;
- Encourage the growth of the centre to cater for new residents;
- Improved public transport information and facilities; and
- Improved vehicular access and management.



The report provided recommended actions for Eastwood relating to;

- Public transport, Community transport, Personal transport and Taxis Action;
- · Walking and Cycling;
- · Road Management; and
- Integrated Land Use Planning/Car Parking Actions.

2.2 Draft Eastwood Master Plan Review

Ref. No.	Year/month	Author	Report
2	February 2007	Ryde Council	Draft 2006 Master Plan review

In 2001 Ryde Council adopted the Eastwood Commercial Centre Planning Study and Master Plan. The Plan was then reviewed in 2006 to ensure synchronisation between the Plan, the Development Control Plan, Local Environmental Plan 110, the Metropolitan Strategy, and State Environmental Planning Policy No. 65.

The report delivered to Council at a meeting on 20 February 2007 resulted in the following resolutions related to traffic, access and mobility:

- Further discussion of the Action Plan for the Master Plan Review be deferred to a proposed workshop;
- That the General Manager write to State Rail advising of the community support for a pedestrian footbridge over the rail line at Eastwood;
- That the preparation of a Traffic Management Plan (this report) be endorsed; and
- That Glen Street Carpark be redeveloped and the subject of a design competition.

2.3 Ryde Local Environmental Plan No. 110 – Eastwood Urban Village

Ref. No.	Year/month	Author	Report
6	July 2003	Ryde Council	Ryde Local Environmental Plan No. 110 – Eastwood Urban Village

The Ryde Local Environmental Plan No. 110 was gazetted on 18 July 2003 and covers the Eastwood and West Ryde Urban Villages.

The Plan aims to promote the accessibility of each urban village through:

- The enhancement of pedestrian safety and amenity;
- Improved pedestrian links within the village;
- The management of traffic speed and flow through the village; and
- The encouragement of public transport and alternatives to private vehicles.



The Plan also requires that:

- Development is to promote the reduction of motor vehicle dependency and actively encourage the use of public transport, walking and cycling;
- An accessible environment for people with disabilities and mobility difficulties is to be created to ensure access equality;
- The intensity of development is to be in accordance with the capacity of existing and proposed public transport and road systems;
- Parking provision is to acknowledge accessibility by foot, bicycle and public transport.

2.4 Letter from Railcorp

Ref. No.	Year/month	Author	Report
7	April 2007	RailCorp	Draft 2006 Master Plan review -cycle and pedestrian bridge
,	April 2007	KallColp	over railway line

The letter details that there are two reasons Council is seeking the new bridge;

- To provide an alternate means of access to the station during periods of flooding around the existing access station subway; and
- To improve local connectivity within the Eastwood Town Centre.

Railcorp advise that Easy Access is currently being constructed at Eastwood Station. The project includes 3 new lifts, accessible toilet, improved CCTV coverage and lighting and other passenger safety measures. This work includes improvements to drainage.

The letter advises that in light of the above, they do not support an alternative access to the station, but support the construction of a pedestrian and cycle bridge over the railway corridor.



EXISTING SITUATION



3.0 ACCIDENT DATA

Three years of reported accident data were provided by Council and reviewed for the years 2003 to 2005 (refer to **Appendix A**).

3.1 Number of Crashes

Overall a total of 169 crashes were reported within the study area. *Table 3.1* shows the number of crashes each year. The figures show that the number of crashes is consistent each year with the exception of 2003.

Table 3.1: Total number of recorded crashes 2003 to 2005

Year	2003	2004	2005	Total
Crashes within study area	44	62	63	169

3.2 Severity of Crashes

Table 3.2 shows the severity of crashes reported. The main finding is that no fatal crashes have occurred and 34% of all crashes have resulted in injury.

Table 3.2: Severity of Crashes

Severity of Crash	Fatal	Injury Crash	Tow away	Total
Number within Study Area	0	57	112	169

3.3 Crash Locations

Figure 2 shows the locations of all reported crashes within the study area. It is apparent that most accidents (approximately 85%) occur on the State Road network at intersections on Blaxland Road, First Avenue, Rutledge Street and Shaftsbury Road.

Accident clusters occur at the following locations:

- Blaxland Road / Balaclava Road intersection with a total of 33 accidents, predominant by vehicles turning right to Balaclava Road, causing conflicts with southbound through vehicles on Blaxland Road (R.U.M Code: 21);
- First Ave / East Parade intersection with a total of 25 accidents, predominant by right turning vehicles colliding with through vehicles (R.U.M Code: 21) travelling in opposite directions. Most of the crashes involved eastbound and westbound vehicles; and
- Rutledge Street / Shaftsbury Road intersection recorded a total of 12 accidents. Similar to intersections mentioned above, the accidents involved are dominated by right turning vehicles and through vehicles in opposite directions travelling eastbound and westbound. (R.U.M Code: 21).

6



3.4 Pedestrian Crashes

A total of 10 accidents have occurred involving pedestrians during the three year study period. Each of these accidents has resulted in injury, however none have been fatal. The accidents are summarised in *Table 3.3*.

Table 3.3: Summary of Pedestrian Accidents

Year	Time	Weather	Accident Location	RUM Code	Severity	Age of Pedestrian	Sex of Pedestrian
2003	9:35am	Fine	First Ave East of East Pde	0	Injury	84	М
2004	7:10pm	Rain	Ball Ave at May St	0	Injury	22	F
2004	7:30pm	Fine	Blaxland Rd North of Ethel St	0	Injury	17	F
2004	4:40pm	Fine	First Ave East of East Pde	0	Injury	8	М
2005	6:47pm	Fine	Ethel St at Railway Pde	2	Injury	30	М
2005	2:30pm	Fine	First Ave at East Pde	0	Injury	-	F
2005	11:59am	Fine	Hillview Ln 250 m East of Shaftsbury Rd	0	Injury	76	F
2005	5:40pm	Overcast	Progress Ave 100m South of Hillview Rd	3	Injury	28	F
2005	6:15pm	Fine	Railway Pde 20m North of Rowe	0	Injury	25	М
2005	1:20pm	Fine	Wingate Ave 50m East of Lakeside	2	Injury	82	F

3.5 Cyclist Crashes

Records have also shown that only 2 accidents involving pedal cyclists occurred during the period 2003 – 2005. The accidents are summarised in *Table 3.4* below.

Table 3.4: Summary of Cyclist Accidents

Year	Time	Weather	Accident Location	RUM Code	Severit y	Age of Cyclist	Sex of Cyclist
2005	11:20am	Fine	First Ave at East Pde	21	Injury	67	М
2005	6:15pm	Fine	Ball Ave at Doomben Ave	13	Injury	29	F

8



4.0 SITE INSPECTIONS AND INVENTORIES

4.1 Traffic Management

An inventory of existing traffic management was carried out in July 2007. The main features of the traffic management within the study area are discussed in this section and are summarised in **Figure 3**.

4.1.1 Traffic Signals

There are 6 signalised intersections within the study area and they are listed below:

- Shaftsbury Road / Rowe Street;
- Shaftsbury Road / Rutledge Street;
- Trelawney Street / Rutledge Street;
- Rutledge Street / East Parade / First Avenue;
- Blaxland Road / Balaclava Road;
- Blaxland Road / May Street; and
- Blaxland Road / First Avenue.

4.1.2 Roundabouts

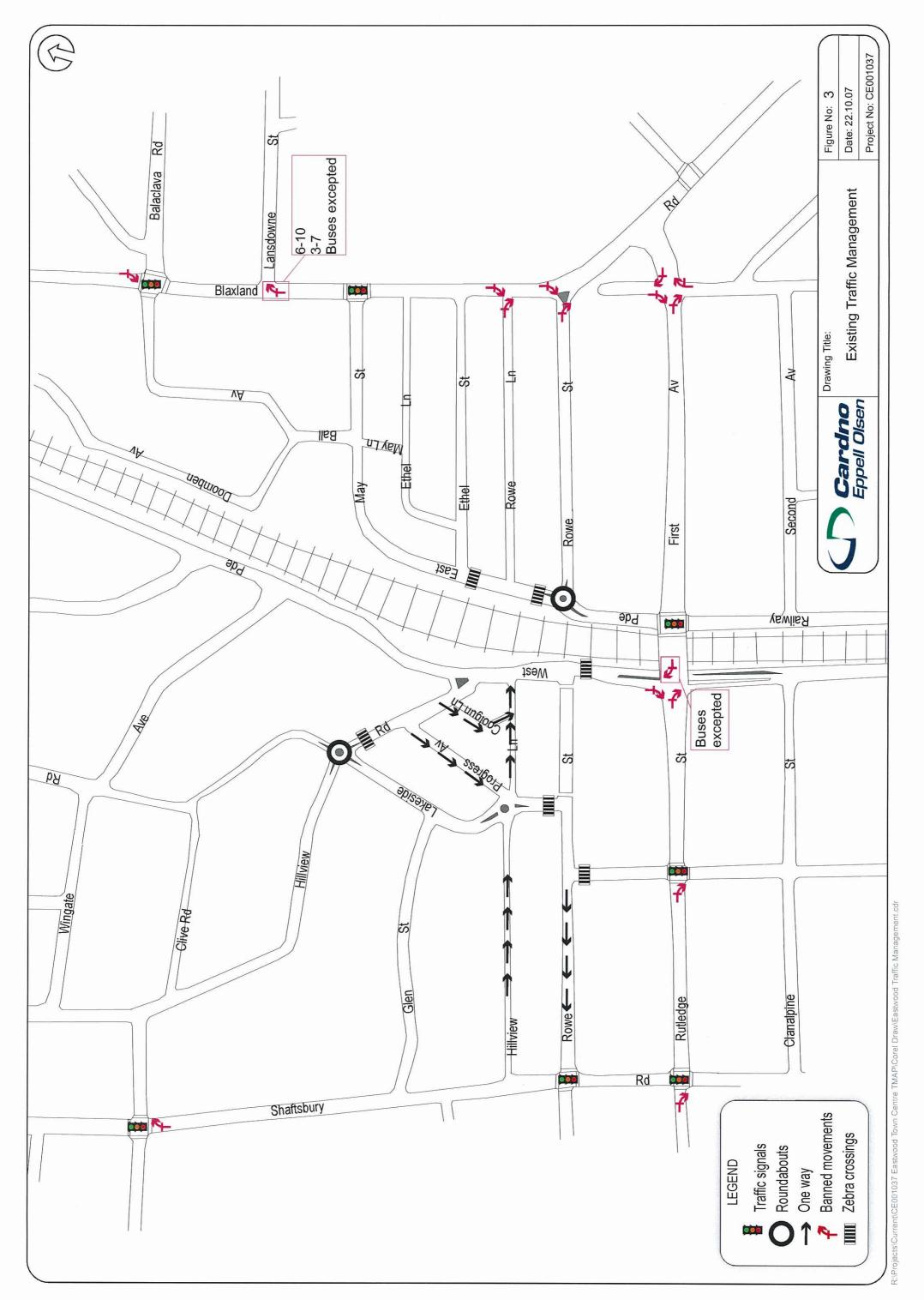
Roundabouts are utilised as traffic controls at the following intersections:

- Hillview Road / Lakeside Road; and
- Railway Parade / Rowe Street.

4.1.3 Priority Control

The other intersections within the study area are priority-controlled and the locations are:

- Shaftsbury Road / Glen Street;
- Trelawney Street / Rowe Street;
- Lakeside Road / Glen Street;
- West Parade / Hillview Road;
- West Parade / Hillview Lane;
- Rutledge Street / West Parade Ramps;
- Clanalpine Street / West Parade;
- Railway Parade / Rowe Lane;
- Blaxland Road / Rowe Lane;
- West Parade / Wingate Avenue;
- Blaxland Road / Rowe Street; and
- May Street / Ball Avenue.





4.1.4 Other Traffic Control Features

Other salient traffic conditions and features relevant to this study are as follows:

- Pedestrian Mall in Rowe Street between West Parade and The Avenue;
- Rowe Street is one-way westbound between Trelawney Street and Shaftsbury Avenue:
- Hillview Lane is a one-way eastbound between The Avenue and the access to the council car park;
- Only left turning movements are permitted at the ramps at Rutledge Street;
- Right turning movements are banned from Rutledge St (eastern approach) except right turning northbound buses into West Parade; and
- Right turns for eastbound traffic on Rutledge Street are banned at Shaftsbury Road and Trelawney Street Banned movements include southbound traffic movements from Rowe Street and Rowe Lane (western approach) and westbound traffic movements from Blaxland (northern approach).

4.1.5 Pedestrian Facilities

Marked Pedestrian Crossings are provided at the following locations:

- Trelawney Street at the intersection of Rowe Street;
- The Avenue at the intersection of Rowe Street;
- Progress Avenue at the intersection of Lakeside Road;
- Progress Avenue at the intersection of Hillview Road;
- Hillview Road south of Progress Avenue;
- Lakeside Road south of Glen Street:
- Hillview Road south of Lakeside Road;
- Railway Parade south of Ethel Street;
- · Railway Parade north of Rowe Street;
- West Parade near Eastwood Plaza (Rowe Street); and
- At Eastwood interchange on West Parade.

4.1.6 Speed Limits

40 km/hr School Zones are provided in Hillview Road between Clive Road and Lakeside Road.

All roads are signposted 50 km/hr with the exception of the following roads which are signposted 60 km/hr:

- Blaxland Road;
- First Avenue; and
- Rutledge Street.



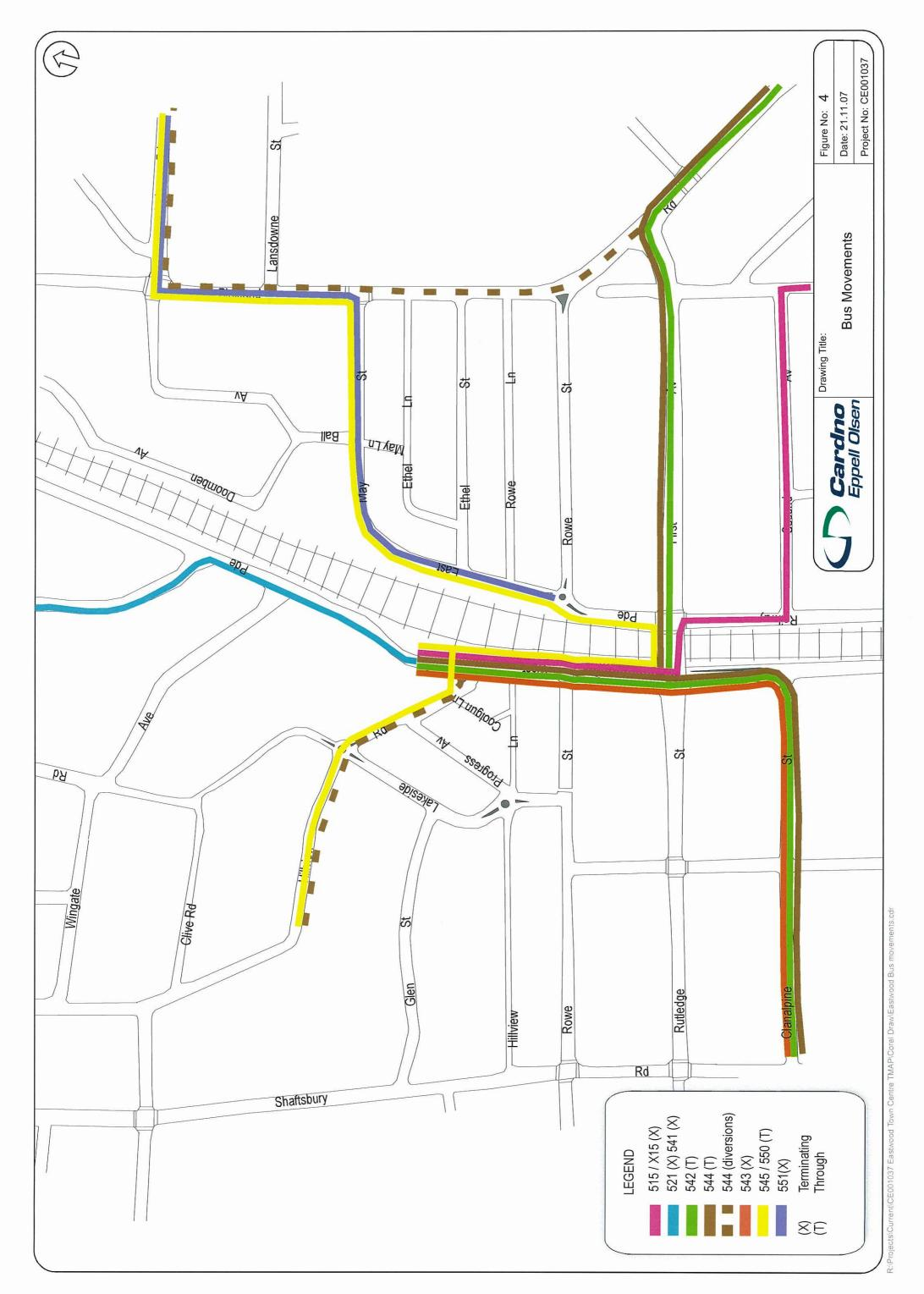
4.2 Public Transport Inventory

4.2.1 Buses

Eastwood is located within Contract Region 7, which extends from Chatswood west to Parramatta. State Transit operates the vast majority of bus services within this region, and all routes that serve Eastwood.

Currently, ten routes operate either to or through Eastwood Town Centre. These are summarised below and their routes through the Town Centre illustrated in **Figure 4**.

- Route 515/X15 a daily daytime service between Eastwood, Ryde and the City. Service frequency is typically half-hourly, with westbound afternoon peak period services replaced by Route X15, which runs express from the City to Lyons Road, Drummoyne;
- Route 521 a Monday to Saturday daytime service between Eastwood, Rydalmere and Parramatta. Service frequency is hourly at best;
- Route 541 a Monday to Saturday daytime service between Eastwood and Epping.
 Service frequency is hourly, with an increase to 40 minutes during peak periods;
- Route 542 a Monday to Friday part-time service between Auburn, Ermington, Eastwood and Small Roads. Service frequency is irregular, with three westbound services operating during the morning peak and three eastbound services operating during the afternoon peak;
- Route 543 a Monday to Friday part-time service between West Ryde, Denistone West and Eastwood. Only one service in each direction is provided during the morning peak;
- Route 544 a Monday to Saturday daytime service between Auburn and Ermington, with selected trips extending via Eastwood to Macquarie Shopping Centre. Service frequency through Eastwood is hourly, with additional services during peak periods;
- Route 545 a full time cross regional service between Chatswood, Macquarie Park, Eastwood and Parramatta. Service frequency is a minimum of fifteen minutes throughout the day, with additional services during peak periods. This route is the most heavily patronised route through Eastwood, conveying large numbers of Macquarie University students between the university and railway station;
- Route 550 a weekday part time service between Chatswood, Macquarie Park, Eastwood and Parramatta. Service frequency is irregular, with five westbound trips operating during the afternoon peak and one eastbound trip during the morning peak; and
- Route 551 a weekday peak period service between Eastwood and Marsfield. Three services operate to Eastwood in the morning peak period and two services operate to Marsfield during the afternoon period.





The major piece of bus infrastructure in Eastwood is the bus interchange, located on the west side of the railway station adjacent to West Parade. The interchange is the terminal point for all terminating bus services, with the exception of Route 551, and is also served by all through bus services.

Congestion through Eastwood Town Centre during peak periods affects the speed and reliability of bus services. Known congested locations include the intersection of Blaxland Road/Balaclava Road, along West Parade, and exiting the bus interchange. During peak periods there is considerable competition for road space between different buses at the bus interchange, with conflicts between through services, terminating services and buses laying over. Routes 521 and 541 actually leave from the western side of West Parade to assist in easing this congestion. The popularity of route 545 services has often resulted in State Transit running up to four buses on the one service in order to cope with demand. This creates additional pressures on road space within the interchange and on the priority-controlled exit from the interchange.

4.2.2 Trains

Eastwood Railway Station is located on the Northern Line, 21km from Sydney Terminal. It is currently served by both suburban and interurban services. Suburban service frequency is generally half-hourly throughout the day, with additional services in both directions during peak periods. Generally every second interurban service stops at Eastwood, with the other interurban services stopping at Epping.

Eastwood is a major interchange between bus and rail services, particularly for Macquarie University students. This role may be reduced with the construction of the Epping to Chatswood railway line, which will provide a faster journey between Macquarie University and the Northern rail line. With the opening of the new line in 2008, it is also likely that interurban services will no longer stop at Eastwood, as has been advised by TIDC.

4.3 Parking Inventory

A parking inventory was carried in July 2007 of on-street and off-street parking spaces within the Eastwood Town Centre in the area bounded by Rutledge Street, Shaftsbury Road, Wingate Avenue, Balaclava Road and Blaxland Road. **Figure 5** details the location, time restriction and capacity of on-street and off-street parking areas available for public parking (both public and private parking).

A total of 957 off-street parking spaces are provided, with a further 902 on-street spaces in the CBD. In total, 1859 spaces were detailed.

Table 4.1 details off-street parking supply whilst **Table 4.2** details on-street parking supply. The full summary of parking including short term and long term is illustrated in **Table 4.3**.

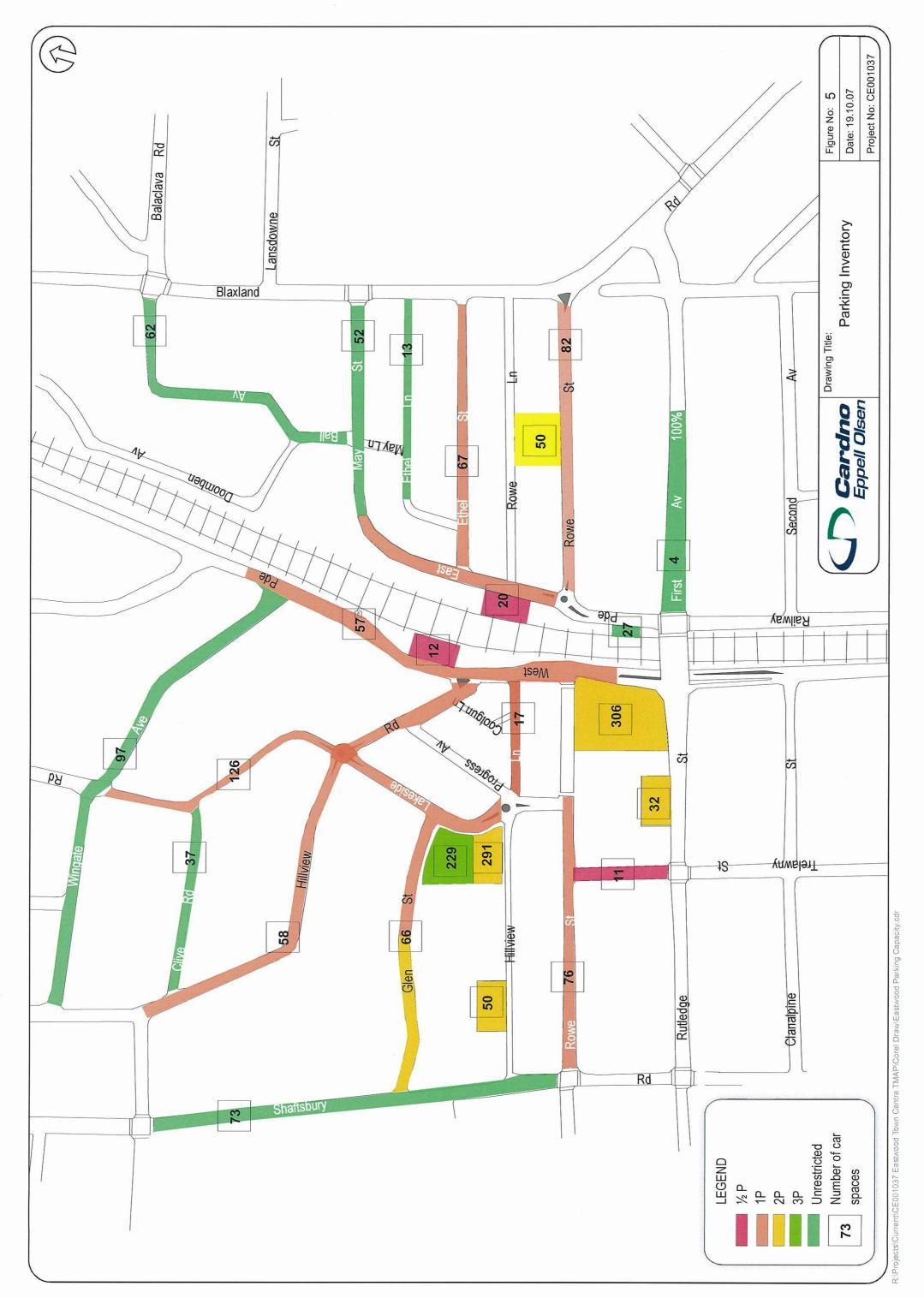




Table 4.1: Off-street Parking Supply

Location	Capacity	Parking Limits	Comments
Rowe St	50	Short Term	
Railway Pde (N)	20	Short Term	
Railway Pde (S)	27	Short Term	
Railway Station	12	Short Term	Additional 5 spaces for staffs
Woolworths	306	Long Term	2 illegal parking at ramp at survey time
Rutledge St (Fruit Market)	32	Short Term	
Glen St (nr Retrovision)	520	Short Term	
Hillview Ln (nr Childcare)	50	Short Term	

Table 4.2: On-street Parking Supply

Location	Capacity	Parking	Comments				
		Limits					
Ball Ave	62	Short Term					
May St	52	Long Term					
Ethel Ln	13	Long Term					
Ethel St	71	Short Term					
Rowe St (E)	82	Short Term					
First Ave	4	Short Term					
West Pde	57	Short Term					
Trelawney St	11	Short Term	Capacity includes 3 spaces for Loading Zone				
Rowe St (W)	76	Short Term	Capacity includes 8 spaces for Loading Zone and 5 spaces for Disabled Parking				
Hillview Ln (E)	17	Short Term					
Glen St	66	Short Term					
Hillview Rd	58	Short Term					
Clive Rd	37	Short Term					
Wingate	97	Long Term					
Lakeside	126	Short Term	Capacity includes. 3 spaces for Truck Zone and 3 spaces for Loading Zone				
Shaftsbury	73	Short Term					



Table 4.3: Summary of Parking Supply

Type of Parking	Supply			
On-street Short Term	740			
On-street Long Term	162			
On-street Total	902			
Off-street Short Term	1,017			
Off-street Long Term	0			
Off-street Total	957			
TOTAL	1,919			



5.0 TRAFFIC COUNTS

5.1 Intersection Counts

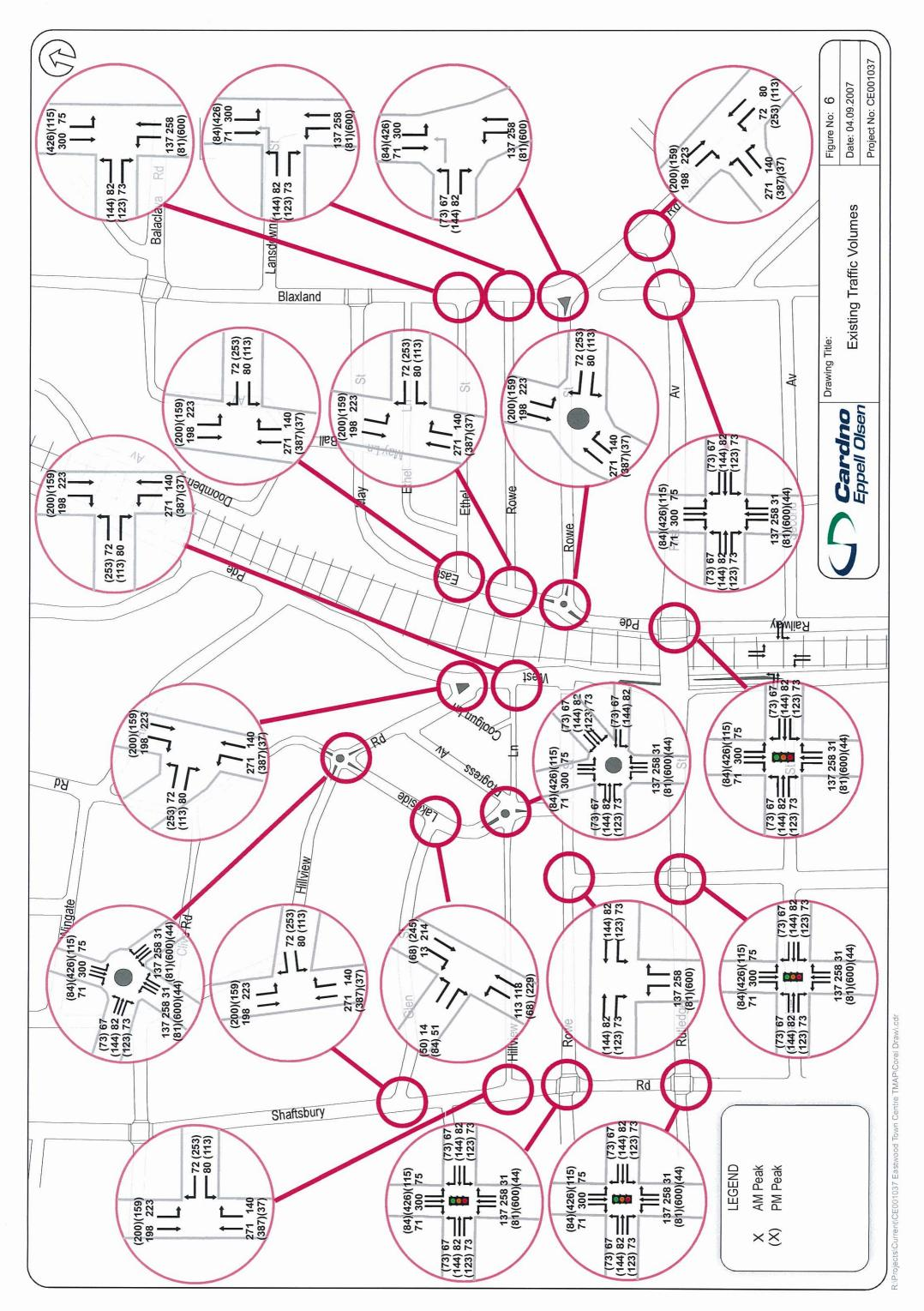
Traffic surveys were carried out at a total of 21 intersections on Thursday 19 July 2007 between 7.30am and 9.30pm and 4.00pm and 6.00pm. The locations are detailed below:

- Shaftsbury Road / Glen Street;
- Shaftsbury Road / Rowe Street;
- Shaftsbury Road / Rutledge Street;
- Trelawney Street / Rowe Street;
- Trelawney Street / Rutledge Street;
- Hillview Road / Lakeside Road;
- Lakeside Road / Glen Street;
- West Parade / Hillview Road;
- West Parade / Hillview Lane;
- Hillview Rd / Coolgun Lane;
- Rutledge Street / West Parade Ramps;
- Clanalpine Street / West Parade;
- Railway Parade / Rowe Lane;
- Blaxland Road / Rowe Lane;
- Rutledge Street / East Parade / First Avenue;
- Blaxland Road / Balaclava Road;
- West Parade / Wingate Avenue;
- Blaxland Road / May Street;
- Lakeside Road / Progress Avenue;
- · Lakeside Road / Car Park Access; and
- Glen Street / Car Park Access.

The AM peak hour (7.30 am - 8.30 am) existing turning volumes and PM peak hour (5.00 pm 6.00 pm) are shown in **Figure 6**.

These intersection counts were supplemented with traffic counts carried out in December 2005 at the following intersections:

- Blaxland Road / Rowe Street;
- Railway Parade / Rowe Street;
- First Avenue / Blaxland Road; and
- May Street / Ball Avenue.





6.0 STAKEHOLDER ISSUES WORKSHOP

A stakeholder workshop was held on Friday 10th August 2007 attended by some 30 stakeholders including representatives from Chamber Of Commerce, State Transit Authority, Railcorp, Developers and Council staff. The meeting included an update on the works undertaken to date and the assessment of the existing situation. A review of possible scenarios for consideration in the traffic model was discussed and further options detailed. All transport modes were discussed at the workshop with considerable discussion on opportunities to improve and encourage public transport.

From the stakeholders workshop and subsequent internal discussions with Council staff, 6 road network scenarios have been determined as requiring detailed modelling analysis. The detailed analysis is provided in the subsequent chapters of this report.



7.0 EXISTING CONDITIONS

7.1 Existing Traffic Conditions

The intersection performance for existing conditions has been evaluated by Level of Service as described in RTA's *Guide to Traffic Generating Developments* using the SIDRA software package. This is based on the average delay per vehicle, and Level of Service criteria is based on the movement with the highest delay per vehicle where vehicles are controlled by priority signs (priority controlled junctions and roundabouts).

Table 7.1: Level of Service Criteria for Intersections

Level of Average Delay per		Traffic signals,	Give Way and Stop Signs			
Service	vehicle(secs)	roundabout	(priority)			
Α	0 to 14 secs	Good operation	Good operation			
В	15 to 28 secs	Good with acceptable delays and spare capacity	Acceptable delays and spare capacity			
С	29 to 42 secs	Satisfactory	Satisfactory			
D	43 to 56 secs	Operating near capacity	Near capacity and accident study required			
E	57 to 70 secs	At capacity; at signals, incidents will cause excessive delays Roundabouts require other control mode	At capacity, requires other control mode			
F	More than 70 secs	Unsatisfactory and requires additional capacity	Unsatisfactory and requires other control mode			

Note that Level of Service criteria is based on the movement with the highest delay per vehicle where vehicles are controlled by priority signs (priority controlled junctions and roundabouts).

Analysis using SIDRA software showed that most of the intersections are operating at a satisfactory Level of Service under existing control and traffic volumes (see *Table 7.2*) with the exception of the intersection of Rutledge Street/West Parade Ramp which has excessive delays for left turning vehicles leaving the town centre from the ramp turning into Rutledge Street heading eastbound and vehicles heading southbound on Blaxland Road at Balaclava Road making left turns and straight through which are exhibiting excessive delays in both the AM and PM peaks.



Table 7.2: Existing Intersection Performance

	Intersection	Existing AM Peak				Existing PM Peak			
Intersection	Control	Degree of Saturation	Delay (s)	Level of Service	Back of Queue (m)	Degree of Saturation	Delay (s)	Level of Service	Back of Queue (m)
Shaftsbury / Glen	Give Way (N-S)	0.108	16.0	В	13	0.661	30.0	С	39
Shaftsbury / Rowe	Traffic Signals	0.298	21.8	В	64	0.594	30.6	С	103
Shaftsbury / Rutledge	Traffic Signals	0.871	33.3	С	286	0.819	27.3	В	204
Trelawney / Rowe	Give Way (E-W)	0.264	9.9	Α	11	0.754	16.3	В	100
Trelawney / Rutledge	Traffic Signals	0.705	13.2	Α	140	0.888	28.7	С	196
Hillview Rd / Lakeside	Roundabout	0.207	6.7	Α	9	0.203	7.2	Α	9
Lakeside / Glen	Give Way (N-S)	0.172	10.6	Α	7	0.205	11.8	Α	7
West Pde / Hillview Rd	Give Way (N-S)	0.302	2.2	Α	22	0.085	3.2	Α	5
West Pde / Hillview Ln	Give Way (N-S)	0.068	18.6	В	2	0.315	24.1	В	12
Rutledge / West Pde Ramp	Give Way (N-S)	> 1.0	> 120	F	> 500	> 1.0	> 120	F	> 500
Clanalpine / West Pde	Give Way (N-S)	0.159	10.2	Α	6	0.199	11.8	Α	7
Railway Pde / Rowe Ln	Give Way (N-S)	0.227	1.7	Α	16	0.203	1.7	Α	14
Blaxland / Rowe	Give Way (N-S)	0.024	28.4	В	1	0.230	28.3	В	7
Rutledge / East Pde / First Ave	Traffic Signals	0.718	17.2	В	150	0.935	30.1	С	236
Blaxland / Balaclava	Traffic Signals	>1.0	65.4	E	543	0.937	36.1	С	271
West Pde / Wingate	Give Way (N-S)	0.367	19.0	В	16	0.157	15.6	В	5
Blaxland / May	Traffic Signals	0.635	15.3	В	130	0.718	14.7	В	155
Blaxland / Rowe St	Give Way (N-S)	0.266	20.3	С	9	0.578	38.0	С	21
Railway Pde / Rowe St	Roundabout	0.264	5.9	Α	15	0.288	5.8	Α	17
Blaxland / First	Traffic Signals	1.000	43.3	D	230	1.000	41.5	С	239
May / Ball	Give Way (E-W)	0.255	3.2	Α	17	0.206	14.9	13	7

^{*}Results for the approach with the highest delay are presented for give-way intersections.

CE001037 071008 JS/CL 22



7.2 Existing Through Traffic

To determine through traffic movements into and out of the area, an origin-destination survey was conducted on Thursday 26th July 2007. The survey was conducted between 7.30 AM and 9.30 AM in the morning and 4.00 PM and 6.00 PM in the afternoon. This survey involved recording the numberplates of a sample of vehicles entering and leaving the study area at the seven cordon locations at:

- Blaxland Road north of Balaclava Road:
- Blaxland Road south of First Avenue;
- Balaclava Road east of Blaxland Road;
- Eastwood Avenue between Wingate Avenue and Railway Parade;
- Shaftsbury Road north of Glen Street;
- Shaftsbury Road south of Rutledge Street; and
- Rutledge Street west of Shaftsbury Road.

Vehicles recorded as being through traffic could stop briefly in the study area to pick up or drop off passengers. In the tables below, vehicles which proceed through the study area are referred to as *Through Traffic*.

There are also trips which begin or terminate in the study area, where any duration of stay in the study area is extended beyond a few minutes. These trips are referred to as "*To and From Study Area*". These trips can also be referred to as "*external* – *internal*" or "*internal* – *external*" trips. They comprise of all trips not included in the tables below.

7.3 Outcomes

Table 7.3, Table 7.4 and Table 7.5 summarise the results of the Origin-Destination survey.



Table 7.3: Cordon Points

SITE NO.	ROAD	LOCATION	DIRECTION
1	Blaxland Road	North of Balaclava Road	Northbound
2	Blaxland Road	North of Balaclava Road	Southbound
3	Blaxland Road	South of First Avenue	Northbound
4	Blaxland Road	South of First Ave	Southbound
5	Balaclava Road	East of Blaxland Road	Eastbound
6	Balaclava Road	East of Blaxland Road	Westbound
7	Eastwood Avenue	between Wingate Avenue & Railway Parade	Northbound
8	Eastwood Avenue	between Wingate Avenue & Railway Parade	Southbound
9	Shaftsbury Road	North of Glen Street	Northbound
10	Shaftsbury Road	North of Glen Street	Southbound
11	Shaftsbury Road	South of Rutledge Street	Northbound
12	Shaftsbury Road	South of Rutledge Street	Southbound
13	Rutledge Street	West of Shaftsbury Road	Eastbound
14	Rutledge Street	West of Shaftsbury Road	Westbound

Table 7.4: Through Traffic AM Peak

Time		AM Peak	7:30am - 0	9:30am							
Site Number			1	4	5	7	9	12	14	Tot	Through traffic
		NP	1228	2665	1839	226	365	479	1389	8191	
	2	1672	81	899	215	0	0	20	137	1352	81%
	3	1780	507	89	214	0	32	53	543	1438	81%
	6	1365	233	97	90	0	62	26	398	906	66%
	8	754	20	182	94	108	0	0	69	473	63%
,	10	1135	54	299	154	24	32	349	91	1003	88%
,	11	504	49	54	0	21	116	24	16	280	56%
	13	2746	205	947	873	0	35	0	99	2159	79%
Total		9956	1149	2567	1640	153	277	472	1353	7611	76%



Table 7.5: Through Traffic PM Peak

Time	PM Peak 4:	:00pm-6:0	0pm							
Site Number		1	4	5	7	9	12	14	Tot	Through Traffic
	NP	1228	2501	1839	226	365	479	1389	8027	
2	1672	135	921	176	0	0	20	59	1311	78%
3	2079	579	431	98	0	152	20	489	1769	85%
6	1365	394	268	107	26	57	36	445	1333	98%
8	754	20	96	35	130	0	0	0	281	37%
10	1135	33	79	77	24	86	145	32	476	42%
11	504	10	49	18	22	111	15	9	234	46%
13	2746	109	598	598	38	56	0	79	1478	54%
Total	10255	1280	2442	1109	240	462	236	1113	6882	67%

It is quite clear from the surveys that most of the traffic using Blaxland Road (more than 80%) in the peak periods is through traffic passing through the study area.

In summary, the movements are:

- In the AM peak period 76% of all vehicles recorded at the cordon points were through traffic movements;
- In the PM peak period the proportion of through traffic reduces to 67%;
- Typically around 5% of trips recorded at the cordon locations involved the return trips.
 That is, drivers who returned through the same cordon location (but in the opposite direction) after a short duration stay (typically a pick up or drop off);
- In the AM peak period, of all eastbound vehicles on Rutledge Street west of Shaftsbury Road, 79% of vehicles passed through the study area. In the PM peak the through traffic using this route reduces considerably to 54%; and
- In the AM peak period, of all southbound vehicles on Shaftsbury Road north of Glen Street, 88% of vehicles recorded passed through the study area. This reduces by more than half in the PM peak to 42%.

7.4 Existing Parking Demand

7.4.1 Parking Occupancy Survey

The demand for parking is related to the land uses it serves. In order to establish the parking demand and pattern in Eastwood Town Centre, a parking occupancy survey was carried out for the 1,919 spaces detailed in the parking inventory discussed previously.

Car park occupancies, both on and off-street, were surveyed at weekday lunch time peak from 12.00pm to 1.00pm on Tuesday 24th July 2007.

The results of the occupancy surveys are presented in the **Tables 7.6** and **7.7**.



The following off-street public parking areas were surveyed:

- Rowe Street;
- · Railway Parade;
- Railway Station;
- Woolworths;
- Rutledge Street (Fruit Market);
- Glen Street (near Retrovision); and
- Hillview Lane (near Childcare).

On-street parking occupancy was surveyed on the following streets:

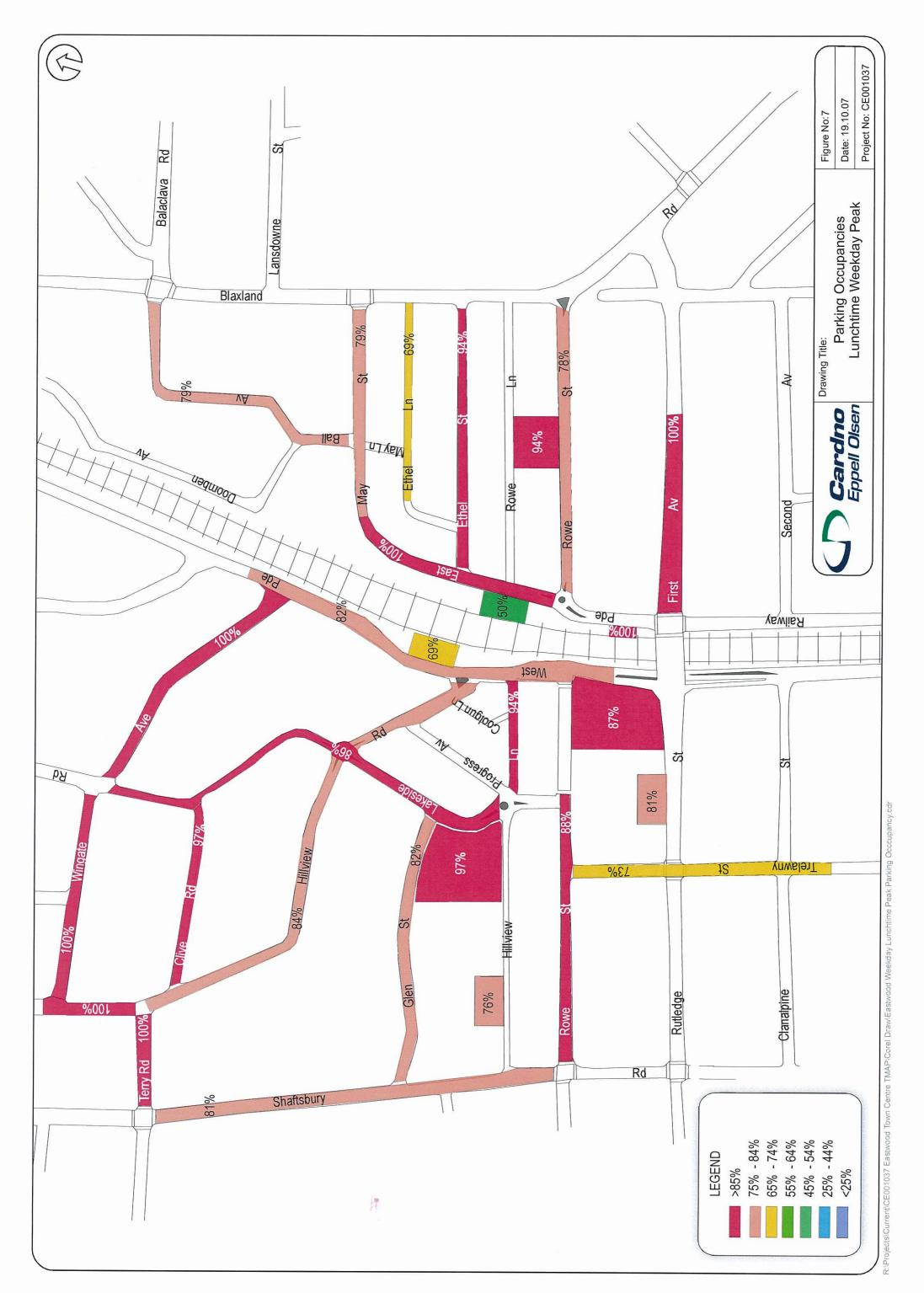
- Ball Avenue;
- May Street;
- Ethel Lane;
- Ethel Street;
- Rowe Street East;
- First Avenue;
- West Parade;
- Trelawney Street;
- Rowe Street West;
- Hillview Lane East;
- Clive Road;
- Wingate Avenue;
- Lakeside Road; and
- Shaftsbury Road.

7.5 Parking Occupancy

7.5.1 Off-street Parking

The parking occupancy findings are shown in **Figure 7**. The analysis shows the variation in car parking demand in each parking area. The key findings are:

- High occupancy rate during peak hours at the off-street car parks at Woolworths (87%), Glen Street (86%), Rowe Street (94%) and Railway Parade - south (100%) car parks with limited opportunities to find parking in these locations; and
- All off-street parking areas have occupancy rates of greater than 50%.





7.5.2 On-street Parking

The results of on-street parking occupancy surveys are provided below. The key findings are:

- Most surveyed locations have high parking occupancy during peak hours;
- Due to unrestricted parking limits, the road sections along Wingate Avenue (100%) First Avenue (100%) and Clive Road (97%) exhibit full occupancy; and
- High occupancy rates in the on-street road sections of Ethel Street (94%), Hillview Lane 94%), and Lakeside Road (86%).

7.5.3 Combined Parking

The combined parking occupancy for on-street and off-street is detailed in *Table 7.6*.

Table 7.6: Parking Occupancy Combined

	Reference	Location	Occupancy	Capacity	% Occupancy
	1	Ball Ave	49	62	79%
	2	May St	41	52	79%
	3	Ethel Ln	9	13	69%
	4	Ethel St	67	71	94%
	5	Rowe St (E)	64	82	78%
On-street Parking	6	First Ave	4	4	100%
	7	West Pde	47	57	82%
	8	Trelawney St	8	11	73%
	9	Rowe St (W)	67	76	88%
	10	Hillview Ln (E)	16	17	94%
	11	Glen St	54	66	82%
	12	Hillview Rd	49	58	84%
	13	Clive Rd	36	37	97%
	14	Wingate	97	97	100%
	15	Lakeside	108	126	86%
	16	Shaftsbury	59	73	81%
	1	Rowe St	47	50	94%
	2	Railway Pde (N)	10	20	50%
	3	Railway Pde (S)	27	27	100%
Off-street	4	Railway Station	8	12	67%
Parking	5	Eastwood Shopping Centre	266	306	87%
	6	Rutledge St (Fruit Market)	26	32	81%
	7	Glen St (nr Retrovision)	447	520	85%
	8	Hillview Ln (nr Childcare)	38	50	76%



The overall parking occupancy during the survey was 86% with 1,644 spaces occupied out of a total of 1,919 spaces. This indicates that there were still some 275 spaces vacant during the weekday lunchtime period.

There is only one section of parking which is being under utilised which is the Railway Parade (north) off-street car park.

7.5.4 Parking Time Limits

Table 7.7 below details the type of parking available. Note that 3 hour parking or less has been considered short term parking whilst more than 3 hours is long term parking.

Table 7.7: Available Parking

Type of Parking	Supply
On-street Short Term	740
On-street Long Term	162
On-street Total	902
Off-street Short Term	1017
Off-street Long Term	0
Off-street Total	1017
TOTAL	1919



TRANSPORT MODELLING



8.0 TRANSPORT MODEL DEVELOPMENT

The Eastwood Transport Model (ETM) is based upon the SATURN 10.7 suite of transport modelling programs. This is a sophisticated traffic assignment and simulation package developed at the University of Leeds, England. The program allows for the modelling of delays on links and at junctions and can be used to model traffic conditions in both urban and local road environments.

For SATURN to operate, the traffic model must comprise of three elements:

- a road network containing all of the main routes for traffic within the project study area.
 The area is split into simulation and buffer areas, where the impact of traffic on junction delay is estimated in the simulation area;
- a zone system of geographic areas that generate and attract trips; and
- a trip matrix that provides details of the demand for travel movements between the various zones.

In the case of the ETM the full model is in simulation except for the external zones (which by definition are part of the buffer network). Some network sections, such as parts of the residential area south of Rutledge Street, could be equally modelled in buffer or simulation without affecting traffic volumes to the remainder of the town centre and the external roads. For consistency the ETM is a full simulation with mid-block capacity constraint in the form of speed flow curves to represent the limits of traffic flows between intersections. The capacity restraint is generally applied to residential and town centre roads.

SATURN employs an iterative traffic assignment and simulation structure. The trip matrix is assigned onto the road network via the assignment procedure and traffic chooses the minimum cost route between its origin and destination, based upon user specified generalised cost parameters for time and distance.

Following the assignment stage, the simulation process determines the arrival and departure profiles of traffic through all junctions in the network that are being specifically simulated. This information is then used to calculate queues and delays at these junctions, with this information then returned to the assignment procedure, where a new set of routes through the network is determined.

The simulation and assignment processes are combined in the SATURN module SATALL, which will continue until the change in flow between successive assignment/simulation loops is sufficiently small as to be considered of no importance. The model is then considered to have reached equilibrium, or to have converged and is therefore deemed to be suitable for interrogation and analysis.



8.1 Modelled Time Periods

The model was developed for the following weekday two time periods for a base year of 2007:

- AM Peak Period (8:00am 9:00am); and
- PM Peak Period (5:00pm 6:00pm).

These two periods were chosen as analysis of available traffic data had shown them to be the periods when traffic flows were at their highest levels in and around the Eastwood Town Centre. Hence, the impact of any proposed development would be most pronounced at these times.

The modelling procedure adopted will allow for the comparison of peak hour modelled flows against observed data, as well as providing information on link speeds, location of queues, delays and capacity problems across the network within the town centre and the external roads that lead to the town centre and surround it.

8.2 Network Building

Traffic models developed for use by SATURN comprise a two tier definition of the highway network:

- The simulation network; and
- The buffer network.

All links and junctions that are considered to be important to the routing of traffic accurately through the model study area should be included in one of these tiers of coding. **Figure 8a** shows the study area for the ETM. As discussed previously the capacity restraint which is generally part of the buffer network have been applied selectively applied in the simulation network as well for the following reasons:

- To refect the site visits showing minimal rat-running in the residential streets in the north east section of the study area;
- Some of the roads in the main part of the town centre are "busy and crowded" and
 pedestrian movements have a higher priority than vehicle ones in contrast to roads
 such as First Avenue. Moreover frequent parking manoeuvres and car space searches
 slows down the average speed and hence discourages through traffic volumes.

The ETM was developed from anew and is not reliant on other strategic models. In that sense the knowledge of the town centre and the traffic patterns in the area are important in the development of a local area transport model.

28-11- 7

Figure 7 2007 Base Year Network 28-11-07



The ETM highway network was developed from 3 primary data sources:

- · Aerial photographs showing the road network;
- Traffic counts; and
- On site network inventory.

The network inventory survey recorded details for all links and junctions included in the highway networks for parameters such as junction type, location, number of lanes on links and at junction stop lines, gradients, banned turns, visibility and turning radii. This data was used to allocate speed flow curves to the highway model links and to calculate turning movement saturation flows at junctions.

The Eastwood Transport Model incorporates the following roads defined by the study area:

- Arterial Roads such as Blaxland Road;
- Sub-arterial roads such as First Avenue and Rutledge Street;
- · Collector roads such as East and West Parade; and
- Local roads such as Ethel Street and Glen Street.

In addition to the road network is the link from zone to the road network. The following Figure shows the road network as represented by the Saturn software with some centroid connectors. Overall the road network represented in the Eastwood Transport Model reflects the roads in the study area well.

In addition to the road networks are the intersection controls such as roundabouts, priority (stop and give way signs) and traffic signals. In total there are three roundabouts, eight signalised junctions and fifty-seven priority junctions. The signalised junctions are located on Blaxland Road, First Avenue, Rutledge Street and Shaftsbury Road.

8.3 The Simulation Network

The simulation network provides the more detailed element of the overall model coding and is both link and junction based. It allows for the specific input of turn saturation flows at junctions, calculated from geometric data such as lane widths, turn radii, visibility and gradient. These provide limits to the volume of traffic that can make a specific turning movement at a junction within the modelled time period. Where turn lanes have limited storage length the capacity used takes into this circumstance. This allows the SATURN program to calculate the queues and delays that build up at junctions and it is the level of these that influences traffics route choice through the network in subsequent iterations.

Simulation junctions are joined together by links, to which a speed flow curve can be allocated, which allows link delay to be calculated. The speed-flow curve type is dependent upon the characteristics of the link, such as speed limit, location, number of lanes and carriageway standard. To maintain consistency, where speed flow curves were allocated to simulation links, the curve types reflected a road hierarchy.



All saturation flows were calculated in Passenger Car Units (PCU's).

8.4 The Buffer Network

Coding for the buffer network is simpler than that for the simulation network, with details coded on a link rather than a junction basis. Hence, no turning movements or delays are modelled in the buffer area. All buffer links were allocated a speed flow curve, again consistent with those which allow SATURN to calculate link delays. These delays determine the route choice of traffic through the buffer network.

8.5 Zoning System

The zone system adopted for the ETM comprised of four distinct levels as detailed below representing:

- External zones representing roads entering and exiting the study area;
- Internal zones:
 - o Residential;
 - On-street parking spaces;
 - Off-street parking spaces for the public carparks;
 - o Retail and commercial.

In general the internal zones represent areas within a block (and less) in the town centre and hence the zones have natural boundaries. In the case of the retail and commercial zones the floorspace and the private car spaces provided have been sought from Council. In total there are 85 zones in the ETM. The Eastwood Town Centre has five different types of zones used:

- External zones representing road links into and out of the study area (23 zones);
- Public off-street carparks (4 zones);
- Commercial and retail landuses (within a street block, and13 zones);
- On-street parking zones within a block side face (22 zones);
- Residential areas (23 zones).

In total there are 85 zones making up the Eastwood Transport Simulation Model and the zoning system reflects the multi-use nature of the Eastwood Town.

A listing of zones is presented in **Appendix B**.



8.6 Construction of the AM and PM peak Hour Prior Matrix

The matrices were developed from three data sources:

- Number plate survey undertaken on the following external road cordon points:
 - o Shaftsbury Road north of Glen Street;
 - o Rutledge Street west of Shaftsbury Street:
 - Shaftsbury Street south of Rutledge Street;
 - Blaxland Road south of First Avenue;
 - Balaclava Road east of Blaxland Road;
 - Blaxland Road north of Balaclava Road;
 - Railway Avenue north of Wingate Avenue.
- Traffic counts at various intersections in the study area; and
- Land use information provided by council.

The number plate survey was undertaken for the AM (730:am-9:30am) and PM peak periods (4:00pm-6:00pm).

The number plate survey is a spot count and essentially provides information on the following traffic movements:

- External to external;
- Internal to external; and
- External to internal.

Of the three traffic movements the external to external has the highest confidence interval since the major routes into and out of the study area are surveyed. For the remaining two movements only one part of the trip is recorded. For example, an internal to external trip will only record at which point the vehicle leaves the study area and not the origin of the trip. However the number plate survey does provide information of each of the matrix elements.

An internal-internal matrix was derived from the land use information.

Each of the hourly matrices from the number plate survey making up the peak period was factored according to the number of trips the matrix contributes to the peak period, and then added together to obtain the peak hour matrix. This peak hour matrix was then weighted again according to the traffic count undertaken at the umber plate survey site.

This section summarises the process used in the construction of the prior matrix for the weekday AM and PM peak hour models. From the traffic count data it was found that the AM and PM peak hours respectively was 7:30am-8:30am and 5pm-6pm respectively. In the AM peak hour the time of the peak hour is largely determined by the through traffic on arterial and sub-arterial roads that bisect the town centre.



In establishing the prior matrices for the calibration two data sources were used:

- A number plate matching survey of some of the main routes into and out of the Eastwood Town Centre was undertaken; and
- Traffic counts were undertaken at approximately 20 intersections in the study area.

The traffic counts are used in two ways:

- Some of the intersection arms are external zones in the Eastwood Transport Model and hence the observed traffic volumes are used as the trip end values as origin or destinations; and
- In calibrating the Eastwood Transport model the observed traffic volumes are compared to the modelled traffic volumes and adjustments either to the matrices and/or network are made.

The number plate matching survey is a recording of number plates at set locations in the road network and the numbers are matched to obtain information of travel patterns. The locations are listed in *Table 8.1* below:

Table 8.1: Number Plate Matching Survey

SITE NO.	ROAD	LOCATION	DIRECTION
1	Blaxland Rd	Nth of Balaclava Rd	NB
2	Blaxland Rd	Nth of Balaclava Rd	SB
3	Blaxland Rd	Sth of First Ave	NB
4	Blaxland Rd	Sth of First Ave	SB
5	Balaclava Rd	East of Blaxland Rd	EB
6	Balaclava Rd	East of Blaxland Rd	WB
7	Eastwood Ave	btw Wingate & Railway	NB
8	Eastwood Ave	btw Wingate & Railway	SB
9	Shaftsbury Rd	Nth of Glen St	NB
10	Shaftsbury Rd	Nth of Glen St	SB
11	Shaftsbury Rd	Sth of Rutledge St	NB
12	Shaftsbury Rd	Sth of Rutledge St	SB
13	Rutledge St	West of Shaftsbury Rd	EB
14	Rutledge St	West of Shaftsbury Rd	WB



Hence if a vehicle was recorded at Site 2 (heading northbound on Blaxland Road) and recorded at Site 1 within a set time period it can then be identified that a vehicle has travelled northbound on Blaxland Road. More specifically the number plate survey provides:

- Data on through movement traffic volumes for the roads surveyed for the major external roads that bisect the town centre. Within matrix terminology these movements are considered as external to external movements; and
- The number plate survey provides some but incomplete information on external to internal and internal to external movements through the recording of a number plate at one of the sites but is unmatched number. In some cases an unmatched number does represent either of the two travel patterns; in others there may be reading errors and may actually be an external to external movement.

In the last dot point there were many unmatched weighted number plate observations far greater than what was expected of the internal-external and external-internal movements. In order to provide a reasonable estimate of these two movements a trip generation and trip distribution was undertaken to provide an estimate of the proportion of internal-external and external-internal movements.

It should also be noted that not all external road links were surveyed including such roads as Ryedale Road, Trelawney Street south and Rowe Street West.

Since the number plate survey does not provide information on internal to internal movements, a seed value was placed in each cell to represent an estimated of these movements.

Overall, there is sufficient information in the development of a prior matrix.

As discussed previously there are four matrix sub-blocs that comprise of the matrix. The number and proportion of each matrix block represent different travel patterns. In Table 1 a summary of trip numbers for each matrix sub-bloc is presented. *Table 8.2* shows that the PM peak hour has more trips than the AM peak hour. This reflects greater use of the commercial and retail land uses in the PM peak hour rather than before 8:30am.

Table 8.2: AM and PM peak Hour Trip Totals

Trips	AM	PM	Percentages		
External-external	5416	6018	72%	65%	
Internal-external	762	1377	10%	15%	
External –internal	1030	1368	14%	15%	
Internal- internal	309	525	4%	6%	
Total	7517	9288	100%	100%	



8.7 Bus Routes

Bus flows were pre loaded onto the relevant model links for each bus route. All buses were coded as PCU's, assuming a factor of 2.0.

8.8 Calibration of the Eastwood Transport Model

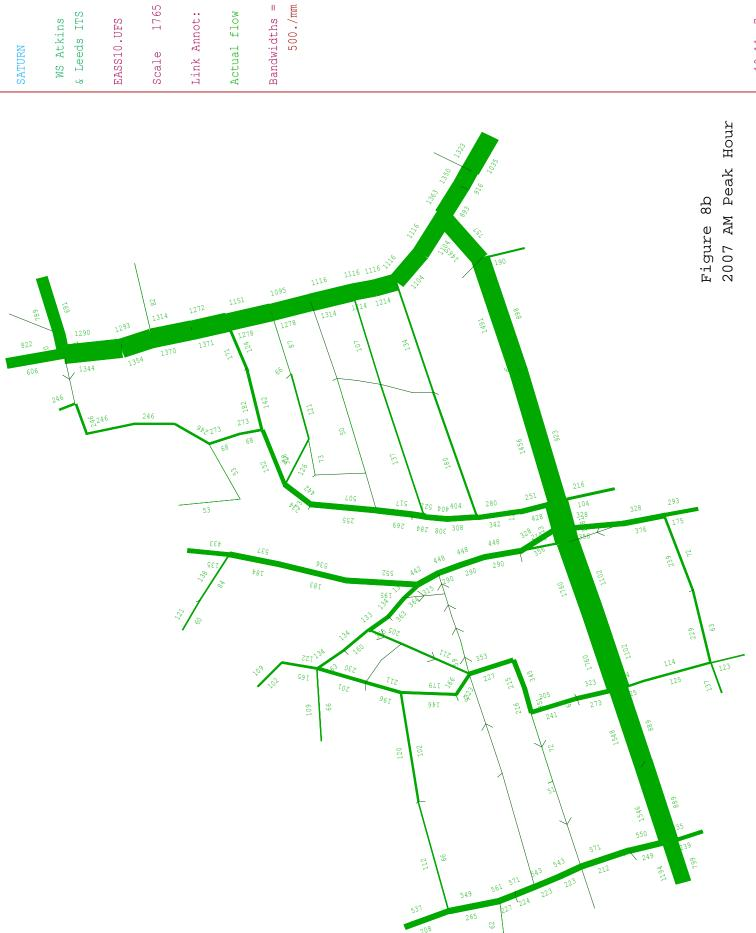
The principal calibration criteria is the comparison of observed turn volumes versus the modelled traffic for the approximately twenty intersections that have assessed. In total 132 turn movements are used in the calibration process. Considering the area represented by the Transport Model and the total number of intersections being calibrated to and if met, the model will be sufficiently robust for predicting the traffic impacts of changes in the road network and land uses in the study area.

We have used the GEH statistic to measure the level of comparison between the observed and modelled traffic volumes and is defined below. The GEH Statistic is a formula used in traffic engineering, traffic forecasting, and traffic modelling to compare two sets of traffic volumes. The GEH formula gets its name from Geoffrey E. Havers, who invented it in the 1970s while working as a transport planner in London, England. Although its mathematical form is similar to a chi-squared test, is not a true statistical test. Rather, it is an empirical formula that has proven useful for a variety of traffic analysis purposes.

The GEH statistic of less than five is considered an acceptable level of calibration. Overall acceptable model calibration is that 85 percent of the calibration movements have a GEH of less than five.

For both AM and PM peak hour models this criteria has been met.

Plots of observed versus modelled are detailed in **Appendix B**. The Figures show a reasonable correlation between observed and modelled traffic volumes. **Figure 8b** and **8c** show the link volume plots for 2007.



500./mm

SCOTT WILSON 19-11- 7

East 17 2007 AM Peak

Pg 39

19-11-07





9.0 TRANSPORT & ROAD NETWORK SCENARIO TESTING

Note that two public transport discount options have been assessed for each scenario:

- **Scenario 1** assumes a 20% discount on anticipated traffic volumes due to public transport; and
- **Scenario 2** assumes a 0% discount on anticipated traffic volumes due to public transport;

The State Plan, A New Direction for NSW is about shaping the State's future. The Plan sets out clear targets for improved outcomes and service delivery to which the community will hold us accountable.

Every day in NSW almost two million passenger trips are taken on public transport. The people who use public transport expect a reliable, high quality and safe service. By providing a quality service and increased capacity, public transport will be able to attract an increasing share of journeys.

The target as set out in this document is to increase the share of commute trips made by public transport to and from the Sydney CBD during peak hours from 72% to 75% by 2016 and to increase the proportion of total journeys to work by public transport in the Sydney metropolitan region from 20%-22% to 25%. Given these targets we have used a 20% discount on anticipated traffic volumes due to increase in public transport in Scenario 2.

Periodic (five yearly) reviews of public transport mode splits will be undertaken to track progress against the existing mode split, provided by State Transit Authority (STA) and Railcorp trip counters. Should these reviews identify under-achievement of public transport mode split (i.e. a reduction as compared to previously measured levels), a "Contingency Plan" will be put into place which includes the following actions:

- Lobby STA to review bus priority measures to and from Eastwood and to introduce new / additional improvements; and
- Lobby Railcorp to review the capacity of the rail service with the intention of increasing service capacity in peak periods.

A background growth of 1% per annum increase on State Roads and 0.5% per annum increase for Local Roads was adopted. All scenarios and options tested reflect 100% development potential for the town centre.

A total of six road network changes have been assessed to determine whether they provide an improvement to the overall performance of the road network and also what local impact they have on intersection performance.

The network plots for the 2027 base network are provided in Figure 8d and Figure 8e.



- **OPTION 1** Bus Priority Measures along both sides of Eastwood Station taking into consideration existing and future bus routes planned for the area including:
 - converting the West Parade southbound ramp between West Parade and Rutledge Street to bus only;
 - introducing an eastbound bus lane in Ball Avenue at Blaxland Road intersection; and
 - o installing a southbound bus lane in Railway Parade at First Avenue and introducing a b-phase at the intersection.
- A modified bus priority road network was modelled (OPTION 1a) which included a bus
 only section of the West Parade ramp between the Eastwood Shopping Centre access
 and Rutledge Street, thus allowing all movements into and out of the Shopping centre
 access with the exception of the right turn out of the centre into west Parade;
- OPTION 2 Closure of The Avenue from Rowe Street to Progress Avenue and The Avenue to Trelawney Street to facilitate the extension of the Pedestrian Mall;
- OPTION 3 Extend Trelawney Street to Hillview Lane and Council's Glen Street Car Park;
- OPTION 4 Widen Hillview Lane to allow two-way traffic flow between Shaftsbury Road and West Parade;
- OPTION 5 Provision of Right Turn Lane at the intersection of Trelawney Street and Rutledge Street for northbound vehicles wishing to head eastbound; and
- OPTION 6 Provision of Left Turn from Rutledge Street onto off-ramp to West Parade for southbound vehicles along Rutledge Street.



500./mm

Bandwidths =

Actual flow

& Leeds ITS

27 AMDN.UFS

WS Atkins

SATURN





10.0 DESCRIPTION OF MATRIX SCENARIOS IN SATURN

Two matrix scenarios have been evaluated for the 2027 forecast year:

Increase Public Transport Usage (SCENARIO 1)

In this scenario the vehicle trips with a trip end in the town centre reduced by 20 percent through increased usage of sustainable transport such as: bus, train, cycle and walk trips. The 20 percent reduction applies to the following trip blocks:

- External to Internal;
- Internal to External.

We have not applied a trip reduction factor for the internal to internal trips because many people are already using sustainable modes and the number of trips compared to the trip matrix is low.

Business as Usual (SCENARIO 2)

In this scenario the proportion of people using private cars remains the same.

The trip numbers for each matrix block for each scenario are presented in *Table 10.1* and *Table 10.2* following. Overall there is an increase of trips in the AM peak hour over a 20 year period of 22% and 31% for Scenarios 1 and 2 respectively compared to the 2007 Base.

As discussed previously there are more trips in the PM peak hour matrix compared with the AM peak hour largely because the town centre is more active in the PM peak hour and the external roads such as Blaxland Road, Rutledge Street etc are carrying slightly more traffic.

Overall there is an increase of trips in the PM peak hour over a 20 year period of 28% and 27% for Scenarios 1 and 2 respectively compared to the 2007 Base.



Table 10.1: AM Trip Numbers

		AM Peak Hour							
		2027 Forecast -	2027 Forecast -						
	2007 Base Year	Scenario 1	Scenario 2	Scenario 1	Scenario 2				
External-external	5416	6382	6382	18%	18%				
Internal-external	762	1617	2021	112%	165%				
External -internal	1030	884	1105	-14%	7%				
Internal-internal	309	309	309	0%	0%				
Total	7517	9192	9817	22%	31%				

Table 10.2: PM Trip Numbers

		PM Peak Hour	Increase from Base Year		
		2027 Forecast -	2027 Forecast -		
	2007 Base Year	Scenario 1	Scenario 2	Scenario 1	Scenario 2
External-external	6018	7141	7141	19%	19%
Internal-external	1377	1182	1477	-14%	7%
External -internal	1368	2115	2644	55%	93%
Internal-internal	525	525	525	0%	0%
Total	9288	10962	11787	18%	27%

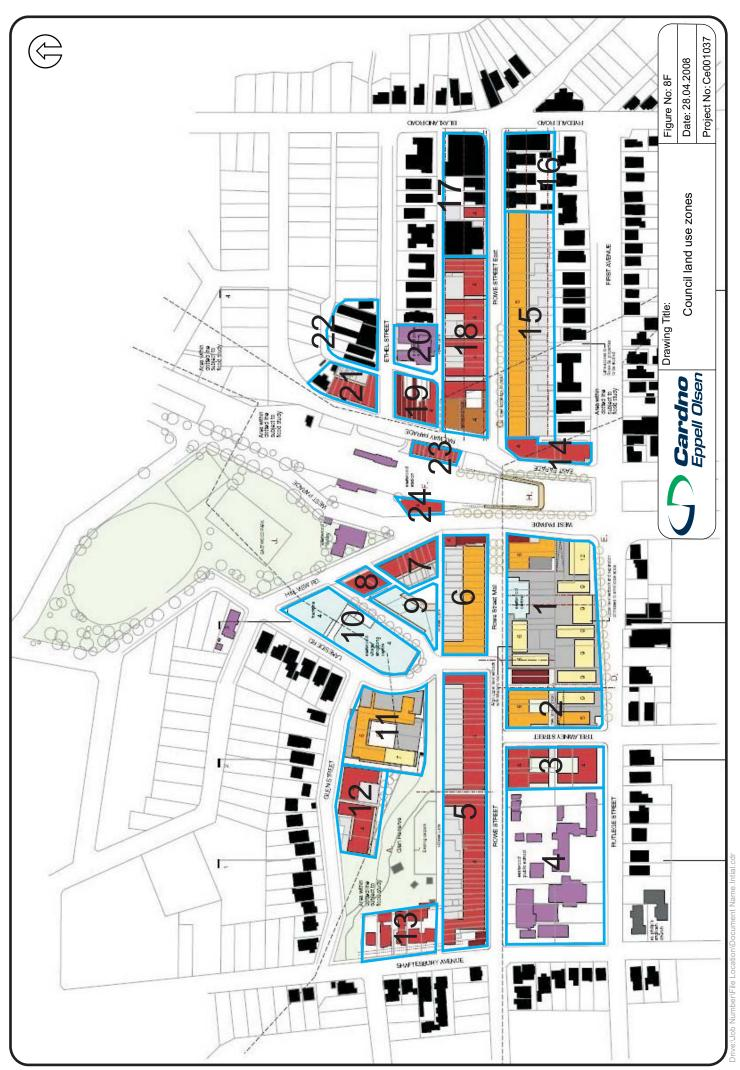
10.1 Development Trips

Information regarding land use changes was provided by City of Ryde and is summarised in *Table 10.3* with the Council Land use zones illustrated in **Figure 8f**.



Table 10.3: Future Land use change

		Existi	na		Futu	Iro		
Council Zone	GFA Retail	GFA Commercial	GFA Other	GFA Retail	GFA Residential	GFA Residential net	GFA Commercial	GFA Special
1	7000	7800	GIAGUE	7000	37656	28242	8000	0
2	1000	7000	1000 (community centre)	2071	8285	6213	0	0
3	1000	900	rooc (commany centre)	2157	9062	6796	900	0
4	1000	000	4100 (school)	8122	0	0.00	0	4873
5	8440	2609	(33)	6526	19578	14683	2600	0
6	4400	2200		2792	8377	6282	2200	0
7	1730	800		920	2760	2070	800	0
8	800	400		371	1114	836	400	0
9	1930			1122	1121		0	0
10	5540			5133	0		0	0
11			12880 (car park floorspace) equivalent to 861 car spaces	12880 (car park floorspace) equivalent to 861 car spaces				1760
12		13200		0	6644	4893	13288	0
13	1480			0	5281	3960	0	1760
14	1480			1025	3076	2306	0	0
15	5060	500		5358	16075	12056	500	0
16			8800 (residential flats)	0	4231	3173	2000	0
17		7000		500	0		7000	0
18	3000	1540		4176	6265	4689	1500	0
19	1100			958	1437	1077	0	0
20			1360 (Police)	0	0		0	2833
21	1325	75		1122	1682	1261	0	0
22			4720 (reisdential)	0	3132	2348	0	0
23	630			367	0		0	0
24	530			297	0		0	0





From the landuse changes the net increase was obtained and a trip generation was applied for Scenarios 1 and 2 respectively. The trip rates for Scenario 2 are directly related to the car park provision rates required by City of Ryde for each development and are as follows:

- Retail 0.8 per 100m2;
- Commercial (office) 3 per 100m2;
- Residential Unit/apartments:
 - One bedroom 1 per dwelling;
 - o Two bedrooms − 1.2 per dwelling;
 - o Three bedrooms 1.6 per dwelling.

Using the parking rates the following trips ends, shown in *Table 10.4* and *Table 10.5*, apply to each scenario:

Table 10.4: Scenario 1

			Retail		Office		Residential		Total	
			Origi	Destinatio	Origi	Destinatio	Origi	Destinatio	Origin	Destination
			n	n	n	n	n	n		
2027	AM	peak	0	0	0	58	1043	0	1043	58
hour										
2027	PM	peak	14	14	58	0	0	1043	72	1057
hour										

Table 10.5: Scenario 2

	Retail		(Office Re		sidential	Total	
	Origi	Destinatio	Origi	Destinatio	Origi	Destinatio	Origin	Destinatio
	n	n	n	n	n	n		n
2027 AM peak hour	0	0	0	72	1303	0	1303	72
2027 PM peak hour	18	18	72	0	0	1303	90	1321

As can be seen the primary increase in study area trips is the result of substantial number of residential apartments in the Town Centre. The above trips ends take into account the following:

- · Retail land uses are not active in the AM peak hour; and
- Office land uses follow commuter travel patterns.

All of these trips are either internal to external or external to internal. For trip ends with an external zone the trip distribution is in accordance to proportion of trips for the external zone in question divided by the total external zone trips. That is these additional trips will follow existing travel patterns in the Base Year model because the external road network surrounding the site is expected not to change in the future.



10.2 Assessing the Traffic Effects of Increased Public Transport Usage

This section assesses the impacts of Scenario 1 (increase in public transport trips) versus Scenario 2 (no increase) for each of the forecast peak hour:

- Link Volume Difference Plot of the base year (Do Minimum) network and assigning the Scenario 1 and Scenario 2; and
- · Comparison of global network statistics.

In undertaking the above we have used actual traffic volumes for the base year calibration. Within the Saturn model actual and demand volumes are available of which the latter represents incomplete trips in the respective peak hour because of delays in the network.

10.2.1 AM Peak Hour

Figure 9a details a Link Volume Difference Plot for the 2027 AM Peak hour (comparison of Scenario 1 vs. Scenario 2). The negative numbers show the reduction in traffic as a consequence of reduction in vehicle trips in favour of public transport. Overall the trip reduction is not significant although a reduction in traffic is present.

The results show that increased public transport reduces traffic on the sub-arterial and arterial road network by up to 100 cars in a peak hour.

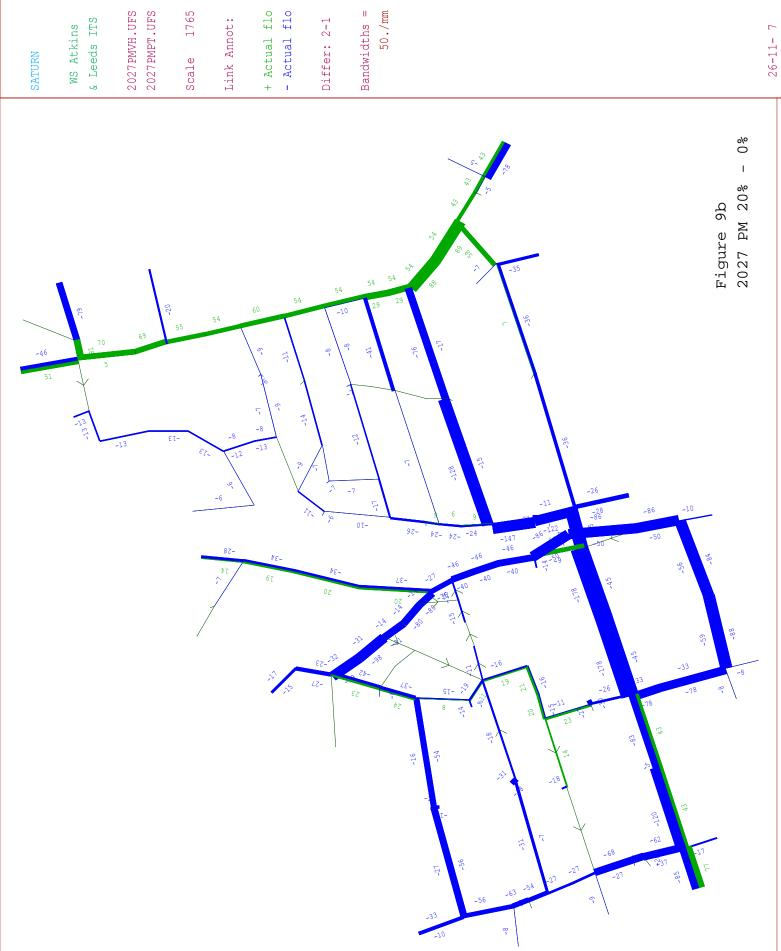
10.2.2 PM Peak Hour

Figure 9b illustrates the Link Volume Difference Plot for the 2027 PM Peak hour. The negative numbers show the reduction in traffic as a consequence of reduction in vehicle trips in favour of public transport. Overall the trip reduction is not significant although a reduction in traffic is present.

The results show that increased public transport reduces traffic on the sub-arterial and arterial road network by up to 100 cars in a peak hour. On Blaxland Road southbound the lower traffic volumes reduces the queuing at the three signalised junctions on this road and hence the actual (non-queued) traffic volumes are marginally higher.



SCOTT WILSON 26-11- 7



26-11-07

SCOTT WILSON



10.3 Global Statistics

AM Peak Hour

Table 10.6 presents the global statistics for both Scenarios for the AM peak hour. The results show that in Scenario 1 where public transport is advocated for then there is a reduction in distance and hours travelled and the fuel consumption.

Table 10.6: Global Statistics

SCENARIO	Hours	Distance (km)	Fuel consumed (litre)
Scenario 1	694	4858	1040
Scenario 2	853	4886	1144
Reduction	159	28	104



OPTIONS TESTING



11.0 OPTION ASSESSMENT

The following sections summarise the local assessment of each network Option. For the purposes of the assessment we have used Scenario 2 (no public transport increase) for the road based infrastructure assessment as a "worse" case. A Link Volume Difference Plot has been undertaken of the "Do Nothing" versus the "Do Something" Option.

11.1 Option 1 – Bus Priority Measures

In this Option the West Parade priority controlled ramp is not available for general traffic and is designated for buses only both inbound and outbound at Rutledge Street. At the intersection of First Avenue/East Parade/Railway Parade a bus lane has been added on the northern approach (East Parade north leg heading southbound) and general traffic has been reduced to one lane at this location. At the Ball Avenue/Balaclava Road/Blaxland Road intersection a bus only eastbound lane has been added to the western approach to the intersection in Ball Avenue.

2027 AM Peak Hour

The bandwidth plots for the AM peak are shown in **Figure 10a** with zero percent trip reduction (Scenario 2). **Figure 10b** shows the link volumes for the Scenario 1 Option, with bus priority with 20 percent trip reduction. **Figure 10c** shows the Link Volume Difference Plot of Option 1 minus Do Nothing for the 2027 AM Peak Hour. The closure of West Parade leads to a change in the way drivers access the town centre as shown in **Figure 10c** of the 165 cars which would have used West Parade (as in the Do Nothing case).

2027 PM Peak Hour

The bandwidth plots for the PM peak are shown in **Figure 10d** for Scenario 2. **Figure 10e** shows the link volumes for the Scenario 1 Option, with bus priority. **Figure 10f** shows the Link Volume Difference Plot of Option 1 minus Do Nothing for the 2027 AM Peak Hour. The closure of West Parade leads to a change in the way drivers access the town centre as shown in Figure 10f. The closure of West Parade leads to a change in the way drivers access the town centre as shown in Figure 10f of the 230 cars which would have used West Parade (as in the Do Nothing case).

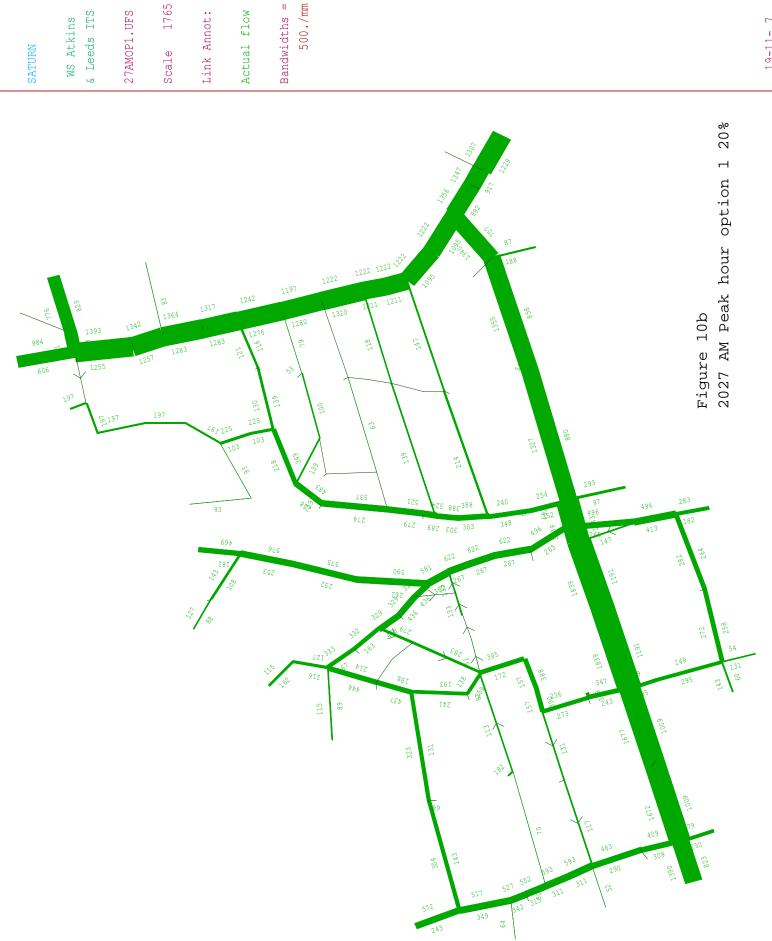
11.2 Option 1a – Modified Bus Priority Measures

A modified bus priority road network was modelled which included a bus only section of the West Parade ramp between the Eastwood Shopping Centre access and Rutledge Street. This option maintains full access to the Eastwood Shopping Centre from West Parade but does not permit traffic heading southbound along West Parade to access Rutledge Street. At the intersection of First Avenue/East Parade/Railway Parade a bus lane has been added on the northern approach (East Parade north leg heading southbound) and general traffic has been reduced to one lane at this location. At the Ball Avenue/Balaclava Road/Blaxland Road intersection a bus only eastbound lane has been added to the western approach to the intersection in Ball Avenue. In the AM and PM peak hours 163 and 213 cars are redistributed to other roads leaving the Town Centre. The outputs are indicated in **Figures 11a-11f**.



500./mm

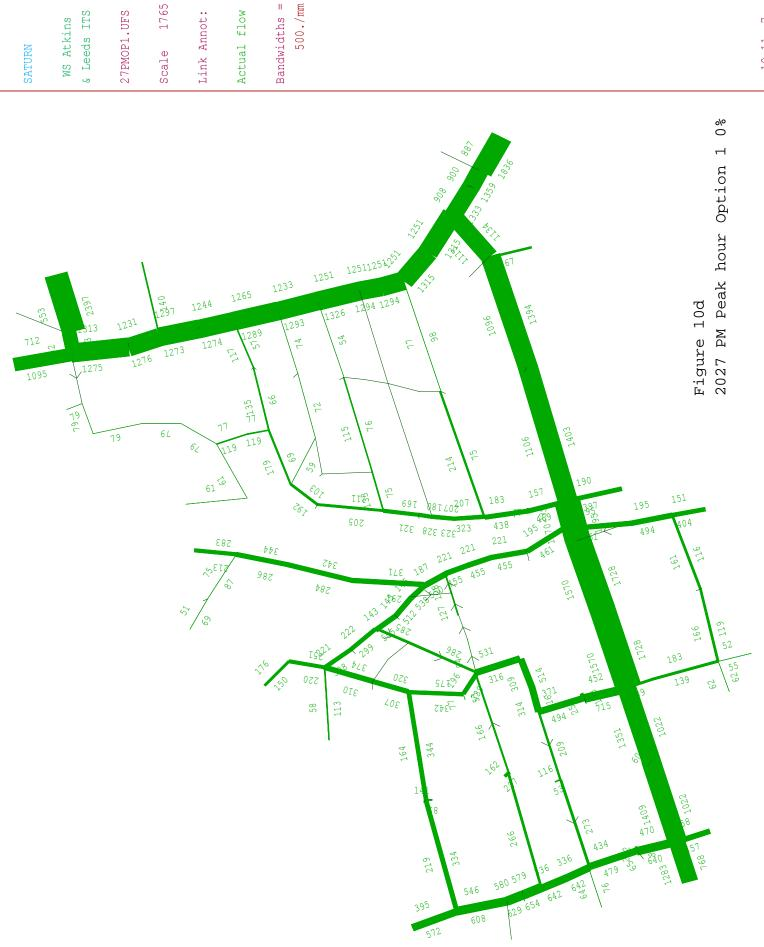
SCOTT WILSON 19-11- 7



500./mm

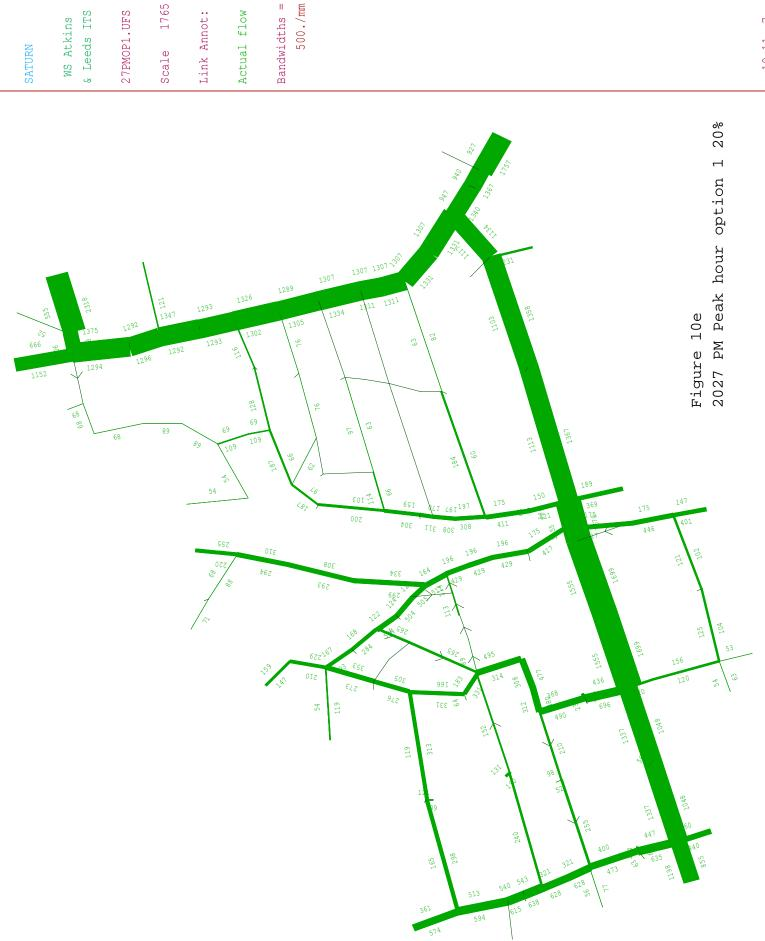
SCOTT WILSON 19-11- 7





SCOTT WILSON 19-11- 7

2027 PM Peak Hour Option 1 0 Percent 19-11-07

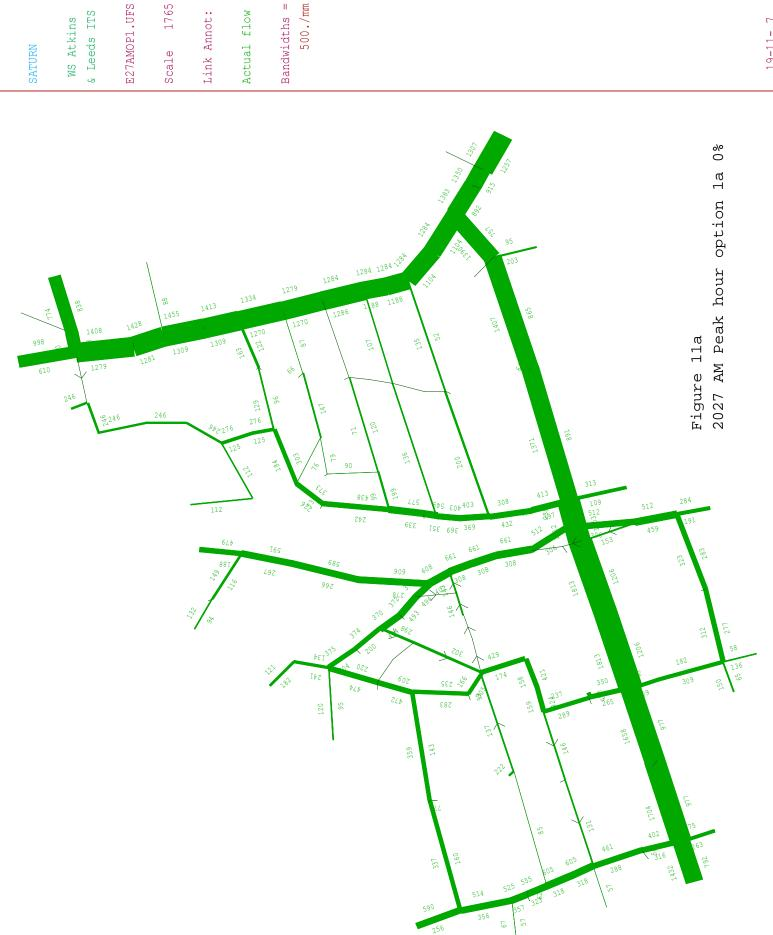


SCOTT WILSON 19-11- 7

2027 PM Pek Hour Option 1 20 percent 19-11-07



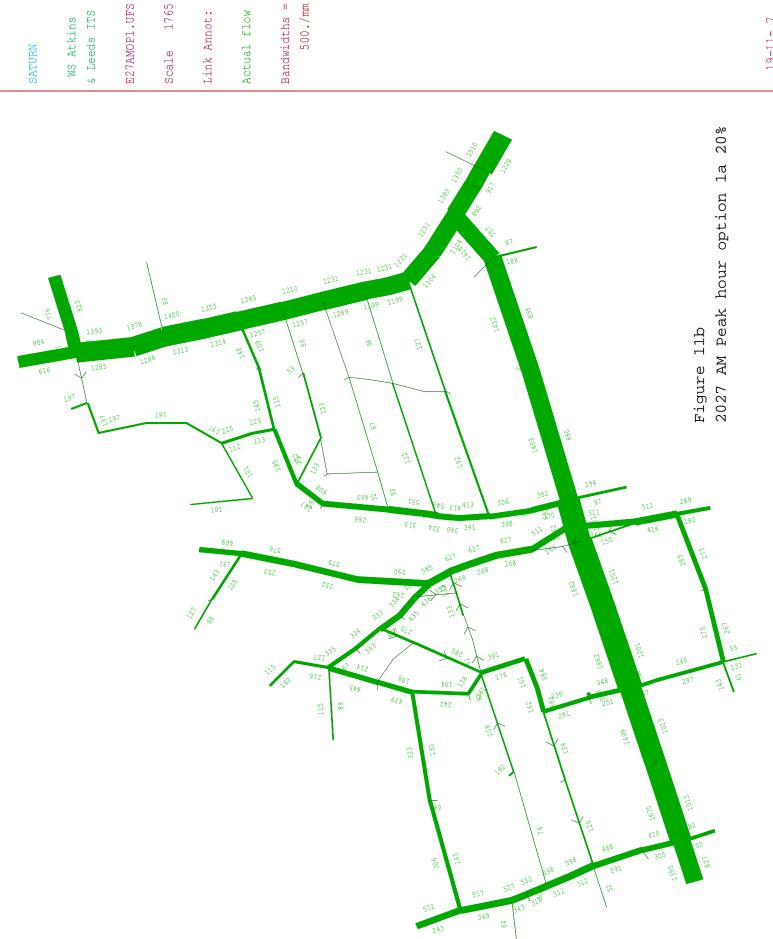
29-11- 7 SCOTT WILSON



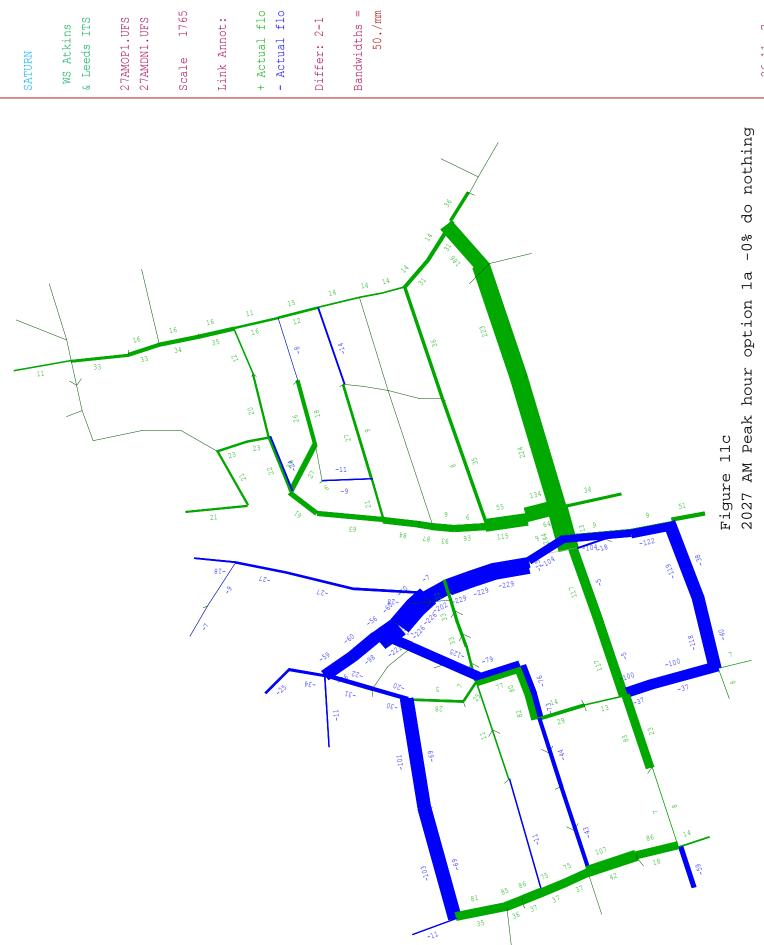
2027 AM Peak Hour Option1A 0 Percent 19-11-07

Pg 61

SCOTT WILSON 19-11- 7



SCOTT WILSON 19-11- 7

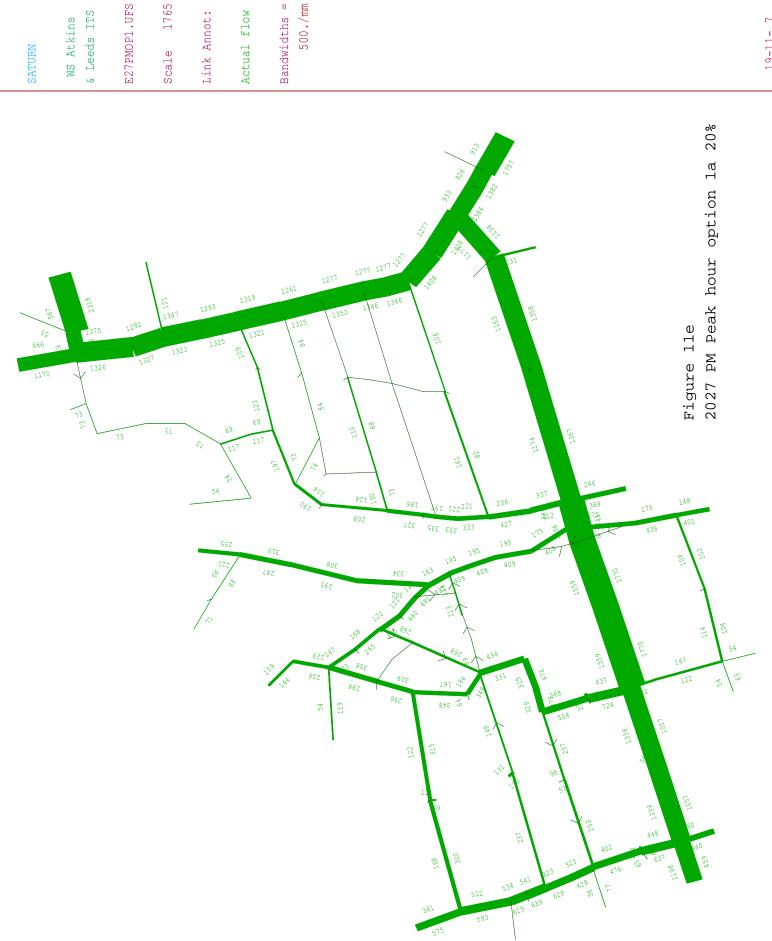


2027 AM Peak Hour Option 1A Network 26-11-07



SCOTT WILSON 19-11- 7

2027 PM Option 1A 0 percent 19-11-07



SCOTT WILSON 19-11- 7



2027 AM Peak Hour Option 1A Network 26-11-07

SCOTT WILSON



11.3 Option 2 – Closure of The Avenue

In this option the section of Rowe Street between Trelawney Street and The Avenue and The Avenue between Rowe Street and Hillview Lane has been closed off to all traffic for conversion into a pedestrian mall. In both AM and PM peak hours over 600 cars are redistributed across the access roads within the Town Centre.

The Link Volume Difference Plots shows that a positive number is the increase in traffic because vehicles need to re-route as The Avenue is closed. As the Figure shows that the rerouting is clear.

Figures 12a to 12f detail the outputs of this option.

11.4 Option 3 – Extend Trelawney Street

This Option (see Figures 13a-13f) involves the extension of Trelawney Street from Rowe Street to Hillview Lane to provide improved access to the Glen Street Car Park.

The Link Volume Difference Plot for the AM Peak hour shows that a positive number is the increase in traffic because vehicles because of the new road link. A negative number is a reduction of traffic because a new road link is another route alternative.

The new Trelawney Street Road link will have the expected two-way traffic volumes in the 2027 forecast year:

- In the AM peak hour 140 cars; and
- In the PM peak hour 350 cars.

These traffic volumes are modest.

11.5 Option 4 – Hillview Lane Two-Way

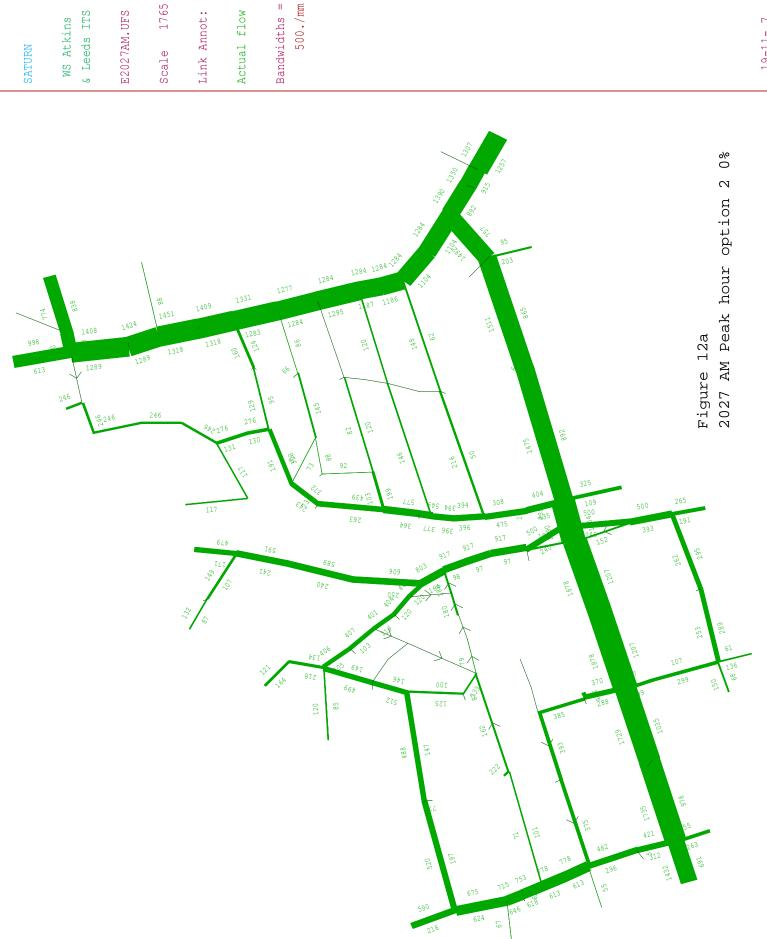
This option involves the reconfiguration of traffic in Hillview Lane to permit two way traffic all the way between Shaftsbury Road and West Parade (see Figures 14a-14f).

The Link Volume Difference Plot for the AM Peak hour shows that a positive number is the increase in traffic because of the new road link. A negative number is a reduction of traffic because a new road link is another route alternative.

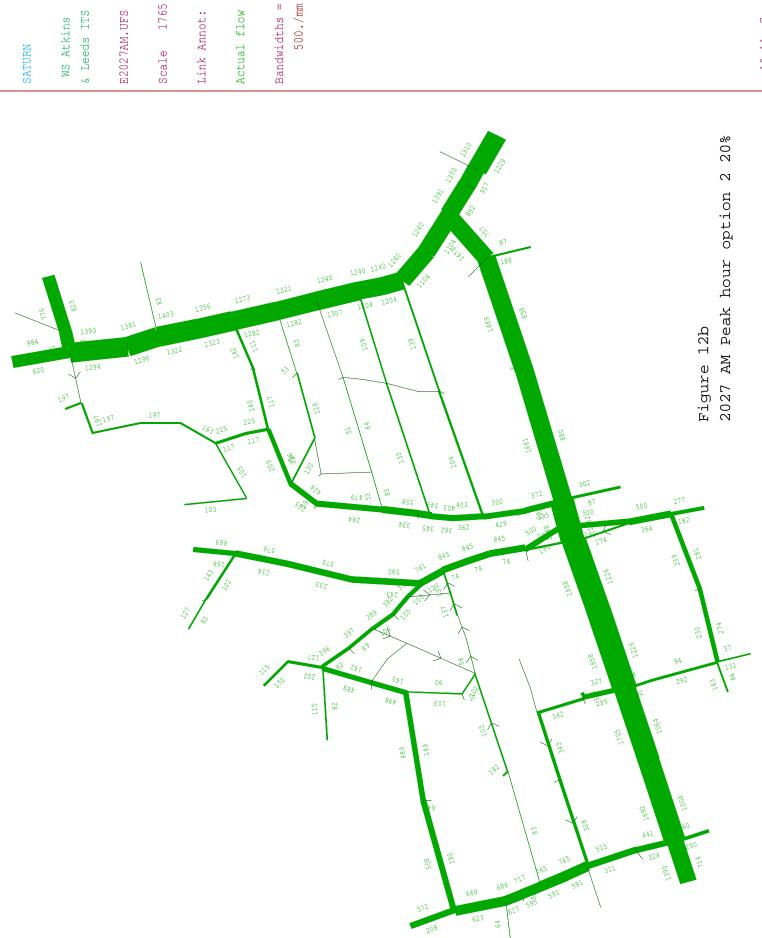
Allowing Hillview Lane eastbound (west of The Avenue) access leads to the following traffic volumes in the 2027 forecast year:

- In the AM peak hour 147 cars;
- In the PM peak hour 174 cars.

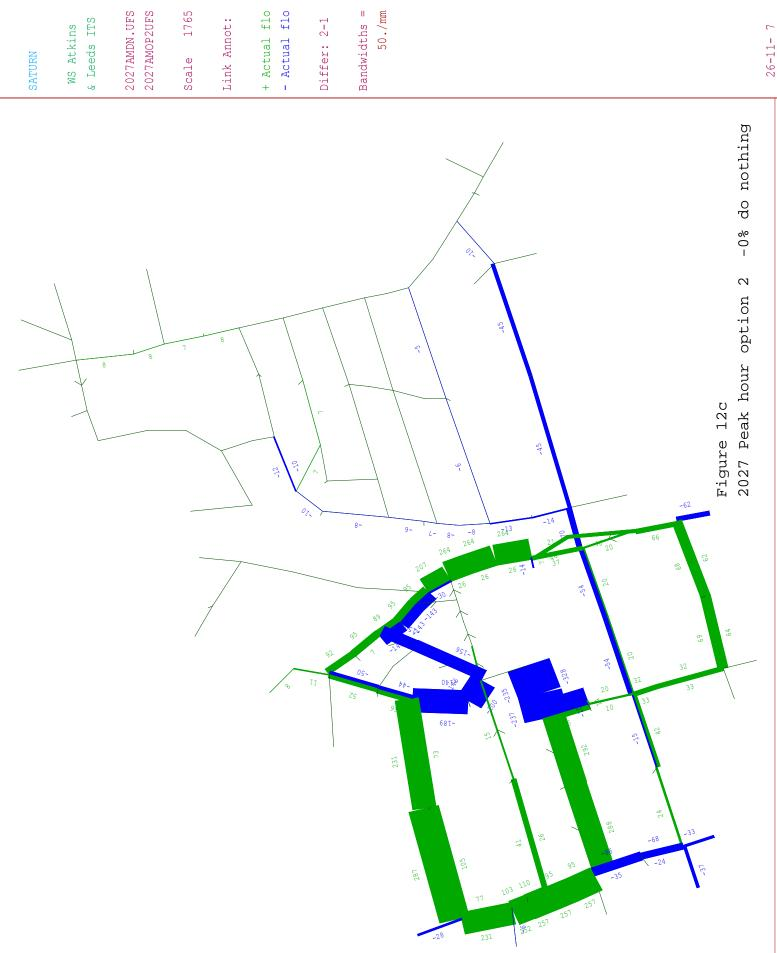
These traffic volumes are modest and overall improve access to the town centre.



SCOTT WILSON 19-11- 7

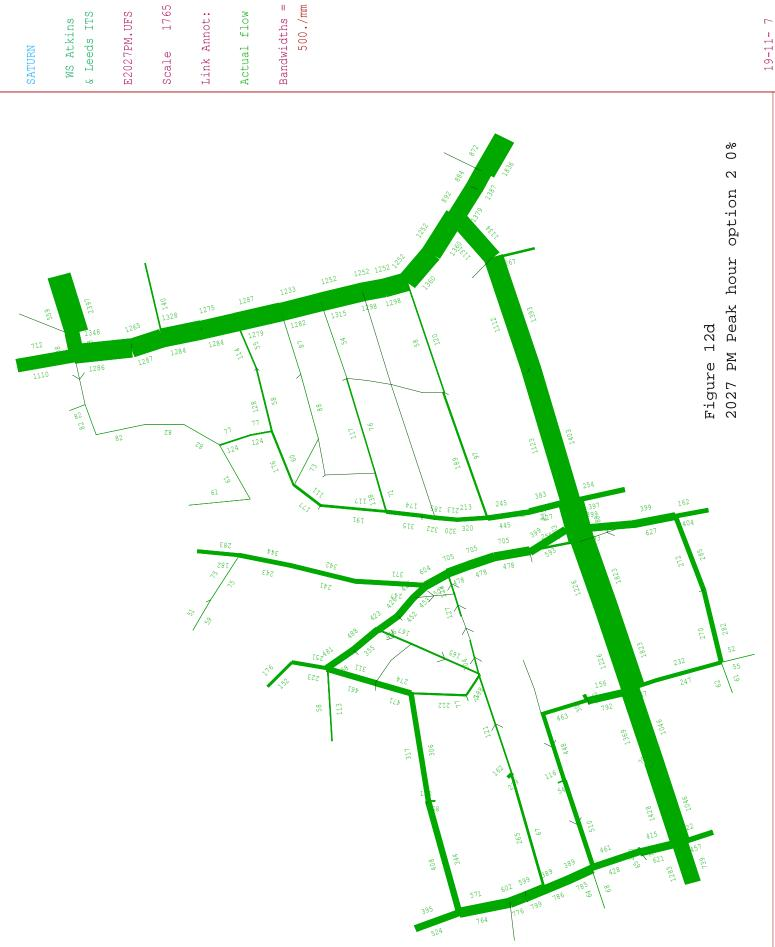


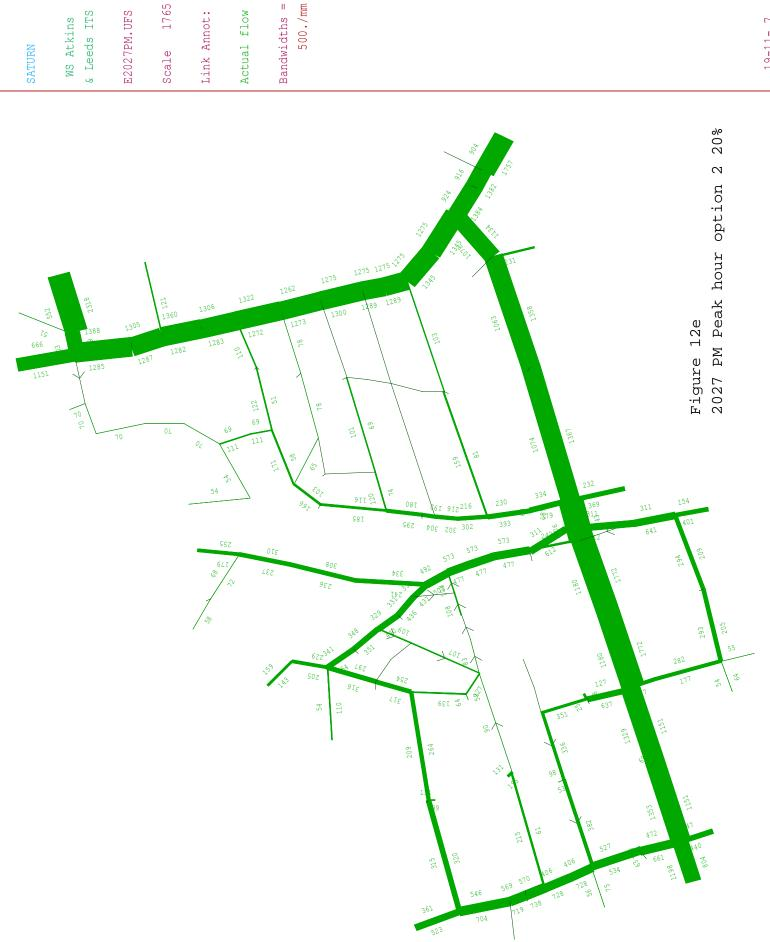
SCOTT WILSON 19-11- 7



1765

SCOTT WILSON





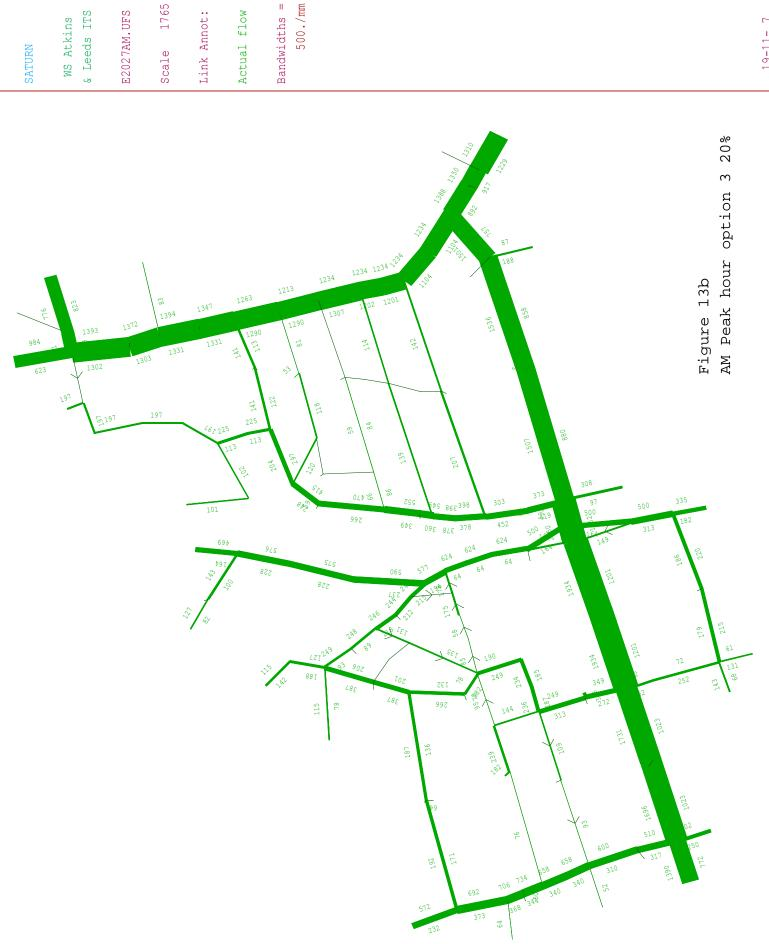
SCOTT WILSON 19-11- 7



SCOTT WILSON



2027 AM Peak Hour Option 3 0 percent 19-11-07

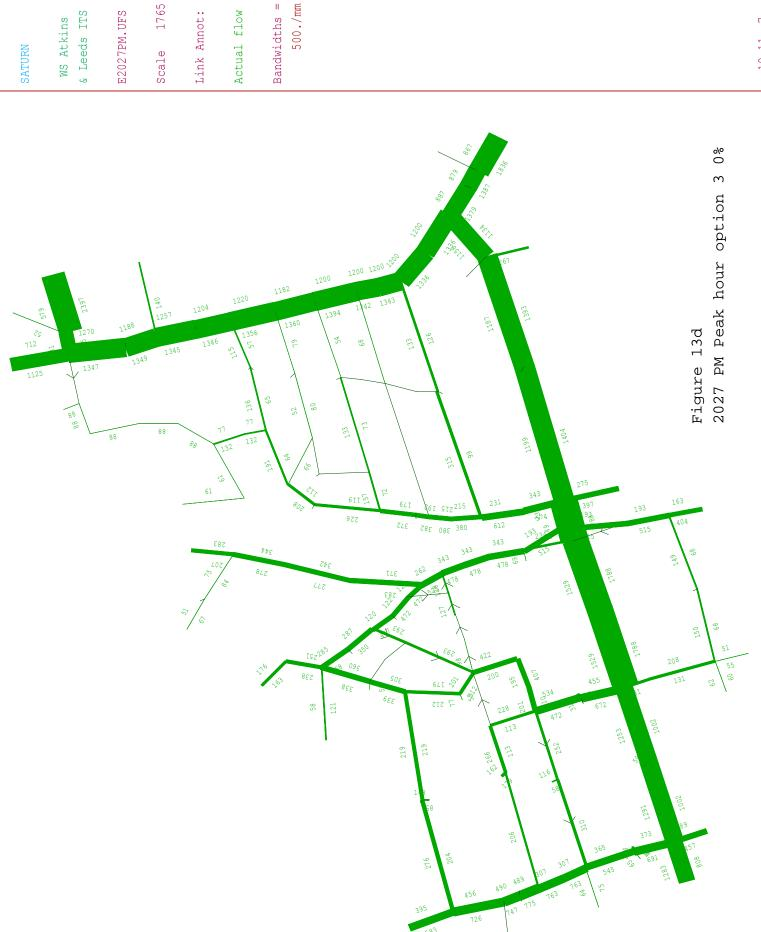


19-11- 7

2027 AM Peak Hour Option 3 20 percent 19-11-07



26-11-7 SCOTT WILSON



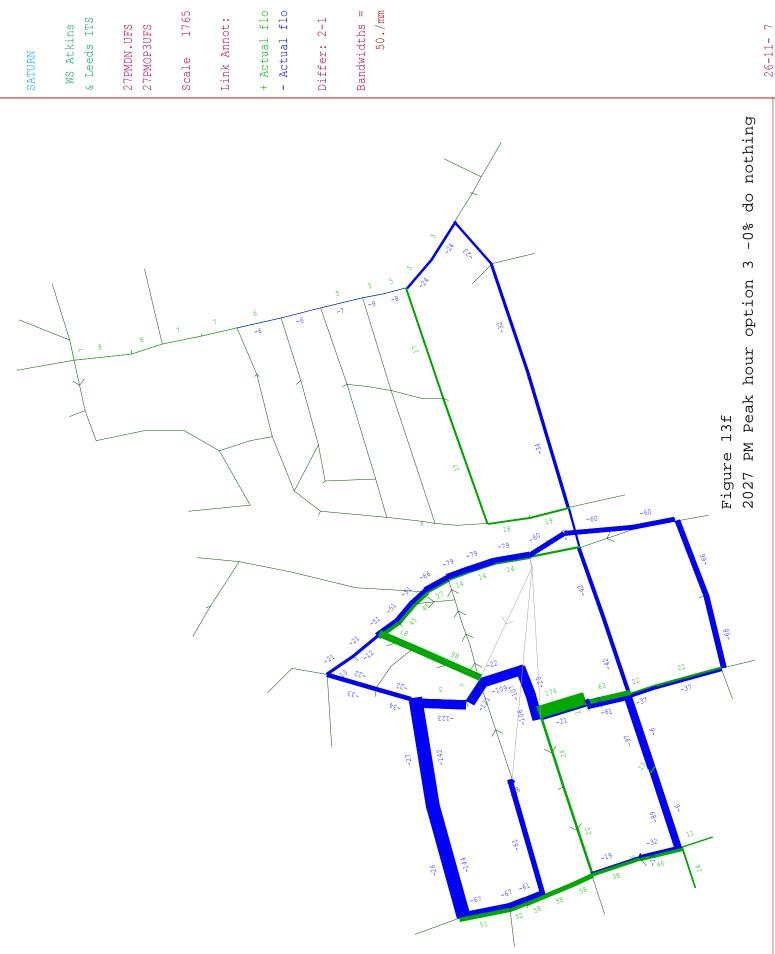
2027 PM Peak Hour Option 3 0 percent 19-11-07

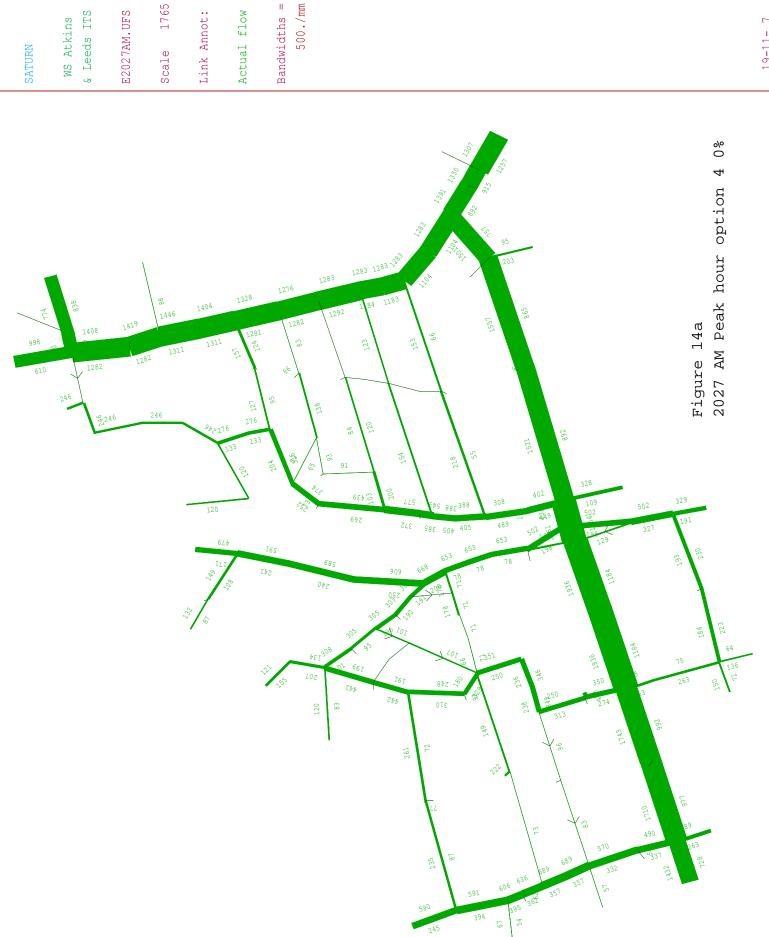


2027 Pm Peak hour option 3 20 percent 19-11-07

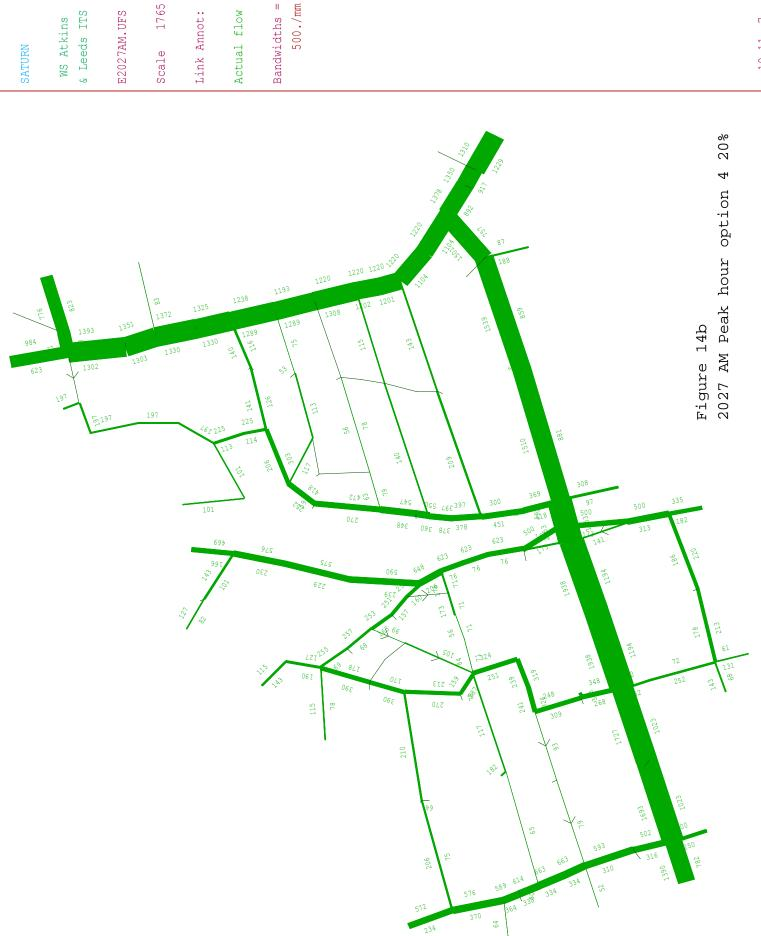
Pg 78

SCOTT WILSON 19-11- 7

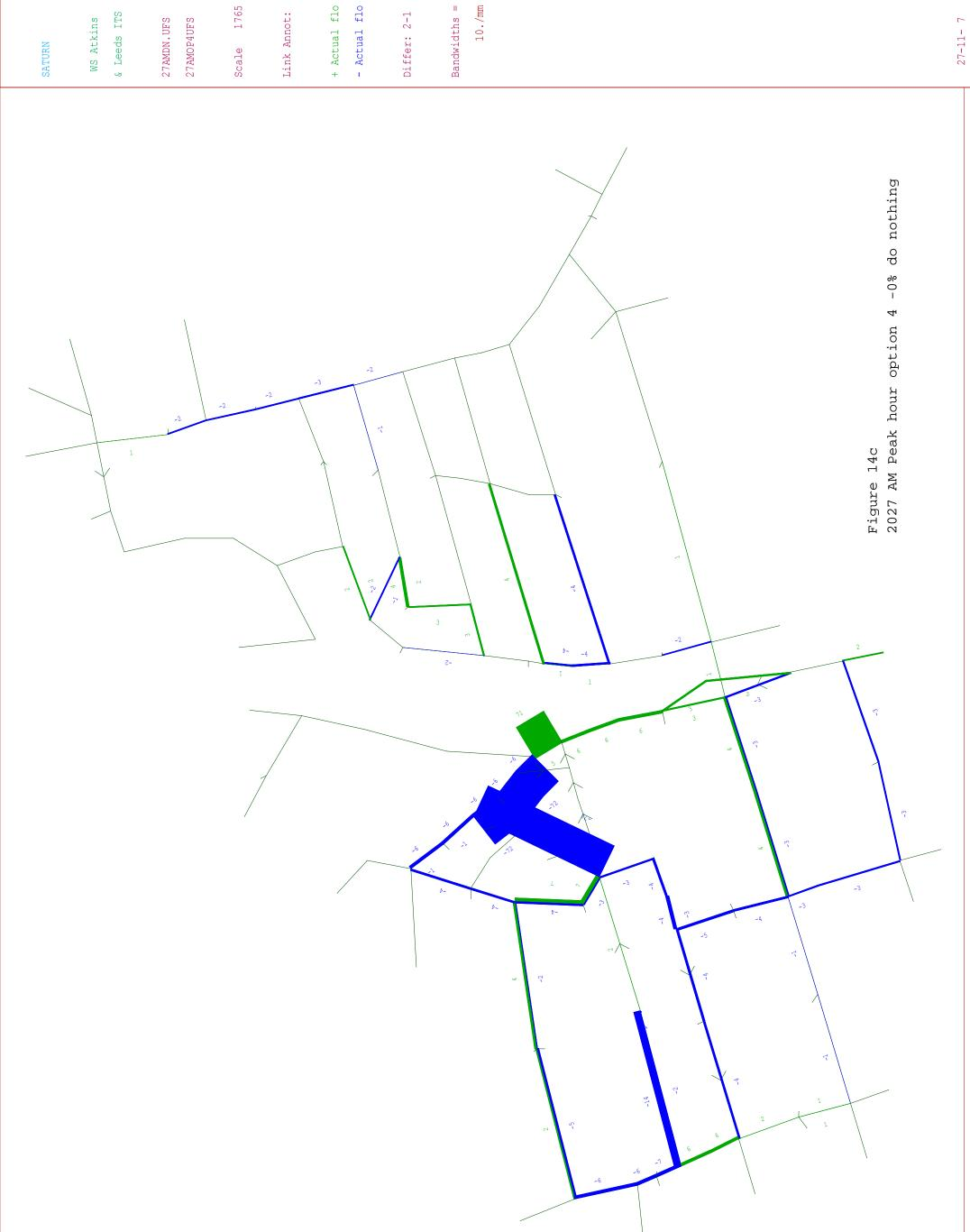




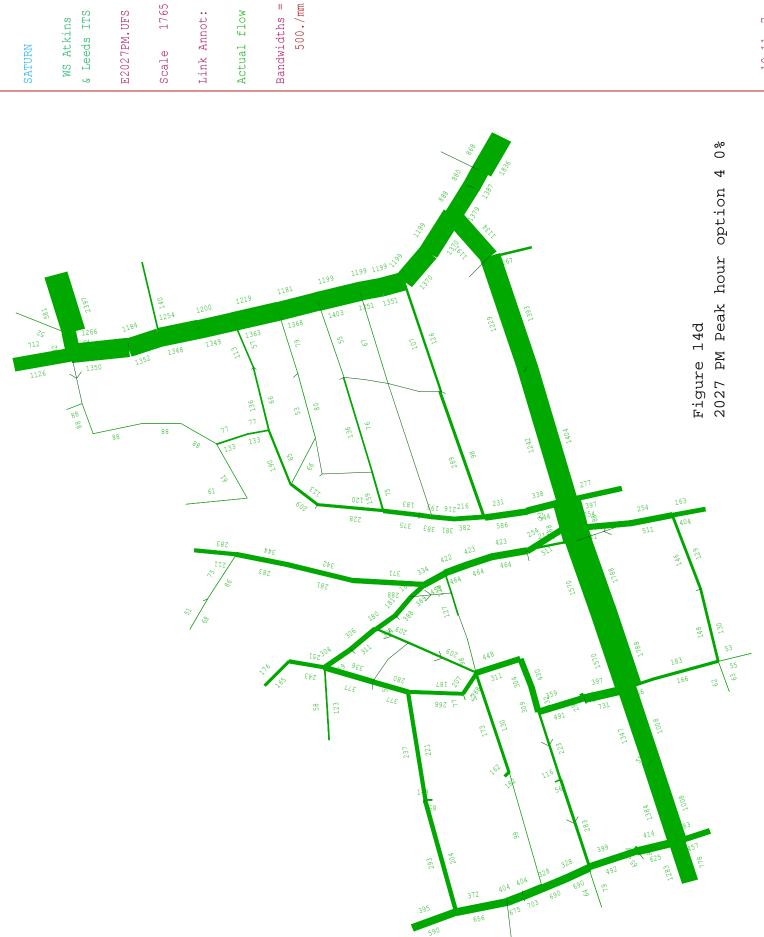
SCOTT WILSON 19-11- 7



SCOTT WILSON 19-11- 7



SCOLT WILSON



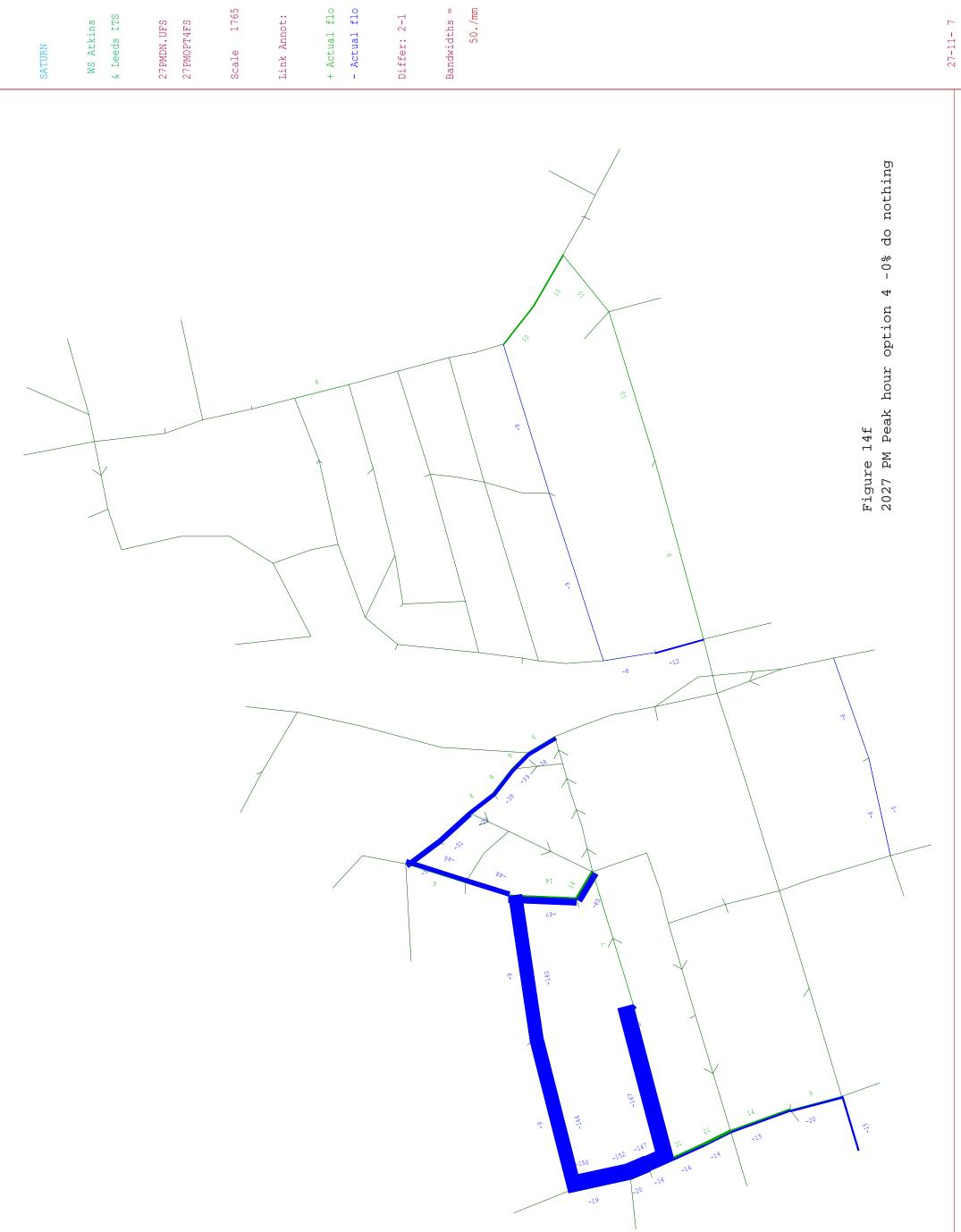
SCOTT WILSON 19-11- 7



2027 Pm Peak Hour Option 4 20 Percent 19-11-07

Pg 84

SCOTT WILSON 19-11- 7



SCOTT WILSON



11.6 Option 5 – Right Turn from Trelawney Street

This option (see Figures 15a-15f) comprises of providing additional capacity at the Trelawney Street/Rutledge Street intersection by the introduction of a right turn ban on the southern approach to the intersection.

The right turn bay from Trelawney Street will carry the following additional traffic in the 2027 forecast year:

- In the AM peak hour 20 cars;
- In the PM peak hour 57 cars.

The provision of a right turn lane provides minimal increase in traffic using this lane.

11.7 Option 6 – Left turn lane into West Parade

Option 6 (**Figures 16a-16f**) assesses the merits of introducing a left turn lane from Rutledge Street westbound onto West Parade to allow vehicles to access the Eastwood town Centre without having to traverse Trelawney Street and Rowe Street.

The new left turn into West Parade will have the expected traffic volumes in the 2027 forecast year:

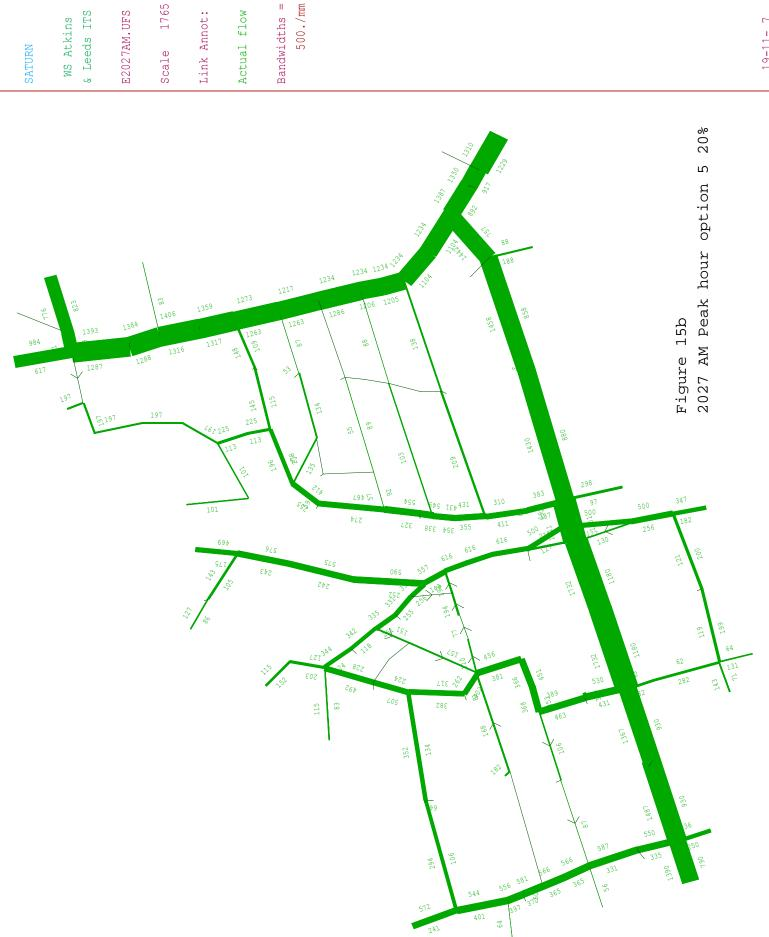
- In the AM peak hour 62 cars;
- In the PM peak hour 195 cars.

The provision of a left turn into West Parade redirects traffic that would otherwise turn left in Trelawney Street south and travel along Clanalpine Street and then onto West Parade underpass into East Eastwood.

Figures **17a** and **17b** detail the options tested as detailed above.



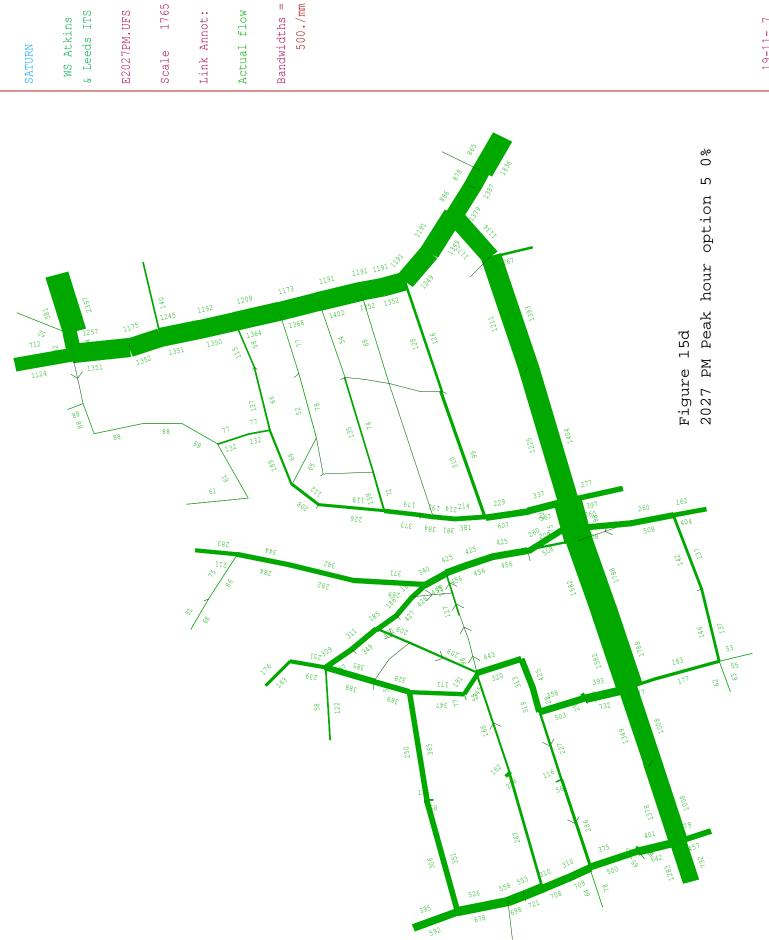
SCOTT WILSON



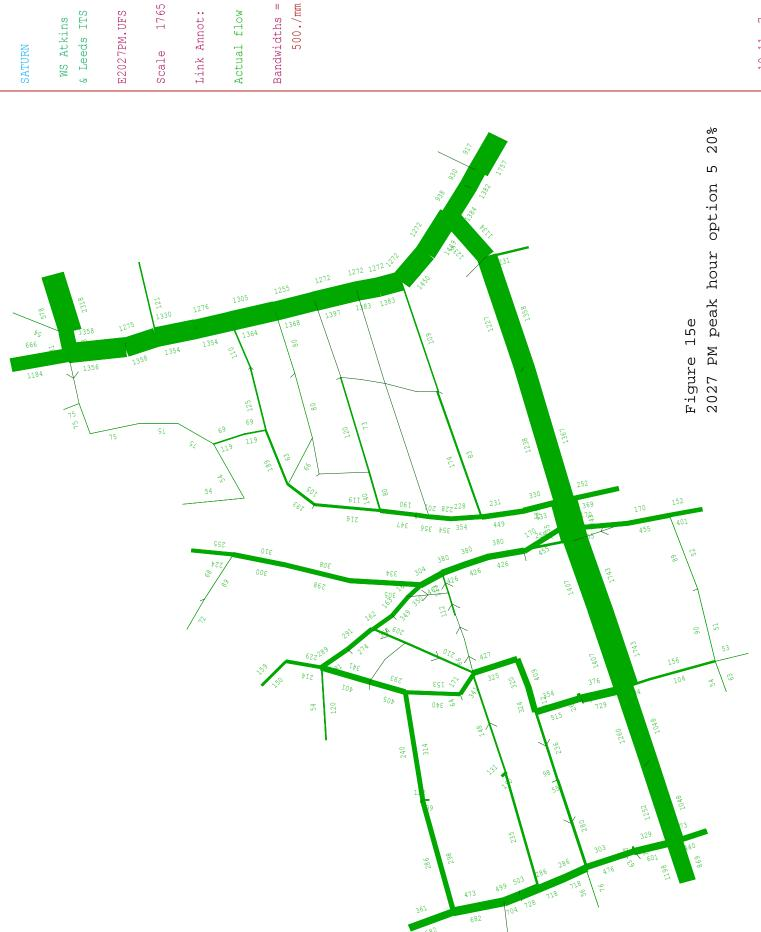
SCOTT WILSON 19-11- 7



:



SCOTT WILSON 19-11- 7

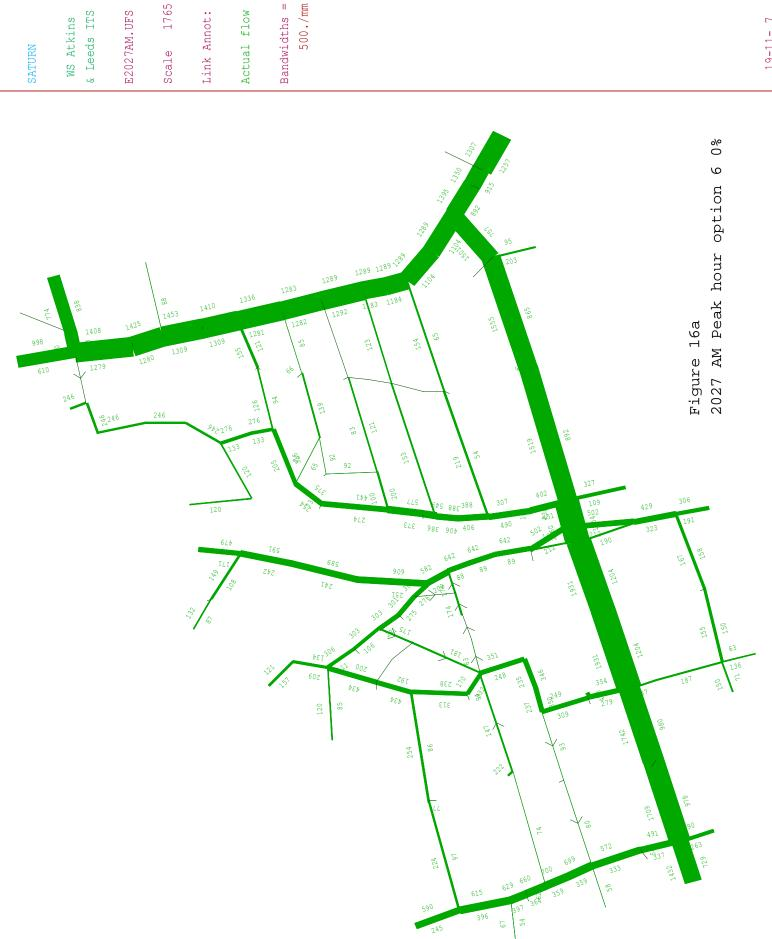


2027 Pm Peak Hour Option 5 20 percent 19-11-07

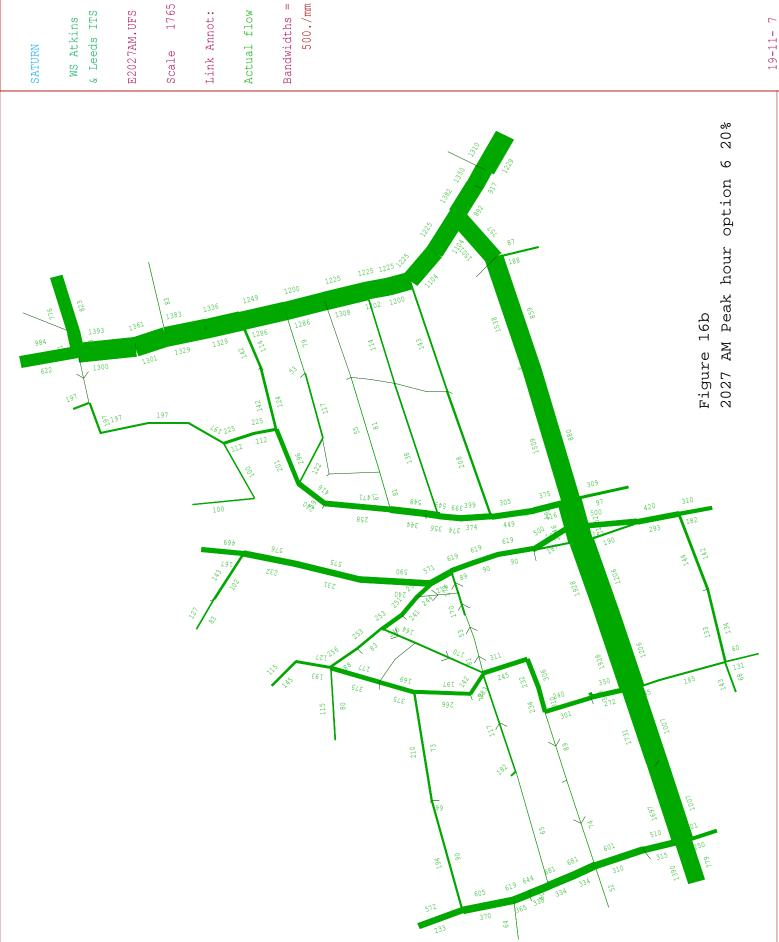


27-11- 7

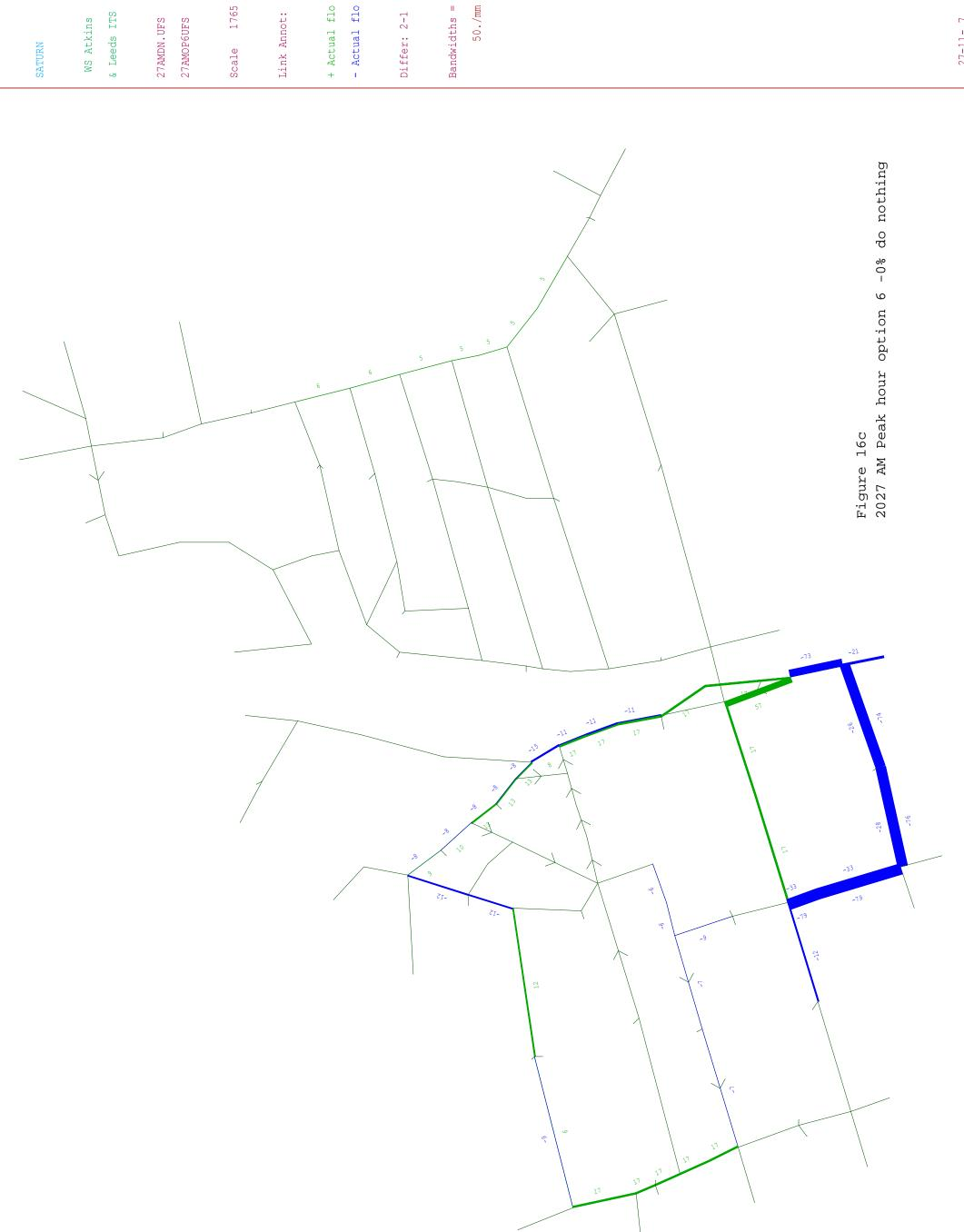
SCOTT WILSON



SCOTT WILSON 19-11- 7

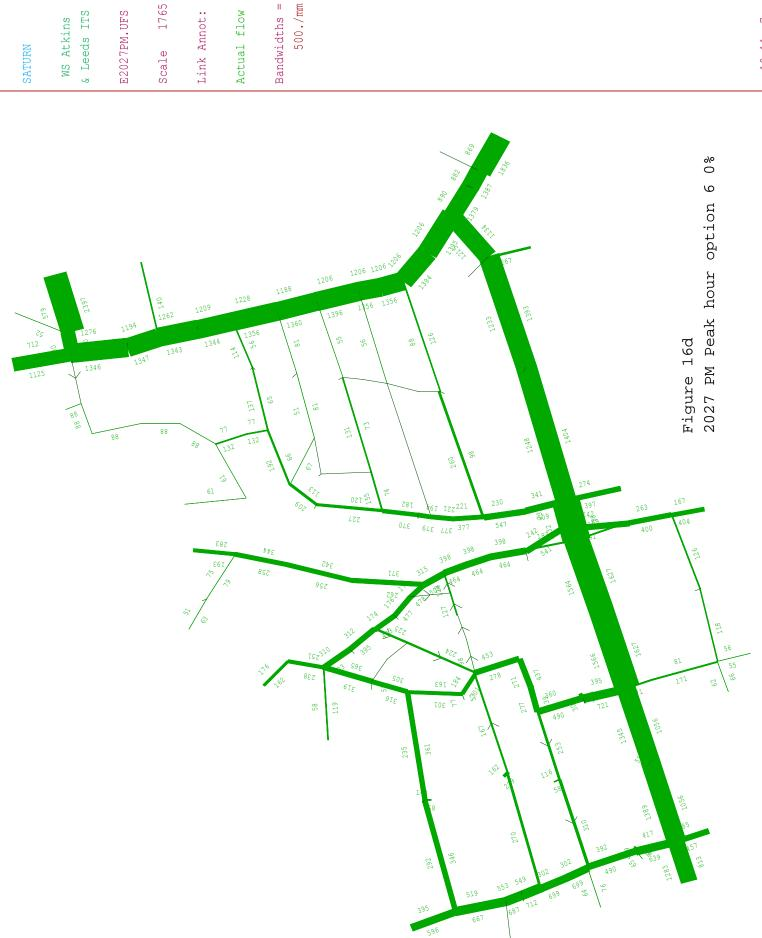


SCOTT WILSON

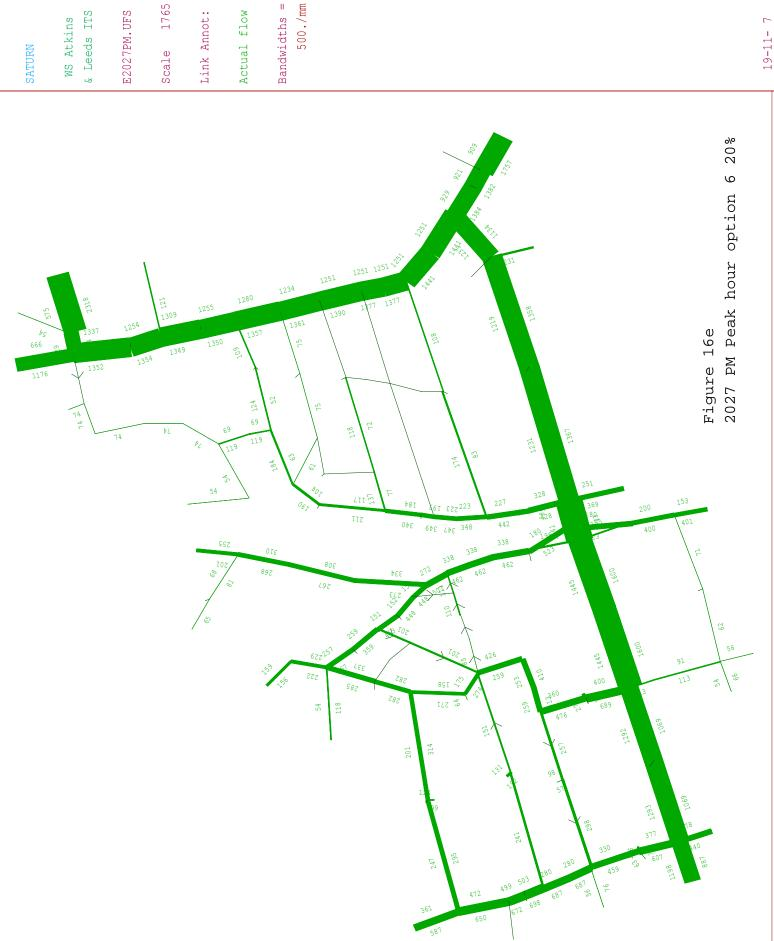


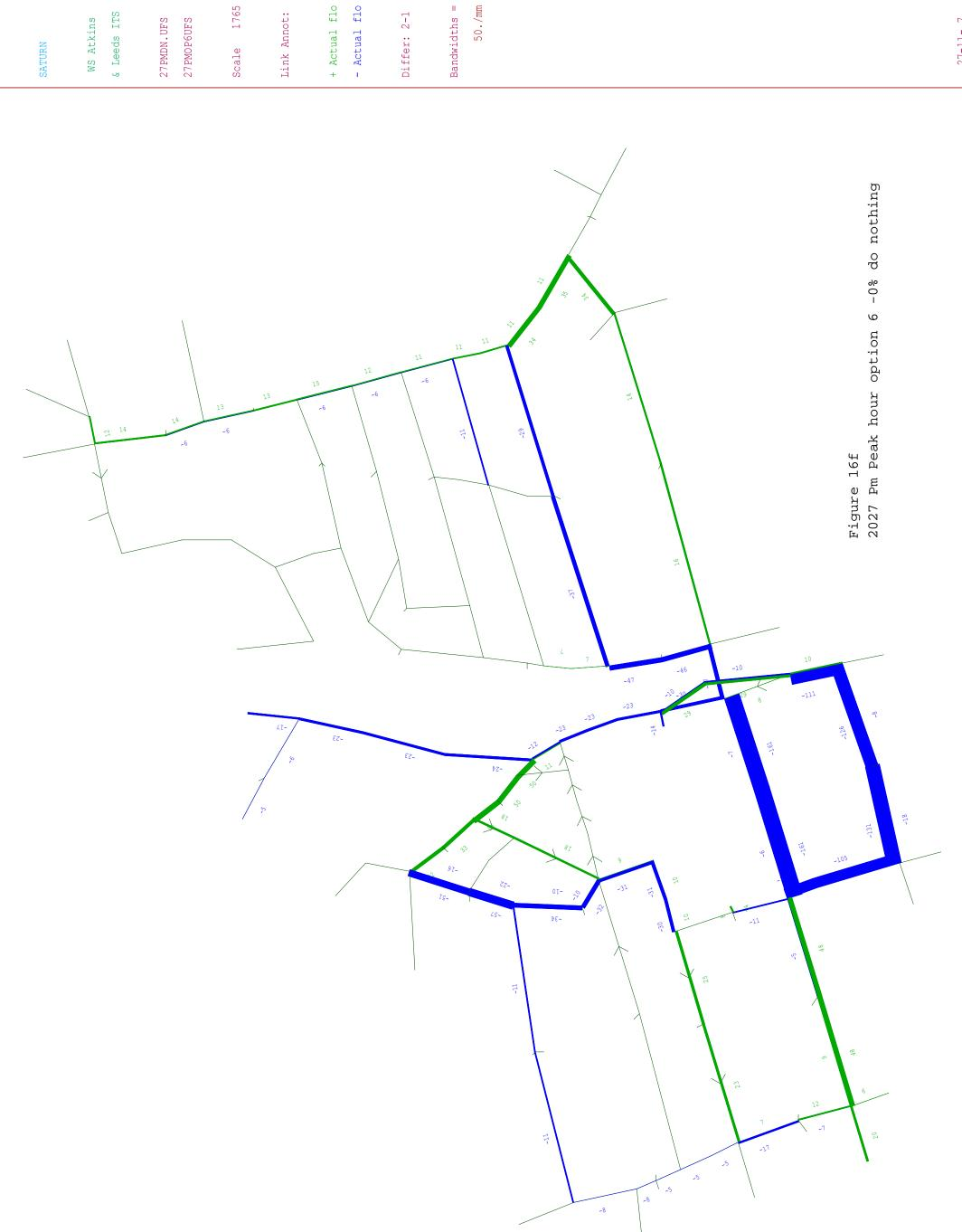
27-11- 7

SCOTT WILSON



SCOTT WILSON 19-11- 7

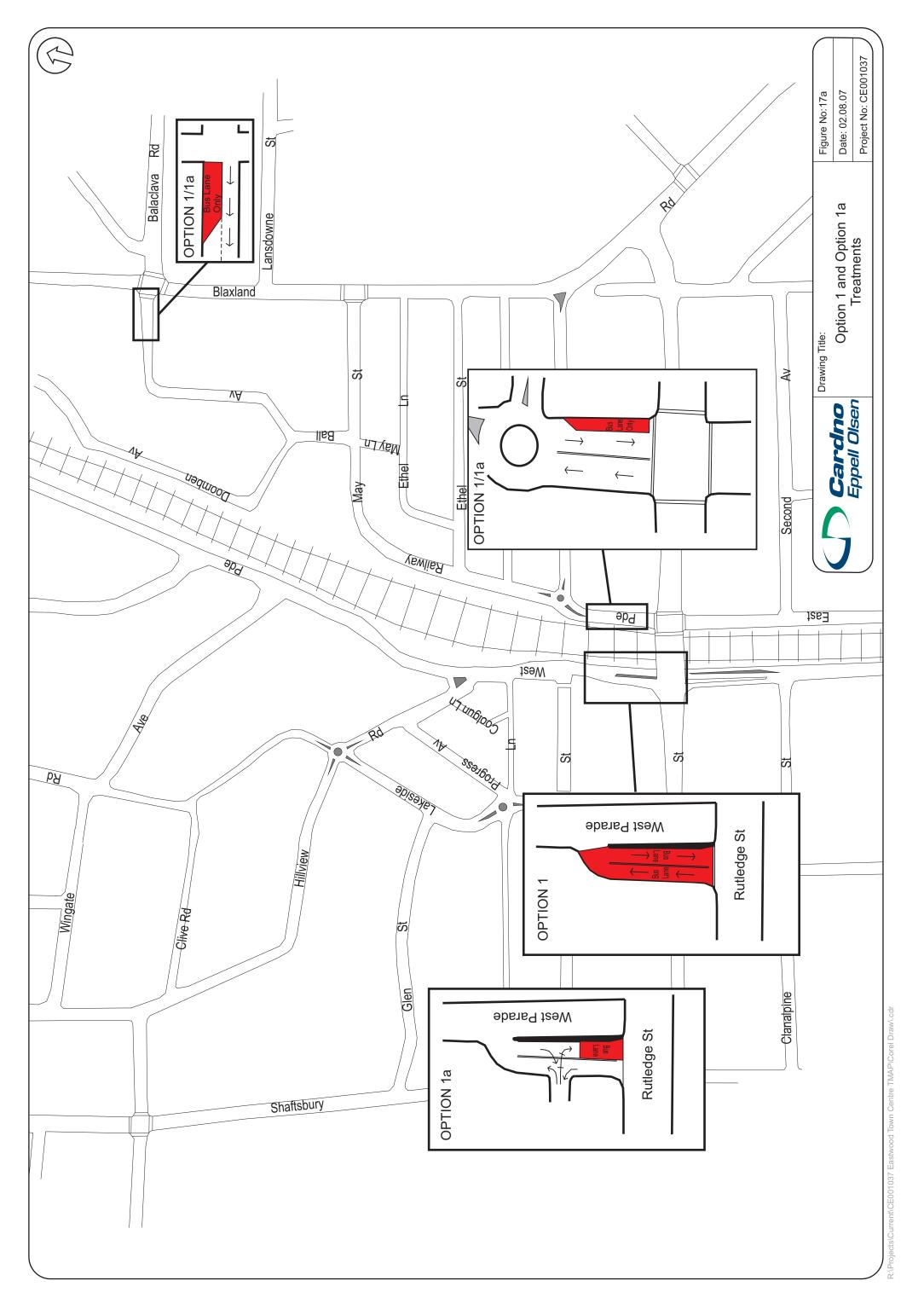


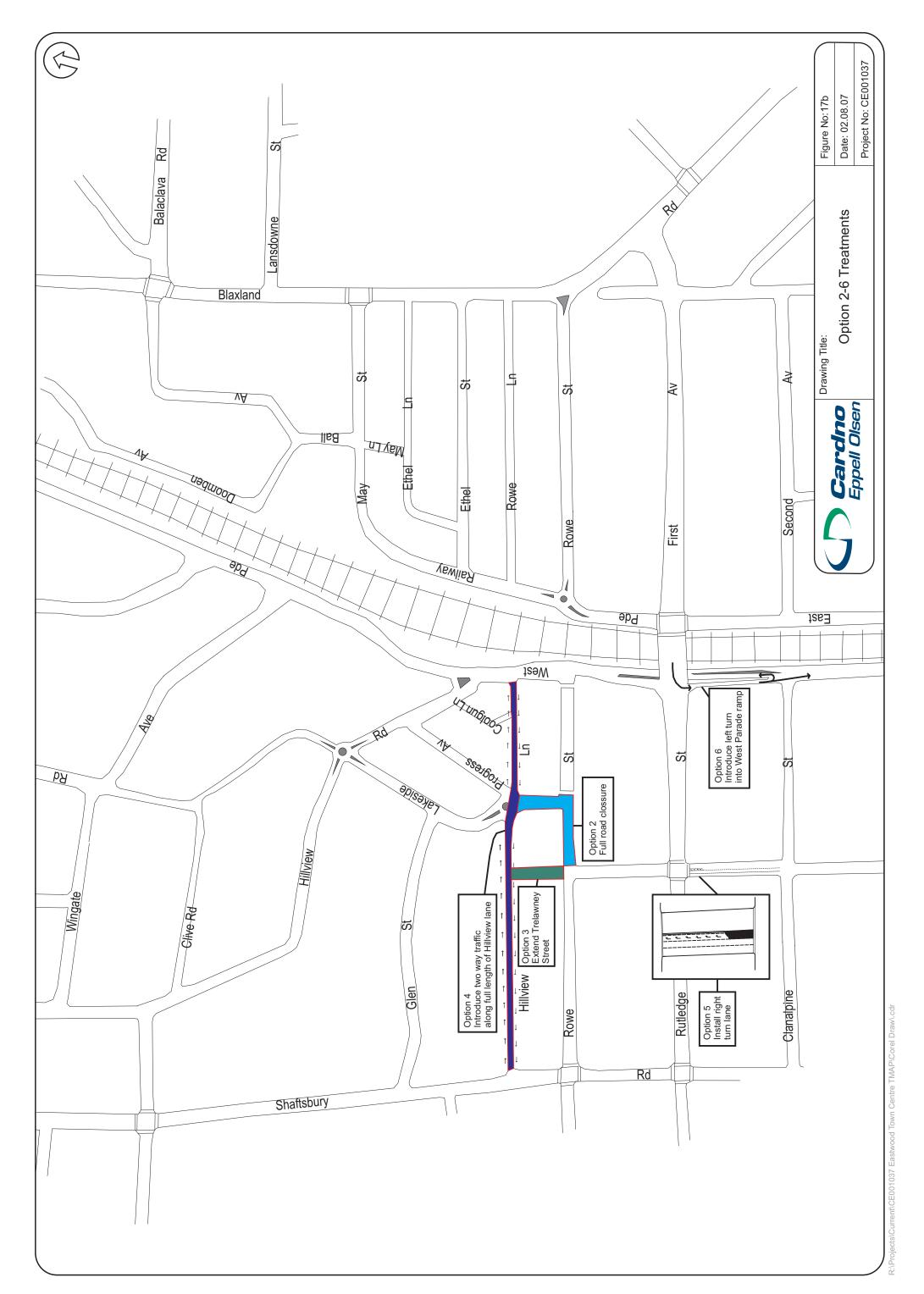


27-11- 7

SCOTT WILSON

2027 Pm Peak Hour Do Nothing Network 27-11-07







12.0 SIDRA INTERSECTION ASSESSMENT

From turning volumes derived from the SATURN modelling detailed above the performance of the intersections have been assessed under each of the 2 scenarios and 6 options. The outputs are detailed in the attached tables.

Year 2027 Base Case

A Year 2027 base case which assesses the intersections under their existing layouts loaded with year 2027 traffic volumes is detailed in Table 12.1. This analysis indicates that the road network will be at capacity at some 6 intersections in the Town Centre leading to excessive delays.

- Shaftsbury Road/ Glen Street;
- Shaftsbury Road/ Rutledge Street;
- Trelawney Street/ Rutledge Street;
- Rutledge Street/ West Pde Ramp;
- Blaxland Road/ Balaclava Road; and
- Blaxland Road/ First Avenue.

The main findings of the intersection analysis for the various options are as follows with detailed data provided for each of the Options and scenarios in **Appendix C**.

By reducing vehicle trips as defined in Scenario 1 the Town Centre traffic is reduced resulting in improved intersection performance and reduced delays (fewer intersections are at capacity) and any measures to reduce car dependency are strongly supported.

Option 1 - Bus lanes

The road network in general can cater for the introduction of Option 1 Bus Lanes however, buses making a left turn out of West Parade onto Rutledge Street will still be subjected to considerable delays. The queue lengths and average delays will be considerably reduced during the AM and PM peak periods as general traffic will not impede the buses. With this option, the signalised intersections at Trelawney Street/Rutledge Street and Blaxland Road/Balaclava Road resulted in Level of Service B in the PM peak and Blaxland Road/First Avenue resulted in Level of Service C in the PM peak period. Significant improvements were achieved as compared to the existing network analyses which revealed a Level of Service F for the 3 intersections mentioned above. An option of providing bus priority is supported on the West Parade ramp but will need to be modified to not impede traffic accessing the Shopping Centre Car Park. The modified bus priority road network is assessed in Option 1a.

Option 1a - Modified Bus lanes

A modified bus priority road network was modelled which included a bus only section of the West Parade ramp between the shopping centre access and Rutledge Street. This option maintains full access to the shopping centre from West Parade but does not permit traffic heading southbound along West Parade to access Rutledge Street.



At the intersection of First Avenue/East Parade/Railway Parade a bus lane has been added on the northern approach (East Parade north leg heading southbound) and general traffic has been reduced to one lane at this location. At the Ball Avenue/Balaclava Road/Blaxland Road intersection a bus only eastbound lane has been added to the western approach to the intersection in Ball Avenue.

Similar results to Option 1 were achieved, however, unlike Option 1, it is important to note that with Option 1a, significant queue lengths are expected at the intersection of Rutledge Street/West Parade Ramp.

Option 2 - Closure of The Avenue/Rowe Street

Option 2 Closure of The Avenue/Rowe Street results in excessive delays at a considerable number of intersections and is not recommended. The redistributed traffic cannot be catered for by the road network. Analyses showed an improvement for the intersection performances of Blaxland Road/Balaclava Road and Blaxland Road/First Avenue which achieved a Level Of Service B and C respectively during the PM peak period, however, the road closure will cause major delays at the intersection of West Parade/Hillview Lane and Blaxland Road/Rowe Lane, performing at a Level of Service F.

Option 3 - Trelawney Street Extension

This option provides an alternative parking access to any new development at the current Glen Street Car Park site and would reduce traffic volumes marginally in the area with most pedestrian activity through Lakeside Drive and The Avenue but does result in capacity constraints with 3 intersections exhibiting large delays:

- Shaftsbury Road/ Glen Street;
- Shaftsbury Road/ Rutledge Street; and
- Rutledge Street/ West Parade Ramp.

Level of Services improved for the intersections of Trelawney Street/Rutledge Street, Blaxland Road/Balaclava Road and Blaxland Road/First Avenue as compared to the 2027 estimated traffic volumes on existing road network. This option, however, is not recommended, as it would require acquisition of a strata shopping mall and considerable utility adjustments. The estimated cost is around \$10 million.



Option 4 - Hillview Lane Two-Way

The road network can generally cater for this upgrade and given its opportunity to provide additional access points to the town centre is supported. The road widening will also result in additional on-street parking and provide improved loading opportunities for businesses. SIDRA intersection analyses revealed similar improvements for both AM and PM peak periods in Level Of Services mentioned for Option 3. Trelawney Street/Rowe Street & Blaxland Road/First Avenue perform at a Level of Service B in the PM peak period while the intersection of Blaxland Road/Balaclava Road operates at a Level of Service C in the PM peak period with the Option 4 road network.

This option would only be achieved over the long term through land dedication and construction as each adjacent private lands are developed.

Option 5 - Right Turn from Trelawney to Rutledge Street

Analyses showed that the right turning bay reduces the intersection delays and queue lengths significantly. With the right turn bay, the operation of the Trelawney Street/Rutledge Street improved from Level of Service F to Level of Service B.

This option, however, does not provide significant benefits and is not worth pursuing. The right turn bay from Trelawney Street will only carry a small amount of additional traffic in the future and is not considered a viable measure.

Option 6 - Left Turn into West Parade

Traffic distribution from this option indicates generally good operational performance of intersections at Trelawney Street/Rutledge Street, Blaxland Road/Balaclava Road and Blaxland Road/First Avenue with improved level of services, short delays and queue lengths. Although this option will provide benefits in accessing the Town Centre it is not physically possible to allow this movement due to vertical and horizontal alignment constraints and is therefore not recommended on road design and cost constraints grounds.



Table 12.1: Intersection Performance with 2027_Base Volumes

Intersection	Intersection Control	2027_Base AM Peak				2027_Base PM Peak			
		Degree of Saturation	Delay (s)	Level of Service	Back of Queue (m)	Degree of Saturation	Delay (s)	Level of Service	Back of Queue (m)
Shaftsbury / Glen	Give Way (N-S)	0.269	18.7	В	9	>1.000	>120	F	>250
Shaftsbury / Rowe	Traffic Signals	0.405	21.3	В	91	0.636	31.7	С	111
Shaftsbury / Rutledge	Traffic Signals	>1.000	>120	F	>250	>1.000	114.1	F	>250
Trelawney / Rowe	Give Way (E-W)	0.442	11.7	Α	25	0.456	12.1	А	27
Trelawney / Rutledge	Traffic Signals	>1.000	29.3	С	241	>1.000	>120	F	>250
Hillview Rd / Lakeside	Roundabout	0.298	8.3	Α	17	0.229	8.4	А	10
Lakeside / Glen	Give Way (N-S)	0.439	14.2	Α	24	0.400	16.9	В	19
West Pde / Hillview Rd	Give Way (N-S)	0.376	3.7	Α	26	0.261	6.1	Α	14
West Pde / Hillview Ln	Give Way (N-S)	0.320	15.8	В	12	0.411	24.7	В	17
Hillview Rd / Coolgun	Give Way (N-S)	0.160	10.4	А	19	0.055	14.8	В	9
Rutledge / West Pde Ramp	Give Way (N-S)	>1.000	>120	F	>250	>1.000	>120	F	>250
Clanalpine / West Pde	Give Way (N-S)	0.293	11.8	Α	11	0.320	118.8	А	13
Railway Pde / Rowe Ln	Give Way (N-S)	0.233	4.6	Α	22	0.189	1.9	Α	14
Blaxland / Rowe Ln	Give Way (N-S)	0.567	32.7	С	21	0.135	19.0	В	4
Rutledge / East Pde / First Ave	Traffic Signals	0.988	25.2	В	179	0.726	23.5	В	170
Blaxland / Balaclava	Traffic Signals	0.961	38.7	С	>250	>1.000	>120	F	>250
West Pde / Wingate	Give Way (N-S)	0.509	25.5	В	24	0.149	1.3	А	10
Blaxland / May	Traffic Signals	0.771	15.1	В	177	0.624	9.8	Α	111
Blaxland / Rowe St	Give Way (N-S)	0.525	25.5	В	21	0.148	18.2	В	4
Railway Pde / Rowe St	Roundabout	0.278	5.7	Α	16	0.312	7.1	А	19
Blaxland / First	Traffic Signals	1.000	34.3	С	197	>1.000	82.5	F	>250
May / Ball	Give Way (E-W)	0.402	14.0	А	21	0.136	13.9	А	5
Lakeside / Progress	Roundabout	0.119	9.9	Α	6	0.226	9.9	Α	12

^{*}Results for the approach with the highest delay are presented for give-way intersections. (Please refer to Table 7.2 to compare with existing situation)

CE001037 071008 JS/CL 104



RECOMMENDATIONS



13.0 PEDESTRIAN ACCESS AND MOBILITY PLAN

13.1 Land Use Releases and Traffic Volume Growth

Substantial growth in residential and commercial floor space is planned for Eastwood in the near future as summarised in *Table 10.3*. This will have implications on the growth of traffic volumes, which will be generated on Eastwood streets.

To address the existing and future pedestrian need, and encourage walking instead of short distance vehicle trips, the pedestrian environment requires substantial upgrading. Traffic management devices such as roundabouts and signals will also necessarily address pedestrian crossing needs within their design.

13.2 Existing Situation

Eastwood Town Centre is bounded by a number of major roads, including Blaxland Road, Rutledge Street/First Avenue and Shaftsbury Road. These roads provide a definitive boundary for the town centre. These roads are generally high volume traffic roads with limited pedestrian and cycle provision. Running north-south through the town centre is the Northern suburban rail line (i.e. North Sydney to Hornsby). The bisection of the centre by the rail line creates clear east and west town centre precincts. These two town centre precincts also display significantly different characteristics.

On the western side of the town centre, there is a focus on pedestrian movement and amenity. Pedestrian priority treatments are particularly focused around the streets adjacent to the rail station. The key pedestrian activity areas are: adjacent to the train station, along Rowe Street and the pedestrian mall, and along Progress Avenue and Lakeside Road. Progress Avenue in particular is highly active due to the land uses located along it (i.e. restaurants, cafes, shopping). Some of the features on the western side of the town centre include:

- Pedestrian mall along Rowe Street, between West Parade and the Avenue;
- Zebra crossings at either end of the pedestrian mall;
- Zebra crossings at key pedestrian areas along Progress Avenue, Lakeside Road and Rowe Street;
- Bicycle parking facilities in key activity areas (e.g. near library, restaurants and cafes);
- A signed regional cycle route (however no designated facilities);
- Local cycle routes.

On the eastern side of the rail line, the town centre becomes more focused on traffic movements rather than pedestrians and cyclists. Only two zebra crossings are provided on this side of town, both located across Railway Parade/East Parade near the train station. The streets connecting the train station to Blaxland Road also typically have steep grades, making it difficult and less amenable for pedestrians and cyclists.



There are currently three crossing opportunities for pedestrians and cyclists to travel across the rail line. This includes pedestrian underpasses at either end of the train station and traffic signals at Rutledge Street/First Avenue/East Parade.

13.3 Constraints

The major constraint to walking and cycling within Eastwood town centre is the rail line which travels through the area. The rail line separates east from west and provides limited crossing opportunities. Existing crossing opportunities (i.e. underpasses) are unattractive and poor in terms of safety and security. Some overlooking surveillance is provided on the northern underpass on the eastern side of the rail line. This surveillance is provided from the train station platforms and a small café outdoor eating area overlooking the underpass.

On the western side of the rail line, there is a much stronger focus on traffic movements rather than pedestrians and cyclists. The location of major roads carrying through traffic on this side of town creates this traffic dominance.

Other constraints identified for pedestrians and cyclists in Eastwood Town Centre are described below:

- Currently, both sides of the town centre present less active frontages to the train station. Key activity areas are located away from the train station;
- There are steep grades on some streets on the eastern side of the town centre which can be a barrier to some pedestrians and cyclists;
- There are high traffic volumes in key pedestrian activity areas on the western side of the town centre, which creates some conflict;
- The eastern side of the town centre is characterised by long blocks. This creates a less accessible and convenient walking environment;
- There is currently no clear visual connection between the eastern and western town centre precincts;
- Streets on the eastern side of the town centre are typically wide, making it difficult for pedestrians to safely and conveniently cross. This creates less activation along the street:
- The major car parking station located off Lakeside Road is a barrier to pedestrian movements to the west, including to the park adjacent. This isolates the park from key activity areas; and
- Traffic domination on streets surrounding the town centre do not encourage pedestrian and cycle access from surrounding residential areas.



13.4 Opportunities

Some opportunities identified to address the current constraints and improve the pedestrian and cycle environment in Eastwood Town Centre are discussed below:

- A visual and physical connection could be created between the eastern and western precincts across the rail line at the end of the Rowe Street pedestrian mall;
- Hillview Lane and Coolgun Lane could be upgraded to provide a more attractive pedestrian link, thus increasing permeability and connectivity to the train station and bus interchange;
- Lanes in the eastern town centre precinct could be upgraded to provide additional pedestrian and cycle routes as well as services access;
- Mid-block links could be provided on the eastern side of the town centre to break up long blocks. This could include links through developments as well as mid-block crossing points. Crossing points could include kerb build-outs to reduce the crossing distance;
- Additional outdoor dining and retail activities could be provided either side of the train station to increase surveillance of the train station and pedestrian underpasses;
- Future development could focus on addressing the train station to activate this area and provide overlooking surveillance of the train station and underpasses;
- The car park located off Lakeside Road could be redeveloped. This would reduce vehicle and pedestrian conflicts on this road as well as present an opportunity to better integrate the park with the town centre; and
- Signalised pedestrian crossing along Lakeside Road to access Glen Street Car Park

13.5 Bike Plan

A number of regional and local cycle routes are identified in the Ryde Bicycle Strategy and Master Plan 2007 running through the Eastwood Town Centre. Existing and proposed routes include the following (where RR = Regional Cycle Route and LR = Local Cycle Route):

- Terry Road (part of RR08). This route has a designated cycle lane;
- **Hillview Road** (part of RR08). This route is signed but has no dedicated on or off road facilities:
- **West Parade** (part of LR04). This route is also signed but has no designated cycle facilities within the town centre:
- Vimiera Road (part of RR01). At the Vimiera Street/Blaxland Road traffic signals, cyclists are provided with a set phase (i.e. cycle crossing light similar to pedestrian crossing light);
- **Ball Avenue** (part of RR01). This route is signed and bicycle markings are shown on road, however there are significant space constraints with on-street parking;
- May Street/Railway Parade (part of RR01). No designated bicycle facilities are provided on these streets;
- East Parade (part of RR01). An off road shared path is provided on the western side of this corridor, south of First Avenue/Rutledge Street; and



• Rowe Street (part of RR08). No designated facilities are provided on this street.

The key constraint identified with current cycle planning around the town centre is the regional route on Rowe Street, connecting into Blaxland Road and Edgar Street. This is due to a number of factors. Firstly, Rowe Street has a steep grade travelling up to Blaxland Road which may be a barrier to casual riders. In addition, the right turn needed to get from Rowe Street to Edgar Street via Blaxland Road would not currently be achievable due to existing traffic conditions. There is currently a centre traffic island on Blaxland Road which prevents right turns out of Rowe Street. As such, reconfiguration of the road layout would be required to achieve this link. A potential alternative to this connection is Ethel Street. Ethel Street has flat grades and there are plans to provide pedestrian crossings at its intersection with Blaxland Road. This street would therefore provide a flatter connection to Blaxland Road and new traffic signals could incorporate cycle right turn movements. This would allow cyclists to travel along Blaxland Road for a short period before turning left into Edgar Street.



14.0 ENCOURAGING PUBLIC TRANSPORT, CYCLING AND WALKING

To encourage use of public transport, cycling and walking, a range of options have been identified to move towards transport sustainability in the Eastwood Town Centre. These options have also been identified in the Ryde Council Integrated Transport and Land Use Strategy.

It is important to note that, although each of the individual options may achieve some results in terms of a mode shift, it is best practice to implement a range of complementary measures in order to achieve more comprehensive, long lasting results. For example, providing major infrastructure is not enough in itself to encourage more people to catch public transport, but should also be supported through encouragement and promotion.

A package of the options will therefore need to be developed for Eastwood to address the specific needs and issues of the area and reduce residents' and workers reliance on the car. Selection of options should consider the 'carrots and sticks' approach. There should be encouragement for people to change to more sustainable modes, however there should also be disincentives for private car use in circumstances (e.g. increased parking costs). The 'carrot and sticks' approach may help to achieve the desired mode split shift from private vehicle to public transport for specific trips and for the area.

Implementation, funding and responsibility for rolling out these projects vary, this can be problematic, it would be envisaged that Council would take a lead role in engaging and kick-starting any sustainable transport options.

Possible travel demand projects could include:

- Requiring Travel Plans at new developments in Eastwood;
- Encouraging Travel Plans at existing businesses in Eastwood;
- Encouraging Travel Plans at schools in the study area St Kevin's, Eastwood Public School and Denistone East Public School;
- Car pooling engaging with a web based initiative such as Liftshare.org;
- Car clubs such as GoGet;
- Producing a Transport Access Guide (TAG);
- Working with Travel Smart to develop travel behaviour programs, these could be rolled out in businesses in Eastwood;
- Provide comprehensive travel information in a variety of formats internet, paper guides/leaflets, at bus stops, trip planners etc;
- Set up bicycle user groups (BUGS); and
- Prepare new residents information packs containing local public and active transport information – similar to those that are produced by Parramatta Council and Australia Post.



Possible infrastructure projects could include:

- Bus priority measures around Eastwood;
- Way finding signage throughout Eastwood Town Centre;
- Improvements to bus infrastructure new bus shelters, timetable information, seating, lighting and raised kerbs where appropriate;
- End of trip facilities should be incorporated into all new developments in Eastwood;
- Improve walking and cycling networks by carrying out accessibility audits, providing lighting, signage, removing barriers;

14.1 Way-Finding Signage

A way-finding signage strategy for Eastwood is a simple method to encourage and install confidence for walking, cycling or catching public transport. Signage would be provided to key destinations, walking and cycling routes, possibly public transport information, walking distances, key points of interest and so forth. Signage typically includes two types of signs, including map-based signs (i.e. 'you are here') to help orient people, and show routes and pointer/directional signs to help people along the route.

14.2 End of Trip Facilities

Bicycle parking is a cheap and effective way to encourage more people to cycle. Bike parking facilities should be provided within a development and throughout the town centre. The provision of casual parking for people travelling to an area ensures that it is convenient for them to ride to the area. A range of short stay and long stay parking should be provided for these users (e.g. inverted 'u' racks, bike cages, and lockers).

End of trip facilities (i.e. showers, lockers) should also be provided in conjunction with bike parking, particularly in workplaces. Major public end of trip facilities can also be provided in key activity areas, such as the city centre. Brisbane is currently constructing a Cycle Centre beneath King George Square in the CBD. This Cycle Centre will provide parking, showers, lockers and laundering services for commuters in the CBD. A lack of end of trip facilities for short stay and long stay users is a significant barrier to walking and cycling.

14.3 Local Bus Priority Measures

The reliability of bus services can often be a deterrent to changing travel behaviour. This is particularly the case with buses which must compete with traffic, especially in peak periods. There is therefore the potential to provide more adequately for buses through priority measures in the road network.



Some potential priority measures include:

- Dedicated bus lanes on approaches to congested intersections to enable buses to get to the front of the queue;
- Bus bypass lanes (e.g. left turn only, buses excepted);
- Bus priority at traffic signals (i.e. queue jumps);
- Bus only links;
- · Additional bus lanes, transit lanes and clearways.

The need for bus priority measures was also identified in the Sydney Metropolitan Strategy.

14.4 Improve Passenger Facilities

Improved passenger facilities at public transport stops, stations and interchanges can increase comfort and convenience for these users. Improvements can be low cost with a high gain, making it more comfortable and safe to catch public transport. Improvements may include the provision of:

- Bus shelters;
- Timetable and route information;
- Real time information (i.e. minutes to next bus);
- Directional and way-finding signage;
- Lighting at the stop/station and on key routes leading to it; and
- Improved pedestrian access to stops/stations/interchanges.

14.5 Walking and Cycling Networks

Walking and cycling are generally viable alternatives for travel over short distances. As such, short trips can be targeted for change to walking and cycling. This can be achieved by providing high quality walking and cycling networks throughout all areas, particularly with 5-10km of key activity areas. Some of the key aims in providing walking and cycling networks include the following:

- Connectivity routes should connect to surrounding networks and to common attractions and services (e.g. shopping, public transport);
- Attractiveness routes should provide a high level of amenity in the path environment to attract people to use the facility;
- Safety the network design and construction prevents against accidental and intentional injury (i.e. crime prevention through environmental design);
- Convenience the route provides a quick and easy mode of transport;
- Comfort the route and associated infrastructure (e.g. seating, shade) makes users comfortable and provides protection from the weather;
- Legibility the route is navigable and users understand the flow and function of the route (via pavement markings which include cycle logo's);



- Accessibility the route caters for all potential users, including those with limited mobility; and
- Social activity the street environment does not prioritise traffic movements and places for emphasis on an active walking environment (this is more appropriate in centres/on main streets).

Walking and cycling is also important outside of key centres and should be provided for recreational and long distance commuters. Examples of initiatives being pursued in the area include rail trails, and grade separation at major barriers (e.g. rail line, major road).

14.6 Travel Behaviour Change Programs

Travel behaviour change programs are being used increasingly throughout Australia, implemented under the TravelSmart branding in all states. TravelSmart programs encourage voluntary travel behaviour change through increasing awareness, improved access to information and other opportunities. Typical TravelSmart programs target workplaces, schools, destinations and communities. Each program operates differently, however each is data intensive, requiring detailed information about people's travel needs, particularly in the community and workplace programs. This data collection helps to identify people that are willing to change their travel behaviour and consequently to develop individualised packages of information to assist them in doing this. Information provided to participants in a communities program can include:

- Public transport timetables;
- Journey planners;
- Cycling and walking maps;
- Information on bicycle care and maintenance;
- Healthy lifestyle information;
- Local access maps (showing community facilities, cycle ways, and public transport information); and
- More personalised assistance (such as visits by public transport operators).

14.7 Bicycle User Groups

Bicycle User Groups (BUGs) are active, local groups involved in various cycling activities. Examples of some BUG activities include:

- Organise group rides;
- Organise and keep members up to date on other cycling events (e.g. Promotional events, charity rides);
- Advocacy work, including campaigning for better cycling facilities;
- Working with local councils to achieve good outcomes for cycling;
- Provide information about cycling facilities, particularly in their local areas.



BUGs are an effective way to support existing cyclists in an area as well as encourage more people to cycle in their local area and to work. In Sydney, these groups are supported by Bicycle NSW.

14.8 Employee Travel Program/Green Travel Plans

Employee travel programs, or green travel plans, are workplace initiatives undertaken by the employer and are generally appropriate in large workplaces. The aim of these programs is to provide transport options and encouragement for employees in a workplace to encourage more sustainable travel. In order to develop a comprehensive travel plan, surveys are undertaken to understand travel modes to work, JTW origins and times, barriers to using sustainable modes, and so forth. This data helps to develop initiatives that are responsive to employees needs.

Some of the minor measures that could be introduced through a green travel plan include:

- Bike parking and end of trip facilities;
- Facilitate group JTW walk and cycle travel;
- Training sessions for cyclists (including bike maintenance);
- Providing a fleet of work bicycles and/or public transport passes for employees to travel to meetings; and
- Extra leave for employees that walk/cycle to work to attend bicycle or walking community events.

Some major initiatives that could be considered in a workplace include free yearly public transport passes for employees, a free employee shuttle bus from the nearest public transport station/s to the workplace and so forth. Other measures may also need to be implemented by the employer to encourage more sustainable travel, such as flexible work hours to fit in with convenient public transport travel times.

14.9 Car Pooling

Car pooling, also known as *ride sharing*, is the sharing of a car journey by two or more people, commonly to the same destination (e.g. a workplace) or within the same area. These can be formal or informal arrangements (i.e. organised between co-workers or by a private company that matches riders). The sharing of trips, particularly by co-workers, is an efficient and cost-saving way to travel for those involved and can reduce the number of cars travelling every day. This type of travel allows people to maintain having the flexibility of a private car, whilst travelling in a more sustainable manner than if they had travelled as a single vehicle occupant.



Some potential issues that should be considered with car pooling include:

- participants require a guaranteed ride home (e.g. if they have to work late and they miss their ride, they receive a free taxi ride);
- the pooling service takes people to where they want to go;
- the service needs to be reliable (e.g. on time, regular, informed if any changes);
- social interactions should be managed to avoid potential conflict (e.g. smoking, nonsmoking, radio stations etc.);
- incentives should be provided to encourage people to participate (e.g. preferential parking at the destination);
- provide trip origin suburban/sub-regional commuter parking areas such as in the Gosford/Wyong LGAs along the approaches to the F3 freeway; and
- provide alternative travel for use during the day if necessary (e.g. shuttle service if not in walking distance to shops).

14.10 New Resident Transport Information Packages

It is important to target new home owners in new development areas as this group of the population has not yet established travel patterns and habits. A lack of information or misperceptions about sustainable travel choices are often deterrents to using these travel modes. The early provision of correct and abundant information in the form of a new home owner's package is therefore an important tool in establishing sustainable travel behaviour in growth areas.

The package is intended to an information package as well as providing incentives for sustainable travel. Examples of the contents of a home owner's package include:

- information on available public transport services;
- information on existing and proposed (including timing for delivery) pedestrian and cycle networks;
- information on cost savings associated with reduced use of a car, especially doing away with a second household car;
- a one or two year public transport pass;
- subsidised public transport passes for residents after the first one or two years; and
- a free bike with each home purchase.

These are some of the possibilities for a home owner's package. The provision of information and incentives at an early stage may greatly increase the chance to instil in new areas a culture of sustainable travel. It is assumed that sustainable transport infrastructure is in place (i.e. bike paths, footpaths, bus services etc) is in place for use.



14.11 Car Sharing

Car sharing schemes are car rental systems which have a membership basis. The vehicles can be rented out by members for long or short periods (i.e. some schemes even allow half an hour to an hour rental) at affordable rates. Rates are kept at an affordable cost. These 'user pays' systems are usually introduced in close proximity to residential and town centre areas and effectively provide a viable alternative to private car ownership. A mix of land uses will increase the type of use of the vehicles. For example, a car may be used for business trips during the day and recreational trips at nights and on weekends.

Furthermore, such a system should be supported by high quality public transport services. These systems are intended to reduce the need to own a car when it is only being used infrequently and not for day to day travel.

A car share system also needs to be easily accessible for all potential users. One of the options to increase access to the system, which is being implemented in some inner Sydney LGAs, is to provide designated on-street parking spaces for these vehicles. Designated parking means that users will always be able to find a parking space and will also make the system more visible to a wider range of users. For example, on-street parking spaces could be provided in close proximity to a public transport station to enable easy interchange.



15.0 ENGINEERING ACTION PLAN

An Engineering Action Plan has been developed to detail devices and engineering improvements for upgrading vehicular traffic, pedestrian access, cycling and road safety, in order to cater for the existing, 5 year, 10 year and 20 year horizon.

The recommended measures are engineering based. A spreadsheet of the required prioritised and costed engineering actions has been prepared and is shown in **Appendix D**. Up-to-date unit costs from Council have been used for this purpose where possible. These have been supplemented with cost estimates



16.0 RECOMMENDED TRAFFIC MANAGEMENT PLAN

The recommended traffic management improvements to cater for the 20 year horizon are detailed below and in **Figure 18**. The main features of the plan are discussed in more detail below.

16.1 Install Roundabout at Hillview Road/West Parade/Bus Interchange (T1)

The installation of a one (1) lane circulating roundabout at the intersection will provide a number of benefits including improved conditions for buses exiting the bus interchange, reduced speeds of vehicles travelling along West Parade on approach and departure of the roundabout, which provides safer pedestrian conditions. It will also improve conditions for right turning vehicles out of Hillview Road when the Bus/Rail Interchange at Eastwood is upgraded in the future, with measures identified in the Eastwood Interchange Scoping study. Although the intersection has not been assessed under roundabout control, the intersection will operate at a satisfactory level of Service.

16.2 Direction Signposting to West Parade (T2)

Under current conditions vehicles travelling westbound in First Avenue are banned from turning right into West Parade. This results in a funnelling of traffic to the right turn into Trelawney Street. There is an alternative opportunity to access the Town Centre via a series of left turn movements via Trelawney Street – Clanalpine Avenue – West Parade. This route should be signposted to provide alternative access to the Town Centre.

16.3 Conversion of Hillview Lane to two way traffic (T3)

Hillview Lane currently operates as a one way eastbound road between Shaftsbury Road and West Parade with the exception of a small section immediately east of Shaftsbury Road which permits two-way traffic along the frontage of the Child Care Centre and Council Car Park.

The main function of this road is to provide loading and delivery access to a large number of properties with back frontage to the laneway. It also services as the access to the Child Care Centre on the corner of Shaftsbury Road and to the Council owned Car Park mid-block between Shaftsbury Road and Lakeside Road.

This option could only be achieved over the long term through land dedication and construction as each adjacent private lands are developed, so that two clear trafficable lanes are in operation.

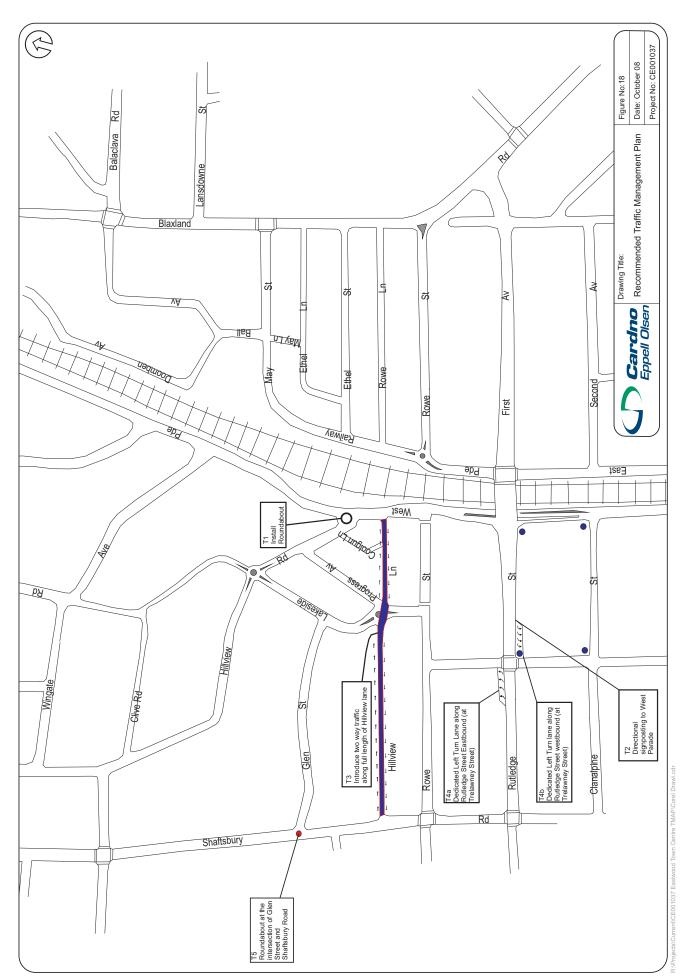


16.4 Dedicated Left Turn Lane along Rutledge Street for (a) Eastbound and (b) westbound traffic (at Trelawney Street) (T4)

- (a) The installation of a separate 3.0m wide (30m long) Left Turn Only from Rutledge Street into Trelawney Street will assist with delineation ('through' and 'turn' traffic in the kerbside lane will be separated and will provide some performance benefits at the Rutledge Street / Trelawney Street intersection). Delineating traffic on the eastbound approach to the Trelawney Street intersection (north west corner of the intersection) on Rutledge Street will assist with minimising the likely 'weaving' effect that may occur past the intersection in an eastbound direction as traffic attempts to access the Eastwood Centre from Rutledge Street (due to the entry slip lane being located some 39 metres east of the Trelawney Street intersection).
- (b) The installation of a separate 3.0m wide (30m long) Left Turn Only from Rutledge Street into Trelawney Street will assist with delineation ('through' and 'turn' traffic in the kerbside lane will be separated and will provide some performance benefits at the Rutledge Street / Trelawney Street intersection). Delineating traffic on the westbound approach to the Trelawney Street intersection (south east corner of the intersection) on Rutledge Street will assist with minimising any potential blockage if 'right' turn and 'left' turn traffic movements occur simultaneously in conjunction with pedestrian movements.

16.5 Roundabout at the intersection of Glen Street and Shaftsbury Road (T5)

To facilitate improves vehicle priority at this intersection and minimise intersection accident on adjacent approaches due to nature of this intersection and vehicles failing to 'Stop' and/or 'Give Way' (The site has been identified as meeting the criteria for National Blackspot funding and a submission has been forwarded to the RTA for inclusion, as a possible project to receive grant funding in the 2009-2010 financial year).





17.0 RECOMMENDED PEDESTRIAN ACCESS AND MOBILITY PLAN

The proposed treatments are detailed below and in Figure 19.

17.1 Implementation of a 40 km/hr speed limit in Core CBD area (P1)

A 40 km/h speed limit zone is recommended in the town centre due to the high pedestrian activity and to further promote active transport modes. Some road sections are recommended to be converted to shared zones which are shown in a separate recommendation.

The key strategy and action plans for pedestrian safety in NSW are *Road Safety 2010* and the *Pedestrian Safety Action Plan 2002-2004*. These strategic documents identify the implementation of lower speed limits in high pedestrian areas as a key pedestrian safety measure and formalise a pedestrian safety process that has evolved over many years.

The area to which the speed limit would apply includes;

- Trelawney Street between Rutledge Street and Rowe Street;
- Rowe Street between Shaftsbury Road and The Avenue;
- The Avenue between Rowe Street and Hillview Lane;
- Progress Avenue between Hillview Lane and Hillview Road;
- Lakeside Road between Hillview Lane and Hillview Road;
- West Parade between Rutledge Street and Hillview Road;
- Railway Parade between May Street and Rowe Street;
- East Parade between Rowe Street and First Avenue;
- Rowe Street between Blaxland Road and East Parade; and
- Hillview Road between Lakeside Road and West Parade.

The crash data indicates that a total of 10 pedestrian crashes have occurred in the study area over a three year period reinforcing the requirements of a lower speed limit in core area. Lower vehicle speeds result in fewer pedestrian injuries and deaths.

Signage and pavement markings will clearly define the start of the 40 km/h pedestrian area including:

- Standard 40 km/h speed signs;
- · 'Pedestrian activity' plates; and
- 40 km/h pavement numerals (i.e. roads with painted speed limit numerals).



17.2 Raised Marked Footcrossings (P2)

There are a number of at-grade marked footcrossings which are recommended to be upgraded to raised thresholds to reduce vehicle speed and to improve safety for pedestrians at the crossing points. These devices will also reduce through traffic volumes. These locations are:

- The Avenue north of Rowe Street;
- Lakeside Road north of Hillview Lane;
- Lakeside Road south of Glen Street;
- West Parade at Rowe Street Mall;
- West Parade at Bus Interchange; and
- Railway Parade south of Ethel Street.

Although none of these locations in isolation have recorded more than one pedestrian crash in the most recent 3 year period of data, it is important to the overall pedestrian amenity of the area that they be upgraded.

17.3 Pedestrian/Cycle Overpass (P3)

The major constraint to walking and cycling within Eastwood Town Centre is the rail line which travels through the area. The rail line separates east from west and provides limited crossing opportunities. A pedestrian cycle path will improve connectivity within the Eastwood Town Centre and is recommended to be located in alignment with the pedestrian mall in Rowe Street which will provide a visual link to the Town Centre.

17.4 Shared Zones (P4)

There is considerable conflict between pedestrians and vehicles under the current arrangement in a number of narrow roadways which are used by pedestrians and loading vehicles with no segregated footpath which results in pedestrians sharing the road with vehicles. These pedestrians are in conflict with the trucks and vans which access the loading docks. Cars can legally travel at 50 km/hr which is unsafe for pedestrians to be mixing with. Even under the proposed 40 km/hr zones, the mixing of pedestrians on the roadway is not appropriate.

Given the narrow widths between the building alignments, there is no opportunity in the short term to provide a footpath and have sufficient width for a travel lane and loading. It is therefore recommended that a Shared Zone be installed in the following road sections:

- Hillview Lane between Shaftsbury Road West Parade; and
- Coolgun Lane between Hillview Road and Hillview Lane.



In shared zones vehicle speeds are limited to 10km/hr and vehicle access in maintained. This provides pedestrian with a safe pedestrian walking environment. The entrance and exit to the shared zone must be well defined by providing contrasting pavement material at the access. Regulatory signs as per RTA guidelines must be installed. It is also recommended that an information brochure is provided by Council to inform the community about the operation and regulations of a Shared Zone.

17.5 Wayfinding Signposting Strategy (P5)

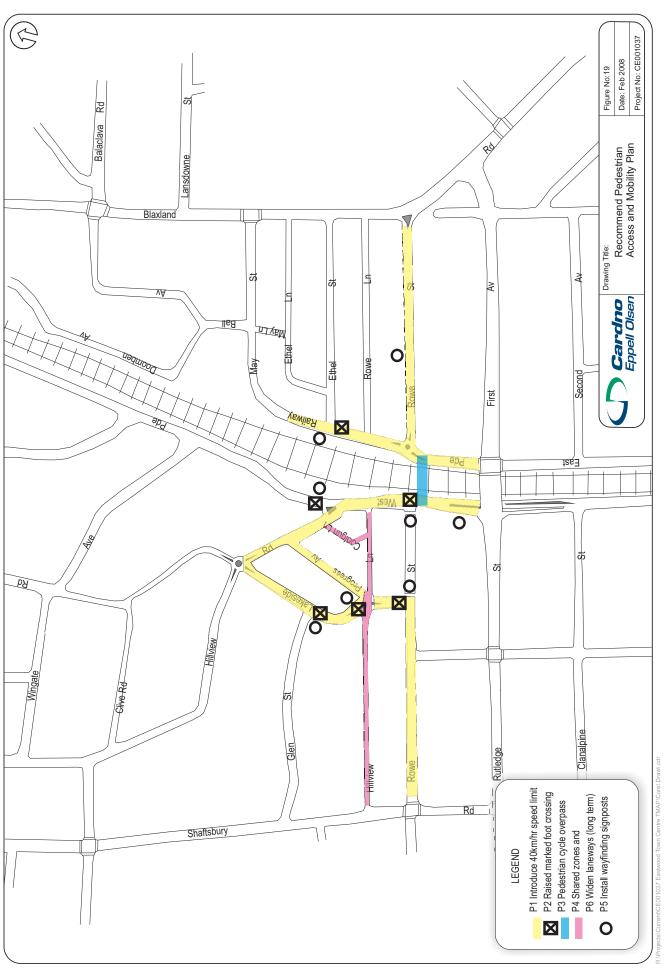
A way-finding signage strategy for Eastwood is a simple method to encourage and instil confidence for walking, cycling or catching public transport. Signage would be provided to key destinations, walking and cycling routes, possibly public transport information, walking distances, key points of interest and so forth. Signage typically includes two types of signs, including map-based signs (i.e. 'you are here') to help orient people, and show routes and pointer/directional signs to help people along the route.

The following locations are recommended;

- Eastwood Railway Station;
- East Parade at railway station access;
- West Parade at railway Station access;
- Rowe Street Mall at The Avenue:
- Rowe Street Mall at West Parade:
- Lakeside Road at Progress Avenue;
- Rowe Street at Council Car Park;
- Eastwood Shopping Centre; and
- Glen Street Car Park.

17.6 Road widening of Laneways (P6)

Hillview Lane and Coolgun Lane should be upgraded to provide a more attractive pedestrian link, thus increasing permeability and connectivity to the train station and bus interchange. These are long term recommendations. As a minimum lane widths of 3.0 meters should be adopted.





18.0 RECOMMENDED PUBLIC TRANSPORT PLAN

The proposed treatments are detailed below and in Figure 20.

18.1 Bus Lane in West Parade (PT1)

Bus lanes are specially marked lanes that can only be used by buses, taxis, emergency vehicles, motorcycles and bicycles. The analysis of traffic volumes indicate considerable delays and queues forming at this intersection for this traffic movement. Lanes that give priority to buses over other vehicles allow buses free movement when they would otherwise be caught up in traffic congestion. They allow buses to increase their average speed, especially during peak hours, and so attract passengers away from car travel.

A bus lane is recommended on the northern approach to the intersection between Rutledge Street and the Shopping Centre car park access as per Option 1a. This option maintains full ingress to the Eastwood Shopping Centre from West Parade but does not permit general traffic heading southbound along West Parade to access Rutledge Street. To reinforce compliance and prevent general traffic from accessing Rutledge Street via the Access ramp, a sign at the base of the ramp stipulating "No Through Road, Buses, Taxi's Excepted" be implemented.

Removing the traffic which currently travels south on West Parade from accessing the ramp onto Rutledge Street will result in a reduction in travel time for public transport users which is of considerable importance in encouraging a mode shift away from private car use. It should be noted that the bus lane will not impact traffic accessing the shopping centre with the exception of banning the right turn out of the Shopping Centre, resulting in all traffic turning left out of the Shopping Centre.

18.2 Bus Only Lane in Ball Avenue (PT2)

Ball Avenue is closed at Blaxland Road to east bound traffic. This traffic measure was introduced to prevent though traffic from using residential streets instead of Blaxland Road and First Avenue.

It is recommended that in order to reduce travel times for bus movements into and out of Eastwood that a bus only lane be introduced in Ball Avenue eastbound at Blaxland Road intersection. This will require a bus loop detector so that the green phase only gets called up when a bus is standing on the detector loop.

Further detail design will be undertaken involving bus turning paths that will focus on minimising any potential loss in on-street parking which is likely to be limited to corners and bends which is not uncommon in local roads with limited carriageway width.



Bus operational time limits for the potential modified 545 bus service through Ball Avenue to be reviewed in conjunction with STA representative through further public consultation. Signage stipulating "Local Traffic Only" to be installed along Ball Avenue at the Balaclava Road intersection for westbound traffic to minimise any friction between bus and car movements along Ball Avenue. This will be supplemented with advance warning signs at driveways whose ramp level at the property boundary is below street level.

18.3 Bus Only Lane in East Parade (PT3)

A further bus priority measure is recommended for southbound motorists in East Parade at First Avenue. This will provide buses with an ability to bypass the queue by providing them with their own bus lane. At the signals a b-phase will need to be implemented. The roundabout controlled intersection at Rowe Street/East Parade/Railway Parade will remain unchanged with the southbound bus lane starting at the edge of the first most driveway with additional advance warning signs to advise motorists that Bus Only Lane pavement markings are ahead. The section between Rowe Street and the start of Bus Only lane be signposted "No Stopping" to provide unimpeded access to the Bus Only Lane.

18.4 Bus Shelters (PT4)

It is imperative to provide public transport users with safe and all weather facilities to encourage the use of these modes. All bus stops within the area should be provided with a bus shelter and hard stand area. These measures encourage a reduced use of a car, especially doing away with a second household car.

- Rutledge Street northern side west of Trelawney Street;
- Rutledge Street southern side west of Trelawney Street;
- First Avenue northern side east of East Parade;
- First Avenue southern side east of East Parade;
- Railway Parade eastern side north of Rowe Street;
- Railway Parade western side north of Rowe Street;
- Ball Avenue west of Blaxland Road northern side; and
- Ball Avenue west of Blaxland Road southern side.

18.5 Bicycle Priority Measures (PT5)

Improved accessibility to the Eastwood Town Centre for cyclists through the provision of high quality on-road / off-road facilities should encourage a 'mode' shift towards cycling as an alternative form of transport for 'short' trips. The following cycleway routes identified in the Ryde Bicycle Strategy and Master Plan 2007 to provide direct access for cyclists to the Eastwood Town Centre, should be implemented and are listed below:



RR01 – Hornsby to Strathfield Rail Trail (Via the northern railway corridor between Eastwood and Meadowbank. The construction of the proposed Eastwood to Strathfield Rail Trail between Eastwood and Meadowbank in or bedside the rail corridor with an on-road alternative to be developed in the interim);

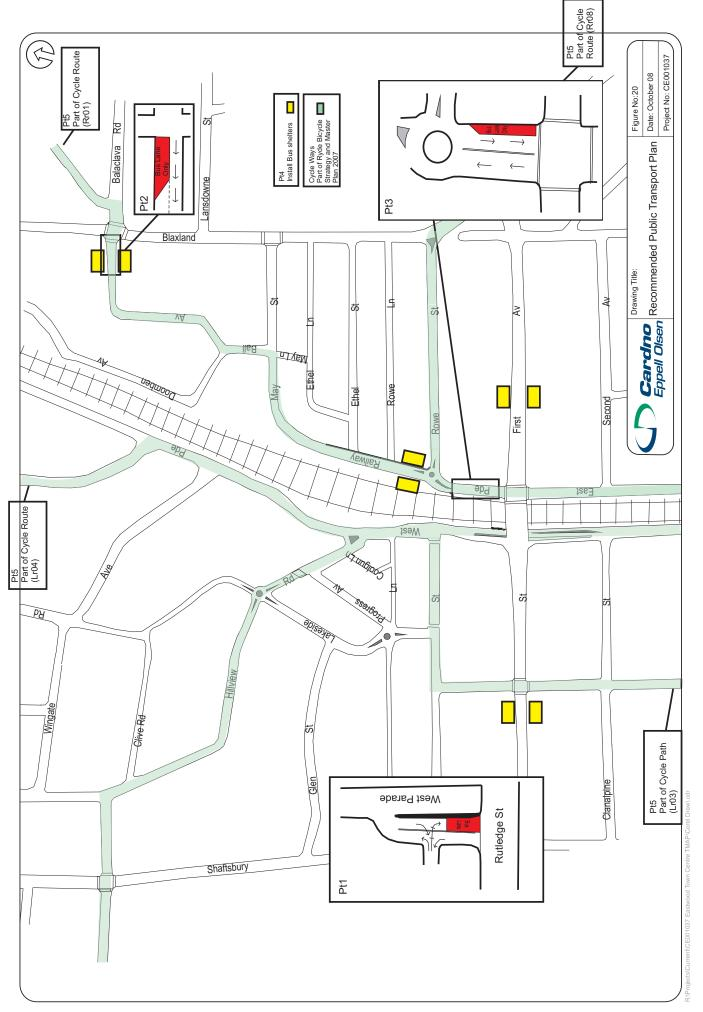
RR08 – Parramatta to Lane Cove (Via Terry Road, Eastwood, Rowe Street, County Road corridor, Kent Road, Coxs Road, Cressy Road and Magdala Road);

LR03 – Eastwood Station to Meadowbank (Via Trelawney Street, Bellevue Avenue, Dickson Avenue and Station Street); and

LR04 – Eastwood Station to West Ryde Station (Via West Parade, Railway Corridor, Anthony Road, Victoria Road and Ryedale Road).

The provision of cycle forward "Storage Boxes" at specific traffic signal sites to be discussed at a future Bicycle Advisory Committee meeting to determine the preferred locations and referred to the RTA for endorsement.

End of trip facilities (Bicycle Racks) are to be installed along Rowe Street (closest to Shaftsbury Road) and Eastwood Library to meet the demand.





19.0 RECOMMENDED PARKING MANAGEMENT PLAN

The proposed treatments are detailed below and in Figure 21.

19.1 Additional car parking with redevelopment of sites (PK1)

Additional parking should be provided in all future developments within Eastwood as per Council's DCP as the current occupancy rates are high. Future development of the Glen Street Car Park should restrict access to Glen Street only with no access provided off Lakeside Drive. This would reduce vehicle and pedestrian conflicts on this road as well as present an opportunity to better integrate with the Town Centre. Additional parking within the site should be considered.

19.2 Glen Street Car Park Time Limits (PK2)

The Glen Street Car Park has a combination of 2 hour (ground floor and first floor with some 291 car parking spaces) and 3 hour (first floor with some 229 car parking spaces). In order to increase turnover and provide additional opportunity to park, Council could consider converting some of the 3 hour parking spaces to 2 hour parking. However, Council (Committee of the Whole) at its meeting on 6th May 2008 resolved not to make any changes.

19.3 East Parade Time Limits (PK3)

There are some 27 x 90 degree parking spaces on the western side of East Parade between First Avenue and Rowe Street which are generally used by commuters. It is recommended that these spaces be converted to three (3) hour parking to increase the supply of short term parking and increase turnover of these spaces.

19.4 Parking Directional Signposting to Glen Street Car Park (PK4)

In order to reduce traffic circulating through the Town Centre looking to access Glen Street Car Park it is recommended to install directional signposting to the Glen Street Car Park via Shaftsbury Road and Glen Street. The signs would be located at the following intersections:

- Rutledge Street at Trelawney Street;
- Rutledge Street at Shaftsbury Road; and
- Shaftsbury Road at Glen Street.



19.5 Parking Directional Signposting to other major public and private car parks in Eastwood (PK5)

In order to further reduce circulating through traffic and to better parking management in the Town Centre a series of directional signposting signs to Council's other car parks (i.e. Rowe Street and Hillview Lane Car Parks) and Major Centres (Eastwood Centre) is proposed. These signs should be provided at key intersections as listed in Section 19.4 (above) as a minimum, but supplemented with clear information detailing the number of car parking spaces available at key locations/sites.

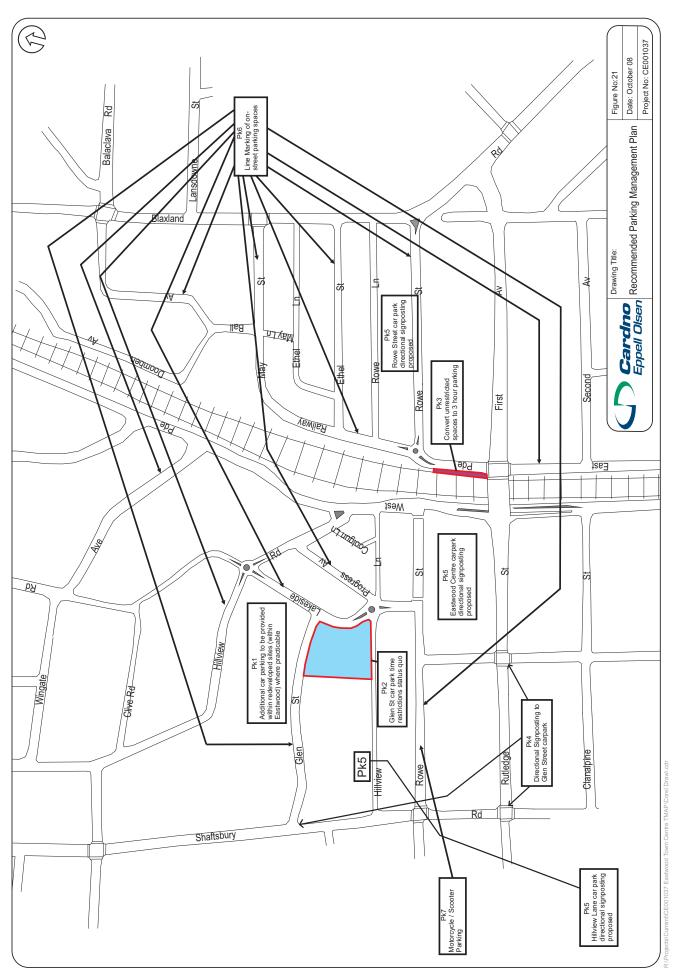
19.6 Line Marking of on-street parking spaces within Eastwood Town Centre (PK6)

To encourage parking compliance and to maintain parking efficiency the following streets are to have on-street parking spaces line marked in accordance with AS 2890.5 Parking Facilities (Part 5: On-street Parking)

- Ball Avenue;
- May Street;
- Ethel Street;
- · Rowe Street East;
- Rowe Street West:
- Lakeside Road;
- Wingate Avenue;
- East Parade: and
- Glenn Street;
- Progress Avenue;
- Railway Parade; and
- Hillview Road

19.7 Motorcycle/Scooter Parking (PK7)

Two (2) angled parking spaces in Rowe Street West be converted to motorcycle / scooter parking.







Crash Data

ACCIDENTS WITHIN RYDE CITY LOCAL GOVERNMENT AREA (LGA): **** March to December quarters *****

RYDE CITY LGA

TIME REPORT NUM. IDENTIFYING OBJECT VEHICLES DATE .WEATHER SURF. AGE STREET TRAVELLING SPD SEVERITY TU K I BALL AV 12/09/03 19:00 033832341 50m Nth of MAY ST .FINE DRY. CAR F17 Nth in BALL AV 10 TOWAWAY Evt:000052879097 2101245 R.U.M. CODE:63 VEHICLE DOOR CAR F40 Nth in BALL AV 0 * TOTAL BALL AV FA:0 ACC:1 K:0IA:O I:0 BIJAXIJAND RD 29/01/03 17:15 031780203 BALACLAVA RD .FINE DRY. CAR M43 Nth in BLAXLAN RD 20 TOWAWAY at Evt:000016397409 1881072 R.U.M. CODE:21 RIGHT THROUGH CAR M24 Sth in BLAXLAN RD 60 13/02/03 14:15 031783209 at. BALACLAVA RD .FINE DRY. 4 WHEEL DRIVE F39 Nth in BLAXLAN RD 10 TOWAWAY 2 0 0 Evt:000016908806 1900637 R.U.M. CODE:21 RIGHT THROUGH CAR M19 Sth in BLAXLAN RD 50 24/09/03 20:45 033837927 at. BALACLAVA RD .FINE DRY. 4 WHEEL DRIVE F21 Nth in BLAXLAN RD 40 TOWAWAY M30 Sth in BLAXLAN RD 60 Evt:000018261544 2140205 R.U.M. CODE:21 RIGHT THROUGH CAR 09/11/03 08:25 034844964 at BALACLAVA RD .FINE DRY. CAR M35 Nth in BLAXLAN RD 10 INJURY 2 0 1 Evt:000020954383 2151342 R.U.M. CODE:21 RIGHT THROUGH CAR M65 Sth in BLAXLAN RD 40 07/12/03 15:10 034853744 BALACLAVA RD .FINE DRY. 4 WHEEL DRIVE F33 Nth in BLAXLAN RD Unk TOWAWAY at Evt:000019297321 2190332 R.U.M. CODE:21 RIGHT THROUGH CAR M48 Sth in BLAXLAN RD 50 30m Nth of BALACLAVA M42 Nth in BLAXLAN RD 50 TOWAWAY 13/05/03 11:10 032809172 RD .RAIN WET. CAR Evt:000019177684 1981106 R.U.M. CODE:31 LEFT REAR F33 Nth in BLAXLAN RD 10 CAR F23 Sth in BLAXLAN RD 40 INJURY 05/09/03 20:35 033834681 at. BALL AV .FINE DRY. CAR Evt:000018486266 2110008 R.U.M. CODE:21 RIGHT THROUGH CAR F28 Nth in BLAXLAN RD 50 F22 Sth in BLAXLAN RD 60 TOWAWAY 08/11/03 06:00 034845901 ETHEL ST .FINE DRY. CAR 2 0 0 at 0 R.U.M. CODE:32 RIGHT REAR M77 Sth in BLAXLAN RD Evt:000019021973 UTILITY Ω 01/04/03 17:45 032793518 5m Sth of ETHEL ST .FINE DRY. CAR F24 Nth in BLAXLAN RD 5 TOWAWAY 2 0 0 Evt:000017470829 1940593 R.U.M. CODE:21 RIGHT THROUGH CAR M37 Sth in BLAXLAN RD 50 16/03/03 18:45 031792641 F29 Est in FIRST AV 20 TOWAWAY at FIRST AV .FINE DRY. CAR F38 Nth in BLAXLAN RD Evt:000016975566 1960017 R.U.M. CODE:10 CROSS TRAFFIC CAR 19/12/03 12:16 034854353 at. FIRST AV .FINE DRY. CAR F42 Est in FIRST AV 40 TOWAWAY 2 0 0 F75 Nth in BLAXLAN RD Evt:000019687003 0 R.U.M. CODE:10 CROSS TRAFFIC CAR 55 11/12/03 08:23 034852786 10m Sth of FIRST AV .FINE DRY. CAR F30 Sth in BLAXLAN RD 40 INJURY 3 0 1 Evt:000068851394 0 R.U.M. CODE:30 REAR END CAR F20 Sth in BLAXLAN RD 13/06/03 18:30 032822005 MAY ST .FINE DRY. CAR F27 Sth in BLAXLAN RD 5 INJURY 3 0 1 Evt:000017805211 2021434 R.U.M. CODE:21 RIGHT THROUGH STATION WAGON F53 Nth in BLAXLAN RD 45 20/11/03 08:25 034849123 MAY ST .FINE DRY. CAR M39 Sth in BLAXLAN RD 5 TNJTURY 2 0 1 Evt:000019327369 0 R.U.M. CODE:21 RIGHT THROUGH CAR F33 Nth in BLAXLAN RD 50 23/02/03 14:00 031785084 2m Nth of MAY F24 Sth in BLAXLAN RD 55 TOWAWAY ST .OCAST WET. CAR Evt:000016627564 1901127 R.U.M. CODE:30 REAR END CAR M55 Sth in BLAXLAN RD 0 16/08/03 09:55 033826209 5m Nth of MAY F56 Sth in BLAXLAN RD 50 TOWAWAY 2 0 0 ST .FINE DRY. CAR Evt:000018658967 2080344 R.U.M. CODE:30 REAR END 4 WHEEL DRIVE M41 Sth in BLAXLAN RD 10

08/05/03 10:15 032804278 30m Nth of MAY ST .FINE DRY. Evt:000018051853 1980266 R.U.M. CODE:35 LANE CHANGE LEFT * TOTAL BLAXLAND RD		M21		BLAXLAN K:0		TOWAWAY I:6	2 TA		
FIRST AV									
25/03/03 09:45 031802155 5m Wst of BLAXLAND RD .FINE DRY. Evt:000016896310 0 R.U.M. CODE:30 REAR END			Est in Est in		AV 20 AV 10	TOWAWAY	2	0	0
15/07/03 09:30 033818398 150m Wst of BLAXLAND RD .FINE DRY. Evt:000018328803 0 R.U.M. CODE:34 LANE CHANGE RIGHT	_		Wst in Wst in		AV 5 AV 20	TOWAWAY	2	0	0
04/04/03 12:50 032795998 at EAST PD .OCAST DRY. Evt:000019007980 1941230 R.U.M. CODE:21 RIGHT THROUGH	-		Wst in Est in		AV 20 AV 30	TOWAWAY	2	0	0
27/06/03 05:50 032823552 at EAST PD .RAIN WET. Evt:000017888646 2040234 R.U.M. CODE:21 RIGHT THROUGH	CAR	M21	Est in Wst in	FIRST	AV 70	INJURY	2	0	
Evt:000019678278 2181292 R.U.M. CODE:21 RIGHT THROUGH	CAR	M38	Nth in Sth in Nth in	EAST	PD 40	TOWAWAY	2	0	
07/08/03 09:35 033836074 1m Est of EAST PD .FINE DRY. Evt:000053065598 2100456 R.U.M. CODE: 0 PED NEARSIDE 26/09/03 13:10 033835369 50m Est of EAST PD .FINE DRY.	PEDESTRIAN	M84	Sth in Est in	FIRST	AV	INJURY	2	0	
Evt:000018707057 2120243 R.U.M. CODE:34 LANE CHANGE RIGHT 14/05/03 17:30 032804608 60m Est of EAST PD .RAIN WET.	STATION WAGON	M46	Est in Sth in	FIRST	AV 50	TOWAWAY	2	0	
Evt:000088248192 1981485 R.U.M. CODE:47 EMERGING FROM DRIVE 14/07/03 13:15 033820835 100m Est of EAST PD .FINE DRY.	-		Est in Est in		AV 60 AV 20	TOWAWAY	2	0	0
Evt:000020033781 2060273 R.U.M. CODE:37 LEFT TURN SIDESWIPE 29/08/03 08:50 033834593 45m Est of RYEDALE RD .FINE DRY.	MOTORCYCLE		Est in Wst in		AV 45 AV 50	INJURY	1	0	1
Evt:000018070975 2091461 R.U.M. CODE:80 OFF LEFT/RIGHT BEND * TOTAL FIRST AV	ROLLOVER ACC:10)	FA:0	K:0	IA:3	I:3	TA	: 7	
HILLVIEW LA									
21/06/03 14:25 032820531 at COOLGUN LA .OCAST DRY. Evt:000017701533 0 R.U.M. CODE:10 CROSS TRAFFIC	4 WHEEL DRIVE CAR			COOLGUN HILLVIE		INJURY	2	0	1
* TOTAL HILLVIEW LA	ACC:1		FA:0	K:0	IA:1	I:1	TA	: 0	
HILLVIEW RD									
28/02/03 20:20 031792421 at PROGRESS AV .FINE DRY. Evt:000033131901 1940380 R.U.M. CODE:39 OTHER SAME DIRECTION	PASSENGER VAN		Wst in	HILLVIE	RD 20	YAWAWOT		0	0
* TOTAL HILLVIEW RD	ACC:1		FA:0	K:0	IA:0	I:0	TA	:1	
LAKESIDE RD									
10/11/03 13:30 034869673	CAR ROLLOVER	M73	Est in	LAKESID	RD Unk	INJURY	1	0	1
* TOTAL LAKESIDE RD	ACC:1		FA:0	K:0	IA:1	I:1	TA	: 0	

PROGRESS AV

25/02/03 14:45 031785271 50m Sth of HILLVIEW RD .FINE DRY. Evt:000016652136 0 R.U.M. CODE:44 PARKING VEHICLES * TOTAL PROGRESS AV	4 WHEEL DRIVE M55 Nth in PROGRES AV 5 TOWAWAY 2 0 0 CAR Sth in PROGRES AV 0 ACC:1 FA:0 K:0 IA:0 I:0 TA:1
RUTLEDGE ST	
11/06/03 17:10 032817252	CAR F31 Wst in RUTLEDG ST 10 TOWAWAY 4 0 0 CAR F34 Wst in RUTLEDG ST 0
	LIGHT TRUCK M57 Wst in RUTLEDG ST 40 TOWAWAY 2 0 0 CAR F55 Nth in SHAFTSB RD 30
26/05/03 18:15 032809408 at SHAFTSBURY RD .OCAST WET. Evt:000089071192 2000247 R.U.M. CODE:21 RIGHT THROUGH	CAR M18 Est in RUTLEDG ST 50
01/06/03 10:20 032809662 at SHAFTSBURY RD .FINE DRY. Evt:000017838969 0 R.U.M. CODE:10 CROSS TRAFFIC 07/03/03 20:20 031789526 at TRELAWNEY ST .FINE DRY.	CAR F41 Nth in SHAFTSB RD 5
Evt:000017075862 0 R.U.M. CODE:21 RIGHT THROUGH 04/09/03 12:20 033831867 at TRELAWNEY ST .FINE DRY.	CAR F30 Wst in RUTLEDG ST 60
Evt:000018505338 2100367 R.U.M. CODE:30 REAR END 19/07/03 13:45 033819937 at WEST PD .FINE DRY.	CAR F20 Nth in RUTLEDG ST 20
Evt:000018745365 0 R.U.M. CODE:21 RIGHT THROUGH * TOTAL RUTLEDGE ST	LIGHT TRUCK M52 Est in RUTLEDG ST 50 ACC:7 FA:0 K:0 IA:0 I:0 TA:7
SHAFTSBURY RD	
SHAFTSBURY RD 20/02/03 17:15 031784686 at GLEN ST .OCAST DRY. Evt:000016747479 1901281 R.U.M. CODE:30 REAR END	CAR M31 Nth in SHAFTSB RD 15 TOWAWAY 3 0 0 CAR F43 Nth in SHAFTSB RD 0
20/02/03 17:15 031784686 at GLEN ST .OCAST DRY.	CAR F43 Nth in SHAFTSB RD 0
20/02/03 17:15 031784686 at GLEN ST .OCAST DRY. Evt:000016747479 1901281 R.U.M. CODE:30 REAR END 23/07/03 11:45 033822388 at GLEN ST .FINE DRY. Evt:000018100866 2080527 R.U.M. CODE:21 RIGHT THROUGH 01/03/03 14:50 031786686 at ROWE ST .FINE DRY. Evt:000016828668 1911194 R.U.M. CODE:10 CROSS TRAFFIC	CAR F43 Nth in SHAFTSB RD 0 CAR M79 Nth in SHAFTSB RD 5 TOWAWAY 2 0 0 CAR M21 Sth in SHAFTSB RD 50 4 WHEEL DRIVE F17 Est in SHAFTSB RD 20 TOWAWAY 2 0 0 CAR M27 Sth in ROWE ST 30
20/02/03 17:15 031784686 at GLEN ST .OCAST DRY. Evt:000016747479 1901281 R.U.M. CODE:30 REAR END 23/07/03 11:45 033822388 at GLEN ST .FINE DRY. Evt:000018100866 2080527 R.U.M. CODE:21 RIGHT THROUGH 01/03/03 14:50 031786686 at ROWE ST .FINE DRY. Evt:000016828668 1911194 R.U.M. CODE:10 CROSS TRAFFIC 13/06/03 19:30 032812687 at ROWE ST .FINE DRY. Evt:000017433825 0 R.U.M. CODE:21 RIGHT THROUGH	CAR F43 Nth in SHAFTSB RD 0 CAR M79 Nth in SHAFTSB RD 5 TOWAWAY 2 0 0 CAR M21 Sth in SHAFTSB RD 50 TOWAWAY 2 0 0 CAR M21 Sth in SHAFTSB RD 20 TOWAWAY 2 0 0 CAR M27 Sth in ROWE ST 30 LIGHT TRUCK M20 Nth in SHAFTSB RD Unk TOWAWAY 2 0 0 CAR M73 Sth in SHAFTSB RD 50 SO SO CAR M73 Sth in SHAFTSB RD 50
20/02/03 17:15 031784686 at GLEN ST .OCAST DRY. Evt:000016747479 1901281 R.U.M. CODE:30 REAR END 23/07/03 11:45 033822388 at GLEN ST .FINE DRY. Evt:000018100866 2080527 R.U.M. CODE:21 RIGHT THROUGH 01/03/03 14:50 031786686 at ROWE ST .FINE DRY. Evt:000016828668 1911194 R.U.M. CODE:10 CROSS TRAFFIC 13/06/03 19:30 032812687 at ROWE ST .FINE DRY. Evt:000017433825 0 R.U.M. CODE:21 RIGHT THROUGH 07/04/03 10:45 032799069 at RUTLEDGE ST .FINE DRY.	CAR F43 Nth in SHAFTSB RD 0 CAR M79 Nth in SHAFTSB RD 5 TOWAWAY 2 0 0 CAR M21 Sth in SHAFTSB RD 50 TOWAWAY 2 0 0 CAR M21 Sth in SHAFTSB RD 20 TOWAWAY 2 0 0 CAR M27 Sth in ROWE ST 30 LIGHT TRUCK M20 Nth in SHAFTSB RD Unk TOWAWAY 2 0 0 CAR M73 Sth in SHAFTSB RD 50 SO SO CAR M73 Sth in SHAFTSB RD 50
20/02/03 17:15 031784686 at GLEN ST .OCAST DRY. Evt:000016747479 1901281 R.U.M. CODE:30 REAR END 23/07/03 11:45 033822388 at GLEN ST .FINE DRY. Evt:000018100866 2080527 R.U.M. CODE:21 RIGHT THROUGH 01/03/03 14:50 031786686 at ROWE ST .FINE DRY. Evt:000016828668 1911194 R.U.M. CODE:10 CROSS TRAFFIC 13/06/03 19:30 032812687 at ROWE ST .FINE DRY. Evt:000017433825 0 R.U.M. CODE:21 RIGHT THROUGH 07/04/03 10:45 032799069 at RUTLEDGE ST .FINE DRY. Evt:000017435419 1950153 R.U.M. CODE:10 CROSS TRAFFIC	CAR F43 Nth in SHAFTSB RD 0 CAR M79 Nth in SHAFTSB RD 5 TOWAWAY 2 0 0 CAR M21 Sth in SHAFTSB RD 50 4 WHEEL DRIVE F17 Est in SHAFTSB RD 20 TOWAWAY 2 0 0 CAR M27 Sth in ROWE ST 30 LIGHT TRUCK M20 Nth in SHAFTSB RD Unk TOWAWAY 2 0 0 CAR M73 Sth in SHAFTSB RD 50 CAR M67 Sth in SHAFTSB RD 50 CAR M67 Sth in SHAFTSB RD 20 INJURY 5 0 1 CAR F20 Wst in RUTLEDG ST 50
20/02/03 17:15 031784686 at GLEN ST .OCAST DRY. Evt:000016747479 1901281 R.U.M. CODE:30 REAR END 23/07/03 11:45 033822388 at GLEN ST .FINE DRY. Evt:000018100866 2080527 R.U.M. CODE:21 RIGHT THROUGH 01/03/03 14:50 031786686 at ROWE ST .FINE DRY. Evt:000016828668 1911194 R.U.M. CODE:10 CROSS TRAFFIC 13/06/03 19:30 032812687 at ROWE ST .FINE DRY. Evt:000017433825 0 R.U.M. CODE:21 RIGHT THROUGH 07/04/03 10:45 032799069 at RUTLEDGE ST .FINE DRY. Evt:000017435419 1950153 R.U.M. CODE:10 CROSS TRAFFIC * TOTAL SHAFTSBURY RD WEST PD 17/04/03 19:15 032799334 at ACCESS ROAD .RAIN WET.	CAR F43 Nth in SHAFTSB RD 0 CAR M79 Nth in SHAFTSB RD 5 TOWAWAY 2 0 0 CAR M21 Sth in SHAFTSB RD 50 4 WHEEL DRIVE F17 Est in SHAFTSB RD 20 TOWAWAY 2 0 0 CAR M27 Sth in ROWE ST 30 LIGHT TRUCK M20 Nth in SHAFTSB RD Unk TOWAWAY 2 0 0 CAR M73 Sth in SHAFTSB RD 50 CAR M67 Sth in SHAFTSB RD 50 CAR M67 Sth in SHAFTSB RD 20 INJURY 5 0 1 CAR F20 Wst in RUTLEDG ST 50 ACC:5 FA:0 K:0 IA:1 I:1 TA:4 4 WHEEL DRIVE F27 Sth in WEST PD 5 TOWAWAY 2 0 0
20/02/03 17:15 031784686 at GLEN ST .OCAST DRY. Evt:000016747479 1901281 R.U.M. CODE:30 REAR END 23/07/03 11:45 033822388 at GLEN ST .FINE DRY. Evt:000018100866 2080527 R.U.M. CODE:21 RIGHT THROUGH 01/03/03 14:50 031786686 at ROWE ST .FINE DRY. Evt:000016828668 1911194 R.U.M. CODE:10 CROSS TRAFFIC 13/06/03 19:30 032812687 at ROWE ST .FINE DRY. Evt:000017433825 0 R.U.M. CODE:21 RIGHT THROUGH 07/04/03 10:45 032799069 at RUTLEDGE ST .FINE DRY. Evt:000017435419 1950153 R.U.M. CODE:10 CROSS TRAFFIC * TOTAL SHAFTSBURY RD WEST PD 17/04/03 19:15 032799334 at ACCESS ROAD .RAIN WET.	CAR F43 Nth in SHAFTSB RD 0 CAR M79 Nth in SHAFTSB RD 5 TOWAWAY 2 0 0 CAR M21 Sth in SHAFTSB RD 50 4 WHEEL DRIVE F17 Est in SHAFTSB RD 20 TOWAWAY 2 0 0 CAR M27 Sth in ROWE ST 30 LIGHT TRUCK M20 Nth in SHAFTSB RD Unk TOWAWAY 2 0 0 CAR M73 Sth in SHAFTSB RD 50 CAR M67 Sth in SHAFTSB RD 50 CAR M67 Sth in SHAFTSB RD 20 INJURY 5 0 1 CAR F20 Wst in RUTLEDG ST 50 ACC:5 FA:0 K:0 IA:1 I:1 TA:4

ACCIDENTS WITHIN RYDE CITY LOCAL GOVERNMENT AREA (LGA): ***** March to December quarters *****

RYDE CITY LGA

DATE TIME REPORT NUM. IDENTIFYING OBJECT .WEATHER SURF. VEHICLES AGE STREET TRAVELLING SPD SEVERITY TU K I

ST		

 ==========												
 BALACLAVA RD												
18/07/04 16:05 043900886 Evt:000021028320	50m Est of VIMIERA R.U.M. CODE:40 U TURN TOTAL BALACLAVA RD	RD .FINE	DRY.	UTILITY CAR ACC:1	F49		BALACLA		10 TOWAWA 40 I:0	Y 2 TA:	0	0
BALL AV												
22/08/04 16:02 043913862 Evt:000023385384	at DOOMBEN R.U.M. CODE:11 RIGHT FA	AV .FINE	DRY.	-		Est in	DOOMBEN BALL		10 INJURY 40	2	0	1
26/07/04 19:10 043912259 Evt:000021286627	at MAY R.U.M. CODE: 0 PED NEAR	ST .RAIN	WET.	CAR PEDESTRIAN		Est in		ST AV	15 INJURY	2	0	1
£VC.000021280027	TOTAL BALL AV	SIDE		ACC:2		FA:0	K:0	IA:2	I:2	TA	: 0	
BLAXLAND RD												
11/01/04 09:30 041859781 Evt:000038381301	at BALACLAVA R.U.M. CODE:32 RIGHT RE	RD .FINE	DRY.	LIGHT TRUCK			BLAXLAN BLAXLAN		2 INJURY	2	0	1
22/01/04 09:45 041868185	at BALACLAVA	RD .FINE	DRY.	CAR	F46	Nth in	BLAXLAN	RD U	nk TOWAWA	Y 2	0	0
Evt:000019425970 27/02/04 06:30 041873266	R.U.M. CODE:21 RIGHT THE at BALACLAVA	ROUGH RD .FINE	DRY.				BLAXLAN BLAXLAN		50 10 INJURY	2	0	1
Evt:000020371940	R.U.M. CODE: 21 RIGHT TH		DICI.	4 WHEEL DRIVE			BLAXLAN		30	2	Ü	_
02/04/04 21:50 042879776 Evt:000020596051	at BALACLAVA R.U.M. CODE:21 RIGHT TH	RD .FINE	DRY.	4 WHEEL DRIVE CAR			BLAXLAN BLAXLAN		15 TOWAWA 60	Y 2	0	0
24/04/04 12:14 042884043	at BALACLAVA	RD .FINE	DRY.	PASSENGER VAN			BLAXLAN		20 INJURY	2	0	2
Evt:000021647016 01/05/04 23:10 042883179	R.U.M. CODE:21 RIGHT THE at BALACLAVA	ROUGH RD .FINE	WET.	CAR			BLAXLAN BLAXLAN		50 15 INJURY	2	0	1
Evt:000020630746	R.U.M. CODE: 21 RIGHT TH		WEI.	CAR			BLAXLAN		40	۷	U	_
23/06/04 19:09 042895773 Evt:000039520602	at BALACLAVA R.U.M. CODE:21 RIGHT TH	RD .FINE	DRY.	CAR CAR			BLAXLAN BLAXLAN		5 TOWAWA	Y 2	0	0
24/08/04 07:19 043922642	at BALACLAVA	RD .FINE	DRY.	LIGHT TRUCK			BLAXLAN		oo 20 TOWAWA	Y 2	0	0
Evt:000021475647	R.U.M. CODE: 21 RIGHT TH		DDII	CAR			BLAXLAN		50		0	0
07/10/04 14:50 044921303 Evt:000084818994	at BALACLAVA R.U.M. CODE:21 RIGHT TH	RD .FINE	DRY.	CAR			BLAXLAN BLAXLAN		5 TOWAWA	Y 2	0	U
26/07/04 23:05 043903702	5m Nth of BALACLAVA	RD .RAIN	WET.				BLAXLAN		60 TOWAWA	Y 2	0	0
Evt:000021405045	R.U.M. CODE: 30 REAR END	1		CAR	M38	sth in	BLAXLAN	I RD	20			

27/09/04 16:30 043917165	5m Sth	of BALACLAVA	RD .	FINE	DRY.	CAR	???	Nth	in	BLAXLAN	RD	15	INJURY	2	0	1
Evt:000175209991	R.U.M.	CODE:30 REAR EN	D			CAR	???	Nth	in	BLAXLAN	RD	0				
BLAXLAND RD (Cont)																
06/09/04 07:45 043911814	20m G+h	of BALACLAVA	DD	FINE	DRY.	CAD	E O O	C+h		BLAXLAN	חח	40	INJURY	2	0	1
Evt:000021606117		CODE: 30 REAR EN		LINE	DRI.	CAR				BLAXLAN		40	INJURI	2	U	Т
11/03/04 22:05 041872401	R.U.M. at	BALL		FINE	DRY.	-				BLAXLAN		-	TNITIIDN	2	0	1
Evt:000037623702				FINE	DRY.	-						50	INJURY	2	U	Т
	R.U.M. at	CODE: 21 RIGHT TO		D 7 T 1 T	WET.	MOTORCYCLE				BLAXLAN			mona 1,13,37	2	0	0
19/11/04 17:00 044928164				RAIN	MEI.	-				BLAXLAN			TOWAWAY	2	U	U
Evt:000022603505		CODE: 21 RIGHT T			DD	4 WHEEL DRIVE				BLAXLAN		55		_	^	_
02/04/04 19:34 042881091		of ETHEL		FINE	DRY.	-				ETHEL	ST		TOWAWAY	2	0	0
Evt:000020125335		CODE:13 RIGHT N			DD	CAR				BLAXLAN		50		_	^	-
30/07/04 19:30 043905181		of ETHEL		FINE	DRY.	-				BLAXLAN		50	INJURY	2	0	1
Evt:000021723163		CODE: 0 PED NEAD				PEDESTRIAN				BLAXLAN					_	_
16/09/04 12:50 043914449		of ETHEL		FINE	DRY.	-				BLAXLAN			TOWAWAY	4	0	0
Evt:000021898213		CODE:30 REAR EN				CAR				BLAXLAN		0				
12/12/04 08:15 044933189	at	FIRST		FINE	DRY.	CAR				BLAXLAN	RD		TOWAWAY	2	0	0
Evt:000077549495	R.U.M.	CODE:10 CROSS T	RAFFIC			CAR	M52	Est	in	FIRST	ΑV	5				
25/04/04 03:50 042882834	15m Est	of FIRST	AV .	FINE	DRY.	4 WHEEL DRIVE	M52	Est	in	BLAXLAN	RD	50	TOWAWAY	1	0	0
Evt:000020424761	R.U.M.	CODE:71 OFF RD	LEFT =>	> OBJ		UTILITY POLE										
21/07/04 13:45 043902192	at	LANDSDOWNE	ST .	FINE	DRY.	4 WHEEL DRIVE	F29	Nth	in	BLAXLAN	RD	Unk	INJURY	2	0	1
Evt:000021614303	R.U.M.	CODE:30 REAR EN	D			LIGHT TRUCK	M18	Nth	in	BLAXLAN	RD	0				
29/01/04 08:45 041865285	at	MAY	ST .	FINE	DRY.	CAR	M64	Wst	in	BLAXLAN	RD	20	TOWAWAY	3	0	0
Evt:000019498524	R.U.M.	CODE: 47 EMERGING	G FROM	DRIVE		CAR	M32	Nth	in	BLAXLAN	RD	50				
24/03/04 21:35 041874405	at	MAY	ST .	FINE	DRY.	CAR	M21	Est	in	BLAXLAN	RD	10	TOWAWAY	3	0	0
Evt:000020056209	R.U.M.	CODE:21 RIGHT T	HROUGH			CAR	M22	Wst	in	BLAXLAN	RD	60				
24/05/04 09:00 042888043	at	MAY	ST .	FINE	DRY.	LIGHT TRUCK	M74	Sth	in	BLAXLAN	RD	5	TOWAWAY	2	0	0
Evt:000021147528	R.U.M.	CODE:21 RIGHT T	HROUGH			CAR	M22	Nth	in	BLAXLAN	RD	60				
03/12/04 18:09 044936775	at	MAY	ST .	FINE	DRY.	CAR	M48	Sth	in	BLAXLAN	RD	5	INJURY	2	0	1
Evt:000023186465	R.U.M.	CODE:21 RIGHT T	HROUGH			CAR	M31	Nth	in	BLAXLAN	RD	60				
29/03/04 14:20 041876853	5m Sth	of MAY	ST .	FINE	DRY.	CAR	M22	Nth	in	BLAXLAN	RD	50	TOWAWAY	2	0	0
Evt:000019944844	R.U.M.	CODE:30 REAR EN	D			CAR				BLAXLAN		0				
03/06/04 18:30 042896734	5m Sth			FINE	DRY.	-				BLAXLAN			INJURY	2	0	2
Evt:000160387191		CODE:30 REAR EN				CAR				BLAXLAN		0		_	-	_
18/08/04 14:20 043908666	5m Sth			RAIN	WET.	-				BLAXLAN		-	TOWAWAY	2	0	Ο
Evt:000072194495		CODE:30 REAR EN				CAR				BLAXLAN		0	1011111111	_	Ū	Ü
*		AXLAND RD				ACC:2		FA:0		K:0		:11	I:13	тл	:16	
	IOIAL BL	AND ND				ACC+2	,	rA.o		10.0	IA.		1.13	ın	•10	
FIRST AV																
22/03/04 07:35 042899589	at	EAST	PD .	OCAST	DRY.	CAR	F33	Est	in	FIRST	AV	40	INJURY	2	0	1
Evt:000037809002	R.U.M.	CODE:21 RIGHT T	HROUGH			MOTORCYCLE	M42	Wst	in	FIRST	AV	Unk				
02/04/04 09:50 042877192	at	EAST	PD .	FINE	DRY.	CAR	M76	Nth	in	FIRST	AV	10	TOWAWAY	2	0	0
Evt:000020661928	R.U.M.	CODE:21 RIGHT T	HROUGH			CAR	F54	Sth	in	FIRST	AV	50				
30/06/04 19:24 042899995	at	EAST	PD .	FINE	DRY.	CAR	M22	Nth	in	EAST	PD	15	INJURY	2	0	1

Evt:000021023248	R.U.M. CODE: 21 RIGHT THROUGH		CAR	F34	Sth in	EAST	PD 15			
28/05/04 16:40 042892168	1m Est of EAST PD .FINE	DRY.	CAR	F34	Wst in	FIRST	AV Unk	INJURY	2 0	1
Evt:000020917745	R.U.M. CODE: 0 PED NEARSIDE		-		Nth in		AV			_
25/03/04 10:00 041878188	10m Est of EAST PD .FINE	DRY			Wst in			INJURY	3 0	1
Evt:000020709578	R.U.M. CODE:30 REAR END	DICI.	STATION WAGON				AV 0		5 0	_
25/06/04 18:55 042895915	10m Est of EAST PD .FINE	DDM			Est in			TOWAWAY	2 0	
		DKI.	-						2 0	0
Evt:000021175334	R.U.M. CODE:30 REAR END		STATION WAGON						0 0	
24/04/04 15:00 042881806	110m Est of EAST PD .FINE	DRY.			Est in			TOWAWAY	2 0	0
Evt:000020623534	R.U.M. CODE:31 LEFT REAR				Est in		AV 10			_
29/10/04 20:19 044927419	at RAILWAY PD .FINE	DRY.			Wst in			TOWAWAY	3 0	0
Evt:000021847937	R.U.M. CODE:21 RIGHT THROUGH		-		Est in		AV 55			
18/07/04 16:15 043907968	100m Est of RAILWAY PD .OCAST	DRY.	CAR	F40	Est in	FIRST	AV 40	TOWAWAY	3 0	0
Evt:000021590803	R.U.M. CODE: 30 REAR END		CAR	F57	Est in	FIRST	AV 0			
*	TOTAL FIRST AV		ACC:9		FA:0	K:0	IA:4	I:4	TA:5	,
HILLVIEW LA										
07/08/04 18:30 043908195	50m Wst of LAKESIDE RD .FINE	DRY	CAR	м18	Est in	HILLWIE	T.A 50	TNJIIRY	1 0	1
RS,L&VM RTA NSW Road Traffic			U/L 13479 29 Ju			11111111111	L 11 30			10
•	TOTAL HILLVIEW LA	2001	ACC:1		FA:0	K:0	IA:1	I:1	TA:0	
	TOTAL HILLDVIEW DA		ACC.I		PA.0	κ. υ	IH.I	1.1	IA·U	'
HILLVIEW RD										
HILLVIEW KD										
22/10/04 17:00 044025220	INVESTOR DO BINE	DDM	CAD	1/1 O	Tak 3.5		DD 40	mora ra 37	2 0	
23/10/04 17:00 044935329	at LAKESIDE RD .FINE R.U.M. CODE:10 CROSS TRAFFIC	DRY.						TOWAWAY	2 0	0
						LAKESID				
	TOTAL HILLVIEW RD		ACC:1		FA:0	K:0	IA:0	I:0	TA:1	
MAY ST										
25/10/04 17:30 044927372	at MAY LA .FINE				Nth in		LA Unk	TOWAWAY	3 0	0
Evt:000022003223	R.U.M. CODE:13 RIGHT NEAR		MOTORCYCLE	M30	Wst in	MAY	ST 55			
*	TOTAL MAY ST		ACC:1		FA:0	K:0	IA:0	I:0	TA:1	
ROWE ST										
23/12/04 16:05 044936091	80m Wst of BLAXLAND RD .OCAST	DRY.	CAR	M23	Est in	ROWE	ST 5	TOWAWAY	2 0	0
Evt:000022623311	R.U.M. CODE: 42 LEAVING PARKING		CAR	F55	Est in	ROWE	ST 50			
	TOTAL ROWE ST		ACC:1		FA:0		IA:0		TA:1	
RUTLEDGE ST										
ROTELDOL DI										
29/03/04 12:50 041875907	at SHAFTSBURY RD .FINE	DRV	LARGE RIGID	мза	Wat in	RITTLEDG	ST IInk	TOWAWAY	2 0	. 0
Evt:000020333421	R.U.M. CODE:30 REAR END	DI(1.				RUTLEDG			2 0	. 0
		מחמ	-						3 0	
01/04/04 14:55 042878431	at SHAFTSBURY RD .FINE	DKY.						TOWAWAY	3 0	U
Evt:000154390491	R.U.M. CODE:10 CROSS TRAFFIC					SHAFTSB				
19/05/04 06:30 042896635		DRY.				RUTLEDG		INJURÝ	2 0	1
Evt:000067915295	R.U.M. CODE:10 CROSS TRAFFIC					SHAFTSB				
05/07/04 14:20 043898702	at SHAFTSBURY RD .FINE	DRY.						TOWAWAY	2 0	0
Evt:000022276016	R.U.M. CODE:21 RIGHT THROUGH		CAR	F22	Est in	RUTLEDG	ST 60			

08/08/04 08:30 043905701	at SHAFTSBURY RD .FINE	DRY. CAR	M??	Sth in	SHAFTSB	RD 0	TOWAWAY	2 0	0
Evt:000021758450	R.U.M. CODE:11 RIGHT FAR	CAR	M26	Wst in	RUTLEDG	ST 50			
19/08/04 16:10 043913821	at SHAFTSBURY RD .FINE	DRY. CAR	F20	Wst in	RUTLEDG	ST 20	INJURY	2 0	1
Evt:000021246725	R.U.M. CODE: 21 RIGHT THROUGH	CAR		Est in	_				
23/05/04 09:45 042887941	at TRELAWNEY ST .FINE			Wst in	_		TOWAWAY	2 0	0
Evt:000020758332	R.U.M. CODE: 21 RIGHT THROUGH	CAR		Est in	_				
17/12/04 20:10 044934734	at TRELAWNEY ST .FINE	DRY. CAR		Wst in			TOWAWAY	2 0	0
Evt:000022658757 05/11/04 11:40 044929019	R.U.M. CODE:21 RIGHT THROUGH at WEST PD .OCAST			'Est in Wst in			TOWAWAY	2 0	0
Evt:000041757302	R.U.M. CODE: 21 RIGHT THROUGH	WEI. CAR		B Est in	_	-	IOWAWAI	2 0	U
*		CAIC	ACC:9		_	A:2	I:2	TA:7	
	TOTTE ROTELDGE ST		1100.7	111.0	10 1	2	I - Z	111.	
SHAFTSBURY RD									
26/09/04 00:30 043918314	at GLEN ST .FINE	DRY. CAR	R M28	Nth in	SHAFTSB	RD 5	INJURY	2 0	1
Evt:000021903373	R.U.M. CODE: 21 RIGHT THROUGH	4 W	WHEEL DRIVE F40	Sth in	SHAFTSB	RD 50			
04/10/04 16:05 044917653	at GLEN ST .FINE	DRY. STA	ATION WAGON F42	Nth in	SHAFTSB	RD 5	TOWAWAY	2 0	0
Evt:000021877327	R.U.M. CODE: 42 LEAVING PARKING	LIG	GHT TRUCK M24	Nth in	SHAFTSB	RD 35			
10/11/04 12:15 044927689	at GLEN ST .FINE	DRY. CAR		Wst in	_	-	TOWAWAY	2 0	0
Evt:000023386908	R.U.M. CODE:13 RIGHT NEAR	CAR	R F32	Sth in	SHAFTSB	RD 50			
01/06/04 09:00 042892263	at HILLVIEW LA .FINE			Sth in			INJURY	2 0	1
Evt:000020839027	R.U.M. CODE: 37 LEFT TURN SIDESWIPE			Sth in				0 0	0
14/09/04 18:15 043914361 Evt:000022269607	at NUMBER 193 HN .FINE R.U.M. CODE:63 VEHICLE DOOR	DRY. CAR		Sth in Sth in			TOWAWAY	2 0	0
02/08/04 16:30 043904285	at RICHARDS AV .RAIN	_		Est in			томамау	2 0	0
Evt:000021678751	R.U.M. CODE:13 RIGHT NEAR			Nth in	-		IOWAWAI	2 0	U
26/03/04 09:44 041882393	at ROWE ST .FINE	_		Sth in			TOWAWAY	2 0	0
Evt:000020158047	R.U.M. CODE:10 CROSS TRAFFIC	CAR		Wst in		ST 5			
18/03/04 12:00 041879567	5m Sth of TRELAWNEY ST .FINE	DRY. CAR	F77	Wst in	TRELAWN	ST 15	INJURY	1 0	1
Evt:000020401706	R.U.M. CODE:87 OFF LFT/LFT BND=>OB	J FEN	ICE						
12/10/04 19:30 044927268	50m Sth of TRELAWNEY ST .FINE	DRY. LIG		Sth in			INJURY	2 0	1
Evt:000021761560	R.U.M. CODE: 30 REAR END	STA		Sth in					
*	TOTAL SHAFTSBURY RD		ACC:9	FA:0	K:0	IA:4	I:4	TA:5	
MECT DD									
WEST PD									
20/02/04 09:00 041867394	150m Nth of RUTLEDGE STREE OP .FINE	WET. CAR	F42	Sth in	WEST	PD 20	INJURY	3 0	2
Evt:000020069913	R.U.M. CODE: 30 REAR END	CAR		Sth in		PD 0	1110 0111	5 0	_
*		01111	ACC:1	FA:0		IA:1	I:2	TA:0	
WEST ST									
06/02/04 10:30 041868284	at RUTLEDGE ST .FINE	DRY. CAR	R F34	Est in	RUTLEDG	ST 5	TOWAWAY	2 0	0
Evt:000019466244	R.U.M. CODE: 10 CROSS TRAFFIC	CAR	F83	Nth in	WEST	ST 40			
*	TOTAL WEST ST		ACC:1	FA:0	K:0	1A:0	I:0	TA:1	
**	TOTAL EASTWOOD		ACC:62	FA:0	K:0 I	A:25	I:28	TA:37	

ACCIDENTS WITHIN RYDE CITY LOCAL GOVERNMENT AREA (LGA): ***** March to December quarters *****

RYDE CITY LGA

DATE TIME REPORT NUM. IDENTIFYING OBJECT .WEATHER SURF. VEHICLES AGE STREET TRAVELLING SPD SEVERITY TU K I

EASTWOOD

========

BALACLAVA RD									
13/05/05 19:51 052969128 Evt:000024148403	5m Est of BLAXLAND RD .OCAST WET R.U.M. CODE:81 OFF LEFT/RT BND=>OBJ	. LIGHT TRUCK		h in BLAXLA t in BALACL		TOWAWAY	2	0 (0
27/09/05 08:50 053995691	20m Est of BLAXLAND RD .OCAST WET	. CAR	F33 Ws	t in BALACL	A RD 60	TOWAWAY	2	0 (0
Evt:000025295643	R.U.M. CODE:34 LANE CHANGE RIGHT	CAR	F25 Ws	st in BALACL	A RD 60				
*	TOTAL BALACLAVA RD	ACC:2	FA	x:0 K:0	IA:0	I:0	TA:	2	
BALL AV									
05/05/05 18:15 052969049	at DOOMBEN AV .FINE DRY	. CAR	M40 Es	st in DOOMBE	N AV 20	INJURY	2	0 1	1
Evt:000024021619	R.U.M. CODE:13 RIGHT NEAR	PEDAL CYCLE	F29 Nt	h in BALL	AV				
*	TOTAL BALL AV	ACC:1	FA	x:0 K:0	IA:1	I:1	TA:	0	
BLAXLAND RD									
16/02/05 06:05 051967312	at BALACLAVA RD .FINE DRY	. MOTORCYCLE	M24 Nt	h in BLAXLA	N RD 30	TOWAWAY	2	0 (0
Evt:000023468929	R.U.M. CODE: 21 RIGHT THROUGH	CAR	M52 St	h in BLAXLA	N RD 60				
22/03/05 22:20 051957225	at BALACLAVA RD .RAIN WET	. CAR	M19 St	h in BLAXLA	N RD 50	INJURY	1	0 1	1
Evt:000023205715	R.U.M. CODE:70 OFF ROAD TO LEFT	ROLLOVER							
09/04/05 22:20 052957991	at BALACLAVA RD .FINE DRY	. CAR	F36 Ws	t in BALACL	A RD 15	TOWAWAY	3	0 (J
Evt:000023390872	R.U.M. CODE: 10 CROSS TRAFFIC	CAR	M20 Nt	h in BLAXLA	N RD 60				
28/04/05 22:00 052961166	at BALACLAVA RD .FINE DRY	. CAR	M33 Nt	h in BLAXLA	N RD 5	TOWAWAY	2	0 (J
Evt:000023778968	R.U.M. CODE:21 RIGHT THROUGH	CAR	M26 St	h in BLAXLA	N RD 60				
10/05/05 09:30 052964063	at BALACLAVA RD .FINE DRY	. CAR	F32 Nt	h in BLAXLA	N RD 60	TOWAWAY	2	0 (J
Evt:000023722061	R.U.M. CODE: 10 CROSS TRAFFIC	CAR	M29 Ws	st in BALACL	A RD 30				
30/05/05 21:50 052968545	at BALACLAVA RD .FINE DRY	. CAR	F21 Nt	h in BLAXLA	N RD 5	TOWAWAY	2	0 (J
Evt:000023857536	R.U.M. CODE:21 RIGHT THROUGH	LIGHT TRUCK	M22 St	h in BLAXLA	N RD 60				
04/07/05 11:00 053981899	at BALACLAVA RD .FINE DRY	. LIGHT TRUCK	M19 St	h in BLAXLA	N RD 65	INJURY	2	0 2	2
Evt:000045909902	R.U.M. CODE:21 RIGHT THROUGH	LIGHT TRUCK	M30 Nt	h in BLAXLA	N RD 5				
20/08/05 16:00 053988118	at BALACLAVA RD .OCAST DRY	. CAR	M37 Nt	h in BLAXLA	N RD 20	INJURY	2	0 1	1
Evt:000081306297	R.U.M. CODE:21 RIGHT THROUGH	CAR	F42 St	h in BLAXLA	N RD 60				
21/08/05 20:50 053992388	at BALACLAVA RD .FINE DRY	. CAR	F48 Nt	h in BLAXLA	N RD 15	TOWAWAY	2	0 (J
Evt:000025418553	R.U.M. CODE:21 RIGHT THROUGH	CAR	F22 St	h in BLAXLA	N RD 60				
20/10/05 19:19 054002213	at BALACLAVA RD .RAIN WET	. CAR	M25 Nt	h in BLAXLA	N RD 10	TOWAWAY	2	0 (J
Evt:000025339118	R.U.M. CODE:21 RIGHT THROUGH	CAR	F37 St	h in BLAXLA	N RD 60				

25/12/05 10:50 054015664										
	at BALACLAVA RD .	FINE DRY.	CAR M3	35 Nth in	BLAXLAN 1	RD 15	INJURY	2	0	1
Evt:000025414344	R.U.M. CODE: 21 RIGHT THROUGH		CAR M5	7 Sth in	BLAXLAN I	RD 60				
17/03/05 17:45 051954277	10m Nth of BALACLAVA RD .	RAIN WET.	CAR M1	19 Wst in	BLAXLAN 1	RD 5	TOWAWAY	2	0	0
Evt:000023421138	R.U.M. CODE: 47 EMERGING FROM	DRIVE	CAR F2	24 Sth in	BLAXLAN 1	RD 55				
03/09/05 22:15 053000302	100m Sth of BALACLAVA RD .	RAIN WET.	CAR M2	22 Sth in	BLAXLAN 1	RD 15	TOWAWAY	2	0	0
Evt:000024617059	R.U.M. CODE:21 RIGHT THROUGH			20 Nth in						
24/06/05 12:15 052981795		OCAST WET.		34 Nth in			TOWAWAY	2	0	0
Evt:000024277673	R.U.M. CODE:30 REAR END			19 Nth in						
27/03/05 09:39 051954962		FINE DRY.		18 Nth in			TOWAWAY	3	0	0
Evt:000023180720	R.U.M. CODE:30 REAR END			51 Nth in				_	_	
08/02/05 18:00 051949355		FINE DRY.	-	28 Sth in			TOWAWAY	2	0	0
Evt:000023331374	R.U.M. CODE: 21 RIGHT THROUGH			ol Nth in					_	_
30/09/05 16:10 053996915		FINE DRY.		20 Sth in			TOWAWAY	4	0	0
Evt:000025200306	R.U.M. CODE:30 REAR END			73 Sth in				_	•	_
01/02/05 08:10 051949286		FINE DRY.		29 Sth in			INJURY	2	0	2
Evt:000023024579	R.U.M. CODE: 21 RIGHT THROUGH			29 Nth in				_	•	_
21/04/05 11:10 052961857		OCAST DRY.		3 Est in			TOWAWAY	2	0	0
Evt:000023458715	R.U.M. CODE:10 CROSS TRAFFIC			?? Sth in				_	_	_
28/04/05 14:30 052963279		FINE DRY.	-	27 Sth in			INJURY	2	0	3
Evt:000023614448	R.U.M. CODE: 21 RIGHT THROUGH			19 Nth in				_	_	
18/06/05 15:00 052973049		FINE DRY.		35 Sth in			INJURY	2	0	1
Evt:000024079527	R.U.M. CODE:21 RIGHT THROUGH			20 Nth in						
*	TOTAL BLAXLAND RD		ACC:21	FA:0	K:0	IA:7	I:11	TA:	14	
CLIVE RD										
	150m Eat of UTILIZIEN DD	OCACE DDV	CAD ME	7 Eat in	CI IVE	DD IImle	TOUA WAY	2	0	٥
30/01/05 15:15 051943928		OCAST DRY.		57 Est in		-	TOWAWAY	2	0	0
30/01/05 15:15 051943928 Evt:000024603485	R.U.M. CODE:93 PKD VEH RUNAWA		LIGHT TRUCK	Wst in	CLIVE	RD 0		_		0
30/01/05 15:15 051943928					CLIVE	-	TOWAWAY	2 TA:		0
30/01/05 15:15 051943928 Evt:000024603485	R.U.M. CODE:93 PKD VEH RUNAWA		LIGHT TRUCK	Wst in	CLIVE	RD 0		_		0
30/01/05 15:15 051943928 Evt:000024603485 * ETHEL ST	R.U.M. CODE:93 PKD VEH RUNAWA TOTAL CLIVE RD	AY=>OBJ	LIGHT TRUCK ACC:1	Wst in FA:0	CLIVE I	RD 0	I:0	TA:	1	
30/01/05 15:15 051943928 Evt:000024603485 * ETHEL ST 31/08/05 09:20 053988791	R.U.M. CODE:93 PKD VEH RUNAWA TOTAL CLIVE RD 40m Wst of BLAXLAND RD .	AY=>OBJ .FINE DRY.	LIGHT TRUCK ACC:1 OTHER MOT.VEH. ??	Wst in FA:0	CLIVE K: 0	RD 0 IA:0 ST Unk		TA:		
30/01/05 15:15 051943928 Evt:000024603485 * ETHEL ST 31/08/05 09:20 053988791 Evt:000025202367	R.U.M. CODE:93 PKD VEH RUNAWA TOTAL CLIVE RD 40m Wst of BLAXLAND RD . R.U.M. CODE:71 OFF RD LEFT =>	AY=>OBJ FINE DRY. > OBJ	LIGHT TRUCK ACC:1 OTHER MOT.VEH. ??	Wst in FA:0 ?? Est in Est in	CLIVE K:0 ETHEL	RD 0 IA:0 ST Unk ST 0	I:0	та: 2	1 0	0
30/01/05 15:15 051943928 Evt:000024603485 * ETHEL ST 31/08/05 09:20 053988791 Evt:000025202367 23/04/05 18:47 052960943	R.U.M. CODE:93 PKD VEH RUNAWA TOTAL CLIVE RD 40m Wst of BLAXLAND RD . R.U.M. CODE:71 OFF RD LEFT => at RAILWAY PD .	AY=>OBJ .FINE DRY.	OTHER MOT.VEH. ?? CAR CAR	Wst in FA:0 P? Est in Est in 75 Nth in	CLIVE K:0 ETHEL RAILWAY RAILWAY RAILWAY CLIVE CL	RD 0 IA:0 ST Unk ST 0 PD 5	I:0	та: 2	1	0
30/01/05 15:15 051943928 Evt:000024603485 * ETHEL ST 31/08/05 09:20 053988791 Evt:000025202367 23/04/05 18:47 052960943 Evt:000134410392	R.U.M. CODE: 93 PKD VEH RUNAWA TOTAL CLIVE RD 40m Wst of BLAXLAND RD . R.U.M. CODE: 71 OFF RD LEFT => at RAILWAY PD . R.U.M. CODE: 2 PED FAR SIDE	AY=>OBJ FINE DRY. > OBJ	OTHER MOT.VEH. ?? CAR CAR PEDESTRIAN	Wst in FA:0 P? Est in Est in 75 Nth in 80 Wst in	CLIVE K:0 ETHEL ETHEL RAILWAY RAILWA	RD 0 IA:0 ST Unk ST 0 PD 5 PD	I:0 TOWAWAY INJURY	TA:	1 0 0	0
30/01/05 15:15 051943928 Evt:000024603485 * ETHEL ST 31/08/05 09:20 053988791 Evt:000025202367 23/04/05 18:47 052960943 Evt:000134410392	R.U.M. CODE:93 PKD VEH RUNAWA TOTAL CLIVE RD 40m Wst of BLAXLAND RD . R.U.M. CODE:71 OFF RD LEFT => at RAILWAY PD .	AY=>OBJ FINE DRY. > OBJ	OTHER MOT.VEH. ?? CAR CAR	Wst in FA:0 P? Est in Est in 75 Nth in	CLIVE K:0 ETHEL ETHEL RAILWAY RAILWA	RD 0 IA:0 ST Unk ST 0 PD 5	I:0	та: 2	1 0 0	0
30/01/05 15:15 051943928 Evt:000024603485 * ETHEL ST 31/08/05 09:20 053988791 Evt:000025202367 23/04/05 18:47 052960943 Evt:000134410392	R.U.M. CODE: 93 PKD VEH RUNAWA TOTAL CLIVE RD 40m Wst of BLAXLAND RD . R.U.M. CODE: 71 OFF RD LEFT => at RAILWAY PD . R.U.M. CODE: 2 PED FAR SIDE	AY=>OBJ FINE DRY. > OBJ	OTHER MOT.VEH. ?? CAR CAR PEDESTRIAN	Wst in FA:0 P? Est in Est in 75 Nth in 80 Wst in	CLIVE K:0 ETHEL ETHEL RAILWAY RAILWA	RD 0 IA:0 ST Unk ST 0 PD 5 PD	I:0 TOWAWAY INJURY	TA:	1 0 0	0
30/01/05 15:15 051943928 Evt:000024603485 * ETHEL ST 31/08/05 09:20 053988791 Evt:000025202367 23/04/05 18:47 052960943 Evt:000134410392 * FIRST AV	R.U.M. CODE: 93 PKD VEH RUNAWA TOTAL CLIVE RD 40m Wst of BLAXLAND RD . R.U.M. CODE: 71 OFF RD LEFT => at RAILWAY PD . R.U.M. CODE: 2 PED FAR SIDE TOTAL ETHEL ST	AY=>OBJ FINE DRY. OBJ FINE DRY.	OTHER MOT.VEH. ?? CAR CAR CAR PEDESTRIAN ACC: 2	Wst in FA:0 ?? Est in Est in The Solution FA:0	CLIVE 1 K:0 ETHEL ETHEL RAILWAY RAILWAY K:0	RD 0 IA:0 ST Unk ST 0 PD 5 PD IA:1	I:0 TOWAWAY INJURY I:1	TA:	1 0 0	0
30/01/05 15:15 051943928 Evt:000024603485 * ETHEL ST 31/08/05 09:20 053988791 Evt:000025202367 23/04/05 18:47 052960943 Evt:000134410392 * FIRST AV 16/10/05 16:40 054002105	R.U.M. CODE: 93 PKD VEH RUNAWA TOTAL CLIVE RD 40m Wst of BLAXLAND RD . R.U.M. CODE: 71 OFF RD LEFT => at RAILWAY PD . R.U.M. CODE: 2 PED FAR SIDE TOTAL ETHEL ST 5m Wst of BLAXLAND RD .	AY=>OBJ FINE DRY. > OBJ	OTHER MOT.VEH. ?? CAR CAR PEDESTRIAN ACC: 2 CAR CAR	Wst in FA:0 P: Est in Est in The St in The St in FA:0 So Sth in	CLIVE 1 K:0 ETHEL ETHEL RAILWAY RAILWAY K:0	RD 0 IA:0 ST Unk ST 0 PD 5 PD IA:1	I:0 TOWAWAY INJURY	TA:	1 0 0	0
30/01/05 15:15 051943928 Evt:000024603485 * ETHEL ST 31/08/05 09:20 053988791 Evt:000025202367 23/04/05 18:47 052960943 Evt:000134410392 * FIRST AV 16/10/05 16:40 054002105 Evt:000024899820	R.U.M. CODE: 93 PKD VEH RUNAWA TOTAL CLIVE RD 40m Wst of BLAXLAND RD . R.U.M. CODE: 71 OFF RD LEFT => at RAILWAY PD . R.U.M. CODE: 2 PED FAR SIDE TOTAL ETHEL ST 5m Wst of BLAXLAND RD . R.U.M. CODE: 13 RIGHT NEAR	AY=>OBJ FINE DRY. OBJ FINE DRY. RAIN WET.	OTHER MOT.VEH. ?? CAR CAR PEDESTRIAN ACC: 2 CAR CAR ACC: 2	Wst in FA:0 P? Est in Est in 75 Nth in 80 Wst in FA:0 So Sth in 82 Est in	CLIVE K:0 ETHEL ETHEL RAILWAY K:0 ELAXLAN FIRST	RD 0 IA:0 ST Unk ST 0 PD 5 PD IA:1 RD 40 AV 0	I:0 TOWAWAY INJURY I:1 INJURY	TA: 2 3 TA:	1 0 0 1	0 1
30/01/05 15:15 051943928 Evt:000024603485 * ETHEL ST 31/08/05 09:20 053988791 Evt:000025202367 23/04/05 18:47 052960943 Evt:000134410392 * FIRST AV 16/10/05 16:40 054002105 Evt:000024899820 07/02/05 15:20 051946453	R.U.M. CODE: 93 PKD VEH RUNAWA TOTAL CLIVE RD 40m Wst of BLAXLAND RD . R.U.M. CODE: 71 OFF RD LEFT => at RAILWAY PD . R.U.M. CODE: 2 PED FAR SIDE TOTAL ETHEL ST 5m Wst of BLAXLAND RD . R.U.M. CODE: 13 RIGHT NEAR at EAST PD .	AY=>OBJ FINE DRY. OBJ FINE DRY.	CAR CAR CAR CAR CAR CAR CAR CAC: 2 CAR CAR ACC: 2 CAR CAR CAR CAR CAR CAR CAR CAR CAR CA	Wst in FA:0 P? Est in Est in 75 Nth in FA:0 So Sth in FA:0 So Sth in 74 Est in 74 Est in	CLIVE K:0 ETHEL ETHEL RAILWAY K:0 BLAXLAN FIRST FIRST	RD 0 IA:0 ST Unk ST 0 PD 5 PD IA:1 RD 40 AV 0 AV Unk	I:0 TOWAWAY INJURY I:1	TA: 2 3 TA:	1 0 0	0 1
30/01/05 15:15 051943928 Evt:000024603485 * ETHEL ST 31/08/05 09:20 053988791 Evt:000025202367 23/04/05 18:47 052960943 Evt:000134410392 * FIRST AV 16/10/05 16:40 054002105 Evt:000024899820 07/02/05 15:20 051946453 Evt:000023266219	R.U.M. CODE: 93 PKD VEH RUNAWA TOTAL CLIVE RD 40m Wst of BLAXLAND RD . R.U.M. CODE: 71 OFF RD LEFT => at RAILWAY PD . R.U.M. CODE: 2 PED FAR SIDE TOTAL ETHEL ST 5m Wst of BLAXLAND RD . R.U.M. CODE: 13 RIGHT NEAR at EAST PD . R.U.M. CODE: 21 RIGHT THROUGH	AY=>OBJ FINE DRY. OBJ FINE DRY. RAIN WET.	CAR FOR CAR MACAR	Wst in FA:0 P? Est in Est in 75 Nth in FA:0 So Sth in FA:0 So Sth in 74 Est in 14 Wst in	CLIVE K:0 ETHEL ETHEL RAILWAY K:0 BLAXLAN FIRST FIRST FIRST FIRST	RD 0 IA:0 ST Unk ST 0 PD 5 PD IA:1 RD 40 AV 0 AV Unk AV 70	I:0 TOWAWAY INJURY I:1 INJURY TOWAWAY	TA: 2 3 TA:	1 0 0 1	0 1 1 0
30/01/05 15:15 051943928 Evt:000024603485 * ETHEL ST 31/08/05 09:20 053988791 Evt:000025202367 23/04/05 18:47 052960943 Evt:000134410392 * FIRST AV 16/10/05 16:40 054002105 Evt:000024899820 07/02/05 15:20 051946453 Evt:000023266219 06/04/05 11:20 052960302	R.U.M. CODE: 93 PKD VEH RUNAWA TOTAL CLIVE RD 40m Wst of BLAXLAND RD . R.U.M. CODE: 71 OFF RD LEFT => at RAILWAY PD . R.U.M. CODE: 2 PED FAR SIDE TOTAL ETHEL ST 5m Wst of BLAXLAND RD . R.U.M. CODE: 13 RIGHT NEAR at EAST PD . R.U.M. CODE: 21 RIGHT THROUGH at EAST PD .	AY=>OBJ FINE DRY. OBJ FINE DRY. RAIN WET.	CAR FOR CAR MACAR	Wst in FA:0 P? Est in Est in 75 Nth in FA:0 So Sth in FA:0 So Sth in 74 Est in 14 Wst in 12 Sth in	CLIVE K:0 ETHEL ETHEL RAILWAY K:0 BLAXLAN FIRST FIRST FIRST EAST	RD 0 IA:0 ST Unk ST 0 PD 5 PD IA:1 RD 40 AV 0 AV Unk AV 70 PD 35	I:0 TOWAWAY INJURY I:1 INJURY	TA: 2 3 TA:	1 0 0 1	0 1
30/01/05 15:15 051943928 Evt:000024603485 * ETHEL ST 31/08/05 09:20 053988791 Evt:000025202367 23/04/05 18:47 052960943 Evt:000134410392 * FIRST AV 16/10/05 16:40 054002105 Evt:000024899820 07/02/05 15:20 051946453 Evt:000023266219	R.U.M. CODE: 93 PKD VEH RUNAWA TOTAL CLIVE RD 40m Wst of BLAXLAND RD . R.U.M. CODE: 71 OFF RD LEFT => at RAILWAY PD . R.U.M. CODE: 2 PED FAR SIDE TOTAL ETHEL ST 5m Wst of BLAXLAND RD . R.U.M. CODE: 13 RIGHT NEAR at EAST PD . R.U.M. CODE: 21 RIGHT THROUGH at EAST PD . R.U.M. CODE: 21 RIGHT THROUGH	AY=>OBJ FINE DRY. OBJ FINE DRY. RAIN WET.	CAR FOR CAR MACAR CAR MACAR MA	Wst in FA:0 P? Est in Est in 75 Nth in FA:0 So Sth in FA:0 So Sth in 74 Est in 14 Wst in	CLIVE K:0 ETHEL ETHEL RAILWAY K:0 BLAXLAN FIRST FIRST FIRST EAST EAST	RD 0 IA:0 ST Unk ST 0 PD 5 PD IA:1 RD 40 AV 0 AV Unk AV 70 PD 35 PD	I:0 TOWAWAY INJURY I:1 INJURY TOWAWAY	TA: 2 3 TA: 3 2	1 0 0 1	0 1 1 0 1

Evt:000023369476	R.U.M. CODE: 21 RIGHT THROUGH		CAR	M27	Est in	FIRST	AV	70				
22/06/05 08:22 052973355	at EAST PD .FINE D	RY.	STATION WAGON	F53	Est in	FIRST	AV	10	TOWAWAY	2	0	0
Evt:000024938365	R.U.M. CODE:21 RIGHT THROUGH		CAR	F40	Wst in	FIRST	AV	60				
30/06/05 13:30 052976159	at EAST PD .RAIN W	ET.	CAR	M83	Sth in	EAST	PD	20	TOWAWAY	1	0	0
Evt:000024398518	R.U.M. CODE:87 OFF LFT/LFT BND=>OBJ		UTILITY POLE									
FIRST AV												
23/08/05 14:30 053014889	at EAST PD .FINE D	RY	LARGE RIGID	222	Est in	FTRST	AV	20	INJURY	2	0	1
Evt:000024634014	R.U.M. CODE: 0 PED NEARSIDE		PEDESTRIAN		Unk in		AV	20	1110 0111	_	Ü	_
11/11/05 10:20 054019139		RY.	CAR		Est in		AV	60	TOWAWAY	3	0	0
Evt:000025422046	R.U.M. CODE:30 REAR END		CAR		Est in		AV	0				
28/11/05 14:52 054021764		ET.	CAR		Wst in				INJURY	3	0	1
Evt:000025842677	R.U.M. CODE:21 RIGHT THROUGH		CAR		Est in		AV	20		_	-	_
10/12/05 07:35 054014037		RY.	CAR	M36	Sth in	FIRST	AV	20	TOWAWAY	2	0	0
Evt:000025732068	R.U.M. CODE:21 RIGHT THROUGH		CAR	M59	Nth in	FIRST	AV U					
17/12/05 10:45 054015425		RY.	CAR		Est in		AV	10	TOWAWAY	2	0	0
Evt:000025329830	R.U.M. CODE:21 RIGHT THROUGH		CAR	M25	Wst in	FIRST	AV	60				
10/06/05 20:00 052978561		RY.	CAR	F30	Est in	FIRST	AV	55	TOWAWAY	1	0	0
Evt:000024001248	R.U.M. CODE:66 OBJECT ON ROAD		OTH NON FIXED									
26/10/05 09:40 054002488		RY.	CAR	M17	Est in	FIRST	AV	35	TOWAWAY	2	0	0
Evt:000025326034	R.U.M. CODE:34 LANE CHANGE RIGHT		CAR	F64	Est in	FIRST	AV	50				
13/12/05 22:30 054024687	15m Wst of RYEDALE RD .RAIN W	ET.	CAR	???	Wst in	FIRST	AV	15	INJURY	2	0	1
Evt:000026089267	R.U.M. CODE: 40 U TURN		TOW TRUCK	???	Wst in	FIRST	AV	50				
20/05/05 19:50 052967963	10m Est of WEST PD .FINE D	RY.	CAR	M24	Wst in	FIRST	AV	30	TOWAWAY	2	0	0
Evt:000025591985	R.U.M. CODE: 30 REAR END		LIGHT TRUCK	M48	Wst in	FIRST	AV	0				
*	TOTAL FIRST AV		ACC:1	5	FA:0	K:0	IA:5	5	I:5	TA	:10	
HILLLVIEW LA												
06/06/05 11:59 052983211	250m Est of SHAFTSBURY RD .FINE D	RY.	CAR	F42	Est in	HILLLVI	LA	5	INJURY	2	0	1
Evt:000026416786	R.U.M. CODE: 0 PED NEARSIDE		PEDESTRIAN			HILLLVI						
*	TOTAL HILLLVIEW LA		ACC:1]	FA:0	K:0	IA:1		I:1	TA:	0	
HILLVIEW RD												
										_	_	_
13/11/05 19:47 054013767		RY.	CAR			LAKESID			TOWAWAY	2	0	Ü
Evt:000146863692	R.U.M. CODE:10 CROSS TRAFFIC		TAXI			HILLVIE				-1	_	_
23/11/05 08:35 054013824	200m Wst of LAKESIDE RD .OCAST D	RY.		M/8	Est in	HILLVIE	RD (Jnk	INJURY	Τ	0	2
Evt:000025866728	R.U.M. CODE:87 OFF LFT/LFT BND=>OBJ		UTILITY POLE			0						
*	TOTAL HILLVIEW RD		ACC:2		FA:0	K:0	IA:1	L	I:2	TA	: 1	
LAKESIDE RD												
12/01/05 06:25 05102002	50m Nth of CLIVE RD .FINE D	DV	CAD	M1 7	M+h	LAKESID	חם	6 =	TOMA WAY	1	0	0
12/01/05 06:35 051939023 Evt:000022491825	R.U.M. CODE:71 OFF RD LEFT => OBJ	KI.	FENCE	1 _Λ 1 Τ \	IN CII III	TAVESID	KD	05	IOWAWAI	Т	U	U
FAC.00007743T872	K.O.M. CODE.II OFF KD FEFT => OB)		L TINCE									

MIDSON RD

PROGRESS AV

15/10/05 17:40 054000892 100m Sth of HILLVIEW RD .OCAST DRY. CAR M56 Sth in PROGRES AV 2 INJURY 2 0
Evt:000027009884 R.U.M. CODE: 3 PED ON CARRIAGEWAY PEDESTRIAN F28 Unk in PROGRES AV
* TOTAL PROGRESS AV ACC:1 FA:0 K:0 IA:1 I:1 TA:0

RAILWAY PD

28/04/05 18:15 052963292 20m Nth of ROWE ST .FINE DRY. OTHER MOT.VEH. ??? Sth in RAILWAY PD Unk INJURY 2 0 1

* TOTAL RAILWAY PD ACC:1 FA:0 K:0 IA:1 I:1 TA:0

OTHER BUS

CAR

M?? Est in RUTLEDG ST 50

F28 Wst in RUTLEDG ST 0

K:0

ACC:9 FA:0

M?? Wst in RUTLEDG ST Unk TOWAWAY

IA:2

I:2

TA:7

RUTLEDGE ST 29/04/05 23:45 052963329 PD .FINE DRY. CAR F19 Sth in EAST PD 5 TOWAWAY $2 \ 0 \ 0$ at EAST Evt:000023572322 R.U.M. CODE: 21 RIGHT THROUGH CAR F18 Nth in EAST PD 50 03/09/05 21:15 053990063 at. EAST PD .RAIN WET. 4 WHEEL DRIVE M46 Est in RUTLEDG ST 5 TOWAWAY 2 0 0 Evt:000024618259 R.U.M. CODE: 21 RIGHT THROUGH CAR F55 Wst in RUTLEDG ST 55 20/01/05 19:15 051941414 SHAFTSBURY RD .FINE WET. CAR M20 Nth in SHAFTSB RD 10 INJURY 2 0 1 Evt:000022910668 R.U.M. CODE:13 RIGHT NEAR CAR F35 Wst in RUTLEDG ST 60 09/10/05 19:20 054998388 SHAFTSBURY RD .FINE DRY. CAR F27 Est in RUTLEDG ST 30 TOWAWAY 2 0 0 Evt:000024962247 R.U.M. CODE: 10 CROSS TRAFFIC CAR M58 Nth in SHAFTSB RD 50 11/12/05 17:35 054015296 SHAFTSBURY RD .FINE DRY. CAR F19 Sth in RUTLEDG ST 30 TOWAWAY 2 0 0 Evt:000025275430 R.U.M. CODE: 21 RIGHT THROUGH 4 WHEEL DRIVE ?45 Nth in RUTLEDG ST 55 02/04/05 19:50 052962926 at TRELAWNEY ST .FINE DRY. CAR M18 Wst in RUTLEDG ST 20 TOWAWAY $2 \ 0 \ 0$ R.U.M. CODE: 21 RIGHT THROUGH Evt:000044334402 CAR M33 Est in RUTLEDG ST 60 10/06/05 06:20 052973911 TRELAWNEY ST .FINE DRY. CAR F26 Sth in TRELAWN ST 20 TOWAWAY 2 0 0at Evt:000026213781 R.U.M. CODE:13 RIGHT NEAR CAR M64 Est in RUTLEDG ST 60 TRELAWNEY 29/06/05 13:45 052984623 ST .OCAST DRY. CAR F22 Wst in RUTLEDG ST 20 INJURY 2 0 1

R.U.M. CODE: 21 RIGHT THROUGH

R.U.M. CODE: 32 RIGHT REAR

5m Est of TRELAWNEY

TOTAL RUTLEDGE ST

SHAFTSBURY RD

Evt:000024566650

Evt:000023196450

22/01/05 22:20 051942527

02/12/05 14:15 054011221 at GLEN ST .FINE DRY. CAR F82 Wst in GLEN ST 10 TOWAWAY 2 0 0 Evt:000087554996 R.U.M. CODE:13 RIGHT NEAR TITTITTY M33 Sth in SHAFTSB RD 40 07/03/05 17:40 051951323 LA .FINE DRY. CAR M20 Nth in SHAFTSB RD 5 TOWAWAY at HTLLVTEW Evt:000045442601 R.U.M. CODE: 21 RIGHT THROUGH PASSENGER VAN M47 Sth in SHAFTSB RD 20 ST .FINE DRY. CAR M83 Nth in SHAFTSB RD 30 TOWAWAY 20/01/05 10:45 051941427 at ROWE Evt:000023032631 R.U.M. CODE: 10 CROSS TRAFFIC CAR M79 Wst in ROWE ST 10 22/12/05 10:00 054014526 ST 10 TOWAWAY 2 0 0 at ROWE ST .FINE DRY. CAR M55 Wst in ROWE Evt:000048795002 R.U.M. CODE: 13 RIGHT NEAR CAR F23 Sth in SHAFTSB RD 40

ST .FINE DRY. CAR

23/03/05 10:50 051953404 at TRELAWNEY ST .RAIN WET. LARGE RIGID M33 Sth in SHAFTSB RD Unk TOWAWAY 2 0 0 Evt:000024115239 R.U.M. CODE:49 OTHER MANOEUVRING CAR F73 Nth in SHAFTSB RD 0 TA:5

WINGATE AV

21/05/05 13:20 052967983 50m Est of LAKESIDE RD .FINE DRY. CAR M46 Nth in WINGATE AV 10 INJURY 2 0 1 Evt:000023787723 R.U.M. CODE: 2 PED FAR SIDE PEDESTRIAN F82 Sth in WINGATE AV TOTAL WINGATE AV ACC:1 FA:0 K:0 IA:1 I:1 TA:0

** TOTAL EASTWOOD ACC:63 FA:0 K:0 IA:21 I:26 TA:42



Saturn Modelling Background Data

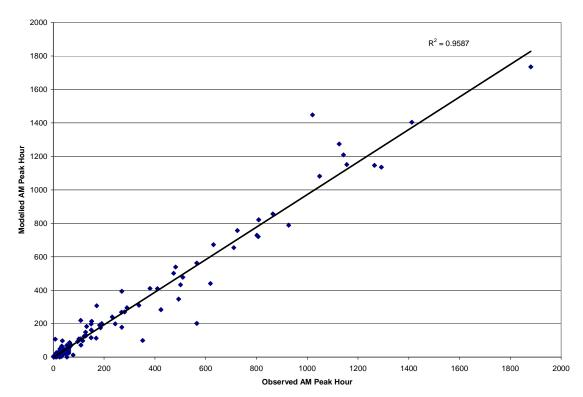
Zone Listings

Zone Type	Zone Number	Description
Lone Type	1	Blaxland Road North
	2	Vimiera Road
	3	Balaclava Road
	4	Lansdowne Street
	5	Edgar Street
		Blaxland Road South
	7	
		Denistone Road
	8	Ryedale Road
	9	East parade
	10	West Parade
E. damal	11	Trelawney St
External	12	Clanalpine St
	13	Shaftsbury Road south
	14	Rutledge Street
	15	Rowe Street
	16	Richards Ave
	17	Shaftsbury Road north
	18	Hillview Road
	19	Lakeside Road
	20	Wingate Avenue
	21	Eastwood Ave
	22	West Parade
	23	Doomden Avenue
	101	Rowe Street public off street carpark
Public off street	102	Eastwood shopping centre carpark
carpark	103	Glen Street carpark
	104	Hillview Lane carpark
Residential	150	East of Blaxland Road between Lansdowne St and Balaclava Road
	151	East of Blaxland Road between Lansdowne Street to opposite Rowe Street
	152	East of Blaxland Road between Edgar Street and opposite Rowe St
	153	South of First Avenue between Denistone Road and Blaxland Road
	154	South of First Avenue between East Parade and Ryedale Road
	155	South of Ethel St between Blaxland Road and northern side of block
	156	North of Ethel Street between Blaxland Road and southern side of block
	157	South of May Street between Blaxland Road on northern side of block
	158	North of May Street between Ball Avenue and Blaxland Road
	159	South of Ball Avenue between Blaxland Road on northern side of block
	160	North of Wingate Avenue and next to West Parade
	161	North of Hillview Road and next to Lakeside Road
	162	North of Glen Street
	163	West of Shaftsbury Road and north of Richards Road

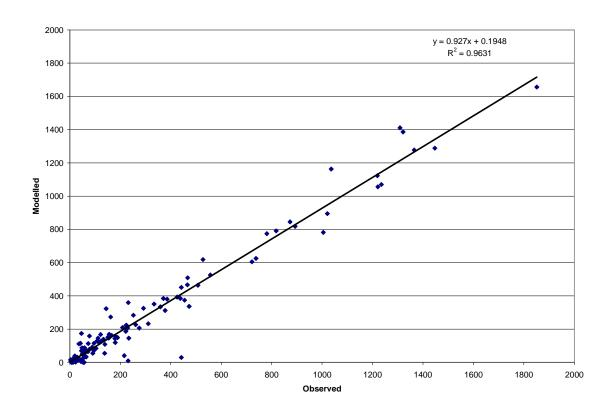
Zone Type	Zone Number	Description
	164	West of Shaftsbury Road and south of Richards Avenue and
	104	Rowe St
	165	West of Shaftsbury Road and north of Rutledge Street
	166	South of Rutledge Street between Trelawney Street and
	100	Shaftsbury Road
	167	South of Clanalpine Street between West Pde nd Trelawney
		Street
	168	East of Shaftsbury Road between Glen Reserve and Rowe
		Lane South of Clanalpine Street between Trelawney Street and
	169	West parade
	170	North side of first avenue
	203	Rowe St (East)
	204	Rowe St (East)
	205	Ethel St
	206	Ethel St
	207	May St
	208	May St
	209	Railway Pde (north)
	210	Railway Pde (south)
	214	Trelawney
	215	Trelawney
	216	Rowe St (West)
On Street parking	217	Rowe St (West)
l an en	218	Glen St
	219	Glen St
	220	Lakeside Rd (South)
	221	Lakeside Rd (South)
	222	Hillview Rd
	223	Hillview Rd
	224	Lakeside Rd (North)
	225	Lakeside Rd (North)
	226	West Pde
	227	West Pde
	228	Wingate Ave
Residential	250	Residential north of May Street and west of Ball Avenue
Commercial/Retail	251	South of May Street between Ethel Lane
	252	East of Railway Parade and south of Ethel St
	253	East of East Parade and north of Rowe Street
		West of Blaxland Road and between Rowe Street and Rowe
	254	Lane
	255	East of East Parade and between First Avenue and Rowe St
		South of Rowe Street and between West Parade and
	256	Trelawney Street
	257	Between West Parade, Rowe Street and The Avenue
	258	Between Hillview Road, Progress Street and Hillview Lane
	259	Between Lakeside , Progress and Hillview Road
	260	South of Glen Street and west of Glen Street carpark
		North of Rowe street between The Avenue and Shaftsbury
	261	Road
	262	Bagswood Public School

Zone Type	Zone Number	Description
	263	Ryedale Road commercial

2007 AM Peak Hour Calibration Results



2007 PM Peak Hour Calibration Results



Weekday AM Peak Hour Calibration

Description	Observed	MODELLED	GEH
Left into First Avenue from Blaxland Road	381	410	1.46
Northbound through on Blaxland Road at the intersection with			
First Avenue	501	432	3.19
Left into Blaxland Road from First Avenue	631	672	1.61
Right in Blaxland Road from First Avenue	807	720	3.15
Southbound through on Blaxland Road at the intersection with			
First Avenue	711	654	2.18
Right into First Avenue from Blaxland Road	494	347	7.17
Left from Progress Avenue into Hillview Lane	41	20	3.80
Travel from Progress Avenue into The Avenue at the			
roundabout	131	183	4.15
Right from Progress Avenue into Lakeside Road	31	10	4.64
From The Avenue into Lakeside Drive	565	201	18.60
From The Avenue into Hillview Lane	27	24	0.59
From Hillview Lane west into The Avenue	15	13	0.53
Through movement Hillview Lane at roundabout	5	6	0.43
From Hillview Lane West into Lakeside Road	23	12	2.63
Northbound through movement on Shaftsbury Road at			
intersection with Glen Street	183	189	0.44
Right into Glen Street from Shaftsbury Road	66	76	1.19
Left into Glen Street from Shaftsbury Road	61	36	3.59
Southbound through on Shaftsbury Road at the intersection			
with Glen Street	474	501	1.22
Left into Shaftsbury Road from Glen Street	26	49	3.76
Right into Shaftsbury Road from Glen Street	18	19	0.23
Left into Rowe Street West from Shaftsbury Road	11	14	0.85
Northbound through Movement on Shaftsbury Road at			
intersection with Rowe Street	149	198	3.72

Left into Shaftsbury Road from Rowe Street West	Description	Observed	MODELLED	GEH
Right into Shaftsbury Road from Rowe Street West	Left into Shaftsbury Road from Rowe Street West	10	11	0.31
Southbound through movement on Shaftsbury Road at Rowe Right from Rowe Street East into Shaftsbury Road 1 5 2.31		14	13	0.27
Street 482 538 2.48 Right from Shaftsbury Road into Rowe Street West 1 5 5 2.31 Through from Rowe Street East into Shaftsbury Road 30 21 1.78 Through from Rowe Street East to Rowe Street West 28 4 6.00 Right from Rowe Street East to Rowe Street West 39 43 0.62 Eastbound through movement on Rutledge Street at the intersection with Shaftsbury Road 1156 1151 0.15 Left from Shaftsbury Road 1156 1151 0.15 Left from Shaftsbury Road into Rutledge Street east 281 270 0.66 Southbound through movement on Shaftsbury Road at the intersection of Rutledge Street west 27 38 1.93 Left from Shaftsbury Road into Rutledge Street west 27 38 1.93 Left from Rutledge Street east into Shaftsbury Road 38 36 0.33 Westbound through movement on Rutledge Street at the intersection with Shaftsbury Road 38 36 0.33 Westbound through movement on Rutledge Street at the intersection with Shaftsbury Road 36 97 7.74 Right from Rutledge Street east into Shaftsbury Road 36 97 7.74 Right from Shaftsbury Road south into Rutledge Street 5 5 0.00 Northbound through movement on Shaftsbury Road at the intersection with Rutledge 108 108 0.00 Right from Shaftsbury Road south into Rutledge Street 126 126 0.00 Right from Shaftsbury Road south into Rutledge Street 126 126 0.00 Right from Trelawney Street into Rowe Street 151 214 4.66 Left from Rowe Street into Rowe Street 151 214 4.66 Left from Trelawney Street into Rowe Street 171 307 3.80 Westbound through movement on Trelawney Street 100 7 2.389 Left from Trelawney Street south into Rutledge Street 100 7 1.03 Rutledge Street into Trelawney Street North 96 93 0.31 Rutledge Street into Trelawney Street 100 7 1.03 Rutledge Street eastbound through at Trelawney Street 100 7 1.03 Rutledge Street into Trelawney Street 100 7 1.03 Rutledge Street				
Left from Rowe Street East into Shaftsbury Road 30 21 1.78	1	482	538	2.48
Left from Rowe Street East into Shaftsbury Road 30	Right from Shaftsbury Road into Rowe Street West	1	5	2.31
Through from Rowe Street East to Rowe Street West		30	21	1.78
Right from Rowe Street east into Shaftsbury Road	-	28	4	6.00
Left from Rutledge Street into Shaftsbury Road	-	51	14	6.49
Eastbound through movement on Rutledge Street at the intersection with Shaftsbury Road 1156 1151 0.15				
Intersection with Shaftsbury Road into Rutledge Street east				
Left from Shaftsbury Road into Rutledge Street east 281 270 0.66	_	1156	1151	0.15
Southbound through movement on Shaftsbury Road at the intersection of Rutledge Street		281	270	
Intersection of Rutledge Street 191 200 0.64 Right from Shaftsbury Road into Rutledge Street west 27 38 1.93 Left from Rutledge Street east into Shaftsbury Road 38 36 0.33 Westbound through movement on Rutledge Street at the intersection with Shaftsbury Road 725 756 1.14 Right from Rutledge Street east into Shaftsbury Road 725 756 1.14 Right from Rutledge Street east into Shaftsbury Road 36 97 7.48 Left from Shaftsbury Road south into Rutledge Street 5 5 0.00 Northbound through movement on Shaftsbury Road at the intersection with Rutledge 108 108 108 0.00 Right from Shaftsbury Road south into Rutledge Street 126 126 0.00 Left from Trelawney Street into Rowe Street 151 25 5.49 Right from Thelawney Street into Rowe Street 151 214 4.66 Left from Rowe Street into Rowe Street 151 214 4.66 Left from Rowe Street into Rowe Street 36 38 0.33 Northbound through movement on Rowe Street at the intersection of Trelawney Street 36 38 0.33 Northbound through movement on Trelawney Street at Rutledge Street 25 0 7.07 Right from Trelawney Street south into Rutledge Street at 25 0 7.07 Right from Trelawney Street into Rutledge Street east 109 72 3.89 Left from Rutledge Street into Trelawney Street 1021 11448 12.15 Rutledge Street eastbound through at Trelawney Street 100 7 1.03 Left into Rutledge Street west into Trelawney Street 100 7 1.03 Left into Rutledge Street west into Trelawney Street 100 7 1.03 Left from Rutledge Street into Trelawney Street 102 11448 12.15 Right from Rutledge Street west into Trelawney Street 100 7 1.03 Left into Rutledge Street from Trelawney Street 100 7 1.03 Left into Rutledge Street west into Trelawney Street 100 7 1.03 Left into Rutledge Street into Trelawney Street 100 7 1.03 Left into Rutledge Street from Trelawney Street 100 7 1.03 Left into Rutledge Street into Trelawney Street				
Right from Shaftsbury Road into Rutledge Street west	I	191	200	0.64
Left from Rutledge Street east into Shaftsbury Road 38 36 0.33 Westbound through movement on Rutledge Street at the intersection with Shaftsbury Road 725 756 1.14 Right from Rutledge Street east into Shaftsbury Road 36 97 7.48 Left from Shaftsbury Road south into Rutledge Street 5 5 0.00 Northbound through movement on Shaftsbury Road at the intersection with Rutledge 108 108 0.00 Right from Shaftsbury Road south into Rutledge Street 126 126 0.00 Right from Shaftsbury Road south into Rutledge Street 126 126 0.00 Left from Trelawney Street into Rowe Street 61 25 5.49 Right from Trelawney Street into Rowe Street 151 214 4.66 Right from Rowe Street into Trelawney Street 171 307 8.80 Westbound through movement on Rowe Street at the intersection of Trelawney Street 36 38 0.33 Northbound through movement on Trelawney Street at Rutledge Street 25 0 7.07 Right from Trelawney Street into Rutledge Street at 25 0 7.07 Right from Trelawney Street into Rutledge Street at 109 72 3.89 Left from Rutledge Street into Trelawney Street North 96 93 0.31 Rutledge Street eastbound through at Trelawney Street 1021 1448 12.15 Right from Rutledge Street west into Trelawney Street 1021 1448 12.15 Right from Rutledge Street west into Trelawney Street 100 7 1.03 Left into Rutledge Street from Trelawney Street onth 232 240 0.52 Southbound through movement on Trelawney Street 103 104 0.10 Left from Rutledge Street East into Trelawney Street 103 104 0.10 Eastbound through movement on Rutledge Street 809 821 0.42 Right from Rutledge Street East into Trelawney Street 186 175 0.82 Right from Rutledge Street East into Trelawney Street 186 39 1.07 Right from Rutledge Street East into Trelawney Street 31 3 4 0.42 Right from Rutledge Street East into Lakeside Road 31 0.7 Right from Lakeside R		27	38	
Westbound through movement on Rutledge Street at the intersection with Shaftsbury Road 36 97 7.48	<u> </u>	38	36	0.33
Intersection with Shaftsbury Road				
Right from Rutledge Street east into Shaftsbury Road 36 97 7.48		725	756	1.14
Left from Shaftsbury Road south into Rutledge Street 5 5 0.00		36	97	
Northbound through movement on Shaftsbury Road at the intersection with Rutledge		5	5	
Intersection with Rutledge	, , ,			
Right from Shaftsbury Road south into Rutledge Street		108	108	0.00
Left from Trelawney Street into Rowe Street	-	126	126	
Right from Trelawney Street into Rowe Street	<u> </u>	61	25	5.49
Left from Rowe Street into Trelawney Street	-			
Westbound through movement on Rowe Street at the intersection of Trelawney Street Left from Trelawney Street south into Rutledge Street Rutledge Street Rutledge Street Rutledge Street into Trelawney Street at Rutledge Street into Trelawney Street at Rutledge Street into Trelawney Street east Rutledge Street eastbound through at Trelawney Street North Rutledge Street eastbound through at Trelawney Street Rutledge Street west into Trelawney Street Rutledge Street from Trelawney Street at the intersection with Rutledge Street Right from Trelawney Street north Rutledge Street Right from Trelawney Street at Into Trelawney Street Rutledge Street East	· · · · · · · · · · · · · · · · · · ·	171	307	8.80
Intersection of Trelawney Street Sobject				
Left from Trelawney Street south into Rutledge Street at Rutledge Street on Trelawney Street at Rutledge Street on Trelawney Street into Rutledge Street east 109 7.07 Right from Trelawney Street into Rutledge Street east 109 72 3.89 Left from Rutledge Street into Trelawney Street North 96 93 0.31 Rutledge Street eastbound through at Trelawney Street 1021 1448 12.15 Right from Rutledge Street west into Trelawney Street 10 7 1.03 Left into Rutledge Street from Trelawney Street north 232 240 0.52 Southbound through movement on Trelawney Street at the intersection with Rutledge Street 25 6 4.83 Right from Trelawney Street north in Rutledge Street 25 6 4.83 Right from Rutledge Street East into Trelawney Street 103 104 0.10 Eastbound through movement on Rutledge Street 103 104 0.10 Eastbound through movement on Rutledge Street 186 175 0.82 Left from Rutledge Street east into Trelawney Street 186 175 0.82 Left from Rutledge Street east into Trelawney Street 186 175 0.82 Left from Hillview Road West into Lakeside Road 133 4 6.74 Eastbound through movement on Hillview Road at roundabout 46 39 1.07 Right from Hillview Road West into Lakeside Road 46 39 1.07 Right from Hillview Road West into Lakeside Road 47 Southbound through movement on Lakeside Road 47 Southbound through movement on Lakeside Road 47 Right from Lakeside Road 116 97 1.84 Right from Lakeside Road 116 97 1.84 Right from Lakeside Road north into Hillview Road 15 3 4.00 Left from Hillview Road east into Lakeside Road 53 70 2.17	•	60	47	1.78
Rutledge Street 25 0 7.07 Right from Trelawney Street into Rutledge Street east 109 72 3.89 Left from Rutledge Street into Trelawney Street North 96 93 0.31 Rutledge Street eastbound through at Trelawney Street 1021 1448 12.15 Right from Rutledge Street west into Trelawney Street 10 7 1.03 Left into Rutledge Street from Trelawney Street north 232 240 0.52 Southbound through movement on Trelawney Street at the intersection with Rutledge Street 25 6 4.83 Right from Trelawney Street north in Rutledge Street 55 30 3.83 Left from Rutledge Street East into Trelawney Street 103 104 0.10 Eastbound through movement on Rutledge Street at Trelawney Street 809 821 0.42 Right from Rutledge Street east into Trelawney Street 186 175 0.82 Left from Hillview Road West into Lakeside Road 33 4 6.74 Eastbound through movement on Hillview Road 63 66 0.37 Right from Hillview Road West into Lakeside Ro	Left from Trelawney Street south into Rutledge Street	36	38	0.33
Right from Trelawney Street into Rutledge Street east Left from Rutledge Street into Trelawney Street North Rutledge Street eastbound through at Trelawney Street Right from Rutledge Street west into Trelawney Street Right from Rutledge Street west into Trelawney Street Right from Rutledge Street from Trelawney Street Right from Rutledge Street from Trelawney Street Left into Rutledge Street from Trelawney Street north Rutledge Street from Trelawney Street at the intersection with Rutledge Street Southbound through movement on Trelawney Street Southbound through Street least into Trelawney Street Left from Rutledge Street East into Trelawney Street Right from Rutledge Street east into Lakeside Road Right from Hillview Road West into Lakeside Road Right from Hillview Road West into Lakeside Road Right from Hillview Road West into Lakeside Road Right from Hillview Road Road north into Hillview Road Right from Lakeside Road north into Hillview Road Right from Lakeside Road north into Hillview Road Left from Hillview Road east into Lakeside Road Southbound through movement on Lakeside Road Right from Lakeside Road north into Hillview Road Left from Hillview Road east into Lakeside Road Southbound through movement on Lakeside Road Right from Lakeside Road north into Hillview Road Left from Hillview Road east into Lakeside Road Right from Lakeside Road north into Lakeside Road Left from Hillview Road east into Lakeside Road Southbound through movement on Lakeside Road Right from Lakeside Road north into Lakeside Road Southbound through movement on Lakeside Road Right from Lakeside Road north into Hillview Road Left from Hillview Road east into Lakeside Road Southbound through movement on Lakeside Road Right from Lakeside Road north into Lakeside Road Right from Rutled	Northbound through movement on Trelawney Street at			
Left from Rutledge Street into Trelawney Street North Rutledge Street eastbound through at Trelawney Street Right from Rutledge Street west into Trelawney Street Right from Rutledge Street west into Trelawney Street Right from Rutledge Street from Trelawney Street Left into Rutledge Street from Trelawney Street north Left into Rutledge Street from Trelawney Street at the intersection with Rutledge Street Southbound through movement on Trelawney Street at the intersection with Rutledge Street Southbound through Street least into Trelawney Street Left from Rutledge Street East into Trelawney Street Trelawney Street Right from Rutledge Street east into Lakeside Road Right from Hillview Road West into Lakeside Road Right from Hillview Road West into Lakeside Road Right from Hillview Road West into Lakeside Road Right from Hillview Road Onth Into Hillview Road Right from Lakeside Road onth Into Hillview Road Right from Lakeside Road onth Into Hillview Road Left from Hillview Road east into Lakeside Road Southbound through movement on Lakeside Road Right from Lakeside Road onth Into Hillview Road Left from Hillview Road east into Lakeside Road Southbound through movement on Lakeside Road Right from Lakeside Road onth Into Hillview Road Left from Hillview Road east into Lakeside Road Southbound through movement on Lakeside Road Left from Hillview Road east into Lakeside Road Southbound through movement on Lakeside Road Right from Lakeside Road onth Into Hillview Road Left from Hillview Road east into Lakeside Road		25	0	7.07
Rutledge Street eastbound through at Trelawney Street 1021 1448 12.15 Right from Rutledge Street west into Trelawney Street 10 7 1.03 Left into Rutledge Street from Trelawney Street north 232 240 0.52 Southbound through movement on Trelawney Street at the intersection with Rutledge Street 25 6 4.83 Right from Trelawney Street north in Rutledge Street 25 6 4.83 Right from Trelawney Street north in Rutledge Street 25 30 3.83 Left from Rutledge Street East into Trelawney Street 103 104 0.10 Eastbound through movement on Rutledge Street at Trelawney Street 809 821 0.42 Right from Rutledge Street east into Trelawney Street 186 175 0.82 Left from Hillview Road West into Lakeside Road 33 4 6.74 Eastbound through movement on Hillview Road at roundabout 46 39 1.07 Right from Hillview Road West into Lakeside Road 63 66 0.37 Right from Hillview Road West into Lakeside Road 116 97 1.84 Right from Lakeside Road 15 3 4.00 Left from Hillview Road east into Lakeside Road 53 70 2.17	Right from Trelawney Street into Rutledge Street east	109	72	3.89
Right from Rutledge Street west into Trelawney Street 10 7 1.03 Left into Rutledge Street from Trelawney Street north 232 240 0.52 Southbound through movement on Trelawney Street at the intersection with Rutledge Street 25 6 4.83 Right from Trelawney Street north in Rutledge Street 55 30 3.83 Left from Rutledge Street East into Trelawney Street 103 104 0.10 Eastbound through movement on Rutledge Street at Trelawney Street 809 821 0.42 Right from Rutledge Street east into Trelawney Street 186 175 0.82 Left from Hillview Road West into Lakeside Road 33 4 6.74 Eastbound through movement on Hillview Road at roundabout 46 39 1.07 Right from Hillview Road West into Lakeside Road 53 66 0.37 Southbound through movement on Lakeside Road wt roundabout with Hillview Road 116 97 1.84 Right from Lakeside Road 15 3 4.00 Left from Hillview Road east into Lakeside Road 53 70 2.17	Left from Rutledge Street into Trelawney Street North	96	93	0.31
Left into Rutledge Street from Trelawney Street north Southbound through movement on Trelawney Street at the intersection with Rutledge Street Right from Trelawney Street north in Rutledge Street Left from Rutledge Street East into Trelawney Street Trelawney Street Right from Rutledge Street east into Trelawney Street Right from Hillview Road West into Lakeside Road Right from Lakeside Road north into Hillview Road Left from Lakeside Road north into Hillview Road Left from Hillview Road east into Lakeside Road Southbound through movement on Lakeside Road Right from Lakeside Road north into Hillview Road Left from Hillview Road east into Lakeside Road Southbound through movement on Lakeside Road Left from Hillview Road east into Lakeside Road Southbound through movement on Lakeside Road Left from Hillview Road east into Lakeside Road Southbound through movement on Lakeside Road Southbound through movement on Lakeside Road Left from Hillview Road east into Lakeside Road Southbound through movement on Lakeside Road Southbound through movement on Lakeside Road Left from Hillview Road east into Lakeside Road Southbound through movement on Lakeside Road Left from Hillview Road east into Lakeside Road	Rutledge Street eastbound through at Trelawney Street	1021	1448	12.15
Southbound through movement on Trelawney Street at the intersection with Rutledge Street 25 6 4.83 Right from Trelawney Street north in Rutledge Street 55 30 3.83 Left from Rutledge Street East into Trelawney Street 103 104 0.10 Eastbound through movement on Rutledge Street at Trelawney Street 809 821 0.42 Right from Rutledge Street east into Trelawney Street 186 175 0.82 Left from Hillview Road West into Lakeside Road 33 4 6.74 Eastbound through movement on Hillview Road at roundabout 46 39 1.07 Right from Hillview Road West into Lakeside Road 63 66 0.37 Southbound through movement on Lakeside Road wt roundabout with Hillview Road 116 97 1.84 Right from Lakeside Road north into Hillview Road 15 3 4.00 Left from Hillview Road east into Lakeside Road 53 70 2.17	Right from Rutledge Street west into Trelawney Street	10	7	1.03
intersection with Rutledge Street	Left into Rutledge Street from Trelawney Street north	232	240	0.52
Right from Trelawney Street north in Rutledge Street 55 30 3.83 Left from Rutledge Street East into Trelawney Street 103 104 0.10 Eastbound through movement on Rutledge Street at Trelawney Street 809 821 0.42 Right from Rutledge Street east into Trelawney Street 186 175 0.82 Left from Hillview Road West into Lakeside Road 33 4 6.74 Eastbound through movement on Hillview Road at roundabout 46 39 1.07 Right from Hillview Road West into Lakeside Road 63 66 0.37 Southbound through movement on Lakeside Road wt roundabout with Hillview Road 116 97 1.84 Right from Lakeside Road north into Hillview Road 15 3 4.00 Left from Hillview Road east into Lakeside Road 53 70 2.17	Southbound through movement on Trelawney Street at the			
Left from Rutledge Street East into Trelawney Street 103 104 0.10 Eastbound through movement on Rutledge Street at Trelawney Street 809 821 0.42 Right from Rutledge Street east into Trelawney Street 186 175 0.82 Left from Hillview Road West into Lakeside Road 33 4 6.74 Eastbound through movement on Hillview Road at roundabout 46 39 1.07 Right from Hillview Road West into Lakeside Road 63 66 0.37 Southbound through movement on Lakeside Road wt roundabout with Hillview Road 116 97 1.84 Right from Lakeside Road north into Hillview Road 15 3 4.00 Left from Hillview Road east into Lakeside Road 53 70 2.17	intersection with Rutledge Street	25	6	4.83
Eastbound through movement on Rutledge Street at Trelawney Street 809 821 0.42 Right from Rutledge Street east into Trelawney Street 186 175 0.82 Left from Hillview Road West into Lakeside Road 33 4 6.74 Eastbound through movement on Hillview Road at roundabout 46 39 1.07 Right from Hillview Road West into Lakeside Road 63 66 0.37 Southbound through movement on Lakeside Road wt roundabout with Hillview Road 116 97 1.84 Right from Lakeside Road north into Hillview Road 53 70 2.17	Right from Trelawney Street north in Rutledge Street	55	30	3.83
Trelawney Street 809 821 0.42 Right from Rutledge Street east into Trelawney Street 186 175 0.82 Left from Hillview Road West into Lakeside Road 33 4 6.74 Eastbound through movement on Hillview Road at roundabout 46 39 1.07 Right from Hillview Road West into Lakeside Road 63 66 0.37 Southbound through movement on Lakeside Road wt roundabout with Hillview Road 116 97 1.84 Right from Lakeside Road north into Hillview Road 53 70 2.17	Left from Rutledge Street East into Trelawney Street	103	104	0.10
Right from Rutledge Street east into Trelawney Street 186 175 0.82 Left from Hillview Road West into Lakeside Road 33 4 6.74 Eastbound through movement on Hillview Road at roundabout 46 39 1.07 Right from Hillview Road West into Lakeside Road 63 66 0.37 Southbound through movement on Lakeside Road wt roundabout with Hillview Road 116 97 1.84 Right from Lakeside Road north into Hillview Road 53 70 2.17	Eastbound through movement on Rutledge Street at			
Left from Hillview Road West into Lakeside Road Eastbound through movement on Hillview Road at roundabout Right from Hillview Road West into Lakeside Road Southbound through movement on Lakeside Road wt roundabout with Hillview Road Right from Lakeside Road north into Hillview Road Left from Hillview Road east into Lakeside Road Southbound through movement on Lakeside Road wt roundabout with Hillview Road Left from Lakeside Road north into Hillview Road Southbound through movement on Lakeside Road wt roundabout with Hillview Road Left from Lakeside Road north into Lakeside Road Southbound through movement on Lakeside Road wt roundabout with Hillview Road Southbound through movement on Lakeside Road wt roundabout with Hillview Road Southbound through movement on Lakeside Road wt roundabout with Hillview Road Southbound through movement on Lakeside Road wt roundabout with Hillview Road Southbound through movement on Lakeside Road wt roundabout with Hillview Road Southbound through movement on Lakeside Road wt roundabout with Hillview Road Southbound through movement on Lakeside Road wt roundabout with Hillview Road Southbound through movement on Lakeside Road wt roundabout with Hillview Road Southbound through movement on Lakeside Road wt roundabout with Hillview Road Southbound through movement on Lakeside Road wt roundabout with Hillview Road Southbound through movement on Lakeside Road wt roundabout with Hillview Road Southbound through movement on Lakeside Road wt roundabout with Hillview Road north into Hillview Road	Trelawney Street	809	821	0.42
Eastbound through movement on Hillview Road at roundabout 46 39 1.07 Right from Hillview Road West into Lakeside Road 63 66 0.37 Southbound through movement on Lakeside Road wt roundabout with Hillview Road 116 97 1.84 Right from Lakeside Road north into Hillview Road 15 3 4.00 Left from Hillview Road east into Lakeside Road 53 70 2.17	Right from Rutledge Street east into Trelawney Street	186	175	0.82
roundabout 46 39 1.07 Right from Hillview Road West into Lakeside Road 63 66 0.37 Southbound through movement on Lakeside Road wt roundabout with Hillview Road 116 97 1.84 Right from Lakeside Road north into Hillview Road 15 3 4.00 Left from Hillview Road east into Lakeside Road 53 70 2.17	Left from Hillview Road West into Lakeside Road	33	4	6.74
Right from Hillview Road West into Lakeside Road 63 66 0.37 Southbound through movement on Lakeside Road wt roundabout with Hillview Road 116 97 1.84 Right from Lakeside Road north into Hillview Road 15 3 4.00 Left from Hillview Road east into Lakeside Road 53 70 2.17	Eastbound through movement on Hillview Road at			
Southbound through movement on Lakeside Road wt roundabout with Hillview Road 116 97 1.84 Right from Lakeside Road north into Hillview Road 15 3 4.00 Left from Hillview Road east into Lakeside Road 53 70 2.17	roundabout	46	39	1.07
Southbound through movement on Lakeside Road wt roundabout with Hillview Road 116 97 1.84 Right from Lakeside Road north into Hillview Road 15 3 4.00 Left from Hillview Road east into Lakeside Road 53 70 2.17	Right from Hillview Road West into Lakeside Road	63	66	0.37
roundabout with Hillview Road 116 97 1.84 Right from Lakeside Road north into Hillview Road 15 3 4.00 Left from Hillview Road east into Lakeside Road 53 70 2.17		31	22	1.75
roundabout with Hillview Road 116 97 1.84 Right from Lakeside Road north into Hillview Road 15 3 4.00 Left from Hillview Road east into Lakeside Road 53 70 2.17	Southbound through movement on Lakeside Road wt			
Left from Hillview Road east into Lakeside Road 53 70 2.17	roundabout with Hillview Road	116	97	1.84
	Right from Lakeside Road north into Hillview Road	15	3	4.00
Westbound through movement onto Hillview Road at 45 0.00	Left from Hillview Road east into Lakeside Road	53	70	2.17
,	Westbound through movement onto Hillview Road at	45	45	0.00

Description	Observed	MODELLED	GEH
roundabout with Lakeside Road			
Right from Hillview Road East into Lakeside Road	51	48	0.43
Left from Lakeside Road south into Hillview Road	17	18	0.24
Northbound through movement on Lakeside Road at			
roundabout with Hillview Road	169	113	4.72
Right from Lakeside Road south into Hillview Road	71	71	0.00
Left from Glen Street into Lakeside Road	64	87	2.65
Right from Glen Street into Lakeside Road	57	32	3.75
Southbound through movement on Lakeside Road at Glen	_	-	
Street	127	149	1.87
Right turn into Glen Street from Lakeside Road north	33	65	4.57
Left into Glen Street from Lakeside Road	35	37	0.33
Northbound through movement on Lakeside Road at Glen		_	
Street	101	109	0.78
Right into Progress Avenue from Lakeside Road	2	0	2.00
Left into Progress Avenue from Lakeside Road	3	1	1.41
Northbound West Parade north of Hillview Lane	290	295	0.29
Southbound west parade south of Hillview Road	619	440	7.78
Left from Hillview Lane into West Parade	17	23	1.34
Right from Hillview Lane into West Parade	9	7	0.71
Left into West Parade from Rutledge Street west	31	25	1.13
Eastbound Through movement on Rutledge Street at the	<u> </u>		
intersection with West Parade	1881	1735	3.43
Left from West Parade North into Rutledge Street	270	178	6.15
Westbound through movement on Rutledge Street at the		_	
intersection with West Parade	1049	1081	0.98
Left from West Parade South into Rutledge Street	14	19	1.23
Left from West Parade south into Clanalpine Street	25	13	2.75
Northbound through movement on West Parade at Clanalpine			
Street	150	162	0.96
Left from Clanalpine Street into West Parade	108	219	8.68
Right from Clanalpine Street into West Parade	23	25	0.41
Southbound through movement on West Parade at the			
intersection with Clanalpine Street	269	268	0.06
Right from West Parade into Clanalpine Street	64	61	0.38
Northbound through movement on East Parade at the			
intersection with Rowe Lane	424	283	7.50
Right turn from East Parade into Rowe Lane	12	26	3.21
Left into Rowe Lane from East Parade	8	107	13.06
Southbound through movement on East Parade at Rowe			
Lane	270	393	6.76
Left from Rowe Lane into East Parade	10	15	1.41
Right from Rowe Lane into East Parade	9	2	2.98
Southbound on Blaxland Road north of Rowe Lane	1292	1135	4.51
Northbound on Blaxland Road south of Rowe Lane	4	5	0.47
Northbound on Blaxland Road south of Rowe Lane	1143	1209	1.92
Left from East Parade south into Rutledge Street	32	32	0.00
East Parade Northbound at the intersection with First Avenue	63	57	0.77
Right from East Parade South into First Avenue	9	15	1.73
Left from Rutledge Street (west) into East Parade	337	310	1.50
Eastbound through movement on First Avenue at the			
intersection with East parade	1412	1404	0.21
Right turn from Rutledge Street into East Parade south	244	199	3.02

Description	Observed	MODELLED	GEH
Left from East Parade North into First Avenue	25	37	2.16
Southbound through movement on East Parade at the			
intersection with First Avenue	78	12	9.84
Right turn from East Parade north into Rutledge Street	183	192	0.66
Left from First Avenue (east) into East Parade	15	6	2.78
Westbound through movement on First Avenue at the			
intersection of East Parade	865	856	0.31
Right turn from First Avenue into East Parade north	35	62	3.88
Left turn into Ball Avenue from Blaxland Road	11	0	4.69
Northbound through movement on Blaxland Road at the			
intersection with Balaclava Road	510	477	1.49
Right turn from Blaxland Road into Balaclava Road	927	788	4.75
Left turn into Balaclava Road from Blaxland Road	24	22	0.42
Southbound through movement on Blaxland Road at the			
intersection of Balaclava Road	802	728	2.68
Left from Balaclava Road into Blaxland Road	565	562	0.13
From Balaclava Road into Ball Avenue	54	0	10.39
Right turn from Balaclava Road into Blaxland Road	129	129	0.00
Left from Wingate Avenue into West Parade	10	10	0.00
Right from Wingate Avenue into West Parade	128	128	0.00
Southbound through movement on West Parade at the			
intersection with Wingate Avenue	410	409	0.05
Right turn from West Parade into Wingate Avenue	24	24	0.00
Left into Wingate Avenue from West Parade	58	60	0.26
Northbound through movement on West Parade at the			
intersection with Wingate Avenue	121	124	0.27
Left from May Street into Blaxland Road	352	99	16.85
Right from May Street into Blaxland Road	58	36	3.21
Southbound through movement on Blaxland Road at May			
Street	1265	1146	3.43
Right turn into May Street from Blaxland Road	149	116	2.87
Left into May Street from Blaxland Road	2	2	0.00
Northbound through movement on Blaxland Road at May			
Street	1126	1274	4.27

Weekday PM Peak hour Calibration

	TVCCNUAY F W		1
Description	PM Count	MODELLED	GEH
Left into First Avenue from Blaxland Road	467	509	1.90
Northbound through on Blaxland Road at the intersection with			
First Avenue	873	845	0.96
Left into Blaxland Road from First Avenue	528	618	3.76
Right in Blaxland Road from First Avenue	557	525	1.38
Southbound through on Blaxland Road at the intersection with			
First Avenue	425	393	1.58
Right into First Avenue from Blaxland Road	738	625	4.33
Left from Progress Avenue into Hillview Lane	17	8	2.55
Travel from Progress Avenue into The Avenue at the roundabout	72	64	0.97
Right from Progress Avenue into Lakeside Road	52	24	4.54
From The Avenue into Lakeside Drive	292	325	1.88
From The Avenue into Hillview Lane	8	4	1.63
From Hillview Lane west into The Avenue	154	146	0.65
	_	140	6.35
Through movement Hillview Lane at roundabout	23	•	
From Hillview Lane West into Lakeside Road	10	13	0.88
Northbound through movement on Shaftsbury Road at	500	40.4	0.00
intersection with Glen Street	508	464	2.00
Right into Glen Street from Shaftsbury Road	73	113	4.15
Left into Glen Street from Shaftsbury Road	46	69	3.03
Southbound through on Shaftsbury Road at the intersection with			
Glen Street	229	206	1.56
Left into Shaftsbury Road from Glen Street	97	81	1.70
Right into Shaftsbury Road from Glen Street	114	122	0.74
Left into Rowe Street West from Shaftsbury Road	18	4	4.22
Northbound through Movement on Shaftsbury Road at			
intersection with Rowe Street	438	385	2.61
Left into Shaftsbury Road from Rowe Street West	20	39	3.50
Right into Shaftsbury Road from Rowe Street West	11	6	1.71
Southbound through movement on Shaftsbury Road at Rowe			
Street	311	232	4.79
Right from Shaftsbury Road into Rowe Street West	7	3	1.79
Left from Rowe Street East into Shaftsbury Road	95	71	2.63
Through from Rowe Street East to Rowe Street West	64	71	0.85
Right from Rowe Street east into Shaftsbury Road	122	167	3.74
Left from Rutledge Street into Shaftsbury Road	36	111	8.75
Eastbound through movement on Rutledge Street at the			
intersection with Shaftsbury Road	781	774	0.25
Left from Shaftsbury Road into Rutledge Street east	180	119	4.99
Southbound through movement on Shaftsbury Road at the			
intersection of Rutledge Street	166	162	0.31
Right from Shaftsbury Road into Rutledge Street west	49	49	0.00
Left from Rutledge Street east into Shaftsbury Road	42	114	8.15
Westbound through movement on Rutledge Street at the			
intersection with Shaftsbury Road	893	818	2.56
Right from Rutledge Street east into Shaftsbury Road	181	156	1.93
Left from Shaftsbury Road south into Rutledge Street	6	6	0.00
Northbound through movement on Shaftsbury Road at the	0	0	0.00
intersection with Rutledge	162	273	7.53
Right from Shaftsbury Road south into Rutledge Street	89	91	0.21
Left from Trelawney Street into Rowe Street	222	186	2.52

Description	PM Count	MODELLED	GEH
Right from Trelawney Street into Rowe Street	359	334	1.34
Left from Rowe Street into Trelawney Street	252	283	1.90
Westbound through movement on Rowe Street at the			
intersection of Trelawney Street	59	81	2.63
Left from Trelawney Street south into Rutledge Street	3	15	4.00
Northbound through movement on Trelawney Street at Rutledge			
Street	26	11	3.49
Right from Trelawney Street into Rutledge Street east	65	33	4.57
Left from Rutledge Street into Trelawney Street North	96	79	1.82
Rutledge Street eastbound through at Trelawney Street	1021	895	4.07
Right from Rutledge Street west into Trelawney Street	442	29	26.91
Left into Rutledge Street from Trelawney Street north	232	359	7.39
Southbound through movement on Trelawney Street at the	202	300	7.00
intersection with Rutledge Street	30	12	3.93
Right from Trelawney Street north in Rutledge Street	40	17	4.31
Left from Rutledge Street East into Trelawney Street	189	149	3.08
Westbound through movement on Rutledge Street at Trelawney	100	110	0.00
Street	1221	1056	4.89
Right from Rutledge Street east into Trelawney Street	442	451	0.43
Left from Hillview Road West into Lakeside Road	45	5	8.00
Eastbound through movement on Hillview Road at roundabout	28	20	1.63
Right from Hillview Road West into Lakeside Road	13	20	1.94
Left from Lakeside Road north into Hillview Lane east	39	14	4.86
	39	14	4.00
Southbound through movement on Lakeside Road at roundabout with Hillview Road	151	150	0.08
Right from Lakeside Road north into Hillview Road	30	30	0.00
Left from Hillview Road east into Lakeside Road			
	96	115	1.85
Westbound through movement onto Hillview Road at roundabout with Lakeside Road	91	55	4.21
	_	54	8.57
Right from Hillview Road East into Lakeside Road Left from Lakeside Road south into Hillview Road	138	_	
	17	28	2.32
Northbound through movement on Lakeside Road at roundabout with Hillview Road	156	169	1.02
	46		
Right from Lakeside Road south into Hillview Road Left from Glen Street into Lakeside Road	_	174	12.20
	78	158	7.36
Right from Glen Street into Lakeside Road	53	5	10.30
Southbound through movement on Lakeside Road at Glen	110	1.45	2.04
Street	112	145	2.91
Right turn into Glen Street from Lakeside Road north	58	88	3.51
Left into Glen Street from Lakeside Road	108	129	1.93
Northbound through movement on Lakeside Road at Glen	000	004	0.40
Street	223	221	0.13
Northbound West Parade north of Hillview Lane	386	380	0.31
Southbound West parade south of Hillview Road	144	323	11.71
Left from Hillview Lane into West Parade	59	34	3.67
Right from Hillview Lane into West Parade	139	108	2.79
Left into West Parade from Rutledge Street west	46	10	6.80
Eastbound Through movement on Rutledge Street at the			
intersection with West Parade	1365	1277	2.42
Left from West Parade North into Rutledge Street	473	337	6.76
Westbound through movement on Rutledge Street at the			
intersection with West Parade	1851	1656	4.66
Left from West Parade South into Rutledge Street	12	1	4.90

Description	PM Count	MODELLED	GEH
Left from West Parade south into Clanalpine Street	26	11	3.49
Northbound through movement on West Parade at Clanalpine			
Street	334	351	0.92
Left from Clanalpine Street into West Parade	104	84	2.06
Right from Clanalpine Street into West Parade	27	23	0.80
Southbound through movement on West Parade at the			
intersection with Clanalpine Street	179	143	2.84
Right from West Parade into Clanalpine Street	33	14	3.92
Northbound through movement on East Parade at the			
intersection with Rowe Lane	371	384	0.67
Right turn from East Parade into Rowe Lane	15	3	4.00
Left into Rowe Lane from East Parade	11	3	3.02
Southbound through movement on East Parade at Rowe Lane	261	227	2.18
Left from Rowe Lane into East Parade	58	32	3.88
Right from Rowe Lane into East Parade	4	5	0.47
Southbound on Blaxland Road north of Rowe Lane	1219	1123	2.81
Left in to Rowe Lane from Blaxland Road	24	20	0.85
Northbound on Blaxland Road south of Rowe Lane	1309	1411	2.77
Left from East Parade south into Rutledge Street	224	224	0.00
East Parade Northbound at the intersection with First Avenue	59	58	0.13
Right from East Parade South into First Avenue	11	12	0.29
Left from Rutledge Street (west) into East Parade	378	312	3.55
Eastbound through movement on First Avenue at the			
intersection with East Parade	1036	1163	3.83
Right turn from Rutledge Street into East Parade south	133	139	0.51
Left from East Parade North into First Avenue	57	55	0.27
Southbound through movement on East Parade at the			
intersection with First Avenue	122	125	0.27
Right turn from East Parade north into Rutledge Street	234	145	6.47
Left from First Avenue (east) into East Parade	22	16	1.38
Westbound through movement on First Avenue at the			
intersection of East Parade	1447	1288	4.30
Right turn from First Avenue into East Parade north	37	15	4.31
Left turn into Ball Avenue from Blaxland Road	7	1	3.74
Northbound through movement on Blaxland Road at the			
intersection with Balaclava Road	818	791	0.95
Right turn from Blaxland Road into Balaclava Road	722	605	4.54
Left turn into Balaclava Road from Blaxland Road	61	61	0.00
Southbound through movement on Blaxland Road at the			
intersection of Balaclava Road	466	466	0.00
Left from Balaclava Road into Blaxland Road	1005	782	7.46
From Balaclava Road into Ball Avenue	57	0	10.68
Right turn from Balaclava Road into Blaxland Road	455	374	3.98
Left from Wingate Avenue into West Parade	6	5	0.43
Right from Wingate Avenue into West Parade	58	58	0.00
Southbound through movement on West Parade at the	202	202	0.00
intersection with Wingate Avenue	209	209	0.00
Right turn from West Parade into Wingate Avenue	11	8	0.97
Left into Wingate Avenue from West Parade	78	79	0.11
Northbound through movement on West Parade at the	075	000	4 45
intersection with Wingate Avenue	275	206	4.45
Left from May Street into Blaxland Road	231	9	20.27
Right from May Street into Blaxland Road	48	87	4.75 B10

Description	PM Count	MODELLED	GEH
Southbound through movement on Blaxland Road at May Street	1235	1070	4.86
Right turn into May Street from Blaxland Road	216	40	15.56
Left into May Street from Blaxland Road	20	21	0.22
Northbound through movement on Blaxland Road at May Street	1321	1386	1.77



SIDRA Outputs

Intersection Performance with Option 1 (0%)

				Option	1 AM Peak -	Bus Lanes FL	JLL	Option 1 PM Peak - Bus Lanes FULL				
Intersection No.	Intersection	Intersection Control	Degree of Saturation	Delay (s)	Level of Service	Back of Queue (m)	Back of Queue (approximate no of cars assuming an average car length of 6m)	Degree of Saturation	Delay (s)	Level of Service	Back of Queue (m)	Back of Queue (approximate no of cars assuming an average car length of 6m)
1	Shaftsbury / Glen	Give Way (N-S)	0.516	25.1	В	24	4	0.960	80.5	F	165	28
2	Shaftsbury / Rowe	Traffic Signals	0.373	19.3	В	70	12	0.626	25.1	В	83	14
3	Shaftsbury / Rutledge	Traffic Signals	>1.000	56.1	D	>500	>83	>1.000	116.1	F	405	68
4	Trelawney / Rowe	Give Way (E-W)	0.389	11.3	Α	19	3	0.745	18.4	В	82	14
5	Trelawney / Rutledge	Traffic Signals	>1.000	31.5	С	298	50	0.792	26.0	В	246	41
6	Hillview Rd / Lakeside	Roundabout	0.341	9.3	Α	20	3	0.243	9.4	А	14	2
7	Lakeside / Glen	Give Way (N-S)	0.569	15.7	В	45	8	0.441	14.8	В	23	4
10	West Pde / Hillview Rd	Give Way (N-S)	0.420	6.0	Α	31	5	0.306	8.9	А	15	3
11	West Pde / Hillview Ln	Give Way (N-S)	0.409	23.2	В	18	3	0.245	16.2	В	9	2
11a	Hillview Rd / Coolgun	Give Way (N-S)	0.203	16.4	В	36	6	0.089	16.6	В	15	3
12	Rutledge / West Pde Ramp	Give Way (N-S)	1.000	>120	F	129	22	1.000	>120	F	62	10
13	Clanalpine / West Pde	Give Way (N-S)	0.400	11.5	Α	20	3	0.240	11.7	А	8	1
14	Railway Pde / Rowe Ln	Give Way (N-S)	0.175	4.3	Α	16	3	0.171	1.0	А	11	2
15	Blaxland / Rowe Ln	Give Way (N-S)	0.519	29.4	С	19	3	0.246	27.7	В	7	1
16	Rutledge / East Pde / First Ave (1 northern approach lanes plus bus priority)	Traffic Signals	0.816	35.6	С	218	36	0.807	26.3	В	197	33
16a	Rutledge / East Pde / First Ave (2 northern approach lanes plus bus priority)	Traffic Signals	0.871	38.9	С	232	39	0.807	26.4	В	197	33
17	Blaxland / Balaclava (no bus priority)	Traffic Signals	0.927	47.7	D	338	56	0.814	30.2	С	190	32
17a	Blaxland / Balaclava (bus lane in Ball Ave)	Traffic Signals	0.937	47.4	D	384	64	0.880	34.6	С	195	33
18	West Pde / Wingate	Give Way (N-S)	0.521	26.5	В	24	4	0.187	15.9	В	6	1
19	Blaxland / May	Traffic Signals	0.622	10.5	Α	132	22	0.538	6.1	А	80	13
20	Blaxland / Rowe St	Give Way (N-S)	0.511	24.8	В	20	3	0.380	29.7	С	12	2
21	Railway Pde / Rowe St	Roundabout	0.253	5.1	А	13	2	0.292	6.9	А	15	3
22	Blaxland / First	Traffic Signals	>1.000	22.7	В	106	18	>1.000	24.0	В	120	20
23	May / Ball	Give Way (E-W)	0.410	14.2	Α	22	4	0.097	12.1	А	3	1
24	Lakeside / Progress	Roundabout	0.280	8.4	Α	14	2	0.311	9.9	А	16	3

Intersection Performance with Option 1 (-20%)

				Option	1 AM Peak -	Bus Lanes F	JLL		Option	1 PM Peak -	Bus Lanes F	ULL
Intersection No.	Intersection	Intersection Control	Degree of Saturation	Delay (s)	Level of Service	Back of Queue (m)	Back of Queue (approximate no of cars assuming an average car length of 6m)	Degree of Saturation	Delay (s)	Level of Service	Back of Queue (m)	Back of Queue (approximate no of cars assuming an average car length of 6m)
1	Shaftsbury / Glen	Give Way (N-S)	0.407	20.8	В	17	3	0.807	36.8	С	73	12
2	Shaftsbury / Rowe	Traffic Signals	0.364	19.0	В	68	11	0.618	24.4	В	80	13
3	Shaftsbury / Rutledge	Traffic Signals	>1.000	54.1	D	>500	>83	>1.000	68.4	Е	259	43
4	Trelawney / Rowe	Give Way (E-W)	0.360	10.8	Α	16	3	0.717	17.1	В	75	13
5	Trelawney / Rutledge	Traffic Signals	1.000	33.7	С	317	53	0.789	24.5	В	227	38
6	Hillview Rd / Lakeside	Roundabout	0.308	8.9	Α	18	3	0.227	9.0	Α	12	2
7	Lakeside / Glen	Give Way (N-S)	0.470	13.4	Α	32	5	0.224	5.8	Α	13	2
10	West Pde / Hillview Rd	Give Way (N-S)	0.413	6.1	Α	31	5	0.280	9.1	Α	13	2
11	West Pde / Hillview Ln	Give Way (N-S)	0.315	19.2	В	12	2	0.210	15.5	В	7	1
11a	Hillview Rd / Coolgun	Give Way (N-S)	0.181	14.5	В	29	5	0.077	15.4	В	12	2
12	Rutledge / West Pde Ramp	Give Way (N-S)	1.000	>120	F	135	23	1.000	>120	F	62	10
13	Clanalpine / West Pde	Give Way (N-S)	0.362	11.2	Α	15	3	0.185	11.8	А	6	1
14	Railway Pde / Rowe Ln	Give Way (N-S)	0.170	3.9	А	15	3	0.164	0.9	А	10	2
15	Blaxland / Rowe Ln	Give Way (N-S)	0.526	30.9	С	19	3	0.192	27.4	В	5	1
16	Rutledge / East Pde / First Ave (1 northern approach lanes plus bus priority)	Traffic Signals	0.822	32.3	С	213	36	0.797	24.5	В	180	30
16	Rutledge / East Pde / First Ave (2 northern approach lanes plus bus priority)	Traffic Signals	0.857	35.4	С	223	37	0.797	24.7	В	180	30
17	Blaxland / Balaclava (no bus priority)	Traffic Signals	0.919	45.7	D	323	54	0.897	27.9	В	164	27
17	Blaxland / Balaclava (bus lane in Ball Ave)	Traffic Signals	0.935	46.6	D	393	66	0.897	27.9	В	164	27
18	West Pde / Wingate	Give Way (N-S)	0.479	24.6	В	21	4	0.163	15.3	В	6	1
19	Blaxland / May	Traffic Signals	0.633	12.8	Α	126	21	0.517	5.4	Α	68	11
20	Blaxland / Rowe St	Give Way (N-S)	0.517	25.8	В	20	3	0.192	27.5	В	5	1
21	Railway Pde / Rowe St	Roundabout	0.248	5.0	Α	13	2	0.252	6.7	Α	14	2
22	Blaxland / First	Traffic Signals	>1.000	22.7	В	106	18	>1.000	24.1	В	107	18
23	May / Ball	Give Way (E-W)	0.395	15.8	В	20	3	0.106	4.1	Α	0	0
24	Lakeside / Progress	Roundabout	0.255	8.1	Α	13	2	0.283	9.6	А	15	3

Intersection Performance with Option 1A (0%)

				Option 1a	AM Peak - B	us Lanes SEC	GMENT		Option 1a	PM Peak - B	us Lanes SE0	GMENT
Intersection No.	Intersection	Intersection Control	Degree of Saturation	Delay (s)	Level of Service	Back of Queue (m)	Back of Queue (approximate no of cars assuming an average car length of 6m)	Degree of Saturation	Delay (s)	Level of Service	Back of Queue (m)	Back of Queue (approximate no of cars assuming an average car length of 6m)
1	Shaftsbury / Glen	Give Way (N-S)	0.542	26.6	В	26	4	0.966	84.4	F	173	58
2	Shaftsbury / Rowe	Traffic Signals	0.371	19.3	В	69	12	0.626	25.2	В	43	14
3	Shaftsbury / Rutledge	Traffic Signals	>1.000	55.4	D	>500	>83	>1.000	117.2	F	411	137
4	Trelawney / Rowe	Give Way (E-W)	0.388	11.3	Α	19	3	0.745	18.4	В	81	27
5	Trelawney / Rutledge	Traffic Signals	>1.000	34.4	С	287	48	0.817	26.4	В	251	84
6	Hillview Rd / Lakeside	Roundabout	0.343	9.4	Α	20	3	0.242	9.4	Α	13	4
7	Lakeside / Glen	Give Way (N-S)	0.566	15.5	В	45	8	0.236	5.9	Α	13	4
10	West Pde / Hillview Rd	Give Way (N-S)	0.420	6.0	Α	31	5	0.309	9.1	Α	15	5
11	West Pde / Hillview Ln	Give Way (N-S)	0.427	24.3	В	19	3	0.244	16.1	В	9	3
11a	Hillview Rd / Coolgun	Give Way (N-S)	0.204	16.6	В	37	6	0.088	16.6	В	14	5
12	Rutledge / West Pde Ramp	Give Way (N-S)	>1.000	>120	F	96	16	1.000	>120	F	>500	>83
13	Clanalpine / West Pde	Give Way (N-S)	0.411	11.6	Α	21	4	0.233	11.7	Α	8	3
14	Railway Pde / Rowe Ln	Give Way (N-S)	0.208	4.4	Α	19	3	0.198	1.0	Α	13	4
15	Blaxland / Rowe Ln	Give Way (N-S)	0.452	27.9	В	16	3	0.183	28.7	С	5	2
16	Rutledge / East Pde / First Ave (1 northern approach lanes plus bus priority)	Traffic Signals	0.891	40.2	С	235	39	0.867	31.5	С	228	76
16a	Rutledge / East Pde / First Ave (2 northern approach lanes plus bus priority)	Traffic Signals	0.904	44.7	D	264	44	0.840	30.4	С	226	75
17	Blaxland / Balaclava (no bus priority)	Traffic Signals	0.927	49.5	D	366	61	0.817	30.0	С	181	60
17a	Blaxland / Balaclava (bus lane in Ball Ave)	Traffic Signals	0.945	51.3	D	428	71	0.884	34.6	С	179	60
18	West Pde / Wingate	Give Way (N-S)	0.521	26.5	В	24	4	0.187	15.9	В	6	2
19	Blaxland / May	Traffic Signals	0.624	10.5	Α	132	22	0.522	5.4	А	70	23
20	Blaxland / Rowe St	Give Way (N-S)	0.469	24.6	В	18	3	0.304	32.4	С	9	3
21	Railway Pde / Rowe St	Roundabout	0.248	5.5	Α	14	2	0.268	6.6	Α	15	5
22	Blaxland / First	Traffic Signals	>1.000	22.8	В	106	18	>1.000	24.4	В	111	37
23	May / Ball	Give Way (E-W)	0.387	13.6	Α	19	3	0.094	12.0	Α	3	1
24	Lakeside / Progress	Roundabout	0.279	8.4	А	14	2	0.313	9.9	А	16	5

Intersection Performance with Option 1A (-20%)

				Option 1a	AM Peak - B	us Lanes SEC	GMENT		Option 1a	PM Peak - B	us Lanes SE(GMENT
Intersection No.	Intersection	Intersection Control	Degree of Saturation	Delay (s)	Level of Service	Back of Queue (m)	Back of Queue (approximate no of cars assuming an average car length of 6m)	Degree of Saturation	Delay (s)	Level of Service	Back of Queue (m)	Back of Queue (approximate no of cars assuming an average car length of 6m)
1	Shaftsbury / Glen	Give Way (N-S)	0.416	21.1	В	18	3	0.811	37.3	С	74	12
2	Shaftsbury / Rowe	Traffic Signals	0.370	19.1	В	69	12	0.609	24.4	В	80	13
3	Shaftsbury / Rutledge	Traffic Signals	>1.000	53.9	D	>500	>83	>1.000	708.8	F	259	43
4	Trelawney / Rowe	Give Way (E-W)	0.370	10.8	Α	17	3	0.743	17.9	В	83	14
5	Trelawney / Rutledge	Traffic Signals	1.000	39.1	С	346	58	0.817	25.2	В	234	39
6	Hillview Rd / Lakeside	Roundabout	0.310	9.0	Α	18	3	0.219	8.2	Α	12	2
7	Lakeside / Glen	Give Way (N-S)	0.470	13.4	Α	32	5	0.229	5.9	Α	13	2
10	West Pde / Hillview Rd	Give Way (N-S)	0.410	6.0	Α	30	5	0.282	9.1	Α	13	2
11	West Pde / Hillview Ln	Give Way (N-S)	0.320	19.6	В	13	2	0.202	15.3	В	7	1
11a	Hillview Rd / Coolgun	Give Way (N-S)	0.183	14.5	В	29	5	0.076	14.7	В	11	2
12	Rutledge / West Pde Ramp	Give Way (N-S)	1.000	>120	F	62	10	1.000	>120	F	62	10
13	Clanalpine / West Pde	Give Way (N-S)	0.372	11.4	Α	17	3	0.186	11.8	Α	6	1
14	Railway Pde / Rowe Ln	Give Way (N-S)	0.192	4.3	А	17	3	0.176	1.1	Α	11	2
15	Blaxland / Rowe Ln	Give Way (N-S)	0.423	27.7	В	14	2	0.137	27.7	В	4	1
16	Rutledge / East Pde / First Ave (1 northern approach lanes plus bus priority)	Traffic Signals	0.897	36.0	С	225	38	0.904	27.2	В	192	32
16a	Rutledge / East Pde / First Ave (2 northern approach lanes plus bus priority)	Traffic Signals	0.939	45.0	D	273	46	0.871	27.2	В	193	32
17	Blaxland / Balaclava (no bus priority)	Traffic Signals	0.920	47.6	D	352	59	0.909	28.7	С	155	26
17a	Blaxland / Balaclava (bus lane in Ball Ave)	Traffic Signals	0.939	49.7	D	420	70	0.902	28.4	В	164	27
18	West Pde / Wingate	Give Way (N-S)	0.479	24.6	В	21	4	0.163	15.4	В	6	1
19	Blaxland / May	Traffic Signals	0.631	10.4	Α	123	21	0.510	4.9	Α	61	10
20	Blaxland / Rowe St	Give Way (N-S)	0.421	27.7	В	14	2	0.143	27.9	В	4	1
21	Railway Pde / Rowe St	Roundabout	0.269	5.0	Α	14	2	0.256	6.3	Α	14	2
22	Blaxland / First	Traffic Signals	>1.000	23.0	В	106	18	>1.000	24.6	В	121	20
23	May / Ball	Give Way (E-W)	0.328	13.5	Α	14	2	0.094	12.3	Α	3	1
24	Lakeside / Progress	Roundabout	0.260	8.1	Α	13	2	0.285	9.6	А	15	3

Intersection Performance with Option 2 (0%)

				Option 2	AM Peak - Clo	sure of The A	venue		Option 2 F	PM Peak - Clo	osure of The A	Avenue
Intersection No.	Intersection	Intersection Control	Degree of Saturation	Delay (s)	Level of Service	Back of Queue (m)	Back of Queue (approximate no of cars assuming an average car length of 6m)	Degree of Saturation	Delay (s)	Level of Service	Back of Queue (m)	Back of Queue (approximate no of cars assuming an average car length of 6m)
1	Shaftsbury / Glen	Give Way (N-S)	0.470	19.1	В	21	4	>1.000	>120	F	>500	>83
2	Shaftsbury / Rowe	Traffic Signals	1.000	36.0	С	123	21	1.000	26.1	В	81	14
3	Shaftsbury / Rutledge	Traffic Signals	>1.000	113.1	F	>500	>83	>1.000	>120	F	449	75
4	Trelawney / Rowe	Give Way (E-W)	0.330	8.3	Α	15	3	0.395	8.3	Α	19	3
5	Trelawney / Rutledge	Traffic Signals	>1.000	60.1	Е	425	71	0.999	41.0	С	352	59
6	Hillview Rd / Lakeside	Roundabout	0.325	8.5	Α	19	3	0.338	9.6	Α	20	3
7	Lakeside / Glen	Give Way (N-S)	0.599	12.7	Α	59	10	0.331	9.6	Α	14	2
10	West Pde / Hillview Rd	Give Way (N-S)	0.339	2.0	Α	25	4	0.249	5.4	Α	14	2
11	West Pde / Hillview Ln	Give Way (N-S)	0.716	43.1	D	45	8	0.941	>120	F	75	13
11a	Hillview Rd / Coolgun	Give Way (N-S)	0.214	8.5	Α	22	4	0.231	15.6	В	39	7
12	Rutledge / West Pde Ramp	Give Way (N-S)	>1.000	>120	F	>500	>83	0.951	74.6	F	99	17
13	Clanalpine / West Pde	Give Way (N-S)	0.372	12.1	Α	17	3	0.422	13.7	Α	21	4
14	Railway Pde / Rowe Ln	Give Way (N-S)	0.056	14.5	В	2	0	0.169	0.9	Α	11	2
15	Blaxland / Rowe Ln	Give Way (N-S)	>1.000	>120	F	184	31	0.180	26.5	В	5	1
16	Rutledge / East Pde / First Ave	Traffic Signals	0.805	23.6	В	177	30	0.861	28.7	С	236	39
17	Blaxland / Balaclava	Traffic Signals	0.933	50.0	D	380	63	0.905	28.6	С	155	26
18	West Pde / Wingate	Give Way (N-S)	0.499	25.2	В	23	4	0.174	15.0	В	6	1
19	Blaxland / May	Traffic Signals	0.663	10.4	Α	126	21	0.537	5.8	Α	79	13
20	Blaxland / Rowe St	Give Way (N-S)	0.510	25.3	В	20	3	0.306	29.7	С	9	2
21	Railway Pde / Rowe St	Roundabout	0.271	5.7	А	16	3	0.260	6.6	Α	15	3
22	Blaxland / First	Traffic Signals	>1.000	23.0	В	106	18	>1.000	24.9	В	128	21
23	May / Ball	Give Way (E-W)	0.391	13.7	Α	20	3	0.093	12.0	Α	3	1
24	Lakeside / Progress	Roundabout	0.110	7.7	Α	5	1	0.123	9.8	А	6	1

Intersection Performance with Option 2 (-20%)

				Ontion 2	AM Peak - Clo	osure of The A	venue		Ontion 2 I	PM Peak - Clo	sure of The A	venue
Intersection No.	Intersection	Intersection Control	Degree of Saturation	Delay (s)	Level of Service	Back of Queue (m)	Back of Queue (approximate no of cars assuming an average car length of 6m)	Degree of Saturation	Delay (s)	Level of Service	Back of Queue (m)	Back of Queue (approximate no of cars assuming an average car length of 6m)
1	Shaftsbury / Glen	Give Way (N-S)	0.678	14.9	В	70	12	>1.000	>120	F	420	70
2	Shaftsbury / Rowe	Traffic Signals	1.000	34.0	С	116	19	1.000	34.7	С	138	23
3	Shaftsbury / Rutledge	Traffic Signals	>1.000	>120	F	>500	>83	>1.000	>120	F	>500	>83
4	Trelawney / Rowe	Give Way (E-W)	0.290	8.3	Α	12	2	0.301	8.2	Α	13	2
5	Trelawney / Rutledge	Traffic Signals	>1.000	36.6	С	363	61	0.804	23.9	В	225	38
6	Hillview Rd / Lakeside	Roundabout	0.319	8.7	Α	18	3	0.238	8.9	Α	13	2
7	Lakeside / Glen	Give Way (N-S)	0.575	11.7	Α	52	9	0.208	9.0	Α	8	1
10	West Pde / Hillview Rd	Give Way (N-S)	0.343	2.0	Α	25	4	0.183	6.6	Α	9	2
11	West Pde / Hillview Ln	Give Way (N-S)	0.463	27.7	В	21	4	0.596	43.5	D	25	4
11a	Hillview Rd / Coolgun	Give Way (N-S)	0.208	8.2	Α	20	3	0.079	13.6	Α	11	2
12	Rutledge / West Pde Ramp	Give Way (N-S)	>1.000	>120	F	>500	>83	0.427	75.0	F	11	2
13	Clanalpine / West Pde	Give Way (N-S)	0.339	11.7	Α	14	2	0.436	13.4	Α	22	4
14	Railway Pde / Rowe Ln	Give Way (N-S)	0.204	4.4	Α	19	3	0.160	1.1	Α	10	2
15	Blaxland / Rowe Ln	Give Way (N-S)	0.476	29.2	С	17	3	0.142	25.6	В	4	1
16	Rutledge / East Pde / First Ave	Traffic Signals	0.789	22.0	В	172	29	0.867	24.3	В	188	31
17	Blaxland / Balaclava	Traffic Signals	0.923	49.9	D	361	60	0.819	30.6	С	187	31
18	West Pde / Wingate	Give Way (N-S)	0.464	23.8	В	21	4	0.135	1.4	А	9	2
19	Blaxland / May	Traffic Signals	0.620	10.2	Α	129	22	0.537	5.9	Α	83	14
20	Blaxland / Rowe St	Give Way (N-S)	0.488	25.2	В	19	3	0.240	28.0	В	7	1
21	Railway Pde / Rowe St	Roundabout	0.245	5.6	Α	14	2	0.238	6.5	Α	13	2
22	Blaxland / First	Traffic Signals	>1.000	23.1	В	106	18	>1.000	24.9	В	124	21
23	May / Ball	Give Way (E-W)	0.348	14.2	Α	16	3	0.085	11.9	А	3	1
24	Lakeside / Progress	Roundabout	0.076	7.8	Α	3	1	0.080	9.5	А	3	1

Intersection Performance with Option 3 (0%)

				Option 3 A	M Peak - Exte	end Trelawne	y Street		Option 3 P	M Peak - Ext	end Trelawne	y Street
Intersection No.	Intersection	Intersection Control	Degree of Saturation	Delay (s)	Level of Service	Back of Queue (m)	Back of Queue (approximate no of cars assuming an average car length of 6m)	Degree of Saturation	Delay (s)	Level of Service	Back of Queue (m)	Back of Queue (approximate no of cars assuming an average car length of 6m)
1	Shaftsbury / Glen	Give Way (N-S)	0.372	16.6	В	15	3	>1.000	>120	F	375	63
2	Shaftsbury / Rowe	Traffic Signals	0.312	15.7	В	79	13	0.807	28.1	В	107	18
3	Shaftsbury / Rutledge	Traffic Signals	>1.000	108.0	F	>500	>83	>1.000	101.2	F	>500	>83
4	Trelawney / Rowe	Give Way (E-W)	0.128	8.2	Α	0	0	0.219	7.1	Α	0	0
5	Trelawney / Rutledge	Traffic Signals	>1.000	43.0	D	429	72	0.822	25.4	В	220	37
6	Hillview Rd / Lakeside	Roundabout	0.322	8.3	Α	16	3	0.280	10.7	Α	16	3
7	Lakeside / Glen	Give Way (N-S)	0.429	14.5	Α	25	4	0.202	4.6	Α	11	2
10	West Pde / Hillview Rd	Give Way (N-S)	0.367	3.6	Α	27	5	0.269	6.6	Α	15	3
11	West Pde / Hillview Ln	Give Way (N-S)	0.311	15.5	В	12	2	0.395	24.1	В	16	3
11a	Hillview Rd / Coolgun	Give Way (N-S)	0.161	10.1	А	18	3	0.075	14.4	А	11	2
12	Rutledge / West Pde Ramp	Give Way (N-S)	>1.000	>120	F	>500	>83	>1.000	>120	F	>500	>83
13	Clanalpine / West Pde	Give Way (N-S)	0.295	11.8	Α	11	2	0.226	11.9	Α	8	1
14	Railway Pde / Rowe Ln	Give Way (N-S)	0.056	14.6	В	2	0	0.047	10.1	Α	1	0
15	Blaxland / Rowe Ln	Give Way (N-S)	0.510	29.0	С	18	3	0.503	36.3	С	17	3
16	Rutledge / East Pde / First Ave	Traffic Signals	0.814	24.4	В	195	33	0.867	26.1	В	210	35
17	Blaxland / Balaclava	Traffic Signals	0.930	49.8	D	373	62	0.832	30.2	С	176	29
18	West Pde / Wingate	Give Way (N-S)	0.497	25.0	В	23	4	0.185	15.7	В	6	1
19	Blaxland / May	Traffic Signals	0.661	10.4	Α	125	21	0.517	5.3	Α	63	11
20	Blaxland / Rowe St	Give Way (N-S)	0.525	25.5	В	21	4	0.665	39.3	С	27	5
21	Railway Pde / Rowe St	Roundabout	0.278	5.7	А	16	3	0.372	7.5	Α	24	4
22	Blaxland / First	Traffic Signals	>1.000	23.0	В	106	18	>1.000	24.7	В	108	18
23	May / Ball	Give Way (E-W)	0.400	14.0	Α	21	4	0.097	12.1	Α	3	1
24	Lakeside / Progress	Roundabout	0.141	6.2	А	7	1	0.287	8.8	А	15	3

Intersection Performance with Option 3 (-20%)

				Option 3 A	M Peak - Exte	end Trelawne	y Street		Option 3 P	M Peak - Ext	end Trelawne	y Street
Intersection No.	Intersection	Intersection Control	Degree of Saturation	Delay (s)	Level of Service	Back of Queue (m)	Back of Queue (approximate no of cars assuming an average car length of 6m)	Degree of Saturation	Delay (s)	Level of Service	Back of Queue (m)	Back of Queue (approximate no of cars assuming an average car length of 6m)
1	Shaftsbury / Glen	Give Way (N-S)	0.321	8.5	Α	24	4	>1.000	>120.0	F	124	21
2	Shaftsbury / Rowe	Traffic Signals	0.300	15.8	В	76	13	0.881	28.7	С	104	17
3	Shaftsbury / Rutledge	Traffic Signals	>1.000	112.9	F	>500	>83	>1.000	57.5	E	332	55
4	Trelawney / Rowe	Give Way (E-W)	0.131	8.1	Α	0	0	0.214	6.9	Α	0	0
5	Trelawney / Rutledge	Traffic Signals	1.000	42.2	С	409	68	0.792	23.4	В	199	33
6	Hillview Rd / Lakeside	Roundabout	0.248	7.8	Α	13	2	0.310	9.5	Α	18	3
7	Lakeside / Glen	Give Way (N-S)	0.312	13.1	Α	14	2	0.268	9.7	Α	10	2
10	West Pde / Hillview Rd	Give Way (N-S)	0.364	3.8	Α	27	5	0.241	6.2	Α	13	2
11	West Pde / Hillview Ln	Give Way (N-S)	0.272	14.4	Α	10	2	0.331	22.3	В	13	2
11a	Hillview Rd / Coolgun	Give Way (N-S)	0.133	9.6	Α	14	2	0.082	11.7	Α	10	2
12	Rutledge / West Pde Ramp	Give Way (N-S)	>1.000	>120	F	>500	>83	>1.000	>120	F	>500	>83
13	Clanalpine / West Pde	Give Way (N-S)	0.277	11.7	Α	10	2	0.184	12.0	Α	6	1
14	Railway Pde / Rowe Ln	Give Way (N-S)	0.160	4.3	Α	14	2	0.043	10.2	Α	1	0
15	Blaxland / Rowe Ln	Give Way (N-S)	0.495	29.5	С	17	3	0.153	29.5	С	4	1
16	Rutledge / East Pde / First Ave	Traffic Signals	0.819	22.8	В	189	32	0.867	24.8	В	188	31
17	Blaxland / Balaclava	Traffic Signals	0.930	50.4	D	377	63	0.834	30.5	С	185	31
18	West Pde / Wingate	Give Way (N-S)	0.460	23.5	В	20	3	0.164	15.4	В	6	1
19	Blaxland / May	Traffic Signals	0.623	10.2	А	131	22	0.520	5.2	Α	64	11
20	Blaxland / Rowe St	Give Way (N-S)	0.497	25.3	В	19	3	0.245	33.1	С	7	1
21	Railway Pde / Rowe St	Roundabout	0.259	5.7	А	15	3	0.272	6.3	А	15	3
22	Blaxland / First	Traffic Signals	>1.000	23.2	В	106	18	>1.000	24.3	В	111	19
23	May / Ball	Give Way (E-W)	0.345	14.1	А	16	3	0.091	12.2	А	3	1
24	Lakeside / Progress	Roundabout	0.143	6.6	А	7	1	0.273	8.6	Α	14	2

Intersection Performance with Option 4 (0%)

				Option 4	AM Peak - 2	way Hillview	Lane		Option 4	PM Peak - 2	way Hillview	Lane
Intersection No.	Intersection	Intersection Control	Degree of Saturation	Delay (s)	Level of Service	Back of Queue (m)	Back of Queue (approximate no of cars assuming an average car length of 6m)	Degree of Saturation	Delay (s)	Level of Service	Back of Queue (m)	Back of Queue (approximate no of cars assuming an average car length of 6m)
1	Shaftsbury / Glen	Give Way (N-S)	0.253	18.6	В	9	2	0.907	78.2	F	87	15
2	Shaftsbury / Rowe	Traffic Signals	0.309	15.0	В	78	13	0.677	26.1	В	88	15
3	Shaftsbury / Rutledge	Traffic Signals	>1.000	108.0	F	>500	>83	>1.000	113.6	Æ	393	66
4	Trelawney / Rowe	Give Way (E-W)	0.428	11.4	А	23	4	0.694	16.0	В	71	12
5	Trelawney / Rutledge	Traffic Signals	>1.000	43.5	D	408	68	0.816	25.8	В	240	40
6	Hillview Rd / Lakeside	Roundabout	0.287	8.3	Α	16	3	0.300	10.3	Α	18	3
7	Lakeside / Glen	Give Way (N-S)	0.468	15.7	В	29	5	0.257	9.6	Α	10	2
10	West Pde / Hillview Rd	Give Way (N-S)	0.350	2.6	Α	26	4	0.266	6.3	Α	15	3
11	West Pde / Hillview Ln	Give Way (N-S)	0.329	16.3	В	13	2	0.446	27.0	В	19	3
11a	Hillview Rd / Coolgun	Give Way (N-S)	0.163	9.3	Α	17	3	0.104	12.6	Α	14	2
12	Rutledge / West Pde Ramp	Give Way (N-S)	>1.000	>120	F	>500	>83	>1.000	>120	F	>500	>83
13	Clanalpine / West Pde	Give Way (N-S)	0.291	11.8	Α	11	2	0.232	12.2	Α	8	1
14	Railway Pde / Rowe Ln	Give Way (N-S)	0.056	14.6	В	2	0	0.047	10.1	Α	1	0
15	Blaxland / Rowe Ln	Give Way (N-S)	0.515	29.2	С	19	3	0.386	33.6	С	12	2
16	Rutledge / East Pde / First Ave	Traffic Signals	0.811	24.4	В	195	33	0.867	26.5	В	210	35
17	Blaxland / Balaclava	Traffic Signals	0.929	49.7	D	371	62	0.828	30.4	С	175	29
18	West Pde / Wingate	Give Way (N-S)	0.499	25.1	В	23	4	0.186	15.8	В	6	1
19	Blaxland / May	Traffic Signals	0.640	10.3	Α	127	21	0.523	4.9	Α	58	10
20	Blaxland / Rowe St	Give Way (N-S)	0.525	25.5	В	21	4	0.572	37.2	С	20	3
21	Railway Pde / Rowe St	Roundabout	0.279	5.7	А	16	3	0.356	7.3	Α	22	4
22	Blaxland / First	Traffic Signals	>1.000	23.0	В	106	18	>1.000	24.6	В	108	18
23	May / Ball	Give Way (E-W)	0.405	14.2	А	22	4	0.096	12.1	Α	3	1
24	Lakeside / Progress	Roundabout	0.147	10.0	Α	7	1	0.437	12.3	Α	25	4

Intersection Performance with Option 4 (-20%)

				Option 4	AM Peak - 2	way Hillview	Lane		Option 4	PM Peak - 2	way Hillview	Lane
Intersection No.	Intersection	Intersection Control	Degree of Saturation	Delay (s)	Level of Service	Back of Queue (m)	Back of Queue (approximate no of cars assuming an average car length of 6m)	Degree of Saturation	Delay (s)	Level of Service	Back of Queue (m)	Back of Queue (approximate no of cars assuming an average car length of 6m)
1	Shaftsbury / Glen	Give Way (N-S)	0.210	17.6	В	17	3	0.751	46.4	D	44	7
2	Shaftsbury / Rowe	Traffic Signals	0.282	14.4	Α	75	13	0.796	26.1	В	87	15
3	Shaftsbury / Rutledge	Traffic Signals	>1.000	106.0	F	>500	>83	>1.000	61.4	Е	298	50
4	Trelawney / Rowe	Give Way (E-W)	0.418	11.1	Α	22	4	0.718	16.5	В	79	13
5	Trelawney / Rutledge	Traffic Signals	>1.000	40.7	С	403	67	0.788	23.4	В	218	36
6	Hillview Rd / Lakeside	Roundabout	0.249	7.8	Α	14	2	0.294	9.3	Α	17	3
7	Lakeside / Glen	Give Way (N-S)	0.349	13.4	Α	17	3	0.246	9.8	Α	9	2
10	West Pde / Hillview Rd	Give Way (N-S)	0.346	2.9	Α	26	4	0.241	6.2	Α	13	2
11	West Pde / Hillview Ln	Give Way (N-S)	0.293	15.1	В	11	2	0.355	23.5	В	14	2
11a	Hillview Rd / Coolgun	Give Way (N-S)	0.136	8.8	Α	13	2	0.089	10.8	Α	10	2
12	Rutledge / West Pde Ramp	Give Way (N-S)	>1.000	>120	F	>500	>83	>1.000	>120	F	>500	>83
13	Clanalpine / West Pde	Give Way (N-S)	0.278	11.7	Α	10	2	0.182	12.0	Α	6	1
14	Railway Pde / Rowe Ln	Give Way (N-S)	0.052	14.7	В	2	0	0.186	1.1	А	12	2
15	Blaxland / Rowe Ln	Give Way (N-S)	0.499	29.6	С	18	3	0.173	30.1	С	5	1
16	Rutledge / East Pde / First Ave	Traffic Signals	0.822	22.9	В	190	32	0.867	24.8	В	188	31
17	Blaxland / Balaclava	Traffic Signals	0.929	50.3	D	375	63	0.828	30.4	С	184	31
18	West Pde / Wingate	Give Way (N-S)	0.461	23.6	В	20	3	0.164	15.4	В	6	1
19	Blaxland / May	Traffic Signals	0.623	10.4	Α	131	22	0.520	5.1	Α	64	11
20	Blaxland / Rowe St	Give Way (N-S)	0.501	25.4	В	19	3	0.293	33.9	С	9	2
21	Railway Pde / Rowe St	Roundabout	0.259	5.7	А	15	3	0.273	6.4	А	16	3
22	Blaxland / First	Traffic Signals	>1.000	23.2	В	106	18	>1.000	24.3	В	111	19
23	May / Ball	Give Way (E-W)	0.351	14.3	А	16	3	0.091	12.2	А	3	1
24	Lakeside / Progress	Roundabout	0.156	6.7	Α	7	1	0.153	12.0	Α	7	1

Intersection Performance with Option 5 (0%)

				Option 5 A	M Peak - Rig	ht Turn at Tre	lawney		Option 5 F	M Peak - Rig	ht Turn at Tre	elawney
Intersection No.	Intersection	Intersection Control	Degree of Saturation	Delay (s)	Level of Service	Back of Queue (m)	Back of Queue (approximate no of cars assuming an average car length of 6m)	Degree of Saturation	Delay (s)	Level of Service	Back of Queue (m)	Back of Queue (approximate no of cars assuming an average car length of 6m)
1	Shaftsbury / Glen	Give Way (N-S)	0.384	9.6	Α	31	5	>1.000	>120	F	>500	>83
2	Shaftsbury / Rowe	Traffic Signals	0.324	18.3	В	69	12	0.711	26.3	В	90	15
3	Shaftsbury / Rutledge	Traffic Signals	>1.000	105.8	F	>500	>83	>1.000	112.9	Æ	>500	>83
4	Trelawney / Rowe	Give Way (E-W)	0.732	17.7	В	81	14	0.711	16.4	В	76	13
5	Trelawney / Rutledge	Traffic Signals	0.768	20.9	В	159	27	0.816	25.5	В	237	40
6	Hillview Rd / Lakeside	Roundabout	0.316	8.4	Α	18	3	0.311	10.3	Α	18	3
7	Lakeside / Glen	Give Way (N-S)	0.939	53.4	D	161	27	0.284	10.0	Α	11	2
10	West Pde / Hillview Rd	Give Way (N-S)	0.371	3.8	Α	26	4	0.225	7.6	Α	11	2
11	West Pde / Hillview Ln	Give Way (N-S)	0.358	16.0	В	16	3	0.448	27.3	В	19	3
11a	Hillview Rd / Coolgun	Give Way (N-S)	0.185	10.6	Α	22	4	0.107	13.6	Α	15	3
12	Rutledge / West Pde Ramp	Give Way (N-S)	>1.000	>120	F	>500	>83	>1.000	>120	F	>500	>83
13	Clanalpine / West Pde	Give Way (N-S)	0.207	11.9	Α	7	1	0.228	12.2	Α	8	1
14	Railway Pde / Rowe Ln	Give Way (N-S)	0.056	14.6	В	2	0	0.047	10.1	Α	1	0
15	Blaxland / Rowe Ln	Give Way (N-S)	0.454	28.1	В	16	3	0.390	33.6	С	12	2
16	Rutledge / East Pde / First Ave	Traffic Signals	0.788	23.5	В	165	28	0.848	26.5	В	217	36
17	Blaxland / Balaclava	Traffic Signals	0.931	49.9	D	376	63	0.834	30.2	С	173	29
18	West Pde / Wingate	Give Way (N-S)	0.504	25.4	В	23	4	0.186	15.8	В	6	1
19	Blaxland / May	Traffic Signals	0.661	10.6	Α	125	21	0.525	5.4	Α	64	11
20	Blaxland / Rowe St	Give Way (N-S)	0.498	25.1	В	19	3	0.658	39.8	С	26	4
21	Railway Pde / Rowe St	Roundabout	0.256	5.5	Α	15	3	0.364	7.4	Α	23	4
22	Blaxland / First	Traffic Signals	>1.000	22.9	В	106	18	>1.000	24.7	В	107	18
23	May / Ball	Give Way (E-W)	0.382	13.4	Α	19	3	0.097	12.1	Α	3	1
24	Lakeside / Progress	Roundabout	0.220	11.5	Α	11	2	0.176	12.5	Α	8	1

Intersection Performance with Option 5 (-20%)

				Option 5 A	M Peak - Rig	ht Turn at Tre	lawney		Option 5 F	M Peak - Rig	ht Turn at Tre	elawney
Intersection No.	Intersection	Intersection Control	Degree of Saturation	Delay (s)	Level of Service	Back of Queue (m)	Back of Queue (approximate no of cars assuming an average car length of 6m)	Degree of Saturation	Delay (s)	Level of Service	Back of Queue (m)	Back of Queue (approximate no of cars assuming an average car length of 6m)
1	Shaftsbury / Glen	Give Way (N-S)	0.291	18.3	В	11	2	0.906	61.9	Е	117	20
2	Shaftsbury / Rowe	Traffic Signals	0.273	15.7	В	64	11	0.805	26.5	В	88	15
3	Shaftsbury / Rutledge	Traffic Signals	>1.000	49.3	D	439	73	>1.000	55.3	D	314	52
4	Trelawney / Rowe	Give Way (E-W)	0.689	16.4	В	70	12	0.717	16.4	В	79	13
5	Trelawney / Rutledge	Traffic Signals	0.731	19.3	В	145	24	0.783	23.7	В	216	36
6	Hillview Rd / Lakeside	Roundabout	0.314	8.4	Α	18	3	0.302	9.5	Α	18	3
7	Lakeside / Glen	Give Way (N-S)	0.796	28.4	В	81	14	0.218	6.0	Α	12	2
10	West Pde / Hillview Rd	Give Way (N-S)	0.364	3.9	Α	25	4	0.241	6.3	Α	13	2
11	West Pde / Hillview Ln	Give Way (N-S)	0.285	14.0	Α	11	2	0.349	23.4	В	14	2
11a	Hillview Rd / Coolgun	Give Way (N-S)	0.178	10.4	Α	21	4	0.097	11.8	Α	12	2
12	Rutledge / West Pde Ramp	Give Way (N-S)	>1.000	>120	F	>500	>83	>1.000	>120	F	>500	>83
13	Clanalpine / West Pde	Give Way (N-S)	0.194	12.0	Α	7	1	0.146	12.1	Α	5	1
14	Railway Pde / Rowe Ln	Give Way (N-S)	0.052	14.7	В	2	0	0.187	1.1	Α	12	2
15	Blaxland / Rowe Ln	Give Way (N-S)	0.385	27.2	В	13	2	0.167	29.9	С	5	1
16	Rutledge / East Pde / First Ave	Traffic Signals	0.784	22.7	В	168	28	0.871	24.8	В	188	31
17	Blaxland / Balaclava	Traffic Signals	0.977	49.3	D	427	71	0.831	30.6	С	191	32
18	West Pde / Wingate	Give Way (N-S)	0.471	24.2	В	21	4	0.164	15.4	В	6	1
19	Blaxland / May	Traffic Signals	0.655	10.4	Α	123	21	0.522	5.1	Α	64	11
20	Blaxland / Rowe St	Give Way (N-S)	0.483	25.1	В	18	3	0.277	33.7	С	8	1
21	Railway Pde / Rowe St	Roundabout	0.280	5.3	Α	15	3	0.272	6.4	Α	16	3
22	Blaxland / First	Traffic Signals	>1.000	23.0	В	106	18	>1.000	24.3	В	116	19
23	May / Ball	Give Way (E-W)	0.331	13.6	Α	14	2	0.087	12.1	Α	3	1
24	Lakeside / Progress	Roundabout	0.236	10.9	Α	12	2	0.157	12.3	Α	7	1

Intersection Performance with Option 6 (0%)

				Option 6 AM	/ Peak - Left 1	Turn into Wes	t Parade		Option 6 PN	/ Peak - Left	Turn into Wes	st Parade
Intersection No.	Intersection	Intersection Control	Degree of Saturation	Delay (s)	Level of Service	Back of Queue (m)	Back of Queue (approximate no of cars assuming an average car length of 6m)	Degree of Saturation	Delay (s)	Level of Service	Back of Queue (m)	Back of Queue (approximate no of cars assuming an average car length of 6m)
1	Shaftsbury / Glen	Give Way (N-S)	0.276	18.5	В	10	2	>1.000	>120	F	344	>83
2	Shaftsbury / Rowe	Traffic Signals	0.318	14.8	В	79	13	0.828	26.2	В	93	16
3	Shaftsbury / Rutledge	Traffic Signals	>1.000	108.0	F	>500	>83	>1.000	116.7	F	>500	>83
4	Trelawney / Rowe	Give Way (E-W)	0.424	11.4	А	23	4	0.679	15.4	В	67	11
5	Trelawney / Rutledge	Traffic Signals	0.821	20.0	В	207	35	0.803	23.4	В	212	35
6	Hillview Rd / Lakeside	Roundabout	0.289	8.4	Α	16	3	0.273	11.5	Α	16	3
7	Lakeside / Glen	Give Way (N-S)	0.455	15.5	В	27	5	0.252	9.6	Α	10	2
10	West Pde / Hillview Rd	Give Way (N-S)	0.375	3.9	Α	27	5	0.266	6.5	Α	15	3
11	West Pde / Hillview Ln	Give Way (N-S)	0.318	16.1	В	13	2	0.428	26.1	В	18	3
11a	Hillview Rd / Coolgun	Give Way (N-S)	0.163	10.7	Α	20	3	0.103	14.9	В	16	3
12	Rutledge / West Pde Ramp	Give Way (N-S)	>1.000	>120	F	>500	>83	>1.000	>120	F	27	>83
13	Clanalpine / West Pde	Give Way (N-S)	0.180	9.8	Α	6	1	0.133	4.2	Α	4	1
14	Railway Pde / Rowe Ln	Give Way (N-S)	0.219	4.6	Α	20	3	0.047	10.1	Α	1	0
15	Blaxland / Rowe Ln	Give Way (N-S)	0.514	29.1	С	19	3	0.325	32.2	С	10	2
16	Rutledge / East Pde / First Ave	Traffic Signals	0.814	24.4	В	195	33	0.867	26.1	В	210	35
17	Blaxland / Balaclava	Traffic Signals	0.927	49.5	D	366	61	0.828	30.5	С	177	30
18	West Pde / Wingate	Give Way (N-S)	0.499	25.1	В	23	4	0.179	15.3	В	6	1
19	Blaxland / May	Traffic Signals	0.305	41.3	С	34	6	0.518	5.3	Α	63	11
20	Blaxland / Rowe St	Give Way (N-S)	0.529	25.6	В	21	4	0.494	35.9	С	19	3
21	Railway Pde / Rowe St	Roundabout	0.279	5.7	А	17	3	0.334	7.1	А	20	3
22	Blaxland / First	Traffic Signals	>1.000	23.0	В	106	18	>1.000	24.5	В	110	18
23	May / Ball	Give Way (E-W)	0.406	14.2	А	22	4	0.096	12.1	А	3	1
24	Lakeside / Progress	Roundabout	0.144	10.0	А	7	1	0.242	10.0	Α	12	2

Intersection Performance with Option 6 (-20%)

				Option 6 AM	1 Peak - Left ⁻	Γurn into Wes	t Parade		Option 6 PN	I Peak - Left ⁻	Turn into Wes	st Parade
Intersection No.	Intersection	Intersection Control	Degree of Saturation	Delay (s)	Level of Service	Back of Queue (m)	Back of Queue (approximate no of cars assuming an average car length of 6m)	Degree of Saturation	Delay (s)	Level of Service	Back of Queue (m)	Back of Queue (approximate no of cars assuming an average car length of 6m)
1	Shaftsbury / Glen	Give Way (N-S)	0.240	17.3	В	8	1	0.861	48.0	D	92	15
2	Shaftsbury / Rowe	Traffic Signals	0.291	14.1	Α	76	13	0.778	25.7	В	84	14
3	Shaftsbury / Rutledge	Traffic Signals	>1.000	>120	Æ	>500	>83	>1.000	60.0	ш	298	50
4	Trelawney / Rowe	Give Way (E-W)	0.401	10.8	Α	20	3	0.641	14.3	Α	58	10
5	Trelawney / Rutledge	Traffic Signals	0.861	21.8	В	243	41	0.784	21.8	В	190	32
6	Hillview Rd / Lakeside	Roundabout	0.244	7.8	Α	13	2	0.239	11.0	Α	13	2
7	Lakeside / Glen	Give Way (N-S)	0.337	12.9	Α	17	3	0.213	9.4	Α	8	1
10	West Pde / Hillview Rd	Give Way (N-S)	0.372	4.2	Α	27	5	0.243	6.7	Α	13	2
11	West Pde / Hillview Ln	Give Way (N-S)	0.278	14.9	В	10	2	0.327	22.2	В	13	2
11a	Hillview Rd / Coolgun	Give Way (N-S)	0.137	10.0	Α	15	3	0.090	14.0	Α	13	2
12	Rutledge / West Pde Ramp	Give Way (N-S)	>1.000	>120	F	>500	>83	>1.000	>120	F	172	29
13	Clanalpine / West Pde	Give Way (N-S)	0.175	10.2	Α	6	1	0.044	12.5	Α	1	0
14	Railway Pde / Rowe Ln	Give Way (N-S)	0.053	14.5	В	2	0	0.042	10.2	Α	1	0
15	Blaxland / Rowe Ln	Give Way (N-S)	0.495	29.5	С	17	3	0.159	29.5	С	4	1
16	Rutledge / East Pde / First Ave	Traffic Signals	0.815	22.0	В	179	30	0.868	24.8	В	189	32
17	Blaxland / Balaclava	Traffic Signals	0.927	50.2	D	370	62	0.811	29.8	С	245	41
18	West Pde / Wingate	Give Way (N-S)	0.463	23.7	В	21	4	0.156	14.9	В	5	1
19	Blaxland / May	Traffic Signals	0.639	10.3	Α	128	21	0.519	5.1	Α	63	11
20	Blaxland / Rowe St	Give Way (N-S)	0.500	25.3	В	19	3	0.278	33.3	С	8	1
21	Railway Pde / Rowe St	Roundabout	0.256	5.7	Α	15	3	0.269	6.4	Α	15	3
22	Blaxland / First	Traffic Signals	>1.000	23.2	В	106	18	>1.000	24.3	В	112	19
23	May / Ball	Give Way (E-W)	0.342	14.0	Α	16	3	0.087	12.1	Α	3	1
24	Lakeside / Progress	Roundabout	0.164	8.3	Α	8	1	0.152	11.9	Α	7	1



Engineering Action Plan

EASTWOOD TMAP ENGINEERING WORKS SCHEDULE

Indicated Indi	\$100,000 etres to a length ion and pers \$4,000
T1 Interview Road/West pande/exit from bus interchange Roundabout short term T2 Hillview Lane between Shaftsbury Road and West Panade Conversion of Hillview Lane to two way traffic long term T3 Rufledge Street/Trelawaye Street/Clenaipine Street/West Panade Direction Signopating to West Panade Direction Signopating to West Panade Signs Road widening (some metters), signs, internatives, signs, internatives, signs, internatives, signs, signs, and the purchasing of land to fee the dedicated left turn. T4 Rufledge Street at Trelawaye Street intersection Dodicated left turn lare along Rufledge Street (asstbound and westbound approach) Dodicated left turn lare along Rufledge Street (asstbound and westbound approach) T5 Intersection fo Glan Street and Shaftesbury Road Install roundabout at Glen Street/Shaftesbury Road **PEDESTRIANS** **Trelawaye Street between Rufledge Street and Rows Street **Invalidation	etres to a length ion and bers \$1,000,000
T2 Hillview Lame between Shaftsbury Read and West Parade Conversion of Hillview Lame to two way traffic long term V Increase road from 5 in Treative wide noad for construction by develop construction by develop construction by develop T3 Rulledge Street/Trelowney Street/Clanalpine Street/West Parade Direction Signosting to West Parade Signs Road widening (some intersection) Road widening (some intersection) Dedicated left turn lame along Rutledge Street (assetbound and westbound approach) T4 Rulledge Street at Trelowney Street intersection Dedicated left turn lame along Rutledge Street (assetbound and westbound approach) T5 Intersection for Glen Street and Shafteebury Road Install roundabout at Clen Street/Shafteebury Road Install roundabout at Clen Street/Shafteebury Road **Trelowney Street between Rutledge Street and Rows Street **PEDESTRIANS **Trelowney Street between Rutledge Street and Rows Street **Trelowney Street between Rutledge Street and Rows Street **Trelowney Street between Rutledge Street and Rows Street **Implementation of a 40 km/hr speed limit in Coro CBD area **Standard 40 km/h speed **Leaseside Road Between Hilliview Lame and Hilliview Road; **Very Parade between Rutledge Street and Hilliview Road; **Very Parade between Rutledge Street and Rows Street; **Leaseside Road Between Rutledge Street and Hilliview Road; **Very Parade between Rutledge Street and Hilliview Road; **Leasesing Road Between Rutledge Street and Hilliview Road; **Very Road Between Rutledge Street and Hilliview Road; **Leasesing Road Between Rutledge Street and Hilliview Road; **Leasesing Road Between Rutledge Street and Hilliview Road; **Leasesing	etres to a length ion and bers \$1,000,000
T2 Hillview Lane between Shaftsbury Road and West Parade	\$1,000,000 sers \$4,000
T4 Rulledge Street at Trelawney Street intersection Dedicated left turn lane along Rufledge Street (eastbound and westbound approach) long term T5 Intersection fo Gien Street and Shaffesbury Road Install roundabout at Gien Street/Shaffesbury Road short term T6 Intersection fo Gien Street and Shaffesbury Road Install roundabout at Gien Street/Shaffesbury Road short term T7 Intersection fo Gien Street and Shaffesbury Road Install roundabout at Gien Street/Shaffesbury Road TRAFFIC TOTAL PEDESTRIANS Trelawney Street between Rulledge Street and Rowe Street: Powers Avenue between Rulledge Street and Rowe Street and Hilliew Lane: Powers Avenue between Rowe Street and Hilliew Lane: Power Street and Rowe Street and Hilliew Lane: Power Street and Hi	
T4 Rufledge Street at Trelawney Street intersection Dedicated left turn lane along Rufledge Street (eastbound and westbound approach) Install roundabout at Glen Street/Shaffesbury Road PEDESTRIANS PEDESTRIANS Trelawney Street between Rufledge Street and Rowe Street, The Avenue between Rowe Street and Hilliview Lane; Progress Avenue between Hilliview Lane and Hilliview Road; Lakeside Road between Rowe Street and Hilliview Road; Lakeside Road between Rufledge Street and Rowes: Progress Avenue between Hilliview Lane and Hilliview Road; Lakeside Road between Rufledge Street and Rowes: Progress Avenue between Hilliview Lane and Hilliview Road; Lakeside Road between Rufledge Street and Rowes: Progress Avenue between Rufledge Street and Rowes: Implementation of a 40 km/hr speed limit in Core CBD area Short term Av Av Av Av Av Avenue Street Street Rufledge Street and First Avenue: Pedestrian activity plate Facility P	
* Trelawney Street between Rutledge Street and Rowe Street; * Rowe Street between Shaftsbury Road and The Avenue; * Progress Avenue between Hillview Lane and Hillview Road; * Lakeside Road between Hillview Lane and Hillview Road; * West Parade between Rutledge Street and Rowe Street; * Progress Avenue between Rutledge Street and Hillview Road; * Uses Progress Avenue between Rutledge Street and Hillview Road; * West Parade between Rutledge Street and Rowe Street; * Railway Parade between May Street and Rowe Street; * East Parade between Rowe Street and First Avenue; * Pedestrian activity plate * East Parade between Rowe Street and First Avenue; * Pedestrian activity plate * East Parade between Rowe Street and First Avenue; * Pedestrian activity plate * East Parade between Rowe Street and First Avenue; * Pedestrian activity plate * East Parade between Rowe Street and First Avenue; * Pedestrian activity plate * East Parade between Rowe Street and First Avenue; * Pedestrian activity plate * East Parade between Rowe Street and First Avenue; * Pedestrian activity plate * East Parade between Rowe Street and First Avenue; * Pedestrian activity plate * East Parade between Rowe Street and First Avenue; * Pedestrian activity plate * East Parade between Rowe Street and First Avenue; * Pedestrian activity plate * East Parade between Rowe Street and First Avenue; * Pedestrian activity plate * East Parade between Rowe Street and First Avenue; * Pedestrian activity plate * East Parade between Rowe Street and First Avenue; * Pedestrian activity plate * East Parade between Rowe Street and First Avenue; * Pedestrian activity plate * East Parade between Rowe Street and First Avenue; * Pedestrian activity plate * East Parade between Rowe Street and First Avenue; * East Parade between Rowe Street and First Avenue; * East Parade between Rowe Street and First Avenue; * East Parade between Rowe Street and First Avenue; * East Parade Between Rowe Street and First Avenue; * East Parade Between Rowe Street and First Avenue; * East Parade	king, nts, lude ne scilitate
PEDESTRIANS • Trelawney Street between Rutledge Street and Rowe Street; • Rowe Street between Shaftsbury Road and The Avenue; • The Avenue between Rowe Street and Hillview Lane; • Progress Avenue between Hillview Lane and Hillview Road; • Lakeside Road between Rutledge Street and Hillview Road; • West Parade between Rutledge Street and Hillview Road; • Railway Parade between Rowe Street and Rowe Street; • Railway Parade between Rowe Street and First Avenue; • East Parade between Rowe Street and First Avenue; • East Parade between Rowe Street and First Avenue; • Pedestrian activity plate Pedestrian activity plate Pedestrian Avenue; Pedestrian A	\$105,000
Trelawney Street between Rutledge Street and Rowe Street; Rowe Street between Shaftsbury Road and The Avenue; The Avenue between Rowe Street and Hillview Lane; Progress Avenue between Hillview Lane and Hillview Road; Lakeside Road between Hillview Lane and Hillview Road; Railway Parade between Rutledge Street and Rowe Street; Railway Parade between Rowe Street and Rowe Street; East Parade between Rowe Street and First Avenue; Pedestrian activity plate Rowe Street between Rutledge Street and First Avenue; Pedestrian activity plate Rowe Street between Rutledge Street and First Avenue; Pedestrian activity plate Rowe Street between Rutledge Street and First Avenue; Pedestrian activity plate Rowe Street and First Avenue; Rowe Street between Rutledge Street and First Rowene; Rowe Street Between Rut	\$1,775,000
• Rowe Street between Shaftsbury Road and The Avenue; • The Avenue between Rowe Street and Hillview Lane; • Progress Avenue between Hillview Lane and Hillview Road; • Lakeside Road between Hillview Lane and Hillview Road; • West Parade between Rutledge Street and Hillview Road; • Railway Parade between Rowe Street and Rowe Street; • East Parade between Rowe Street and First Avenue; • Progress Avenue Street Avenue; • Railway Parade between Rowe Street and Rowe Street; • Pedestrian activity plate • Railway Parade between Rowe Street and First Avenue; • Rowe Street between Blayland Road and Fast Parade;	
• Lakeside Road between Hillview Lane and Hillview Road; • West Parade between Rutledge Street and Hillview Road; • Railway Parade between May Street and First Avenue; • East Parade between Rows Street and First Avenue; • Rows Street between Rows Street and First Avenue; • Rows Street between Rows Street and First Avenue;	d signs \$2,400
Rowe Street between Blaxland Road and East Parade:	\$2,400
Hillview Road between Lakeside Road and West Parade. Hillview Road between Lakeside Road and West Parade. (i.e. roads with painted limit numerals).	
• The Avenue north of Trelawney Street • Lakeside Drive north of Hillview Lane • Lakeside Drive south of Glen Street • Lakeside Drive south of Glen Street • West Parade at Rowe Street mall • West parade at bus interchange • East Parade south of Ethel Street • East Parade south of Ethel Street • The Avenue north of Trelawney Street • Lakeside Drive north of Hillview Lane • Lakeside Drive south of Glen Street • Nest Parade at Rowe Street mall • West parade at bus interchange • East Parade south of Ethel Street	ld \$72,000
P3 Across railway line linking Rowe Street Pedestrian/Cycle overpass medium term	idge 3 \$324,000
• Hillview Lane between Shaftsbury Road West Parade • Coolgun Lane between Hillview Road and Hillview Lane Shared Zones short term ✓ ✓ ✓ ✓ Shared zones	\$20,000
• Eastwood Railway Station; • East Parade at railway station access; • West Parade at railway Station access; • Rowe Street Mall at The Avenue; • Rowe Street Mall at West Parade; • Lakeside Road at Progress Avenue; • Rowe Street at Council Car Park; • Eastwood Shopping Centre; • Glen Street Car Park. ■ Wayfinding Signposting Strategy Short term ✓ Wayfinding signs	\$10,000
P6 Coolgun Lane Road widening of Lane long term Road widening 105m b metres. Land dedication construction by develop	n and \$110,250
PEDESTRIANS TOTAL	\$547,290
PUBLIC TRANSPORT	1

EASTWOOD TMAP ENGINEERING WORKS SCHEDULE

DT4								
PT1	West Parade at Rutledge Street northern approach	Bus Lane in West Parade	short term		✓		Bus Lane (cold applied) plus signs and markings	\$12,250
PT2	Ball Avenue at Blaxland Road eastern approach	Bus Lane in Ball Avenue	short term		✓		Bus Lane (cold applied) plus signs and markings plus remove blister	\$10,000
							Signal modifications	\$15,000
PT3	Railway Parade at First Avenue northern approach	Bus Lane in Railway Parade	short term		✓	✓	Bus Lane (cold applied) plus signs and markings	\$22,400
							Signal modifications	\$15,000
PT4	Rutledge Street northern side west of Trelawney Street; Rutledge Street southern side west of Trelawney Street; First Avenue northern side east of East Parade; First Avenue southern side east of East Parade; Railway Parade eastern side north of Rowe Street; Railway Parade western side north of Rowe Street; Ball Avenue west of Blaxland Road northern side; Ball Avenue west of Blaxland Road southern side.	Bus Shelters	short term	✓	✓	✓	Bus shelter	\$80,000
PT5	RR01 - Hornsby to Strathfield Rail Trail RR08 - Parramatta to Lane Cove LR03 - Eastwood Station to Meadowbank LR04 - Eadtwood Station to West Ryde Station	Bicycle Priority measures (pro-rata of costs to facilitate route implementation)	medium term		√	✓	Signs, linemarking, civil improvements (intersection treatments)	\$409,760
		ļ				<u> </u>		
PUBLIC T	RANSPORT TOTAL							\$564,410
PUBLIC T	RANSPORT TOTAL	PARKIN	NG					\$564,410
	Glen Street Car Park	PARKIN Glen Street Car Park implement 2 hour time limit as required	NG short term		✓		Signs	\$564,410 \$1,500
					✓	✓	Signs Formalise parking	
PK2	Glen Street Car Park	Glen Street Car Park implement 2 hour time limit as required 90 degree parking spaces on the western side of East Parade between First Avenue	short term		✓ ✓	✓ ✓		\$1,500
PK2	Glen Street Car Park East Parade western side between First Avenue and Rowe Street • Rutledge Street at Trelawney Street • Rutledge Street at Shaftsbury Road	Glen Street Car Park implement 2 hour time limit as required 90 degree parking spaces on the western side of East Parade between First Avenue and Rowe Street. to be formalised and	short term				Formalise parking	\$1,500 \$87,500
PK2 PK3	Glen Street Car Park East Parade western side between First Avenue and Rowe Street • Rutledge Street at Trelawney Street • Rutledge Street at Shaftsbury Road • Shaftsbury Road at Glen Street • Rutledge Street at Trelawney Street • Rutledge Street at Trelawney Street • Rutledge Street at Shaftsbury Road	Glen Street Car Park implement 2 hour time limit as required 90 degree parking spaces on the western side of East Parade between First Avenue and Rowe Street. to be formalised and Directional signposting to Glen Street Car Park Parking Directional Signposting to other major public and private car parks in	short term short term		√	✓	Formalise parking Signs	\$1,500 \$87,500 \$10,000
PK2 PK3 PK4	Glen Street Car Park East Parade western side between First Avenue and Rowe Street • Rutledge Street at Trelawney Street • Rutledge Street at Shaftsbury Road • Shaftsbury Road at Glen Street • Rutledge Street at Trelawney Street • Rutledge Street at Trelawney Street • Rutledge Street at Shaftsbury Road • Shaftsbury Road at Glen Street • Ball Avenue • May Street • Ethel Street • Rowe Street East • Rowe Street West • Lakeside Road • Wingate Avenue • East Parade	Glen Street Car Park implement 2 hour time limit as required 90 degree parking spaces on the western side of East Parade between First Avenue and Rowe Street. to be formalised and Directional signposting to Glen Street Car Park Parking Directional Signposting to other major public and private car parks in Eastwood	short term short term short term		✓	✓	Formalise parking Signs Signs	\$1,500 \$87,500 \$10,000 \$15,000
PK2 PK3 PK4 PK5	Glen Street Car Park East Parade western side between First Avenue and Rowe Street Rutledge Street at Trelawney Street Rutledge Street at Shaftsbury Road Shaftsbury Road at Glen Street Rutledge Street at Trelawney Street Rutledge Street at Shaftsbury Road Shaftsbury Road at Glen Street Ball Avenue May Street Ethel Street Rowe Street East Rowe Street West Lakeside Road Wingate Avenue East Parade Glen Street Glen Street	Glen Street Car Park implement 2 hour time limit as required 90 degree parking spaces on the western side of East Parade between First Avenue and Rowe Street. to be formalised and Directional signposting to Glen Street Car Park Parking Directional Signposting to other major public and private car parks in Eastwood Linemarking of on street parking spaces within Eastwood Town Centre	short term short term short term medium term		✓	✓	Formalise parking Signs Signs Signs and linemarking	\$1,500 \$87,500 \$10,000 \$15,000