

ANZAC PARK MASTERPLAN REPORT ADOPTED BY COUNCIL 26 May 2022



Lifestyle and opportunity @ your doorstep

CONTENTS PAGE

1.0 INTRODUCTION

| 1.1 ANZAC PARK AERIAL | 2 |
|-----------------------------|----|
| 1.2 BACKGROUND | 3 |
| | |
| 2.0 CONTEXT | |
| 2.1 RYDE CONTEXT | 5 |
| 2.2 SITE LOCALITY | 6 |
| 2.3 SURROUNDING GREEN SPACE | 7 |
| 2.4 SURROUNDING LAND USE | 8 |
| 2.5 SITE HISTORY | 9 |
| 2.6 DEMOGRAPHICS | 10 |
| | |

3.0 SITE ANALYSIS

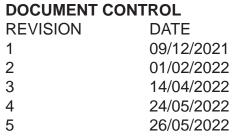
| 3.1 SITE CHARACTER | 12 |
|--|----|
| 3.2 EXISTING MOVEMENT | 13 |
| 3.3 EXISTING FACILITIES | 14 |
| 3.4 EXISTING ENVIRONMENT | 15 |
| 3.5 EXISTING HERITAGE AND SIGNIFICANT FEATURES | 16 |
| 3.6 OPPORTUNITIES & CONSTRAINTS | 17 |

4.0 DESIGN STRATEGY

| 4.1 VISIONS & PRINCIPLES | |
|----------------------------------|----|
| 4.2 DESIGN APPROACH | 20 |
| 4.3 PROPOSED ARRANGEMENT | |
| 4.4 PROPOSED MOVEMENT | |
| 4.5 PROPOSED SPATIAL ARRANGEMENT | |
| 4.6 PROPOSED PLANTING 24 | |

5.0 MASTERPLAN

| 5.1 OVERALL PLAN | |
|-------------------------|----|
| 5.2 DETAILED PLAN 01 | 27 |
| 5.3 DETAILED PLAN 02 | |
| 5.4 SECTIONS 01 | |
| 5.5 SECTIONS 02 | 30 |
| 5.6 SECTIONS 03 | |
| 5.7 PRECEDENT IMAGES 01 | 32 |
| 5.8 PRECEDENT IMAGES 02 | 33 |
| 5.9 PRECEDENT IMAGES 03 | |
| 5.10 PERSPECTIVE 01 | 35 |
| 5.11 PERSPECTIVE 02 | |
| 5.12 PERSPECTIVE 03 | 37 |
| 5.13 PERSPECTIVE 04 | |
| 5.14 PERSPECTIVE 05 | 39 |
| 5.15 PERSPECTIVE 06 | 40 |
| 5.16 PLANTING PALETTE | 41 |
| 5.17 CANOPY COVERAGE | 42 |
| 5.18 CIRCULATION | 43 |
| 5.19 LIGHTING | 44 |
| 5.20 STAGING | 45 |
| 5.21 REFERENCES | 46 |





Q City of Ryde ANZAC PARK MASTERPLAN, WEST RYDE NSW

CONTENTS

Masterplan Report, plans, images and sections prepared by:

CITY WORKS Project Development

STATUS Initial draft for review Draft for Stage 2 Community Consultation Draft for Council Adoption Final Masterplan Adopted by Council Amended Masterplan Adopted by Council

| | CITY OF RYDE | DATE: | MAY 2022 | |
|---|--------------|--------|----------|--|
| : | FINAL | SCALE: | | |

1.0 INTRODUCTION





| | | | | 1 |
|----|--------------|--------|----------|---|
| | CITY OF RYDE | DATE: | MAY 2022 | |
| E: | FINAL | SCALE: | | |





| AND ANY |
|---------------------------|
| |
| |
| - 1 March 1 |
| and the second |
| |
| |
| 15. |
| |
| A AND A |
| AND VIEW |
| and a start of |
| A REAL PROPERTY. |
| A Children |
| 7 8 8 8 8 9 9 |
| AND SHOW AND AND |
| |
| |
| SUF |
| 1 |
| 120-6 |
| |
| AWER |
| Sel. 1 |
| A ANGA |
| a finish for |
| CARLER CO. |
| |
| |
| |
| |
| |
| |
| 13 |
| A all and a second |
| |
| Contraction of the second |
| |
| |
| .A. |
| |
| |
| |
| |
| |
| |
| |
| |
| |
| |
| |
| |
| |
| |
| |
| |
| |
| |
| |
| |
| |
| |
| |
| |
| |
| |
| |
| |
| |
| |
| |
| |

| | | | | 2 |
|-----|--------------|--------|----------|---|
| | CITY OF RYDE | DATE: | MAY 2022 | |
| JE: | FINAL | SCALE: | NTS | |

Anzac Park is located in West Ryde to the east of West Ryde Train Station and town centre. Anzac Park (the Park) is approximately 150m from West Ryde Station and 50m from the town centre making it within close proximity to infrastructure and services. Anzac Park is bounded on all four sides by streets including Ryedale Lane to the west, Wattle Street to the north, Anzac Avenue to the east and Herbert Street to the south.

Anzac Park measures approximately 1.22 hectares with topography falling gently from the west to east as the lowest point. The Park is predominantly characterised by the diagonal pathway axis that splits the Park into four quadrants. The Park is also characterised by the strong avenues of deciduous trees along the main axis pathways, around the north perimeter as well as the dense tree clusters to the north east corner.

The Park features the children's playground constructed in 2020 to the north east, ANZAC commemorative plaques and flag poles in the centre and open recreation picnic space to the west, south and east. A small amenities building was constructed in 1986/1987 and is located to the north east underneath the dense tree canopies. The Park is known for hosting a number of community events such as the ANZAC Day Ceremony and West Ryde Garden Bar.

In the interest of the community and growing West Ryde population, City of Ryde Council has developed a Masterplan for Anzac Park that will incorporate passive and active recreation.

The Masterplan aims to provide the framework for how the Park will be upgraded over the next 20 years. This strategic plan aims to meet the current and future recreational needs of the community and user groups, while ensuring sustainable and efficient use and ecological outcomes. This Masterplan incorporates the site's surrounding context, while maximising the Park's potential for the broader community.

The goals of this Masterplan are to:

- -Improve connectivity to the surrounding West Ryde context and town centre
- -Improve existing active and passive recreation uses
- -Introduce new and exciting active and passive recreation uses including multi-purpose facilities
- -Make Anzac Park a hub for community events and recreation within West Ryde
- -Identify improvement projects so the Park best services the future needs of the community
- -Demonstrate effective future provision, conservation, planning and development of facilities
- -Guide Council over the next 20 years on how the park will be upgraded

-Identify stages for implementation which may be suitable for future external grant funding opportunities

Relating Strategic Council Documents

There are a number of strategic documents that provide context in regard to Anzac Park. These documents include:

Draft West Ryde Town Centre Masterplan (2022) Council is planning for the future of the West Ryde Town Centre by preparing the West Ryde Town Centre Masterplan (draft) to help encourage the rejuvenation of the area into a distinctive, vibrant, and attractive local centre.

The draft West Ryde Town Centre Masterplan includes the following key points which are applicable to Anzac Park:

- including Anzac Park, Darvall Park and the Sydney Water site.
- to the west and the existing open space characteristics of Anzac Park.
- ٠ from overshadowing.
- Future active transport and public transport links in immediate vicinity of Anzac Park.

Draft Green Links Masterplan (2021)

Anzac Park sits within the Meadowbank/ West Ryde Precinct as part of the Draft Green Links Masterplan. This precinct provides connection between the Parramatta River and Blaxland Road for pedestrians and cyclists. Within the Meadowbank/ West Ryde Precinct the Green Link Shared User Path is proposed along Wattle Street adjacent Anzac Park, running between Hermitage and Ryedale Roads. This Shared User Path will ultimately provide Anzac Park with increased connectivity across the wider City of Ryde local government area.

Integrated Open Space Plan (2012)

Anzac Park is identified within the Integrated Open Space Plan as a Level 3 Open Space within the open space hierarchy between Levels 1 and 4. Level 3 typically represents the 2nd smallest open spaces within City of Ryde, with Level 4 representing the smallest open space areas. Anzac Park as Level 3 attracts a greater level of use, encourage longer stays and contribute to the identity and character of the local area. These spaces also provide convenient access to passive and active recreational opportunities for local residents of all age groups.

Children's Play Implementation Plan (2019)





1.2 BACKGROUND

ANZAC PARK MASTERPLAN, WEST RYDE NSW

One of the objectives of the West Ryde Town Centre Masterplan is to: improve access to and functionality of existing open spaces to maximise their benefit to the local community,

New developments should be responsive to the desired village character of Ryedale Road

Anzac Park is considered to be an important existing open space that is to be protected

| | | | | 0 |
|-----|--------------|--------|----------|---|
| | CITY OF RYDE | DATE: | MAY 2022 | |
| IE: | FINAL | SCALE: | | |

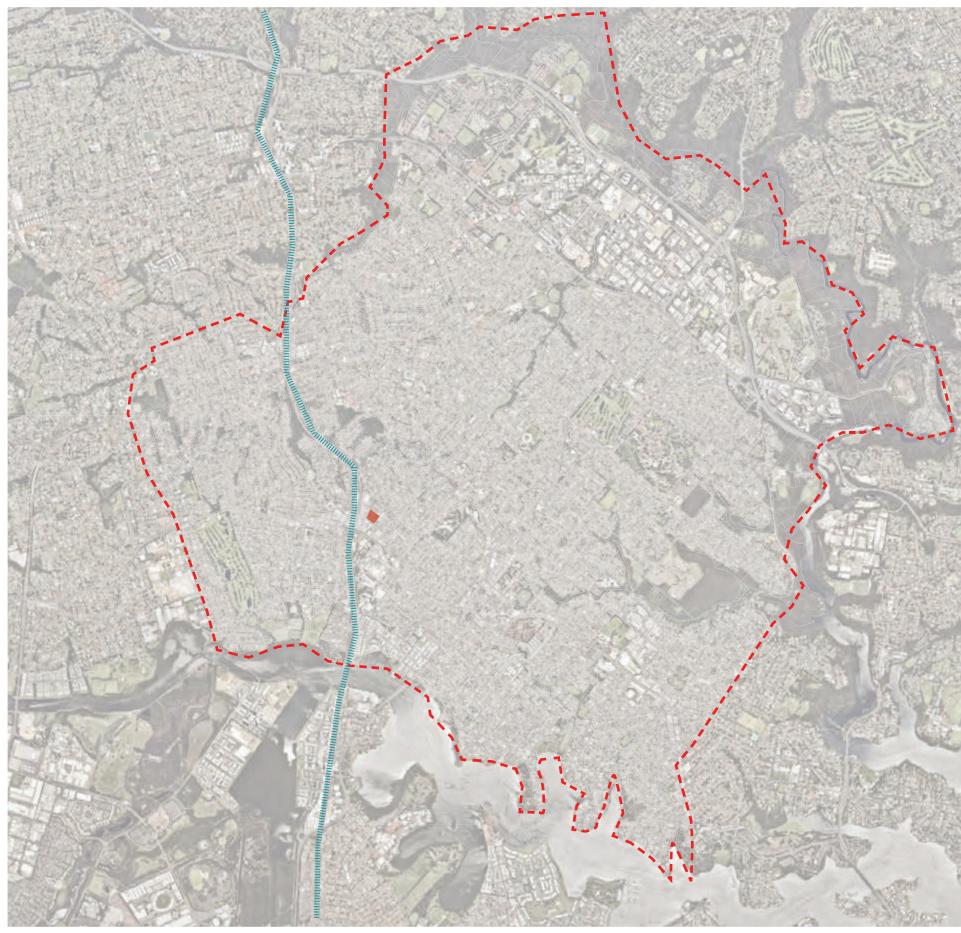
2.0 CONTEXT



ISSUI



| | | | | 4 |
|----|--------------|--------|----------|---|
| | CITY OF RYDE | DATE: | MAY 2022 | |
| E: | FINAL | SCALE: | | |



City of Ryde

 2.1 RYDE CONTEXT

 ANZAC PARK MASTERPLAN, WEST RYDE NSW



LEGEND



CITY OF RYDE LOCAL GOVERNMENT AREA (LGA) BOUNDARY

ANZAC PARK LOCATION

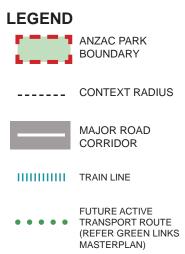
TRAIN LINE

| | | | | 5 |
|-----|--------------|--------|----------|------------|
| | CITY OF RYDE | DATE: | MAY 2022 | \bigcirc |
| JE: | FINAL | SCALE: | NTS | |



 City of Ryde
 2.2 SITE LOCALITY

 INVICE INTERPLAN, WEST RYDE NSW

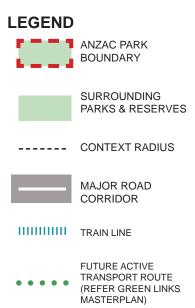


| | | | | 6 |
|-----|--------------|--------|------------|------------|
| | CITY OF RYDE | DATE: | MAY 2022 | \bigcirc |
| UE: | FINAL | SCALE: | 1:3000@ A3 | |

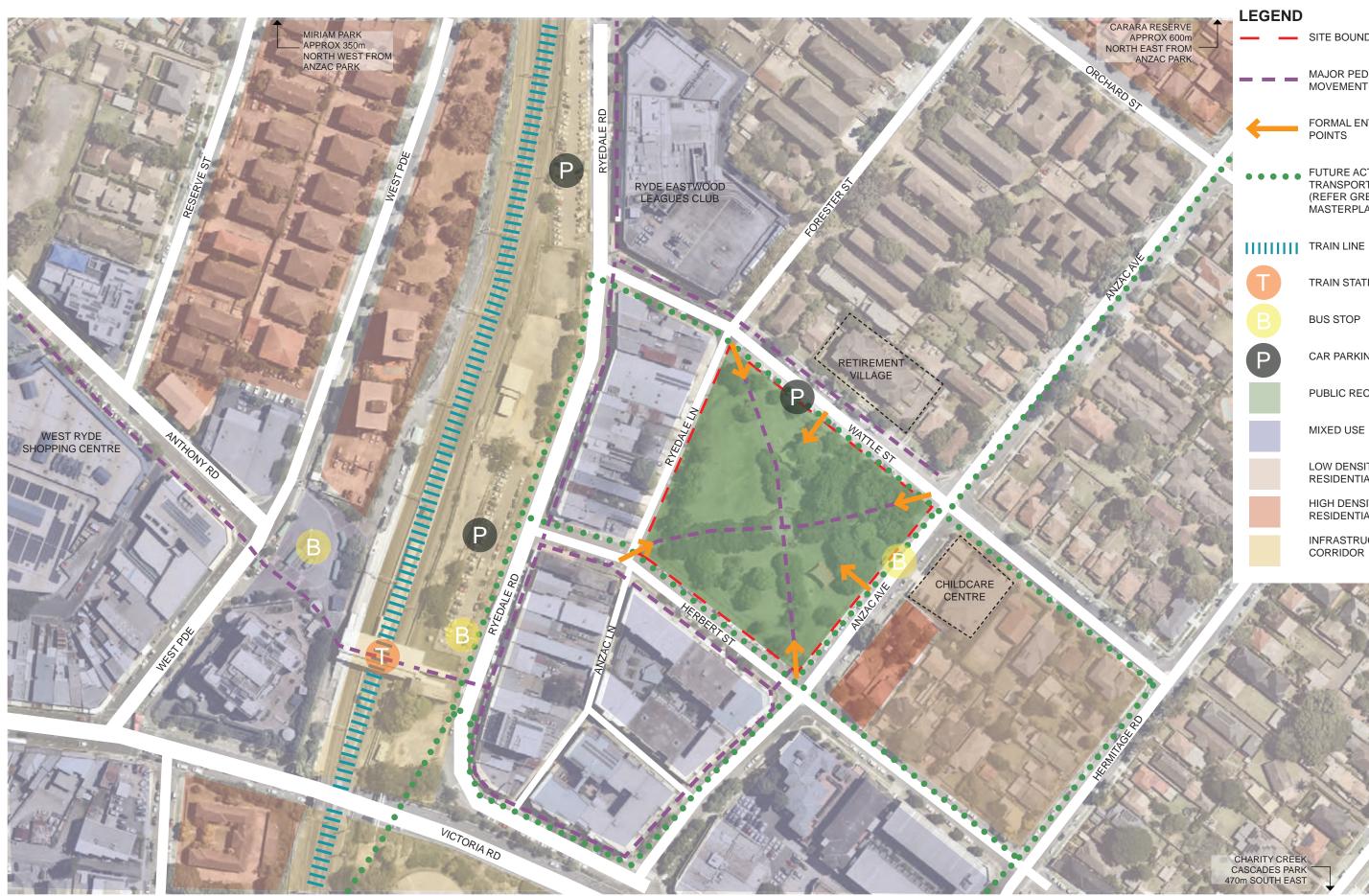


| R | City | of Dyde | 2.3 SURROUNDING GREEN SPACE | |
|---|------|---------|--------------------------------------|-------|
| | City | | ANZAC PARK MASTERPLAN, WEST RYDE NSW | ISSUE |





| | | | | 7 |
|-----|--------------|--------|------------|---|
| | CITY OF RYDE | DATE: | MAY 2022 | |
| JE: | FINAL | SCALE: | 1:3000@ A3 | |





- SITE BOUNDARY
- MAJOR PEDESTRIAN MOVEMENT

FORMAL ENTRY/ EXIT

FUTURE ACTIVE TRANSPORT ROUTE (REFER GREENLINKS MASTERPLAN)

TRAIN STATION

CAR PARKING


PUBLIC RECREATION

LOW DENSITY RESIDENTIAL

HIGH DENSITY RESIDENTIAL

INFRASTRUCTURE CORRIDOR

| | | | | 0 |
|-----|--------------|--------|------------|------------|
| | CITY OF RYDE | DATE: | MAY 2022 | \bigcirc |
| JE: | FINAL | SCALE: | 1:2000@ A3 | |



1930 Aerial Photograph¹¹

1943 Aerial Photograph¹¹

1956 Aerial Photograph¹¹



1965 Aerial Photograph¹¹



1978 Aerial Photograph¹¹



1982 Aerial Photograph¹¹



1995 Aerial Photograph¹¹

2006 Aerial Photograph¹¹

2010 Aerial Photograph¹¹

ANZAC PARK HISTORICAL TIMELINE

1919 - First suggestion that a park was needed in West Ryde by Councillors.¹

crete plant.²

1935 - The Parks and Lighting Committee inspected the land in Wattle Street, Herbert Street and Anzac Avenue in February.³

1936 - The Parks & Lighting Committee recommended that the offer to acquire land be approved.8 Council needed to forward £1077 to acquire all land with frontage to Herbert, Wattle and Anzac Streets.8

1937 – Wattle Street Park becomes Anzac Park. At the meeting of the Parks Committee on 13 March 1937 there were reports presented on a number of parks including the 'Wattle Street Park', later decided 'Anzac Park'.9 The committee recommended the following works; fencing, planting of Oleander and Poplar trees, leveling and grassing and pavilion shelter.¹⁰

1938-1943 - Works were undertaken including tree planting and the prominent diagonal pathways. During World War II by 1943 zig-zag slit trenches were constructed along Herbert St due to the fear of air raid attacks during.11 A fake Victoria Road alignment was also put through the Park to confuse enemy aerial bombers.

Park.11

1965 - Netball Courts were removed.11

1971 - Plans for beautification were prepared including new planting and toilet block adjacent the corner of Herbert and Ryedale Lane (no toilet block was completed).11

1978 - New plans were prepared including car barriers, shrub and tree planting, adventure playground and junior playground as well as entry pergola at the Wattle Street and Anzac Avenue entry.¹¹

1980 - Additional planting, playground, entry pergola and lighting completed.¹¹

1986-1987 - Current toilet block constructed.¹¹

2003 - Upgrade works were undertaken including additional pathways, BBQs, formalised garden beds with planting, playground relocation to adjacent Anzac Avenue and new park furniture.¹¹

2018 - In respect to Centenary of ANZAC Day (2018), commemorative plaques were installed in the central garden bed.¹¹

2019-2020 - Council's Heritage Review in 2019 identified Anzac Park as "Heritage Item". The Heritage Review Planning Proposal went through extensive community consultation in September – November 2019 and reported to Council on 12 December 2019. The Ryde Local Environment Plan (2014) was amended on 27 November 2020 to incorporate the new heritage items/areas, including Anzac Park.

2021/2022 - Anzac Park Mas



1926 - Alternative uses for the current site were suggested including bitumen con-

1956-1961 - Turf netball courts were constructed in north west portion of Anzac

| | | | | 5 |
|-----|--------------|--------|----------|------------|
| | CITY OF RYDE | DATE: | MAY 2022 | \bigcirc |
| IE: | FINAL | SCALE: | NTS | |

WEST RYDE DEMOGRAPHICS








TYPICALLY HOUSEHOLDS EARN

COMMON ANCESTRIES CHINESE (23.8%) ENGLISH (15.7%) AUSTRALIAN (15.0%,




59.4% SPEAK LANGUAGE OTHER THAN ENGLISH



R City of Ryde ANZAC PARK MASTER

ANZAC PARK MASTERPLAN, WEST RYDE NSW

40.5% HOLD BACHELOR DEGREE (HIGHER THAN LGA AVG)



2.5% POPULATION GROWTH PER YEAR 17,094 RESIDENTS by 2036



(Australian Bureau of Statistics, 2016)¹²

| | | | | 10 |
|-----|--------------|--------|----------|----|
| | CITY OF RYDE | DATE: | MAY 2022 | |
| JE: | FINAL | SCALE: | | |

3.0 SITE ANALYSIS





| | CITY OF RYDE | DATE: | MAY 2022 | |
|----|--------------|--------|----------|--|
| E: | FINAL | SCALE: | | |

SITE CHARACTER



ANZAC MEMORIAL

DECIDUOUS TREES FORMAL PLANTING OPEN SPACE



DISTRICT LEVEL PLAY-GROUND & DENSE TREE CANOPIES STRUCTURED PATHWAYS

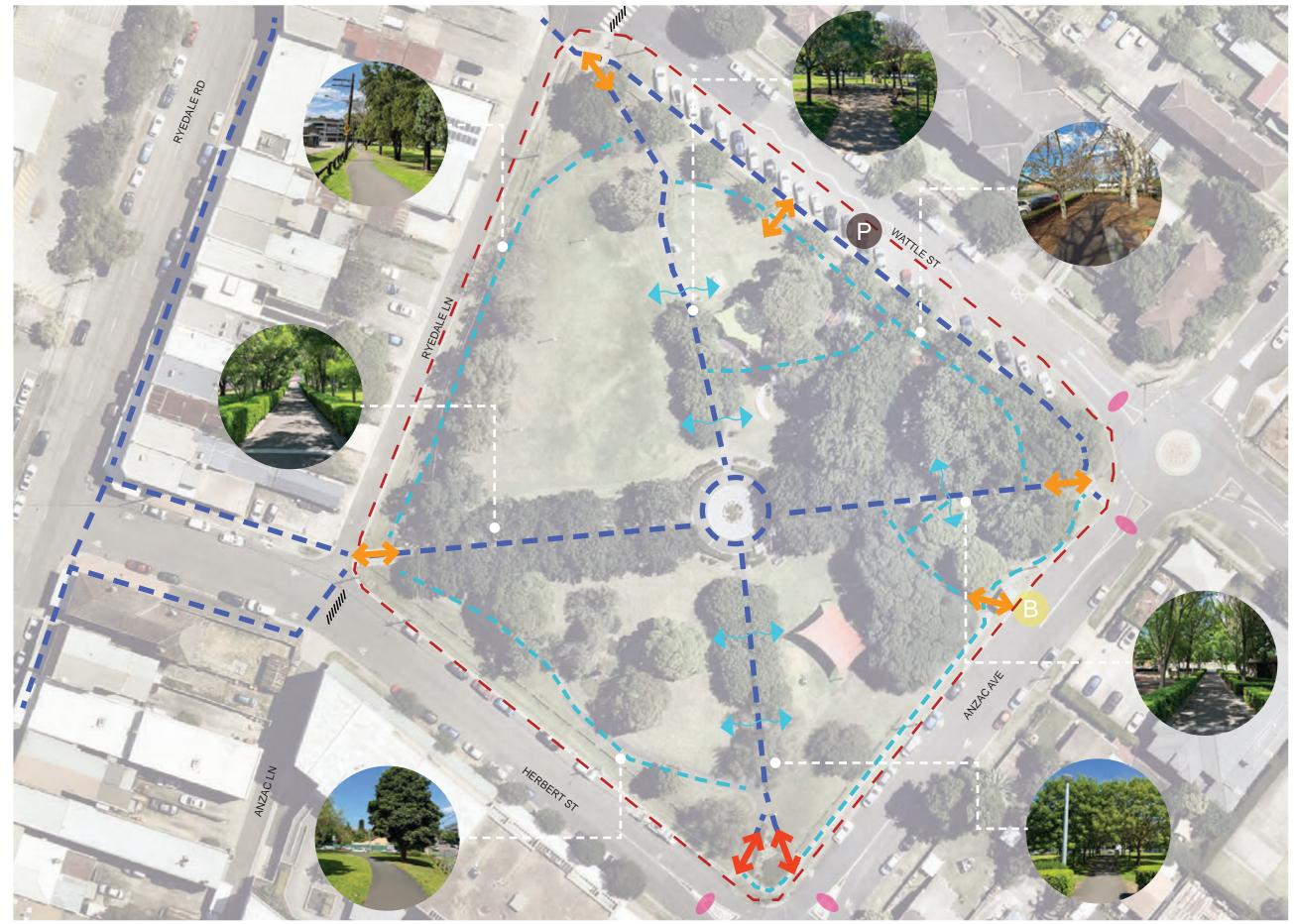


3.1 EXISTING CHARACTER

ANZAC PARK MASTERPLAN, WEST RYDE NSW

| | | | | 12 |
|-----|--------------|--------|----------|----|
| | CITY OF RYDE | DATE: | MAY 2022 | |
| JE: | FINAL | SCALE: | | |





| R (| City of Dyde | 3.2 EXISTING MOVEMENT | |
|------------|--------------|--------------------------------------|-------|
| | | ANZAC PARK MASTERPLAN, WEST RYDE NSW | ISSUI |

LEGEND

| | SITE BOUNDARY |
|---|--|
| | MAJOR PEDESTRIAN MOVEMENT |
| | MINOR PEDESTRIAN MOVEMENT |
| \leftrightarrow | LEVEL (ACCESSIBLE) ENTRY/ EXIT POINTS |
| \leftrightarrow | ENTRY AT GRADE |
| | MOVEMENT ACROSS PATHWAY |
| ,,,,,,,,,,,,,,,,,,,,,,,,,,,,,,,,,,,,,,, | PEDESTRIAN CROSSINGS |
| | PEDESTRIAN ISLAND REFUGE |
| | BUS STOP |
| Ρ | CAR PARKING |

| | | | | 13 |
|-----|--------------|--------|----------|------------|
| | CITY OF RYDE | DATE: | MAY 2022 | \bigcirc |
| JE: | FINAL | SCALE: | 1:750@A3 | |



| R (| City of Dyde | 3.3 EXISTING FACILITIES | |
|------------|--------------|--------------------------------------|-------|
| | City of Ryuc | ANZAC PARK MASTERPLAN, WEST RYDE NSW | ISSUE |



SITE BOUNDARY

FORMAL ENTRY/ EXIT POINTS

STRUCTURED RECREATION

OPEN RECREATION

AMENITIES

ANZAC MEMORIAL

| | | | | 14 |
|-----|--------------|--------|----------|----|
| | CITY OF RYDE | DATE: | MAY 2022 | |
| JE: | FINAL | SCALE: | 1:750@A3 | |



 R City of Ryde
 3.4 EXISTING ENVIRONMENT

 Insue

 Insue

LEGEND

SITE BOUNDARY
SOLAR MOVEMENT
WIND MOVEMENT
VEGETATION
1:100 FLOODING
SLOPING
TOPOGRAPHY

| | | | | 15 |
|-----|--------------|--------|----------|----|
| | CITY OF RYDE | DATE: | MAY 2022 | |
| IE: | FINAL | SCALE: | 1:750@A3 | |



| D | City of r | Vit w of Dwde 3.5 EXISTING HERITAGE AND SIGNIFICANCE | | |
|---|-----------|--|--------------------------------------|--------|
| | City Of R | eyuc | ANZAC PARK MASTERPLAN, WEST RYDE NSW | ISSUE: |

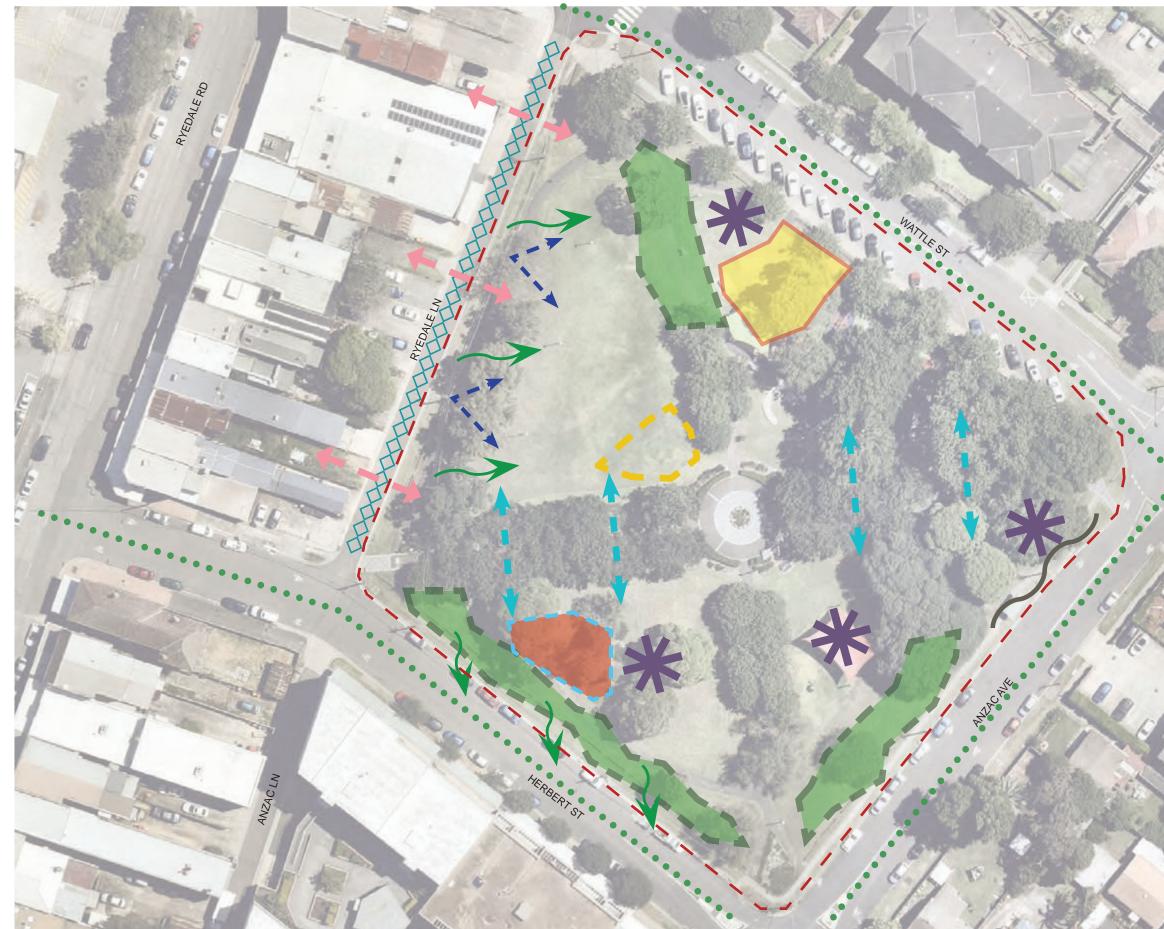


SITE BOUNDARY

ELEMENTS OF SITE SIGNIFICANCE

ELEMENTS OF HERITAGE AND CULTURAL SIGNIFICANCE

| | | | | 16 |
|-----|--------------|--------|----------|------------|
| | CITY OF RYDE | DATE: | MAY 2022 | \bigcirc |
| UE: | FINAL | SCALE: | 1:750@A3 | |



| R | City | of 1 | Dude | 3.6 OPPORTUNITIES AND CONSTRAINTS | |
|---|------|------|------|--------------------------------------|-------|
| ĸ | City | OI I | Ryac | ANZAC PARK MASTERPLAN, WEST RYDE NSW | ISSUE |



LEGEND

7

SITE BOUNDARY

INCREASED INTERNAL PARK CONNECTIVITY

INCREASE EXTERNAL PARK CONNECTIVITY

INCREASE ACTIVATION

OPPORTUNITY TO WORK WITH TOPOGRAPHY/ SLOPE

VIEW VANTAGE POINT

INCREASE PLANTING/ TREE CANOPY

EXTENSION TO PLAYGROUND

FORMALISED COMMUNITY EVENT SPACE

POOR VISIBILITY INTO PARK

SHARED ZONE (REAR ACCESS RETAINED)

> FUTURE ACTIVE TRANSPORT ROUTE (REFER GREEN LINKS MASTERPLAN)

| | | | | 17 |
|-----|--------------|--------|----------|------------|
| | CITY OF RYDE | DATE: | MAY 2022 | \bigcirc |
| IE: | FINAL | SCALE: | 1:750@A3 | |



City of Ryde4.0 DESIGN STRATEGYANZAC PARK MASTERPLAN, WEST RYDE NSW



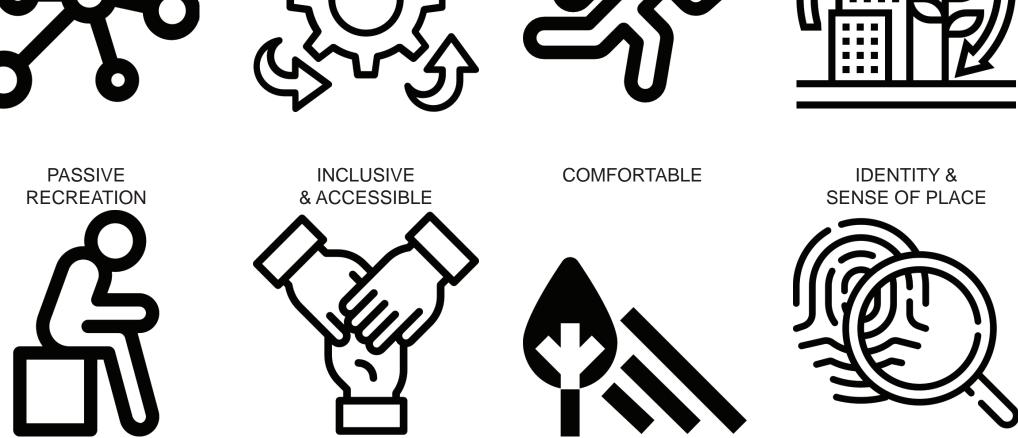
| | | | | 10 |
|--------------|-------|----------------|--|----|
| CITY OF RYDE | | DATE: MAY 2022 | | |
| IE: F | FINAL | SCALE: | | |

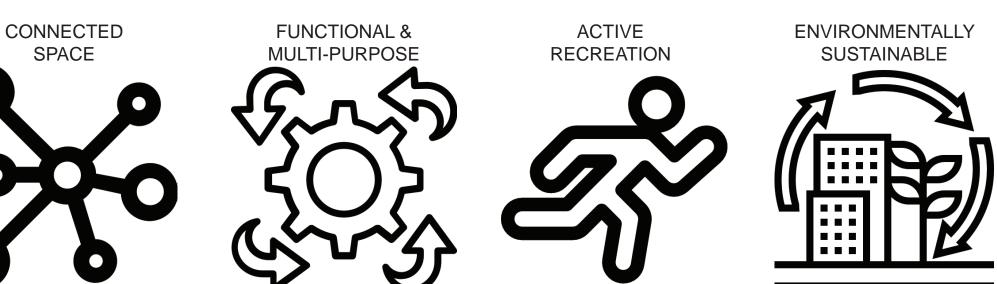
4.1 VISIONS & PRINCIPLES

Q City of Ryde

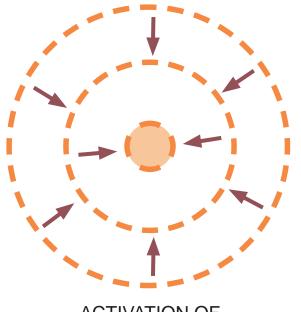
ANZAC PARK MASTERPLAN, WEST RYDE NSW



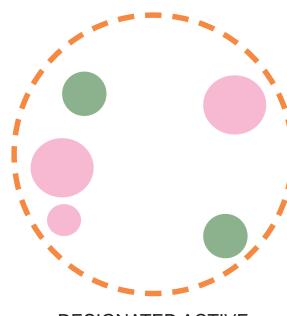




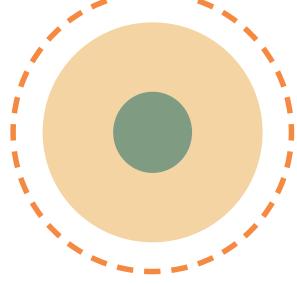
| | | | | 19 |
|-----|--------------|--------|----------|----|
| | CITY OF RYDE | DATE: | MAY 2022 | |
| JE: | FINAL | SCALE: | | |



ACTIVATION OF PARK CORE



DESIGNATED ACTIVE & PASSIVE RECREATIONAL ZONES

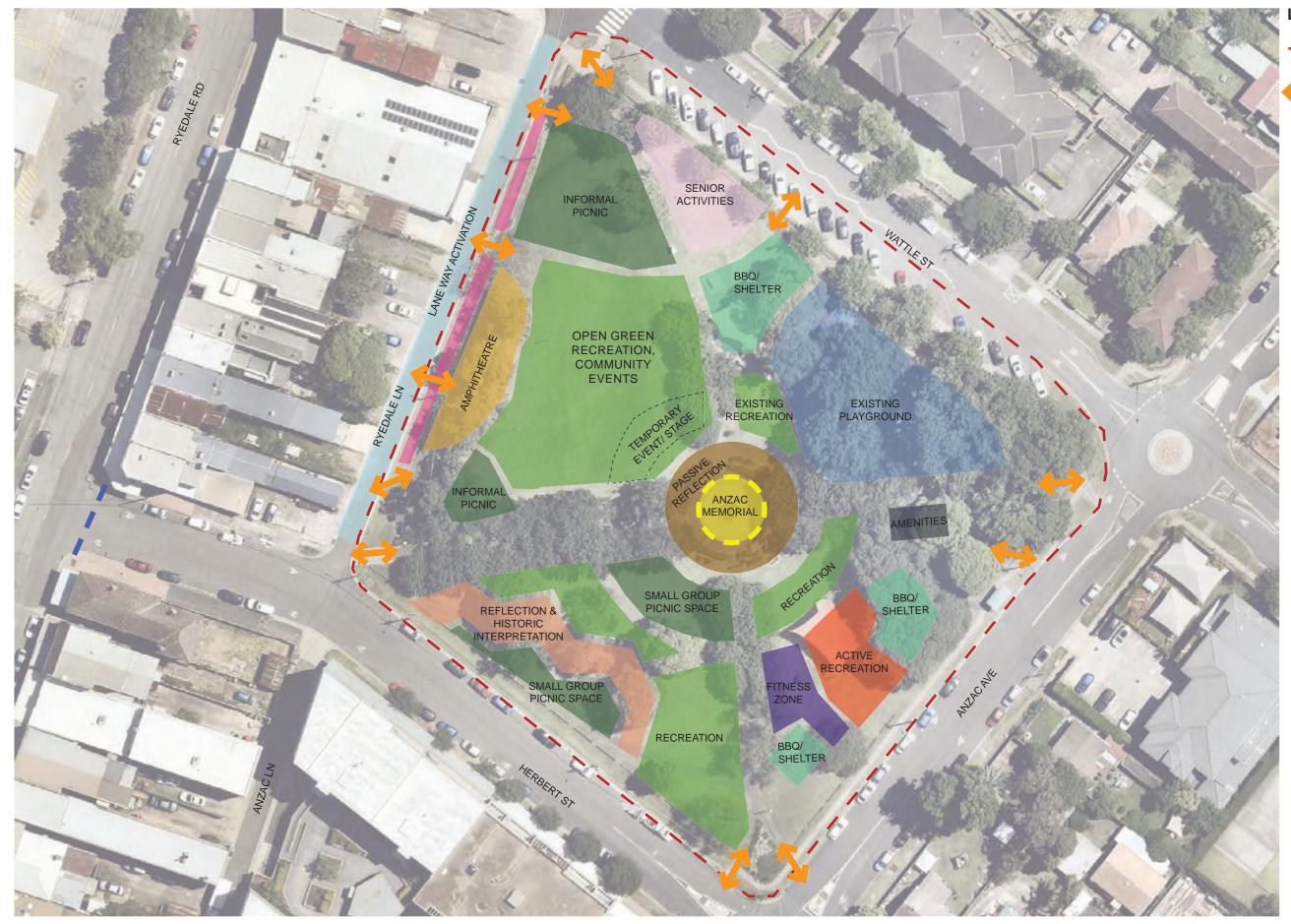


TOWNCENTRE PARK AS 'URBAN OASIS' AND REFUGE



ISSUE

| | | | | 20 |
|----|--------------|--------|----------|----|
| | CITY OF RYDE | DATE: | MAY 2022 | |
| E: | FINAL | SCALE: | 1:750@A3 | |



| R | City of Dyde | 4.3 PROPOSED ARRANGEMENT | |
|---|--------------|--------------------------------------|--------|
| K | | ANZAC PARK MASTERPLAN, WEST RYDE NSW | ISSUE: |

SITE BOUNDARY

PARK ENTRY/ EXIT POINTS

PLAY ZONE

SHELTER/ BBQ

ACTIVE RECREATION

COMMUNITY EVENTS ZONE

LANE WY ACTIVATION / SHARED ZONE

ANZAC MEMORIAL

AMPHITHEATRE

REFLECTION SPACE/ HISTORIC INTERPRE-TATION

PICNIC SPACE

ACTIVE RECREATION/ EVENTS

SENIOR ACTIVITIES

FITNESS ZONE

PASSIVE REFLECTION

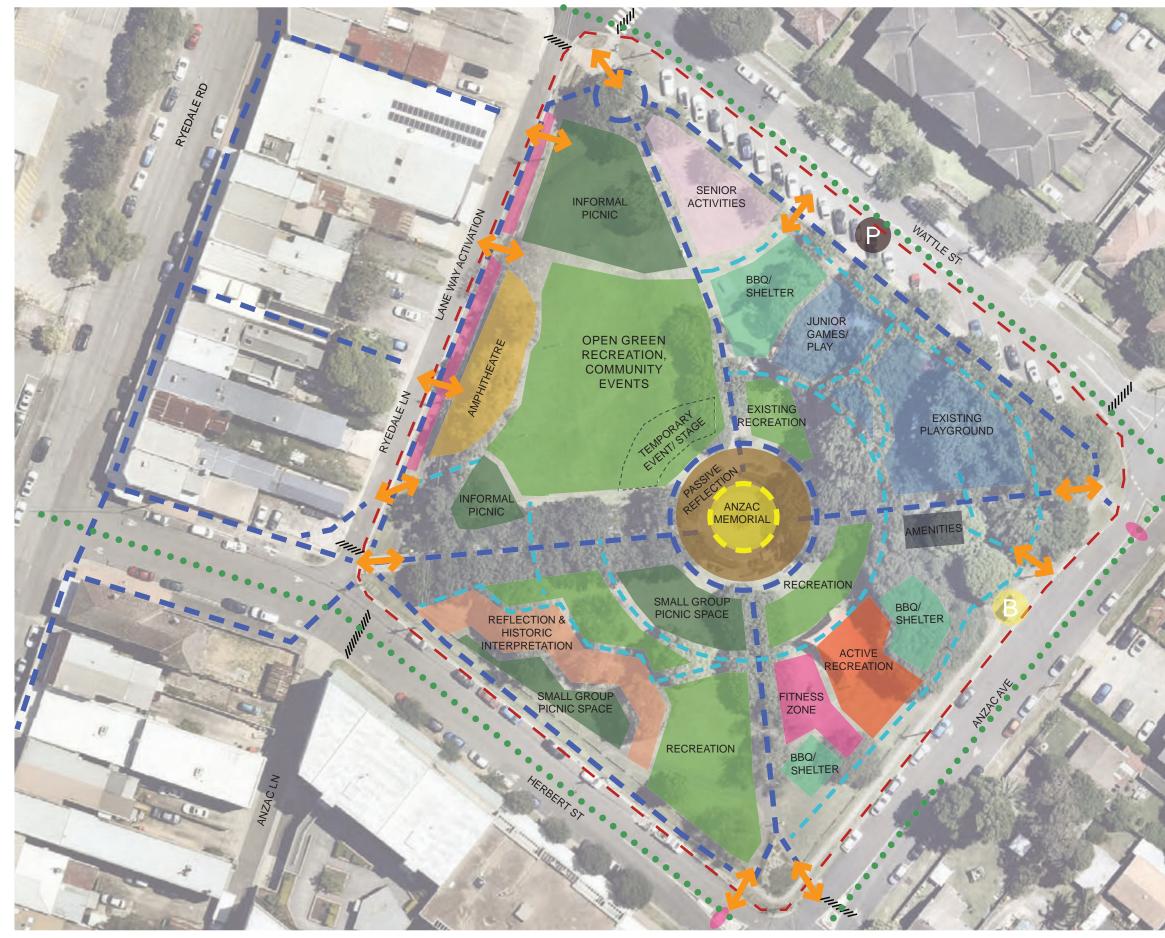
PROPOSED AMENITIES BUILDING

| | | | | 21 |
|-----|--------------|--------|----------|------------|
| | CITY OF RYDE | DATE: | MAY 2022 | \bigcirc |
| JE: | FINAL | SCALE: | 1:750@A3 | |



| D | City | of Dyde | 4.4 PROPOSED MOVEMENT & CONNECTIVITY | |
|---|------|---------|--------------------------------------|--------|
| | City | OI RYUC | ANZAC PARK MASTERPLAN, WEST RYDE NSW | ISSUE: |

| | | | | 22 |
|-----|--------------|--------|----------|----|
| | CITY OF RYDE | DATE: | MAY 2022 | |
| JE: | FINAL | SCALE: | 1:750@A3 | |



| R | City of Dyde | 4.5 TOWN CENTRE PARK | |
|---|--------------|--------------------------------------|--------|
| | | ANZAC PARK MASTERPLAN, WEST RYDE NSW | ISSUE: |



SITE BOUNDARY

PARK ENTRY EXIT

MAJOR PEDESTRIAN MOVEMENT (OUTSIDE PARK)

MAJOR PEDESTRIAN MOVEMENT (WITHIN PARK)

MINOR PEDESTRIAN MOVEMENT

PEDESTRIAN CROSSING

PEDESTRIAN REFUGE ISLAND



BUS STOP

CAR PARKING

| | | | | 23 |
|-----|--------------|--------|----------|----|
| | CITY OF RYDE | DATE: | MAY 2022 | |
| JE: | FINAL | SCALE: | 1:750@A3 | |







LEGEND



SITE BOUNDARY

Existing Platanus acerifolia

Existing Fraxinus raywoodii

Existing Celtis australis

Existing Lophostemon confertus

Existing Jacaranda mimosifolia

Proposed Fraxinus raywoodii

Proposed Platanus acerifolia

Proposed WSUD Swale

NOTE:

Preliminary tree assessment was conducted in the preparation of this Masterplan.

Some existing trees, especially along the axis paths, are likely to reach senescence and exceed their maximum natural lifespan within coming 20 years.

A succession plan for progressive replacement plantings is to be developed based on formal assessment of tree conditions:

 * High priority for replacement (1-5 years)
 * Medium priority for replacement (6-10 years)

* Low priority for replacement (11-20 year) * Ongoing - Replacement not required.

| | | | | 24 |
|----|--------------|--------|----------|------------|
| | CITY OF RYDE | DATE: | MAY 2022 | \bigcirc |
| E: | FINAL | SCALE: | 1:750@A3 | |



City of Ryde

 5.0 MASTERPLAN

 ANZAC PARK MASTERPLAN, WEST RYDE NSW

| | | | | 20 |
|----|--------------|--------|----------|----|
| | CITY OF RYDE | DATE: | MAY 2022 | |
| E: | FINAL | SCALE: | | |



LEGEND

1. Existing ANZAC memorial with plaques to be updated

2. Widened circular path with bench seating and memorial planting

3. Flexible open space for recreation/ events, including rigging and power for temporary event staging

4. Flag Poles with lighting

5. Terraced seating amphitheatre with shade trees and turf

6. Open green for recreation, group picnics and community events

7. Ryedale Lane pedestrian priority area with contemporary paving pattern, removable bollards and power for community events (rear access to properties retained)

8. Ryedale Lane pedestrian priority area with food truck parking bays and power

9. Seniors exercise and dexterity equipment with shade structure

10. BBQ and picnic shelters with accessible picnic settings

11. Provision for future potential expansion of playground with junior and intermediate play opportunities

12. Existing playground

13. New amenities building with accessible facilities, storage for chess pieces and bike racks adjacent

14. Active recreation area including outdoor chess board and table tennis tables with shade structure

15. Fitness equipment zone

16. Picnic and reflection area for smaller groups

17. Fixed seating, tables for reflection and quiet study, with historic interpretation for past WWII trenches and air raid shelter

18. Continuation of tree avenue with improved pathway alignment, hedges and lighting

19. Existing tree avenue and hedges with improved pathway connections and path lighting

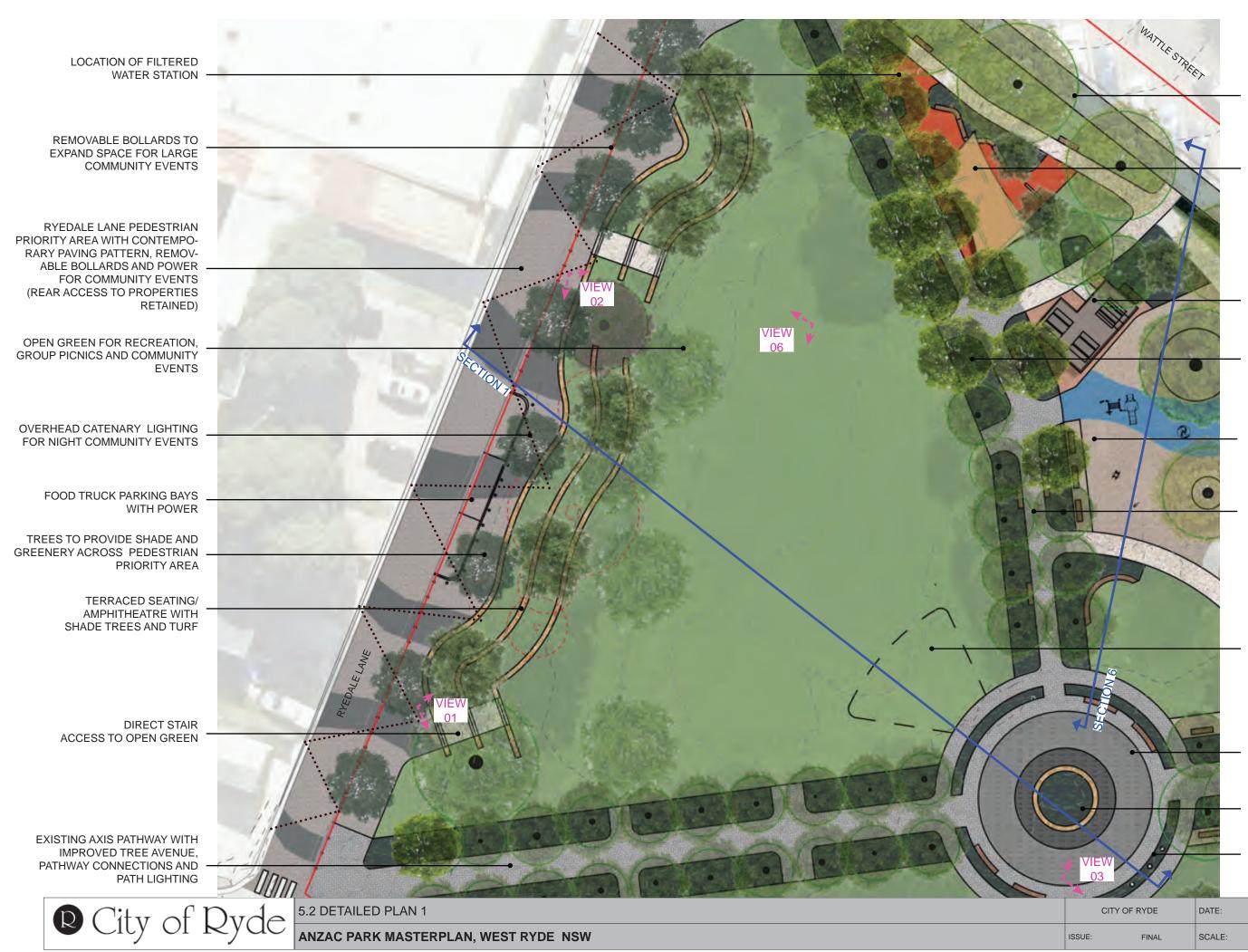
20. Shared User Path

21 On-Street parking with accessible parking spaces

26

22. New avenue tree planting within park boundary

| CITY OF RYDE | DATE: | MAY 2022 | \bigcirc |
|--------------|--------|-----------|------------|
| FINAL | SCALE: | 1:750@ A3 | |



SHARED USER PATH TO WEST RYDE STATION

DESIGNATED SENIORS EXERCISE AND DEXTERITY TRAINING EQUIPMENT WITH SHADE STRUCTURE

CENTRAL BBQ AREA WITH ACCESSIBLE PICNIC SETTINGS AND SHELTERS OVERLOOKING PLAYGROUND AND PICNIC AREA

CONTINUATION OF TREE AVENUE AND HEDGES WITH IMPROVED PATHWAY ALIGNMENT AND LIGHTING

PROVISION FOR FUTURE POTENTIAL EXPANSION OF EXISTING PLAYGROUND WITH JUNIOR AND INTERMEDIATE PLAY OPPORTUNITIES

EXISTING TREE AVENUE RETAINED

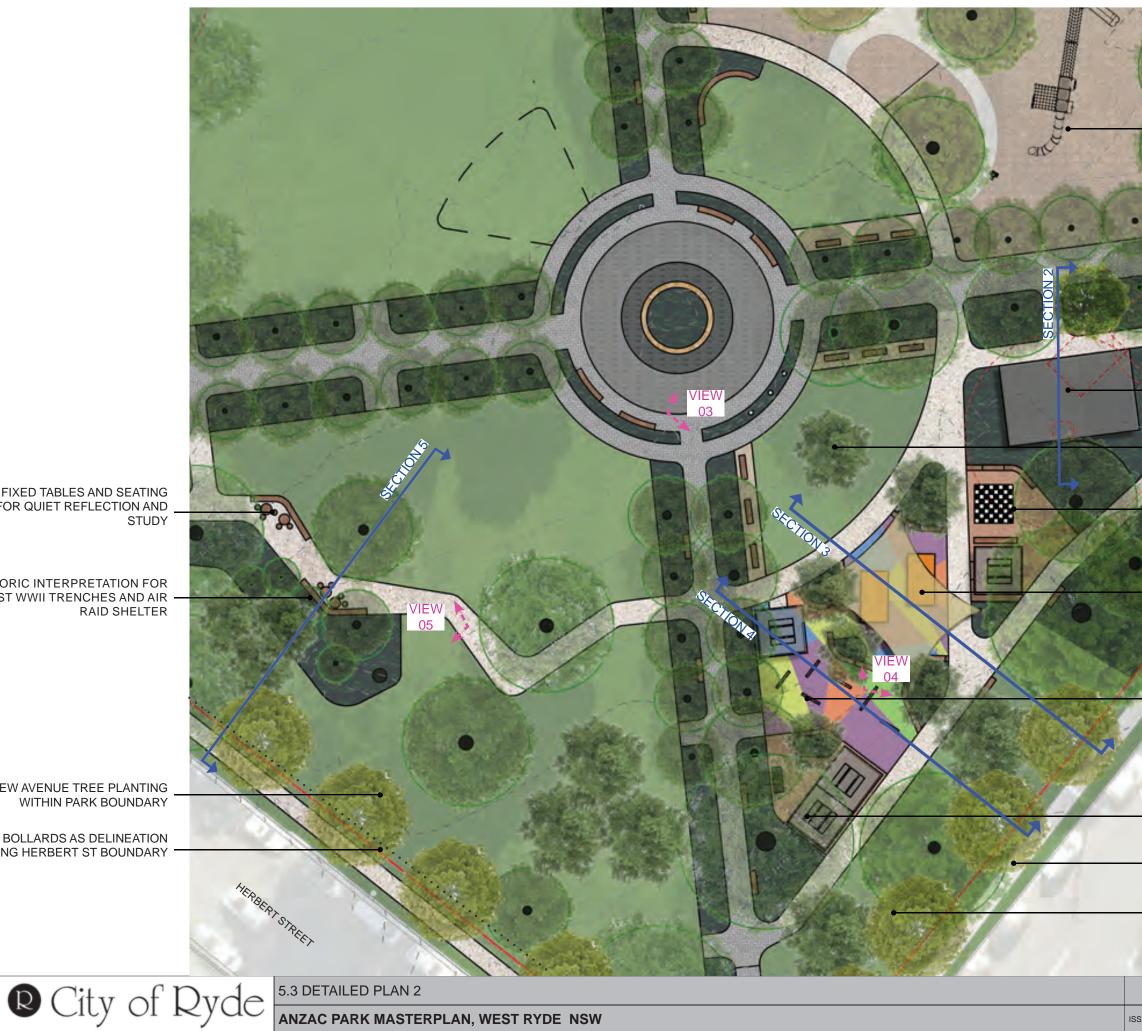
FLEXIBLE OPEN SPACE FOR RECREATION/ EVENTS, INCLUDES RIGGING POINTS AND POWER FOR TEMPORARY STAGING

WIDENED CENTRAL PATH AND BENCH SEATING TO INCREASE PASSIVE ACTIVATION

EXISTING ANZAC MEMORIAL WITH PLAQUES TO BE UPDATED

EXISTING FLAG POLES WITH LIGHTING

MAY 2022



FIXED TABLES AND SEATING FOR QUIET REFLECTION AND STUDY

HISTORIC INTERPRETATION FOR PAST WWII TRENCHES AND AIR RAID SHELTER

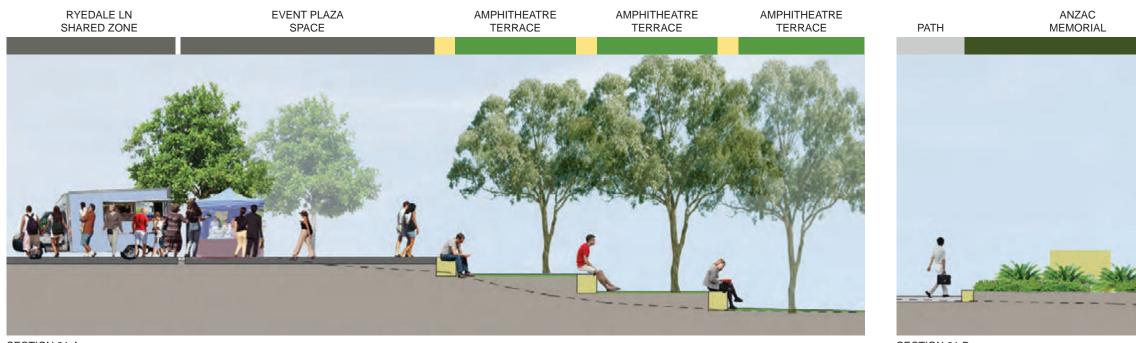
NEW AVENUE TREE PLANTING WITHIN PARK BOUNDARY

BOLLARDS AS DELINEATION ALONG HERBERT ST BOUNDARY

| 1. | |
|--------------------|---|
| | - LOCATION OF NEW BIKE RACKS |
| | NEW AMENITIES BUILDING WITH |
| | ACCESSIBLE FACILITIES AND STORAGE FOR CHESS PIECES |
| • | LONE PINE MEMORIAL |
| 9 ⁵ 58 | ACTIVE RECREATION AREA WITH OUTDOOR CHESS BOARD AND PIECES |
| | ACTIVE RECREATION AREA INCLUDING TABLE TENNIS TABLES WITH EXISTING SHADE STRUCTURE |
| ANDRONEINE | DESIGNATED FITNESS ZONE WITH FIXED EQUIPMENT CIRCUIT |
| AN | SHELTER WITH ACCESSIBLE PICNIC TABLES |
| | EXISTING ANZAC AVENUE FOOTPATH |
| | NEW AVENUE TREE PLANTING WITHIN PARK BOUNDARY |
| | 28 |
| CITY OF RYDE DATE: | A |
| | |



SECTION 01 SCALE 1:200 @A3



SECTION 01-A SCALE 1:100 @A3




SECTION 02 SCALE 1:100 @A3



5.4 SECTIONS 1 ANZAC PARK MASTERPLAN, WEST RYDE NSW SECTION 01-B SCALE 1:100 @A3



| | | | | 29 |
|-----|--------------|--------|--------------|----|
| | CITY OF RYDE | DATE: | MAY 2022 | |
| JE: | FINAL | SCALE: | AS SHOWN@ A3 | |



SECTION 03 SCALE 1:100 @A3







35010032

ANZAC PARK MASTERPLAN, WEST RYDE NSW

FOOTPATH & VERGE

ANZAC AVENUE



| OTPATH VERGE | ANZAC AVENUE |
|-----------------|-----------------|
| | |
| | |
| | |
| | |
| | |
| | |
| | |
| | |
| | |
| | |
| | |
| | |
| | |
| | |
| | |

| | | | | 50 |
|-----|--------------|--------|--------------|----|
| (| CITY OF RYDE | DATE: | MAY 2022 | |
| IE: | FINAL | SCALE: | AS SHOWN@ A3 | |



SECTION 06 SCALE 1:100 @A3



SECTION 05 SCALE 1:100 @A3



| | | | | 51 |
|----|--------------|--------|--------------|----|
| | CITY OF RYDE | DATE: | MAY 2022 | |
| E: | FINAL | SCALE: | AS SHOWN@ A3 | |

31





5.7 PRECEDENT IMAGES 01

ANZAC PARK MASTERPLAN, WEST RYDE NSW



| | CITY OF RYDE | DATE: | MAY 2022 | |
|-----|--------------|--------|----------|--|
| IE: | FINAL | SCALE: | | |

AMENITIES BUILDING







| | CITY OF RYDE | DATE: | MAY 2022 | |
|-----|--------------|--------|----------|--|
| JE: | FINAL | SCALE: | | |

22

SENIORS EXERCISE EQUIPMENT





(INDICATIVE SELECTIONS)

© City of Ryde 5.9 PRECEDENT IMAGES 03

ANZAC PARK MASTERPLAN, WEST RYDE NSW

ISSUI

| | | | | - |
|-----|--------------|--------|----------|---|
| С | CITY OF RYDE | DATE: | MAY 2022 | |
| JE: | FINAL | SCALE: | | |





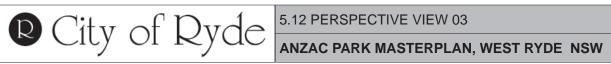
| | | | | 00 |
|----|--------------|--------|----------|----|
| | CITY OF RYDE | DATE: | MAY 2022 | |
| E: | FINAL | SCALE: | | |





| | CITY OF RYDE | DATE: | MAY 2022 | |
|----|--------------|--------|----------|--|
| E: | FINAL | SCALE: | | |





| | | | | 01 |
|-----|--------------|--------|----------|----|
| | CITY OF RYDE | DATE: | MAY 2022 | |
| IE: | FINAL | SCALE: | | |



City of Ryde5.13 PERSPECTIVE VIEW 04ANZAC PARK MASTERPLAN, WEST RYDE NSW

| | | | | 50 |
|-----|--------------|--------|----------|----|
| | CITY OF RYDE | DATE: | MAY 2022 | |
| IE: | FINAL | SCALE: | | |





| | | | 00 |
|--------------|--------|----------|----|
| CITY OF RYDE | DATE: | MAY 2022 | |
| JE: FINAL | SCALE: | | |



City of Ryde5.15 PERSPECTIVE VIEW 06ANZAC PARK MASTERPLAN, WEST RYDE NSW

| | | | | -0- |
|-----|--------------|--------|----------|-----|
| | CITY OF RYDE | DATE: | MAY 2022 | |
| IE: | FINAL | SCALE: | | |



- Lophostemon confertus , (Brush Box)
- Brachychiton populneus (Qld Bottle Tree)
- Platanus acerifolius (London Plane Tree)



Eucalyptus fibrosa (Red Ironbark)





- Pistacia chinensis (Chinese Pistache)
- Pinus brutia (Lone Pine Tree)



Buxus microphylla japonica (Japense Box)

Rosmarinus officinalis (Rosmary)

Nandina domestica 'Gulf Stream' (Nandina)

Callistemon viminalis 'Better John' (Dwarf Callistemon)

GRASSES & GROUNDOCVERS



WSUD STORMWATER DETENTION



Ficinia nodosa (Knobby Club Rush)

Imperata cylindrica (Cogon Grass)

Carex appressa (Club Rush)

ISSU

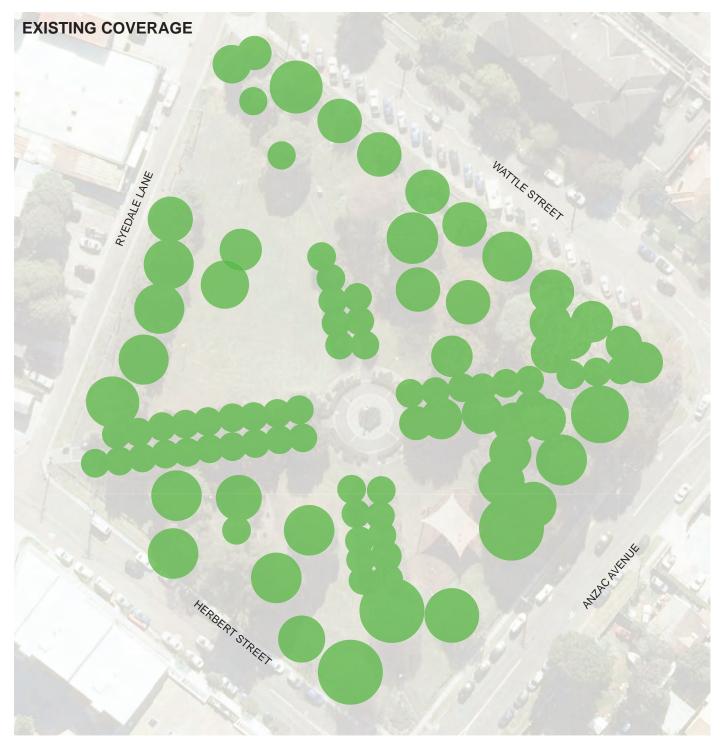
ANZAC PARK MASTERPLAN, WEST RYDE NSW

Eucalyptus haemastoma

Eucalyptus tereticornis (Forest Red Gum)



| | | | | 41 |
|-----|--------------|--------|----------|----|
| | CITY OF RYDE | DATE: | MAY 2022 | |
| IE: | FINAL | SCALE: | | |



PLANTING PRINCIPLES

-Continue and enhance avenue tree planting on axis pathways

- -Avenue tree planting to Herbert Street and Anzac Avenue frontages
- -Native evergreen tree planting within passive and active zones for shade and greenery
- -Deciduous trees along axis pathways and frontages to provide character and solar access

PROPOSED COVERAGE RYEDALELANE HERBERTSTREET

APPROXIMATE CANOPY CALCULATIONS

Existing 37% of overall site

Proposed 59% of overall site area

City of Ryde

 5.17 CANOPY COVERAGE

 ANZAC PARK MASTERPLAN, WEST RYDE NSW



| | | | | 42 |
|----|--------------|--------|----------|------------|
| | CITY OF RYDE | DATE: | MAY 2022 | \bigcirc |
| E: | FINAL | SCALE: | NTS | |





| | LEGEND | |
|-------|---|-----------------------|
| | | PA |
| | | MA MC |
| | | MII MC |
| | • • • • • • | FU TR (RE MA |
| | ,,,,,,,,,,,,,,,,,,,,,,,,,,,,,,,,,,,,,,, | PE CR |
| | | PE |
| | | BU |
| 6 Jah | Ρ | CA |
| 20100 | P | AC |
| | P | CA |
| | | |
| | | |
| | | |
| | | |
| | | |

| \longleftrightarrow | PARK ENTRY EXIT |
|---|--|
| | MAJOR PEDESTRIAN MOVEMENT |
| | MINOR PEDESTRIAN MOVEMENT |
| • • • • • | FUTURE ACTIVE TRANSPORT ROUTE (REFER GREENLINKS MASTERPLAN) |
| ,,,,,,,,,,,,,,,,,,,,,,,,,,,,,,,,,,,,,,, | PEDESTRIAN CROSSING |
| | PEDESTRIAN REFUGE |
| | BUS STOP |
| Ρ | CAR PARKING |
| Ρ | ACCESSIBLE PARKING |
| P | CAR SHARE PARKING |
| | |

| | | | | 43 |
|----|--------------|--------|-----------|----|
| | CITY OF RYDE | DATE: | MAY 2022 | |
| E: | FINAL | SCALE: | 1:750@ A3 | |



LEGEND

•

MAJOR PATHWAY POST TOP LIGHTING

MINOR PATHWAY POST TOP LIGHTING

AMPHITHEATRE POST LIGHTING

FLAG POLE UP LIGHTING

CATENARY OVER-••••• HEAD LIGHTING

STRIP LIGHTING IN AMPHITHEATRE WALLS -----

> SHELTER AND AMENITIES LIGHTING

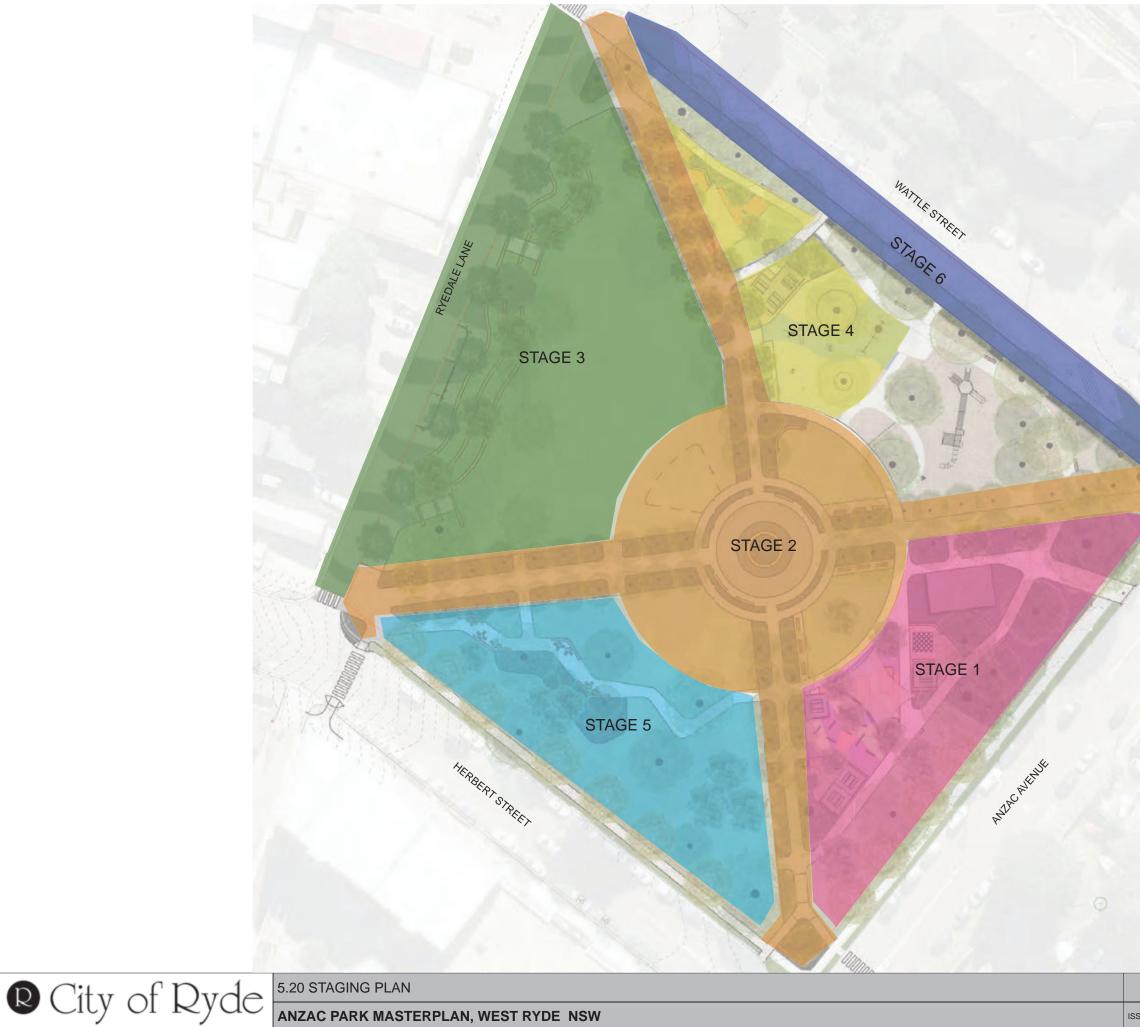
'FAIRY' LIGHTING UP TREE TRUNKS

(LOCATIONS SHOWN ARE CONCEPTUAL ONLY)

NOTE:

Existing CCTV on-site to be upgraded to digital platform. Locations for cameras, poles and camera angles to be reviewed to ensure appropriate coverage and sight lines are achieved for the current park layout and future park configurations as the Masterplan is progressively implemented.

| | Sec. 1 | | | 44 |
|----|--------------|--------|-----------|----|
| | CITY OF RYDE | DATE: | MAY 2022 | |
| E: | FINAL | SCALE: | 1:750@ A3 | |





Stage 1

- -Demolition of existing amenities building
- -New amenities building
- -Shelters & BBQ
- -Bike Racks
- -Circulation pathways and lighting
- -Fitness circuit
- -Table tennis tables
- -Outdoor chess board
- -Furniture and fixtures
- -Tree planting
- -Undergrounding of Anzac Street powerlines

Stage 2

- -Main circulation pathways and lighting
- -Widened central pathway
- -Recreation/ temporary stage area
- -Tree planting
- -Upgrade flag poles -ANZAC Memorial and plaques to upgraded

Stage 3

- -Ryedale Lane shared zone and lighting
- -Plaza space
- -Amphitheatre
- -Tree planting
- -Circulation pathways
- -Undergrounding of Ryedale Lane powerlines

Stage 4

- -Playground extension
- -BBQ and Picnic Shelters
- -Pathways and lighting
- -Senior exercise and dexterity equipment
- -Shade structure above exercise equipment

Stage 5

- -Passive recreational zone
- -Seating and study zone
- -Historical interpretation zone
- -Circulation pathways and lighting
- -Tree planting
- -Undergrounding of Herbert Street powerlines
- -Park delineation bollards/ fence

Stage 6

-Green Links Shared User Path (Green Links Masterplan)

-Undergrounding of Wattle Street powerlines

Other/Ongoing

- CCTV review and upgrade

- Tree assessments and succession plan for progressive replacement plantings (if/as required) - Pedestrian crossings in adjoining local streets.

| | | | | 45 |
|---|--------------|--------|-----------|----|
| | CITY OF RYDE | DATE: | MAY 2022 | |
| : | FINAL | SCALE: | 1:750@ A3 | |

References

¹Minutes of Ordinary meeting 5 December 1919
²M C I Levy, Wallumetta: a history of Ryde and its districts. 1792 to 1945, p.246
³Parks & Lighting Committee Report 2 February 1935
⁴Parks & Lighting Committee Report 30 March 1935
⁵Parks & Lighting Committee Report 1 June 1935
⁶Parks & Lighting Committee Report 1 June 1935
⁷Parks & Lighting Committee Report 6 November 1935
⁸Parks & Lighting Committee Report 16 May 1936
⁹Parks Committee Report 13 March 1937
¹⁰Parks Committee Report 13 March 1937
¹¹Anzac Park West Ryde Background and History, A. Phippen, 2021



5.21 REFERENCES

ANZAC PARK MASTERPLAN, WEST RYDE NSW

| | | | | 46 |
|-----|--------------|--------|----------|----|
| | CITY OF RYDE | DATE: | MAY 2022 | |
| IE: | FINAL | SCALE: | | |





| | CITY OF RYDE | DATE: | MAY 2022 | |
|----|--------------|--------|----------|--|
| E: | FINAL | SCALE: | | |