

# FLORA AND FAUNA SURVEYS 2017

TERRY'S CREEK, KITTY'S CREEK, FIELD OF MARS RESERVE & BUFFALO CREEK TRIBUTARIES

PREPARED FOR THE CITY OF RYDE

DECEMBER 2017



www.appliedecology.com.au

Applied Ecology Pty Limited reserves all legal rights and remedies in relation to any infringement of its rights in respect of its confidential information.

#### **DOCUMENT VERIFICATION**

Project Title	CITY OF RYDE FLORA AND FAUNA PROJECT
Document Title	FLORA AND FAUNA SURVEYS 2017
	TERRY'S CREEK, KITTY'S CREEK, FIELD OF MARS RESERVE &
	BUFFALO CREEK TRIBUTARIES
Client	CITY OF RYDE
Client contact	SANDRA PAYNE

Revision	Prepared by	Reviewed by	Date
Draft (D)	Anne Carey & Meredith Brainwood	Internal	December 2017
D_2	_2 Anne Carey & Meredith Brainwood City of Ryde		January 2018
F_1	Anne Carey & Meredith Brainwood		February 2018

#### **COMMERCIAL IN CONFIDENCE**

All intellectual property rights, including copyright, in designs developed and documents created by APPLIED ECOLOGY Pty Limited remain the property of that company. Any use made of any such design or document without the prior written approval APPLIED ECOLOGY Pty Limited will constitute an infringement of the rights of that company which reserves all legal rights and remedies in respect of any such infringement. The information, including the intellectual property, contained in this document is confidential and proprietary to APPLIED ECOLOGY Pty Limited. It may only be used by the person to whom it is provided for the stated purpose for which it is provided, and must not be imparted to any third person without the prior written approval of APPLIED ECOLOGY Pty Limited. APPLIED ECOLOGY Pty Limited reserves all legal rights and remedies in relation to any infringement of its rights in respect of its confidential information.

#### **DISCLAIMER**

This report is prepared by APPLIED ECOLOGY Pty Limited for its clients' purposes only. The contents of this report are provided expressly for the named client for its own use. No responsibility is accepted for the use of or reliance upon this report in whole or in part by any third party. This report is prepared with information supplied by the client and possibly other stakeholders. While care is taken to ensure the veracity of information sources, no responsibility is accepted for information that is withheld, incorrect or that is inaccurate. This report has been compiled at the level of detail specified in the report and no responsibility is accepted for interpretations made at more detailed levels than so indicated.

#### **ACKNOWLEDGMENTS**

APPLIED ECOLOGY Pty Limited wishes to thank all representing organisations and individuals who assisted with fieldwork and contributed to the production or commented on the content of this report, including:

Sandra Payne and Kylie McMahon from the City of Ryde Council

Special thanks to Jenny Stiles who has contributed images (most local) of rare and difficult to photograph species.

Cover photo: Male Variegated fairy-wren Lucknow Park, Terrys Creek corridor (Applied Ecology 2017)

SUMMARY | appliedecology

D	OC	UM	MENT VERIFICATION	1
1		SUI	JMMARY	11
	1.	1	The Study sites	12
2		FAL	AUNA METHODOLOGY	16
		Can	amera trapping	16
		Call	all Playback	17
		Spo	ootlighting Survey	18
		Bat	at ultrasonic (Anabat) call recording	18
		Diu	iurnal Bird Census	20
		Rep	eptile and Amphibian Searches	20
		Noc	octurnal Frog Searches	21
		Hai	air tubing	21
		Sea	earches for Evidence	22
		Sea	earches for Invertebrates	23
		Sea	earches for Fish	23
		Res	esearch Licensing	23
	2.	1	Key dates and equipment locations	24
3		FLO	ORA METHODOLOGY	27
	3.	1	General survey	
	3.	2	Quadrat surveys	
	3.	3	Ground truthing vegetation mapping	
	3.	4	General reserve-based flora surveys	37
	3.		Targeted searches for threatened species	
4		FAL	AUNA SURVEY RESULTS	
	4.	1	FAUNA	
	4.	2	BIRDS	
		4.2.		
			Australian Brush-turkey Alectura lathami	
		S	Superb Lyrebird Menura novaehollandiae	
		4.2.		
			Australian White Ibis Threskiornis molucca	
			Australian Magpie Cracticus tibicen	
			Australian Raven Corvus coronoides	
		C	Channel-billed Cuckoo Scythrops novaehollandiae	
		C	Crested Pigeon Ocyphaps Iophotes	
		Е	Eastern Koel Eudynamys orientalis	55

	Grey Butcherbird Cracticus torquatus	. 55
	Magpie-lark Grallina cyanoleuca	.55
	Masked Lapwing Vanellus miles	.56
	Pied Currawong Strepera graculina	.56
	Noisy Miner Manorina melanocephala	.56
	Welcome Swallow Hirundo neoxena	.57
4.	2.3 PARROTS	.58
	Australian King-Parrot Alisterus scapularis	.58
	Crimson Rosella Platycercus elegans	.58
	Eastern Rosella Platycercus eximius	.58
	Galah Eolophus roseicapillus	.59
	Little Corella Cacatua sanguinea	.59
	Musk Lorikeet Glossopsitta concinna	.59
	Rainbow Lorikeet Trichoglossus haematodus	.59
	Sulphur-crested Cockatoo Cacatua galerita	. 60
	Yellow-tailed Black Cockatoo Calyptorhynchus funereus	. 60
4.	2.4 LARGER BUSH BIRDS	.61
	Black-faced Cuckoo-shrike Coracina novaehollandiae	.61
	Dollar Bird Eurystomus orientalis	.61
	Eastern Whipbird Psophodes olivaceus	.61
	Laughing Kookaburra Dacelo novaeguineae	. 62
	Little Wattlebird Anthochaera chrysoptera	. 62
	Noisy Friarbird Philemon corniculatus	. 62
	Olive-backed Oriole	. 62
	Red Wattlebird Anthochaera carunculata	. 63
	Sacred Kingfisher Todiramphus sanctus	. 63
	Satin Bowerbird Ptilonorhynchus violaceus	. 63
	White-headed Pigeon Columba leucomela	. 63
	White-winged Triller Lalage sueurii	. 64
	Willie Wagtail Rhipidura leucophrys	. 64
4.	2.5 SMALLER BUSH BIRDS	. 65
	Black-faced Monarch Monarcha melanopsis	. 65
	Brown Gerygone Gerygone mouki	. 65
	Brown Thornbill Acanthiza pusilla	. 65
	Eastern Spinebill Acanthorhynchus tenuirostris	.66
	Eastern Yellow Robin Eopsaltria australis	.66

Golden Whistler Pachycephala pectoralis	66
Grey Fantail Rhipidura albiscapa	66
Leaden Flycatcher Myiagra rubecula	67
Lewins Honeyeater Meliphaga lewinii	67
New Holland Honeyeater Phylidonyris novaehollandiae	67
Red-browed Finch Neochmia temporalis	68
Rufous Fantail Rhipidura rufifrons	68
Rufous Whistler Pachycephala rufiventris	68
Scarlet Honeyeater Myzomela sanguinolenta	69
Silvereye Zosterops lateralis westernensis/lateralis lateralis	69
Spotted Pardalote Pardalotus punctatus	69
Superb Fairy-wren Malurus cyaneus	69
Variegated Fairy-wren Malurus lamberti	70
White-browed Scrubwren Sericornis frontalis	70
White-cheeked Honeyeater Phylidonyris niger	70
White-throated Tree-creeper Cormobates leucophaea	71
Yellow Thornbill Acanthiza nana	71
Yellow-faced Honeyeater Lichenostomus chrysops chrysops	71
4.2.6 "WATER" BIRDS	72
Australian Wood Duck Chenonetta jubata	72
Chestnut Teal Anas castanea	72
Little Pied Cormorant Microcarbo melanoleucos	72
Pacific Black Duck Anas superciliosa	73
White-faced Heron Egretta novaehollandiae	73
4.2.7 BIRDS OF PREY	74
Grey Goshawk Accipiter novaehollandiae	
Brown Goshawk Accipiter fasciatus	74
4.2.8 NOCTURNAL BIRDS	75
Australian Owlet-nightjar Aegotheles cristatus	
Powerful Owl Ninox strenua	
Tawny Frogmouth Podargus strigoides	79
4.2.9 INTRODUCED BIRDS	
Red-whiskered Bulbul Pycnonotus jocosus	
Common Myna Sturnus tristis	
Spotted Turtle-Dove Streptopelia chinensis	
4.1 AMPHIBIANS	81

4	.1.1 Southern frogs (families Myobatrachidae & Limnodynastidae)	82
	Striped Marsh Frog Limnodynastes peronii	82
	Common Eastern Froglet Crinia signifera	83
4	.1.2 Tree frogs (Family Hylidae)	84
	Leaf-green Tree Frog Litoria phyllochroa	84
	Perons Tree Frog Litoria peronii	85
4.2	REPTILES	86
4	.2.1 DRAGONS	86
	Eastern Water Dragon Intellagama lesueurii	86
4	.2.2 GECKOES	88
	Broad-tailed gecko Phyllurus platurus	88
4	.2.3 SKINKS	89
	Dark-flecked Garden Sunskink Lampropholis delicata	89
	Pale-flecked Garden Sunskink Lampropholis guichenoti	90
	Eastern Blue-tongue Lizard Tiliqua scincoides	91
	Eastern Water-skink Eulamprus quoyii	92
	Bar-sided Skink Concinna tenuis	93
	Elegant Snake-eyed Skink Cryptoblepharus pulcher	94
	Three-toed Skink Saiphos equalis	95
	Weasel Skink Saproscincus mustelinus	96
	Red-bellied Black Snake Pseudechis porphyriacus	97
	Eastern Long-necked Turtle Chelodina longicollis	98
4.3	MAMMALS	99
	Common Brushtail Possum Trichosurus vulpecula	99
	Common Ringtail Possum Pseudocheirus peregrinus	101
	Grey-headed Flying-fox Pteropus poliocephalus FED-V	102
	Long-nosed Bandicoot Perameles nasuta	103
	Short-beaked echidna Tachyglossus aculeatus	105
	Sugar Glider Petaurus breviceps	106
	Swamp Wallaby Wallabia bicolor	107
4	-3.1 MICROBATS	109
	White-striped Free-tailed Bat Austronomus australis	109
	Gould's Wattled Bat Chalinolobus gouldii	110
	Chocolate Wattled Bat Chalinolobus morio	111
	Eastern Bentwing-bat Miniopterus orianae oceanensis	112
	Ride's Free-tailed Bat Mormopterus ridei	113

	La	arge-footed Myotis Myotis macropus	. 114
	а	Long-eared Bat Nyctophilus sp	. 115
	Υ	ellow-bellied Sheath-tailed Bat Saccolaimus flaviventris	.116
	L	arge Forest Bat Vespadelus darlingtoni	. 117
4	.4	INTRODUCED MAMMALS	. 118
	В	lack Rat Rattus rattus	. 118
	С	at Felis catus	.119
	D	og Canis lupus familiaris	.120
	Н	louse Mouse Mus musculus	.121
	R	abbit Oryctolagus cuniculus	.121
	R	ed Fox Vulpes vulpes	.122
4	.5	OTHER SURVEY RESULTS	.123
	4.5.	1 SCAT COLLECTION	.123
	4.5.	2 HAIR AND PELLET ANALYSIS	.126
	4.5.	3 FISH	. 127
	4.5.	4 INVERTEBRATES	. 128
	Ir	nvertebrates in quadrats	.128
		nvertebrates in corridors/reserves	
		labitat use by invertebrates	
		Oural Land Snail	
5	SUN	MMARY OF FAUNA RESULTS	. 133
5	.1	Bird species richness, autumn and spring, 2017	
	5.1.	1 Creek corridors/reserves	. 133
	5.1.		
5	.2	Changes over time – 2007 to 2017	
5	.3	Reptiles and Amphibians and mammal species richness	. 135
	5.3.	1 Reptiles and Amphibians	. 135
	5.3.		
5	.4	Total vertebrate diversity	. 136
5	.5	What native birds live where	. 137
	5.5.	,	
	5.5.	,	
	5.5.	,	
	5.5.	4 Buffalo Creek corridor	. 140
	5.5.	5 Field of Mars Reserve	. 141
6	CON	MPARISON WITH PREVIOUS SURVEYS	. 142

	6.1	Sta	istical analysis methods	142
	6.2	Bird	ls 2007 to 2017	143
	6.3	Rep	tiles and Amphibians 2007 to 2017	144
	6.4	Ma	mmal fauna 2007 to 2017	146
	6.5	Fish		147
	6.6	Inve	ertebrates	148
		Terrys	Creek	148
		Kittys	Creek	149
		Buffal	o Creek	150
7	DI	scuss	ION	152
	7.1	MIC	ROBATS SURVEYS	153
	7.	1.1	Overview of species present	153
	7.	1.2	Distribution of species	157
	7.	1.3	Habitat partitioning in Lane Cove River catchments in Ryde LGA	159
	7.	1.4	DISCUSSION	162
		Micro	bats in urban areas	162
		Resou	rces required for feeding and drinking	162
		Habita	t preferences	163
		Preda	tory and competitive birds	164
	7.	1.5	MAIN IMPACTS FOR MICROBATS	165
		Artific	ial lighting	165
		Effect	s of noise for microbats	165
		Micro	bats and fire	166
		Summ	ary of potential impacts for microbats	166
8	FL	ORA S	URVEY RESULTS	167
	8.1	Sun	nmary of 2017 surveys	168
	8.2	Cor	nparison of 2017 surveys with 2007 surveys	170
	8.	2.1	Terrys Creek Corridor	170
	8.	2.2	Kittys Creek Corridor	171
	8.	2.3	Buffalo Creek Creek Corridor & Field of Mars Reserve	172
	8.3	Reg	ionally significant plant species	174
	8.4	Acc	ess database for reserves species lists	174
	8.5	PID	DING PARK QUADRAT	175
	8.	5.1	Quadrat location and description	175
	8.	5.2	Summary of species: 2007-2017	176
	8.	5.3	Changes in cover	176

8.6	STR	ANGERS CREEK QUADRAT	178
8	3.6.1	Quadrat location and description	178
8	3.6.2	Summary of species: 2007-2017	179
8	3.6.3	Changes in cover	179
8.7	PIM	ELEA CURVIFLORA QUADRAT	181
8	3.7.1	Quadrat location and description	181
8	3.7.2	Summary of species: 2007-2017	182
8	3.7.3	Changes in cover	182
8.8	BUF	RROWS PARK QUADRAT	184
8	3.8.1	Quadrat location and description	184
8	3.8.2	Summary of species: 2007-2017	185
8	3.8.3	Changes in cover	185
8.9	KIT	TYS CREEK QUADRAT	187
8	3.9.1	Quadrat location and description	187
8	3.9.2	Summary of species: 2007-2017	188
8	3.9.3	Changes in cover	188
8.1	0 LUC	KNOW PARK QUADRAT	190
8	3.10.1	Quadrat location and description	190
8	3.10.2	Summary of species: 2007-2017	191
8	3.10.3	Changes in cover	191
8.1	1 PEN	1BROKE SOUTH QUADRAT	193
8	3.11.1	Quadrat location and description	193
8	3.11.2	Summary of species: 2007-2017	194
8	3.11.3	Changes in cover	194
8.1	2 PEN	1BROKE - TERRYS CREEK QUADRAT	196
8	3.12.1	Quadrat location and description	196
8	3.12.2	Summary of species: 2007-2017	197
8	3.12.3	Changes in cover	197
8.1	3 PEN	1BROKE NORTH QUADRAT	199
8	3.13.1	Quadrat location and description	199
8	3.13.2	Summary of species: 2007-2017	200
8	3.13.3	Changes in cover	200
8.1	4 SUN	MMARY OF VEGETATION CHANGES OVER TIME	202
8	3.14.1	Species richness	202
8	3.14.2	Vegetation condition	202
c	ROUNI	TRUTHING VEGETATION COMMUNITY MAPPING	204

1(	) V	EGET	ATION COMMUNITY DESCRIPTIONS	211
	10.1 slopes		#1776 Smooth-barked Apple - Red Bloodwood open forest on enriched sandstone nd Sydney and the Central Coast	211
	10.2 on slo		#1250 Sydney Peppermint-Smooth-barked Apple-Red Bloodwood shrubby open for for moist sandstone gullies, eastern Sydney Basin	
	10.3 shale		#1237 Sydney Blue Gum-Blackbutt-Smooth-barked Apple moist shrubby open fores of the Hornsby Plateau, Sydney Basin	
	10.4 gullies		#1841 Smooth-barked Apple-Blackbutt-Peppermint moist shrubby forest in sandsto	
	10.5	PCT#	‡ 1845 Coastal Shale Sandstone Forest	215
	10.6	PCT#	#1281 Turpentine-Grey Ironbark open forest on shale in the Sydney Basin	216
	10.7	PCT#	#1828 Coastal Sandstone Gallery Rainforest	217
11	L T	ARGE	TED THREATENED SPECIES SEARCHES	218
	11.1	KEY	THREATENED SPECIES PROFILES	218
	D	eane'	s Paperbark - profile	218
	Е	pacris	purpurascens var. purpurascens - profile	219
	Р	imele	a curviflora var. curviflora - profile	221
	11.2	MEL	ALEUCA DEANEI	222
	11.2	2.1	Previous sightings	222
	11.2	2.2	Results of searches	222
	11.3	EPA	CRIS PURPURASCENS VAR PURPURASCENS	222
	11.3	3.1	Previous sightings	222
	11.3	3.2	Results of searches	223
	11.4	PIM	ELEA CURVIFLORA VAR CURVIFLORA	226
	11.4	4.1	Previous sightings	226
	11.4	4.2	Results of searches	226
12	2 D	)ISCU	SSION	230
	12.1	Vege	etation changes over time	230
	12.3	1.1	Bioturbation	231
	12.2	How	much change is reasonable?	233
13	3 C	ONCL	USIONS	234
14	₽ R	RECON	/IMENDATIONS	235
	14.1	Man	agement of reserves for fire	235
	14.2	Man	aging for specific fauna species/groups	236
	14.2	2.1	Bird fauna	236
	14.2	2.2	Other animals	237
	14.3	Man	agement of corridors/reserves	238

	14.3.1	1 General recommendations	. 238
	14.3.2	2 Field of Mars Reserve	. 238
	14.3.3	3 Terrys Creek corridor	. 239
	14.3.4		
	14.3.5	5 Buffalo Creek corridor	
15	REI	FERENCES & FURTHER READING	. 241
1	L5.1 N	MICROBAT REFERENCES	. 244
1	L5.2 F	FIRE IMPACTS REFERENCES	. 247
1	L5.3 F	POWERFUL OWL REFERENCES	. 250
16	AP	PENDICES	. 251



### 1 SUMMARY

This report was commissioned by the City of Ryde to determine fauna and flora diversity in three disjunct bushland areas. These bushland areas are located in three creek catchments that ulimately flow to the Lane Cove River and include creeks and tributaries within:

Kittys Creek catchment;

Buffalo Creek catchment; and

Terrys Creek catchment.

Data was collected using a methodology devised when baseline data was collected in 2006 and 2007 that is repeatable and suitable for quantitative analysis.

Summary results include:

### **Vertebrate Fauna**

114 vertebrate species were detected during the survey including:

- 5 threatened species
- 2 species listed under the Bonn convention
- 10 exotic species

72 species of bird, 22 mammals, 4 amphibians, 12 reptiles, 4 fish were recorded.

### Flora

Terrys creek corridor: 253 native species, 141 introduced species

Kittys Creek corridor: 181 native species, 67 introduced species

Buffalo Creek trib corridor: 187 native species, 132 introduced species

Field of Mars Reserve: 298 native species, 81 introduced species



11 SUMMARY | appliedecology

# 1.1 The Study sites

The study included three bushland corridors or contiguous bushland areas, some with connectivity outside the LGA, as illustrated in Figure 1 overleaf consisting of a subset of named reserves as listed in Table 1 below:

Table 1 Corridor overview

# Flora and Fauna Study Sites

Catchment	Park Name	Street Address	Suburb	Area (m2)	Previous survey	Quadrats
	AITCHANDAR PARK	40 Aitchandar Road	Ryde	5901	2008	
	BARTON RESERVE	2 Pidding Road	Ryde	34533	2007	
	BURROWS PARK	32 Princes Street	Ryde	23080	2007	1
Buffalo Creek	FIELD OF MARS RESERVE Strangers Ck Quadrat Pimelia curviflora Quadrat	220 Pittwater Road	North Ryde	467246	2007	2
	LAUREL PARK and adjoining road reserve	117 Buffalo Road	Ryde	1080		
	MINGA RESERVE	13a Minga Street	Ryde	3017	2007	
	PIDDING PARK	84 Cressy Road	Ryde	13122	2007	1
	TYRELL PARK	100 Cressy Road	Ryde	6107	2008	
	KITTYS CREEK RESERVE	332 Pittwater Road	East Ryde	36936	2007	
Kittys Creek	MARTIN RESERVE	27 Cox's Road	East Ryde	17432	2007	
	PORTIUS PARK	107 Cressy Road	East Ryde	43946	2007	1
	PRYOR PARK	109 Cressy Road	North Ryde	8030	2007	
	FORRESTER PARK	47 Vimiera Road	Eastwood	8457	2007	
	FORSYTH PARK	2 Abuklea Road	Eastwood	16644	2007	
	IVANHOE RESERVE	186a Waterloo Road	Marsfield	8101	2007	
Terrys Creek	JIM WALSH PARK	Graham Avenue	Eastwood	9695	2008	
	LUCKNOW PARK	83 Crimea Road	Marsfield	48626	2007	
	PEMBROKE PARK	1 Crimea Road	Marsfield	130353	2007	3
	SOMERSET PARK	Crimea Road	Marsfield	15675	2007	1
	YARRAMAR RESERVE	45 Vimera Road	Eastwood	1374		

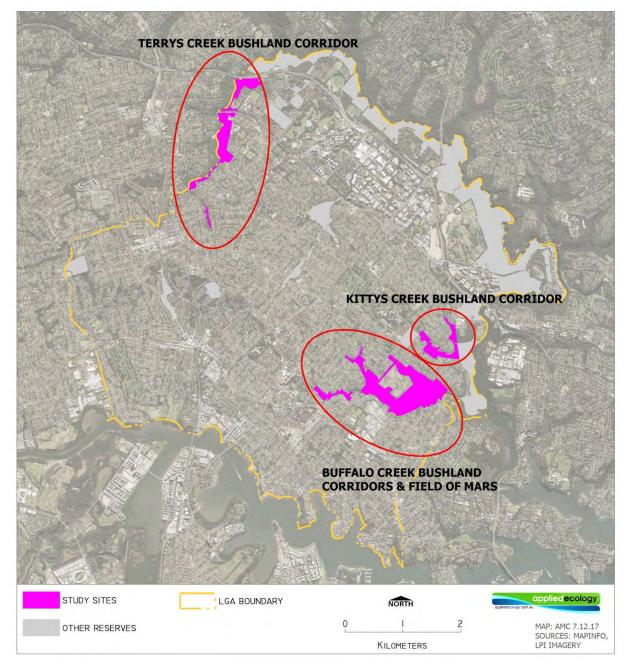


Figure 1 Study site locations -overview

The named reserves within each of the three bushland corridors are named in the Figures overleaf along with the name of quadrats that were first established in 2006 and 2007. For the purposes of the fauna reporting the large corridors were broken up into "south of Epping Road" and "north of Epping Road" for Terrys Creek corridor and "Buffalo Creek tributaries" and Field of Mars Reserve along Buffalo Creek.

13 SUMMARY | appliedecology

### TERRYS CREEK BUSHLAND CORRIDOR

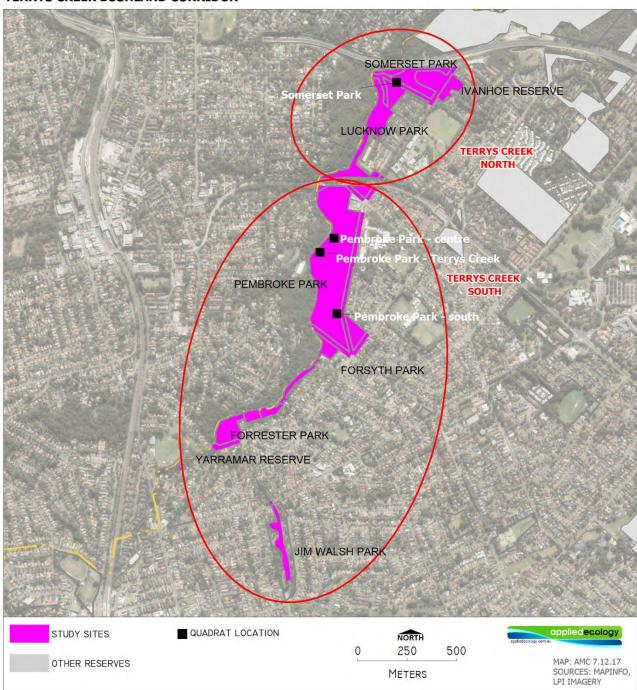


Figure 2 Terrys Creek Bushland Corridor

## KITTYS CREEK, FIELD OF MARS, BUFFALO CREEK BUSHLAND CORRIDOR

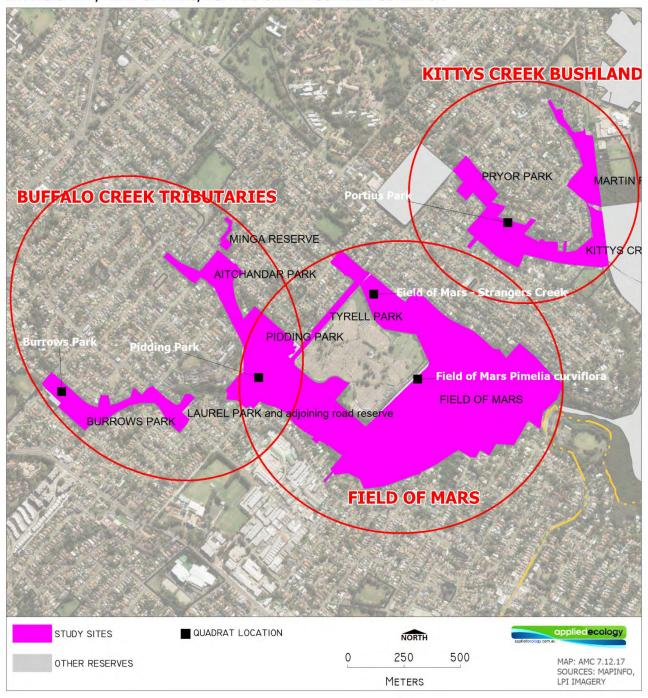


Figure 3 Kittys Creek, Field of Mars Reserve, Buffalo Creek Bushland Corridor

15 SUMMARY | appliedecology

### 2 FAUNA METHODOLOGY

The following techniques were used in conjunction with ad hoc observations collected while traversing the study site. See section 3.1 for key sampling dates.

### Camera trapping

Remote cameras were deployed in each reserve in each major habitat in rotation throughout the sampling period (autumn and spring 2017). The number of nights of sampling reflects the size and habitat complexity within a corridor and extra effort to detect particular species in certain locations.

Table 2 Camera trapping survey effort

CORRIDOR	TERRYS CREEK NORTH	TERRYS CREEK SOUTH	FIELD OF MARS RESERVE	BUFFALO CREEK	KITTYS CREEK
NIGHTS	80	118	204	61	150

Cameras were not deployed on tracks due to the potential for tampering but were set off track in suitable locations such as along animal pads or, when targeting arboreal mammals, in preferred feed trees such as *Corymbia gummifera*. Baiting stations were set up at each camera site to attract animals into the field of view of the camera. Universal bait (peanut butter, honey & rolled oats) in a pvc canister were used at all sites. Baits were deployed up trees, on the ground, and (where Black Rats *Rattus rattus* were an issue) hung by a wire from an appropriate height.



Figure 4 Bait canister deployed approximately at ground level (left), Common Ringtail visits canister (right). "Pimelia Quad"-Field of Mars Reserve, September 2017 2017.



Figure 5 Solar powered cameras with batterybackup were the deployed for up to 4 weeks in one location. Typically cameras were moved after 7-14 days and bait boxes/lures rebaited after 7 days. Camera at Pembroke Park, June 2017.

### Call Playback

Call playback is commonly used as a technique for detecting nocturnal birds (Kavanagh et al. 1995, Wintle et al. 2005, DEC (2004) unpublished) who may respond to vocalisations of their own species within their territories by "calling back".

Call playback was undertaken after spotlighting on 6 occasions. Calls of each species were

broadcast for 5 minutes followed by a ten minute listening period. Calls were broadcast using a 25W megaphone that were effective (clearly audible to the human ear) for approximately 600m. The calls broadcast were of four owl species: the Barking Owl (Ninox connivens), the Eastern Barn Owl (Tyto delicatula), the Masked Owl (Tyto novaehollandiae) and the Sooty Owl (Tyto tenebricosa tenebricosa). We excluded the Powerful Owl (Ninox strenua) and Southern Boobook (Ninox boobook) from this process due to its known occurrence in



the study area(s) and ongoing research by others – further calling is unlikely to reveal new information and risks disturbing resident individuals and pairs.

FAUNA METHODOLOGY | appliedecology

In addition, the "yipping" call of the Sugar glider was played during spotlighting sessions from a handheld speaker attached to a smartphone in habitats where there was some evidence of occupation.

### **Spotlighting Survey**

Spotlighting was undertaken for all terrestrial and arboreal mammals, amphibians and nocturnal birds within the study area. Spotlighting was undertaken using 50- 100 watt hand held spotlights as appropriate which were used to sweep surrounding vegetation in search of eye-shine or animal movements. Time was spent listening for calls at 10 minute intervals for 1 minute. All fauna heard or observed during spotlighting meanders were recorded. Spotlighting was undertaken in all vegetation communities in the study area.

Table 3 Spotlighting survey effort

CORRIDOR	TERRYS CREEK NORTH	TERRYS CREEK SOUTH	FIELD OF MARS RESERVE	BUFFALO CREEK	KITTYS CREEK
NIGHTS	4	4	6	4	4

## Bat ultrasonic (Anabat) call recording



The method requires the recording and identification of high frequency, echolocation calls made by bats, which, except for one or two species, are ultrasonic, that is, inaudible to humans.

The recording equipment consisted of an Anabat II® SD detector and digital flash card recorder, housed within Tupperware box for weather protection two Anabat Express® positioned in a fixed location for multiple nights. Locations were selected during the day to target areas most likely to have higher levels of microbat activity within the reserve rather than placing units on "flyways" for example, over open waterways on the eastern side of Field of Mars Reserve. Units were deployed in open forest and woodland where possible to target species foraging in the reserves rather than travelling

along waterways. In some locations, where the reserves are narrow, some sampling along creek lines was inevitable. Multiple locations were surveyed in larger reserves to ensure adequate sampling for the reserve size. Surveys were conducted in two sessions between 9th April 2017 to the 29<sup>th</sup> of May 2017 and 13<sup>th</sup> of September 23<sup>rd</sup> to November 2017. Microbat call identification is a specialised process. Anabat recordings were transferred

onto computer and sent to Margaret Turton (an expert in this field) for analysis. Identifications are designated as either: definite, probable or possible, following the methodology of Parnaby (1992). Recordings are assessed visually and compared to reference libraries of calls taken in the Sydney basin.




Figure 3. Features of a generic call pulse.

Figure 8 Insect noise as it appears in bat call analysis software

Figure 9 Characteristics of a call used to identify species (Pennay et al 2004).

Some sites were dominated by insect noise (see Figure 8). A unit deployed in an area with high insect activity can record thousands of calls in a night- few of which may be bat calls.

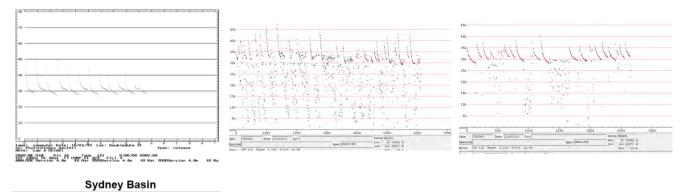


Figure 10 Reference call (left) for Gould's Wattled Bat and raw calls (centre and right) as downloaded from the anabat express units of the same species.

Calls that are considered not clear enough for ID are not identified - this includes very short calls that consist of just a few pulses. For this study, "possible" identifications were eliminated, and the few "probable" identifications were treated as "confident" since, in most cases, the same species was recorded elsewhere in the reserve or in another reserve nearby.

Given the high number of calls recorded at each site, and often on each night, analysis was limited to identification of species present. In reality, the number of calls does not represent the number of bats present as a single bat may make numerous passes in front of the detector. The number of calls may give an indication of the level of microbat activity in the area — more calls can indicate the location is used more frequently by microbats. Call identification to this level can become very expensive, and may not add significantly to the overall project.

Table 4 Anabat sampling effort

NIGHTS	TERRYS CREEK NORTH	TERRYS CREEK SOUTH	FIELD OF MARS RESERVE	BUFFALO CREEK	KITTYS CREEK
Autumn	8	8	15	7	7
Spring	7	7	32	18	8

#### **Diurnal Bird Census**

Bird surveys were both targeted and opportunistic. Systematic surveys designed to capture peak activity (dawn chorus, morning, and late afternoon) at marked quadrats were undertaken on a minimum of two days each season. These surveys were for a fixed period of 20 minutes. The majority of sites do not contain quadrats and 40 minute slow random meanders were undertaken in different habitat types within the corridors to record birds present. A total of 40 minutes were spent at each habitat type or, for large reserves, reserve zone with any birds sighted or heard calling during that period recorded. In reality up to 20 ha contributes to each random meander survey with observers walking towards species sighted or heard to confirm identification and to count the number of individuals present. Individuals were counted exactly or estimated to the nearest "5" to a maximum of 20. For example, a social group of Superb Fairy-wrens can be hard to count exactly so an estimate of numbers to the nearest 5 was made. For abundant species in one location such as Noisy Miners and Sulphur-crested Cockatoos a maximum of "20" was recorded for any given survey despite the likelihood of higher local abundance. Only species flying within the canopy, roosting or foraging were recorded. For example Australian Pelicans or Australian Magpies flying at height over a reserve were not included in the records for that location, although some of the species recorded by Biosphere (2007), for example, White-throated Needletails and Australian Pelicans, were only spotted flying near or above a reserve. Any species observed during other survey activities and during general traverses of the site were also recorded.

Table 5 Diurnal bird census survey effort

	Minutes	TERRYS CREEK NORTH	TERRYS CREEK SOUTH	FIELD OF MARS RESERVE	BUFFALO CREEK	KITTYS CREEK
a u t	# Quadrat survey	40 (2)	120(6)	80(4)	80(4)	100 (5)
u m n	# 40 min random meanders	160(4)	200(5)	320(8)	120(3)	240(6)
s p r	# Quadrat survey	60(3)	120(6)	80(4)	80(4)	40(2)
i n g	# 40 min random meanders	240(6)	480(12)	520(13)	400(10)	480(12)
	Totals	500 min, 15 surveys	920 min, 29 surveys	1000 mins, 30 surveys	680mins, 21 surveys	860 mins, 25 surveys

### **Reptile and Amphibian Searches**

Reptiles and amphibians were surveyed within the study area by timed diurnal searches in suitable areas in addition to ad hoc surveys in areas with rocks, logs, rough-barked tree

species, debris and other material, which provides suitable cover for Reptiles and Amphibians. Likely habitat was searched or observed and any species observed recorded. 20 minute timed searches were also undertaken in all quadrats, twice per season.

Table 6 Reptiles and Amphibians timed searched survey effort

NIGHTS	TERRYS CREEK NORTH	TERRYS CREEK SOUTH	FIELD OF MARS RESERVE	BUFFALO CREEK	KITTYS CREEK
Autumn	2	6	4	4	2
Spring	2	6	4	4	2

### **Nocturnal Frog Searches**

During the evening calling frogs were identified on the basis of their characteristic calls. Spotlighting traverses included wet areas within the study site with the objective to detect calling or active frogs. See spotlighting section for survey effort across the reserves.

### **Hair tubing**

Hair-tubes are a remote sampling technique that can detect mammals by attracting them to an open cylinder containing afood bait held within a closed chamber. Fur from mammals that enter a hair-tube adheres to double-sided tape that is fixed to the inside of the device. Hair samples are then analysed in a laboratory to identify the species.




Figure 12 (right) tape is removed and placed between non-stick paper with reserve and location noted and sent to the laboratory for processing. Cross section of hair samples showing different configuration of cells that are diagnostic for genus / species (Common Brushtail Possum and Bush Rat illustrated)

Hair tubes were deployed in transects of 10 with each tube deployed approximately 40-50 metres apart. 1 tube per transect of 10 was tree-mounted. In large reserves tubes were deployed in each zone of the reserve and every major habitat type sampled.

Table 7 Hairtube sampling - survey effort

NIGHTS	TERRYS CREEK NORTH	TERRYS CREEK SOUTH	FIELD OF MARS RESERVE	BUFFALO CREEK	KITTYS CREEK
Autumn	100	100	200	50	150
Spring	110	130	240	100	150

### **Searches for Evidence**

Scats were collected when encountered during any of the survey activities. Systematic surveys for scats were not undertaken however a targeted survey for swamp wallaby scats was undertaken in Field of Mars Reserve and the Buffalo Creek tributaries when other methods failed to detect this species. Areas below powerful Owl roost trees were surveyed for pellets. Fox and wild dog scats were collected when encountered on walking trails. Scats and pellets were placed in brown paper bags and stored in an airtight container prior to delivery to "Scatsabout" a company specialising in the field of hair and scat analysis. During these walks characteristic signs, tracks, and scats and other indirect evidence of fauna species from all fauna groups were recorded when observed.



Figure 13 Fox scats are easily distinguishable from domestic dog scats in the field. Identifiable elements of the animal's diet are evident such as seeds, beetle carapaces, hairs, feathers and bones. Detailed analysis of scats can determine the genus and often the species of vertebrate prey through hair/fur analysis.

#### **Searches for Invertebrates**

Invertebrates were surveyed in the project quadrats as well as opportunistically. Invertebrate searches were combined with the reptile searches in each quadrat (i.e. two mornings of twenty minutes search effort per season).

Opportunistic searches were also carried out throughout the rest of the reserve comprising dipnetting in creeks, searching undergrowth for spiders, insects and other soft-bodied creatures and using small battery operated night lights for two evenings to collect night-flying and other insects

Table 8 Invertebrate timed searched survey effort

NIGHTS	TERRYS CREEK NORTH	TERRYS CREEK SOUTH	FIELD OF MARS RESERVE	BUFFALO CREEK	KITTYS CREEK
Autumn	2	6	4	4	2
Spring	2	6	4	4	2

### **Searches for Fish**

Spotlighting, dip nets and/or small hand nets were used to survey waterways/water bodies within each study site. Fish and aquatic macroinvertebrates were identified to Order or Family or genus/species for fish. Twenty minutes was spent sampling each tributary/waterway with suitable water levels within each corridor to a maximum of 3 sites per corridor

Table 9 Fish & aquatics timed searched survey effort

20 minute surveys	TERRYS CREEK NORTH	TERRYS CREEK SOUTH	FIELD OF MARS RESERVE	BUFFALO CREEK	KITTYS CREEK
Autumn	1	2	1	2	2
Spring	1	2	1	2	2

### **Research Licensing**

The survey and research of fauna during the 2017-2018 was undertaken under the following licences and approvals in accordance with the Animal Research Act (1991).

Principal: Anne Carey; Associates: Meredith Brainwood, Caroline Forest

Office of Environment and Heritage Scientific Licence SL101080

Department of Primary Industries Animal Research Authority Trim 12/4893 (2)

Department of Primary Industries Director-General's Animal Care and Ethics Committee DG ACEC Trim 12/4893

appliedecology

# 2.1 Key dates and equipment locations

Table 10 Key survey dates

	SPOTLIGHTING	DIURNAL B	IRD CENSUS	HERPS/ INVERTS QUAD SEARCHES	_	ERAS ENT DATES	ANABAT UNITS
TERRYS CREEK CORRIDOR	17.5.17 24.5.17 27.9.17 12.10.17 9.11.17 28.11.17	9.4.17 15.4.17 23.4.17 30.4.17 17.5.17 24.5.17 1.6.17 11.9.17	20.9.17 27.9.17 12.10.17 31.10.17 9.11.17 22.11.17 28.11.17	18.9.17 19.9.17 26.9.17 27.9.17 5.10.17 6.10.17 9.11.17	9.4.17 15.4.17 23.4.17 30.4.17 17.5.17 24.5.17	11.9.17 20.9.17 12.10.17 31.10.17 9.11.17	9.4.17 15.4.17 30.4.17 24.5.17 20.9.17 27.9.17 24.10.17
FIELD OF MARS RESERVE/BUFFALO CREEK CORRIDOR	11.4.17 22.5.17 13.9.17 24.10.17 7.11.17 20.9.17 27.9.17 12.10.17 9.11.17 22.11.17	15.4.17 30.4.17 30.4.17 6.5.17 13.5.17 22.5.17 29.5.17 13.9.17 20.9.17 27.9.17	12.10.17 24.10.17 31.10.2017 31.10.2017 7.11.17 16.11.17 21.11.17 28.11.17	16.11.17 17.11.17	11.4.17 15.4.17 23.4.17 30.4.17 13.5.17 22.5.17 29.5.17	1.6.17 13.9.17 12.10.17 24.10.17 7.11.17 16.11.17	15.4.17 23.4.17 30.4.17 6.5.17 22.5.17 13.9.17 20.9.17 27.9.17 7.11.17
KITTY'S CREEK CORRIDOR	17.5.17 25.5.17 26.9.17 6.10.17 31.10.17	11.4.17 23.4.17 30.4.17 13.5.17 22.5.17 28.5.17 13.9.17 20.9.17	27.9.17 12.10.17 24.10.17 24.10.17 31.10.17 7.11.17 24.11.17		23 30 13 13 27	4.17 4.17 4.17 5.17 9.17 9.17 0.17	23.4.17 13.5.17 13.9.17

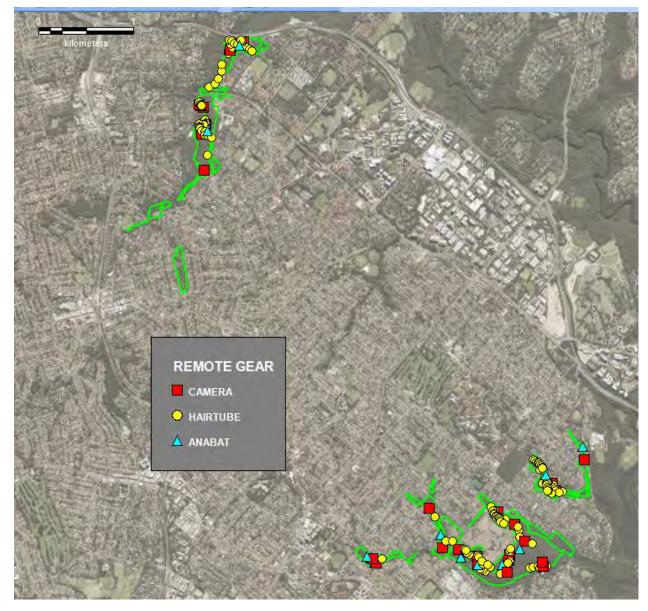


Figure 14 Remote sampling equipment locations

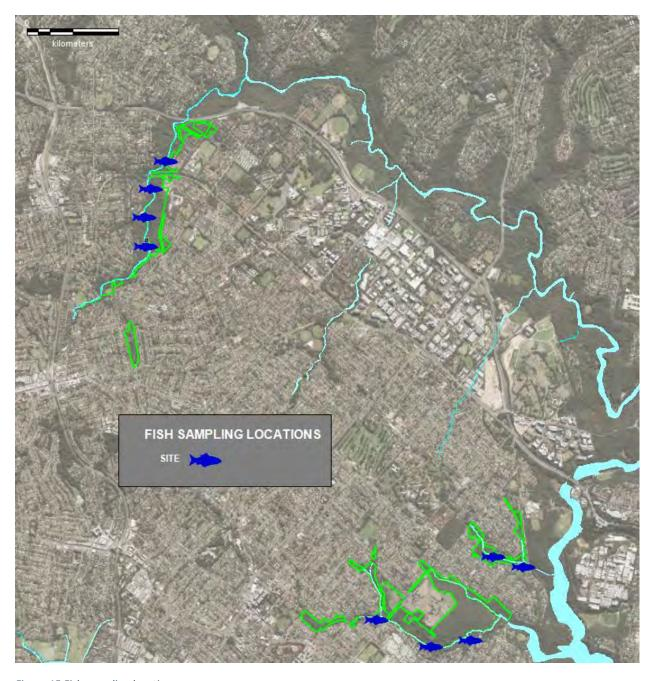


Figure 15 Fish sampling locations

# 3 FLORA METHODOLOGY

The main goal of the methodology was to replicate the one used in 2007 at the same sites by Biosphere (see Biosphere, 2006 and 2007). This comprised:

- 1) A general survey of the plant species in each reserve
- 2) Quadrat based surveys at previously specified locations in each reserve, using a 7 stage Braun-Blanquet technique
- 3) An additional component involved ground truth vegetation mapping for the reserves based on that developed by OEH (2013)

### 3.1 General survey

Biosphere (2007) described the process for general flora surveys as follows:

"Initially, the reserves were explored to compile lists of local native plants and non-local native/exotic plant species and to assess the vegetation communities. A draft report Native Plants of the Ryde District: The Conservation Significance of Ryde's Bushland Plants (Kubiak, 2005) was used as a baseline species list on which to base observation in this study. Native Species Checklists for [Parramatta River – excluded from this study] Terrys Creek, Kittys Creek and Buffalo Creek Catchments and two quadrats from the Field of Mars Reserve are in Appendix 1. This list has been added to as new observations have been made during the survey. A Checklist of exotic and non-local native plants for those catchments was also compiled (Appendix 2). Species nomenclature follows The Flora of NSW (Harden, G (Ed.), 1990-1993)."

We repeated this process using the random meander method described by Cropper (1993). The whole of the site was traversed at regular intervals, and plant species recorded. Particular attention was given to areas with any signs of differences in vegetation, or potential differences, for example, through proximity to water, change in soil characteristics, disturbance, rocky outcrops, steep slopes, etc. The aim was to record as many of the flora species present as possible. These were done for whole reserve corridors, although separate lists were retained for individual reserves within each corridor. Some inaccuracies in flora species lists for each reserve may have arisen from difficulties in identifying the boundary between one bushland reserve and the next in a continuous bushland corridor. These lists of flora species were compared with those recorded by Biosphere in 2007.

### 3.2 Quadrat surveys

The quadrat locations were selected and then established initially in 2007. This process was described as follows (Biosphere, 2007):

"Survey sites were selected in areas of representative vegetation communities in each reserve. For example, Pembroke Park had three identifiable vegetation communities present; one survey site was established in each of these communities in areas where there were minimal external impacts. This meant that the final location in each community was away from paths and roads where possible, contained a relatively high proportion of representative canopy, shrub and ground cover species (and correspondingly fewer invasive or non-representative species) and was unlikely to be significantly disturbed in the foreseeable future."

FLORA METHODOLOGY | appliedecology

The following quadrats were established in 2007, and were resurveyed in 2017 (Table 11).

Table 11 Location and features of the survey quadrats (Biosphere, 2007)

Catchment	Park or	Quadrat Name	Vegetation Community	Area
	Reserve		Represented	(m2)
Terrys	Pembroke	'Pembroke'	Disturbed Western Sandstone	400
Creek			Gully Forest*	
	Pembroke	'Acacia binervia'	Disturbed Western Sandstone Gully	400
			Disturbed Sandstone Ridgetop	
	Pembroke	'Coachwood / Xmas Bush'	vood / Xmas Bush' Woodland* 4	
	Somerset	'Somerset'	Sandstone Ridgetop Woodland	400
Kittys	Douting	Walfa Dand	Wastam Candatana Cully Farest	400
Creek	Portius	Wolfe Road	Western Sandstone Gully Forest	400
Buffalo	Pidding	'Pidding'	Sydney Turpentine-Ironbark Forest	400
Creek			And	
			Western Sandstone Gully Forest	
	Burrows	'Burrows'	Sydney Turpentine-Ironbark Forest	400
Strangers	Field of Mars	'Strangers Creek'	Most likely Shale / Sandstone	400
Creek			Transition Forest (high sandstone	
CIEEK			influence)	
		'Pimelia curviflora'	Turpentine Ironbark Margin Forest	400

The quadrat establishment process was described as follows (Biosphere, 2007):

"Each survey site consisted of a 20 m by 20 m square i.e. 400 square metres quadrat. Survey pegs and string lines were used to mark the boundaries of each quadrat and the location of each corner peg was plotted by GPS (in case they were interfered with or removed)."

Steel star posts measuring 450mm were used to mark each corner so that around 200-250mm was visible above ground, and capped with a yellow post cap for safety, and a waypoint provided for the centre to assist with relocating the quadrat. This waypoint gave an approximate location for the centre (most handheld GPS units are accurate to around 3m), and a search was commenced for a corner post. Once a corner peg had been located, this was used in conjunction with the centre waypoint to orient the rest of the corners. At least one corner peg was located for each quadrat, although often the remaining pegs were missing. There was no quadrat that had all four corner pegs in place.

Survey methodology aimed to replicate the work done previously by Biosphere in 2007 in the same quadrats, and also to be in line with work done as part of the repeat surveys for other reserves in the City of Ryde (ACA 2016, replicating Biosphere 2006).

"Quadrats were placed in areas of highest diversity of local native plants with consideration of the required size of the quadrat and the narrowness of the reserves. In order to assess abundance a Braun-Blanquet scale was used. While this method involves a subjective or qualitative description, it also provides for a quantitative, or measurable documentation for comparison of plant community characteristics, especially species richness. Therefore, an inventory of plant species and approximate species numbers was completed for each quadrat then each species was assigned a Braun-Blanquet Cover Class."

Cover abundance scores (1 to 7) for the Braun-Blanquet Cover Classes were provided in Biosphere (2006, p. 16) and interpreted by ACA in the 2016 survey as follows (Table 12):

Table 12 Braun-Blanquet Cover Classes as provided by Biosphere (2006) and interpreted by ACA (2016)

COVER			
CLASS		BIOSPHERE (2006)	Interpreted in 2016 as
1	Rare	fewindividuals (three or less) and cover <5%	≤ 3 individuals AND <5% cover
2	Uncommon	more than three but not consistently throughout the plot) and cover <5%	>3 individuals AND cover <5%
3	Common	consistent throughout the plot and cover <5%	cover <5% throughout the quadrat
4		Very abundant cover <5% OR cover >5% but <20%	6–19% cover in quadrat
5		Cover >20% but <50%	21% – 49% cover in quadrat
6		Cover >50% but <75%	51% – 74% cover in quadrat
7		Cover >75% but <100%	76% – 99% cover in quadrat

While the Braun-Blanquet scoring system provides a subjective estimate of abundance, it does assign the abundance for each species to a ranked grouping, and this can be used to determine whether observed changes in cover should be considered significant.

### 3.3 Ground truthing vegetation mapping

Native vegetation mapping has been compiled by Office of Environment & Heritage (OEH) through a project that was started by the Sydney Metro Catchment Management Authority, and since updated several times by OEH. The most recent release of a revised dataset occurred in 15/12/2016. This version has been used throughout this report. Over time, ground truthing has contributed to our understanding of the floristic composition of various vegetation communities, and their extant distribution in the Sydney Basin. As a result, there have been changes to the names of communities, the composition of vegetation in communities, and the mapped extent of these communities in bushland reserves in Ryde. This project looked at the current understanding of the distribution of each vegetation community present in the Buffalo Creek, Kittys Creek, Terrys Creek and Strangers Creek (Field of Mars Reserve) reserve corridors, and compared this with observed vegetation on ground for each mapped patch, except where the patch was very small in size.

Several methods for collecting ground truthing data were used, in line with the methodology described by OEH (2016) in *The Native Vegetation of the Sydney Metropolitan Area. Volume 1: Technical Report. Version 3.0*, and those used by ACA in 2016. These were based on the species recorded in a plot of 0.4ha, or within a 20m x 20m quadrat or the equivalent. Quadrat data recorded to assess changes in vegetation over time was included in this second dataset, along with spot quadrat sampling in each of the mapped vegetation communities in each of the reserves. For some vegetation patches in Field of Mars Reserve there was good quadrat survey data from ACA's survey in 2016, and this was used for these patches. In other cases, where the reserve was small and moderately degraded the flora list from random meander searches was used.

Table 13 shows the survey methods used for each mapped vegetation community in each reserve/park in each of the three creek corridors surveyed. For some vegetation patches, if the floristic analysis failed to comply with diagnostic requirements it was retested as the most likely alternative and noted in the "retested". The "surveyed" column identifies whether the quadrat was

surveyed for % cover (NAME OF QUADRAT), spot meander, random meander, or data from 2016 taken from ACA's report (ACA NAME OF QUADRAT). Figure 16 and Figure 17 show the locations of ground truthing survey areas.

Vegetation was ground truthed by Biosphere in 2007 based on mapping that was formalised in 2009 (SMCMA, 2009). This draft mapping was reviewed and updated in 2013 (Sydney Metropolitan Area Native Vegetation Mapping, OEH, 2013). As part of a comprehensive review of native vegetation mapping in NSW, vegetation communities are now referred to as Plant Community Types (PCTs), with an aim for consistency across bioregions, the old CMA boundaries, and the current LLS boundaries. This has brought a new round of name changes with it, and in some cases minor differences in how the communities are described and understood. For the reserves in the current study the description of the current PCT matches previous descriptions for the vegetation communities. Each of the previous names for the relevant communities are provided in the following table to ensure that subsequent studies that repeat these surveys are able to be correctly mapped and tracked against previous iterations.



Table 13 Survey methods used for each mapped vegetation community, with updated nomenclature and conservation status, for each reserve in Kittys, Terrys and Buffalo Creek Creeks

CATCHMENT	RESERVE/PARK	SYDNEY METRO MAP UNIT (OEH, 2013)	EEC?	CODE	SURVEYED	RETESTED
BUFFALO CREEK	Aitchandar Park	Sydney Turpentine-Ironbark Forest	NSW,	S_WSF09	RANDOM	
			Aust		MEANDER	
BUFFALO CREEK	Barton Reserve	Coastal Enriched Sandstone Moist Forest		S_WSF02	RANDOM	
					MEANDER	
BUFFALO CREEK	Barton Reserve	Sydney Turpentine-Ironbark Forest	NSW,	S_WSF09	RANDOM	
			Aust		MEANDER	
BUFFALO CREEK	Burrows Park	Coastal Enriched Sandstone Moist Forest		S_WSF02	SPOT	
					MEANDER	
BUFFALO CREEK	Burrows Park	Sydney Turpentine-Ironbark Forest	NSW,	S_WSF09	BURROWS	
			Aust			
BUFFALO CREEK	Field of Mars Reserve	Coastal Shale Sandstone Forest		S_WSF06	ACA GT QA	
	(cemetery)					
BUFFALO CREEK	Field of Mars Reserve	Coastal Enriched Sandstone Moist Forest		S_WSF02	SPOT	
	(main)	(CESMF east)			MEANDER	
BUFFALO CREEK	Field of Mars Reserve	Coastal Enriched Sandstone Moist Forest		S_WSF02	SPOT	
	(main)				MEANDER	
BUFFALO CREEK	Field of Mars Reserve	Coastal Enriched Sandstone Dry Forest		S_DSF04	ACA	
	(main)	(CESDF centre)			FOM#5	
BUFFALO CREEK	Field of Mars Reserve	Coastal Enriched Sandstone Dry Forest		S_DSF04	ACA GT QC	
	(main)	(CESDF centre)				
BUFFALO CREEK	Field of Mars Reserve	Coastal Enriched Sandstone Dry Forest		S_DSF04	SPOT	
	(main)	(CESDF centre)			MEANDER	
BUFFALO CREEK	Field of Mars Reserve	Coastal Enriched Sandstone Dry Forest		S_DSF04	SPOT	
	(main)	(CESDF east)			MEANDER	
BUFFALO CREEK	Field of Mars Reserve	Coastal Enriched Sandstone Dry Forest		S_DSF04	SPOT	
	(main)	(CESDF west)			MEANDER	
BUFFALO CREEK	Field of Mars Reserve	Coastal Shale Sandstone Forest		S_WSF06	PIMELEA	
	(main)	(CSSF centre)				
BUFFALO CREEK	Field of Mars Reserve	Coastal Shale Sandstone Forest		S_WSF06	STRANGERS	

CATCHMENT	RESERVE/PARK	SYDNEY METRO MAP UNIT (OEH, 2013)	EEC?	CODE	SURVEYED	RETESTED
	(main)	(CSSF north)				
BUFFALO CREEK	Field of Mars Reserve	Coastal Shale Sandstone Forest		S_WSF06	SPOT	
	(main)	(CSSF south)			MEANDER	
BUFFALO CREEK	Field of Mars Reserve	Coastal Shale Sandstone Forest		S_WSF06		
	(main)	(CSSF west)			MEANDER	
BUFFALO CREEK	Field of Mars Reserve	Sydney Turpentine-Ironbark Forest	NSW,	S_WSF09	SPOT	
	(main)	(STIF east)	Aust		MEANDER	
BUFFALO CREEK	Field of Mars Reserve	Sydney Turpentine-Ironbark Forest	NSW,	S_WSF09	ACA GT QD	
	(main)	(STIF west)	Aust			
BUFFALO CREEK	Laurel Park	Coastal Enriched Sandstone Moist Forest		S_WSF02	RANDOM	
					MEANDER	
BUFFALO CREEK	Minga Reserve	Sydney Turpentine-Ironbark Forest	NSW,	S_WSF09	RANDOM	
			Aust		MEANDER	
BUFFALO CREEK	Pidding Park	Coastal Enriched Sandstone Dry Forest		S_DSF04	PIDDING	
BUFFALO CREEK	Tyrell Park	Sydney Turpentine-Ironbark Forest	NSW,	S_WSF09	SPOT	
			Aust		MEANDER	
KITTYS CREEK	Kittys Creek Reserve	Coastal Enriched Sandstone Dry Forest		S_DSF04	RANDOM	
					MEANDER	
KITTYS CREEK	Kittys Creek Reserve	Coastal Sandstone Gully Forest		S_DSF09	RANDOM	
					MEANDER	
KITTYS CREEK	Martin Reserve	Coastal Enriched Sandstone Dry Forest		S_DSF04	RANDOM	
					MEANDER	
KITTYS CREEK	Portius Park	Coastal Enriched Sandstone Dry Forest		S_DSF04	SPOT	
					MEANDER	
KITTYS CREEK	Portius Park	Coastal Enriched Sandstone Dry Forest		S_DSF04	SPOT	
					MEANDER	
KITTYS CREEK	Portius Park	Coastal Sandstone Gallery Rainforest		S_RF02	SPOT	
					MEANDER	
KITTYS CREEK	Portius Park	Coastal Sandstone Gully Forest		S_DSF09	WOLFE RD	

CATCHMENT	RESERVE/PARK	SYDNEY METRO MAP UNIT (OEH, 2013)	EEC?	CODE	SURVEYED	RETESTED
KITTYS CREEK	Pryor Park	Sydney Turpentine-Ironbark Forest	NSW,	S_WSF09	RANDOM	
			Aust		MEANDER	
TERRYS CREEK	Forrester Park	Sydney Turpentine-Ironbark Forest	NSW,	S_WSF09	RANDOM	
			Aust		MEANDER	
TERRYS CREEK	Forsyth Park	Coastal Enriched Sandstone Dry Forest		S_DSF04	RANDOM	
					MEANDER	
TERRYS CREEK	Ivanhoe Reserve	Coastal Sandstone Gully Forest		S_DSF09	RANDOM	
					MEANDER	
TERRYS CREEK	Ivanhoe Reserve	Coastal Enriched Sandstone Dry Forest		S_DSF04		RANDOM
						MEANDER
TERRYS CREEK	Jim Walsh Park	Blue Gum High Forest	NSW,	S_WSF01	RANDOM	
			Aust		MEANDER	
TERRYS CREEK	Lucknow Park	Coastal Enriched Sandstone Dry Forest		S_DSF04	LUCKNOW	
TERRYS CREEK	Lucknow Park	Coastal Sandstone Gallery Rainforest		S_RF02	SPOT	
					MEANDER	
TERRYS CREEK	Lucknow Park	Coastal Sandstone Gully Forest		S_DSF09	SPOT	
					MEANDER	
TERRYS CREEK	Pembroke Park	Coastal Enriched Sandstone Dry Forest		S_DSF04	SPOT	
					MEANDER	
TERRYS CREEK	Pembroke Park	Coastal Enriched Sandstone Dry Forest		S_DSF04	PEM-S	
TERRYS CREEK	Pembroke Park	Coastal Sandstone Gully Forest		S_DSF09	PEM-N	
TERRYS CREEK	Pembroke Park	Coastal Sandstone Gallery Rainforest		S_RF02		PEM-N
TERRYS CREEK	Pembroke Park	Coastal Sandstone Gully Forest		S_DSF09	PEM-TC	
TERRYS CREEK	Pembroke Park	Coastal Sandstone Gallery Rainforest		S_RF02		PEM-TC
IERKIS CREEK	r elliploke raik	Coastal Saliustone Gallery Italinorest		3_1\102		I LIVI-IC

33 FLORA METHODOLOGY |

CATCHMENT	RESERVE/PARK	SYDNEY METRO MAP UNIT (OEH, 2013)	EEC?	CODE	SURVEYED	RETESTED
TERRYS CREEK	Pembroke Park	Coastal Sandstone Gully Forest		S_DSF09	SPOT	
					MEANDER	
TERRYS CREEK	Somerset Park	Coastal Sandstone Gully Forest		S_DSF09	SPOT	
					MEANDER	
TERRYS CREEK	Somerset Park	Hornsby Enriched Sandstone Exposed Woodland		S_DSF10	SPOT	
					MEANDER	
TERRYS CREEK	Yarramar Reserve	Blue Gum High Forest	NSW,	S_WSF01	RANDOM	
			Aust		MEANDER	



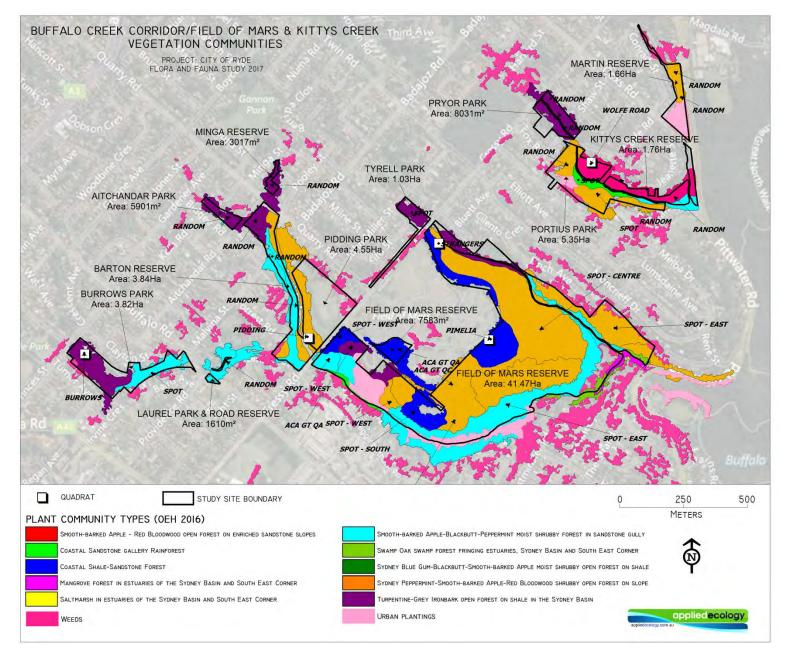


Figure 16 Locations of ground truthing survey areas and quadrats for Kittys Creek, Buffalo Creek Creek and Field of Mars Reserve

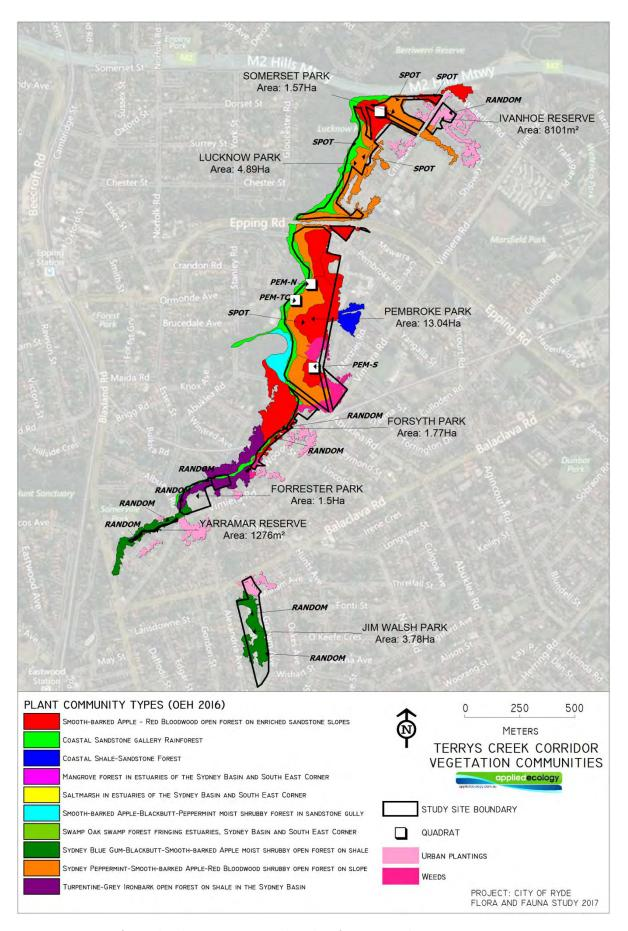


Figure 17 Locations of ground truthing survey areas and quadrats for Terrys Creek reserves

#### 3.4 General reserve-based flora surveys

A flora species inventory was compiled for each of the reserves in each of the catchment corridors. This was completed using a random meander methodology described by Cropper (1993), and widely used for determining species richness in a given area of bushland. The bushland patch/reserve/park is traversed using a meandering path, recording every species on the way. Particular effort is made to ensure that all species present are recorded by giving attention to each area with different, or potentially different, vegetation. Rock outcrops, overhangs, gullies, slopes with different aspects, creeks, under trees and shrubs, logs, etc, etc are all targeted during the random meander. The meander continues, remembering to look up and down as well as to each side, until the surveyor feels that they have recorded everything present. This inevitably will not happen as some plants are seasonally difficult to locate, such as orchids, very small and easily missed behind the proverbial blade of grass, or unable to have identification confirmed without the presence of flowers and/or fruit. However, the end result is usually a very good representation of the floristic diversity present on the site, for a comparatively small effort.




Figure 18 Identifying and recording data during a random meander search

# 3.5 Targeted searches for threatened species

Several threatened species have been recorded previously in several of the reserves, including *Melaleuca deanei* in Somerset Park at the lower end of Terrys Creek, and *Pimelea curviflora* var *curviflora* and *Epacris purpurascens* var *purpurascens* in Field of Mars Reserve.

Locations of previous records for each of these species from 2007 surveys were submitted to BioNET, the Wildlife Atlas of NSW managed by OEH. These were accessed and used as a guide for targeted threatened species surveys. As well, each of the threatened species profiles was interrogated for information about key identifying characteristics, particularly flowering times when the plants will be most visible and most easily identified. This information is presented below.



Figure 19 Powerful Owl Fledgling/Juvenile - Buffalo Creek Field of Mars Reserve, November 2017

# 4.1FAUNA

#### See Appendix A for detailed project species list.

114 vertebrate species were detected during the survey including:

- 5 threatened species
- 2 species listed under the Bonn convention
- 10 exotic species

72 species of bird, 22 mammals, 4 amphibians, 12 reptiles, 4 fish were recorded.

Species richness for each corridor varied considerably but was correlated to the patch size, current disturbance regime, vegetation/habitat types and location in the landscape (connectivity). Further analysis of the results can be found in chapter 5 of this report.

Most species were directly observed (most birds, most mammals and all reptiles) or heard (owls, frogs) or a combination of both. This did vary from corridor to corridor. One arboreal species, the Sugar Glider, was only detected by remote techniques. All microbats were detected by anabat. A total of 9 species of microbats were identified. Of these, 3 species are listed as Vulnerable under the NSW Threatened Species Conservation Act 1995. One genus of microbats cannot be identified to species using echolocation calls, and has been assumed to be a single species. Further discussion on threatened microbat species can be found in Section 7.1

Scat & hair analysis provided the best understanding of the distribution of terrestrial mammal species while arboreal mammals were spotlighted or heard or captured by remote cameras or a combination of these techniques. A detailed analysis of indirect evidence (scat, hair, pellet analysis) is provided in Chapter 4.5 of this report.


One component of this project was to build upon baseline data collected in 2006 and 2007 by Biosphere Environmental Consultants Pty Limited (BEC) and subsequent surveys by Clements (2016) in the Field of Mars Reserve. This project repeats surveys, albeit using slightly different techniques, equipment and effort. It is worth noting that while final species richness numbers are interesting they are influenced, in this study, by differences in data collection and do not necessarily reflect the quality of habitat available or the number of species utilizing a given bushland corridor. BEC included species such as White-throated Needletails and Australian Pelicans in species lists for various corridors and while these species would have been sighted flying overhead by an observer in the corridor these species cannot be considered part of the extant fauna of the reserves. Increases in mammalian species richness can be linked to increased effort to detect microbat species. Between surveys there was a considerable turnover in bird species. Detailed analysis of species turnover is provided in section 5.2 of this report. Of importance is a turnover in species that could be considered sedentary as the presence and absence of migratory species is linked to factors outside the Sydney Basin including prevailing and general weather conditions and seasonal flowering events. For example typical summer migrants including Black-faced Monarchs and Rufous fantails were late

arriving, if at all, during this survey period whilst they were commonly observed in the area the previous year (see ebird records, personal observations). It is noted that several species, some largely sedentary or seasonal residents, that were widely recorded by BEC in 2006-07 were not detected in reserves during the 2017 surveys. These species are uncommon in the urban areas of Sydney in 2017. These species include the Dusky Woodswallow (at Kittys Creek), Jacky Winter (all corridors), Crested Shrike-tits (Terrys Creek), and Grey Shrike-thrushes (Buffalo Creek and Terrys Creek). It is important to note that most bird species, even sedentary species, will move in response to resource availability.

Summary findings are as follows for each bushland corridor:

#### **Kittys Creek Corridor**

Kittys Creek corridor is a narrow set of reserves along Kittys Creek in East Ryde. It contains bush of varying quality from relatively good bush in places to weed thickets in other areas. Both these provide habitat for some surprising species and in a relatively small area are probably equally as important. Weed thickets provide areas of diurnal refuge for Swamp Wallabies and provide deep shade for birds which is necessary during hot weather and for Powerful Owls for roosting to avoid mobbing and constant harassment by other birds during the day. Weedy areas also provide food resources (particularly privet species) for the frugivores observed in the corridor. Areas of good bush contain mature trees that are hollow bearing- particularly in Portius Park and the northern portion of Pryor Park. It is important to note the close proximity of Lane Cove National Park to this corridor – a proximity that allows for movement of species into the corridor if suitable habitat/resources are avaialble.








Figure 21 (left) Mature figs in Portius Park provide resources for frugivores and are a favourite with Grey-headed Flying-foxes.(centre) The mix of mature trees and dense weeds provides several niche habitats but made surveying difficult. (right) Kittys Creek did not have base flow for parts of the survey but surface water was always available in deeper pools.

Table 14 Species richness by class

CLASS	2007	2017
BIRDS	47	36
REPTILES	7	6
FROGS	3	4
MAMMALS	7	17
TOTAL	64	63



Figure 22 (left) Eastern Water Dragons were very common throughout the corridor and (right) Swamp Wallabies were detected in Portius Park and Martin Park.

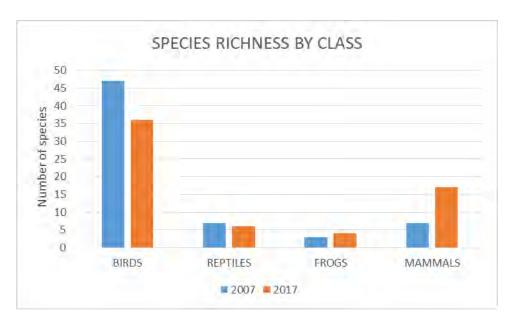


Figure 23 Species richness by class

Noisy miners are the dominant bird species in the corridor and they were observed aggressively chasing and mobbing other species during this survey. Species that are not routinely harassed by Noisy Miners were common in the corridor including parrots, Eastern Whipbirds and Pied Currawongs. The latter species attracts Channel-billed Cuckoos and these large cuckoos, whilst under constant attack in spring, were frequently observed in the corridor.



Figure 24 Noisy Miner at Portius Park



Figure 25 (left) A Crimson Rosella bathing Kittys Creek, (centre) the only Rufous fantail observed during surveys was located in Portius Park, (right) Australian King Parrots were regularly observed in the corridor suggesting the presence of resident pairs.



Figure 26 Large species were very common in the corridor including Channel-billed Cuckoos (left) and Australian Brushturkeys (right) – here a male tends his mound in Martin Reserve.

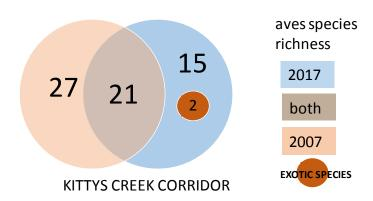
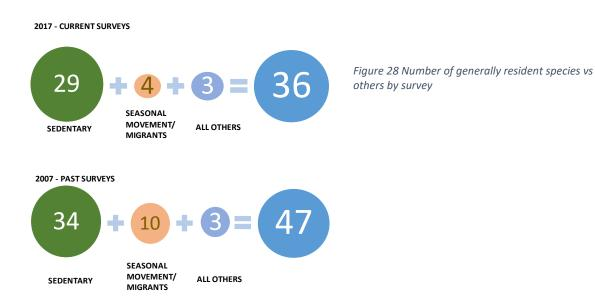


Figure 27 Bird species turnover- Kittys Creek

Key seasonal movers and migrants absent from Kittys Creek in 2017 that were present in 2007 included Black-faced Monarchs, White-plumed Honeyeaters, Fan-tailed Cuckoos, New Holland Honeyeaters and Yellow-faced Honeyeater.

Species gained includes the Australian Brush-turkey, Eastern Yellow Robin, Powerful Owl, Eastern Whipbird, Masked Lapwing, White-browed Scrubwren, Brown Gerygone and the Satin Bowerbird.



#### **Terrys Creek Corridor**

Terrys Creek corridor consists of reserves on the eastern side of Terrys Creek (which forms the western boundary of the LGA) and is bound by the M2 motorway in the north. A similar area is managed by the City of Parramatta on the western side of the creek and the corridor, in reality, consists of over 40ha of continuous bushland south of the M2. There is good connectivity through to the Lane Cove National Park via an underpass at the M2. Much of the corridor consists of good bush abutting the riparian corridor. The riparian zone is dominated by large privet trees that offer refugia and cool, deep shade to bird species in the corridor. The relatively large area combined with connectivity has allowed the establishment and/or persistence of species absent in smaller, disjunct reserves in the area. Fauna "highlights" include apparently comparatively abundant (and breeding) populations of Swamp Wallabies and Long-nosed Bandicoots, high bushland bird diversity and several established pairs of Powerful Owls.




Figure 29 M2 underpass at Terrys Creek

Table 15 Species richness by class for all of corridor

CLASS	2007	2017
BIRDS	63	53
REPTILES	11	9
FROGS	5	4
MAMMALS	13	19
TOTAL	92	87

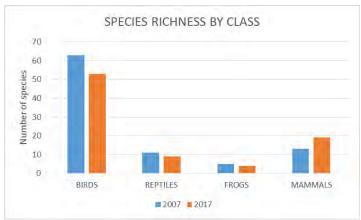


Figure 30 species richness by class



Figure 31 Deep shade in Lucknow Park



Figure 32 Good bush in Pembroke Park

The corridor was split into two reserve groupings to assist in analysis. All reserves above Epping Road including Lucknow Park, Somerset Reserve and Ivanhoe Reserve are grouped together as "Terrys Creek North". The Reserves south of Epping Road in the upper Creek Catchment are grouped together as "Terrys Creek South".



Table 16 Epping Road is a pinch point in the corridor with fauna movements possible under the bridge. Improvements can be made in this location to encourage safe passage through this area.

Table 17 Terrys Creek North - Species richness by Class

Table 18 Terrys Creek South- Species richness by Class

CLASS	2007	2017
BIRDS	49	41
REPTILES	6	8
FROGS	3	4
MAMMALS	12	17
TOTAL	70	70

CLASS	2007	2017
BIRDS	55	48
REPTILES	11	7
FROGS	5	4
MAMMALS	11	16
TOTAL	82	75



Figure 33 Abundant smaller "bush" birds are a feature of the Birds in the corridor. Black-faced Monarch (left), White-throated Treecreeper (centre), Eastern Spinebill (right)

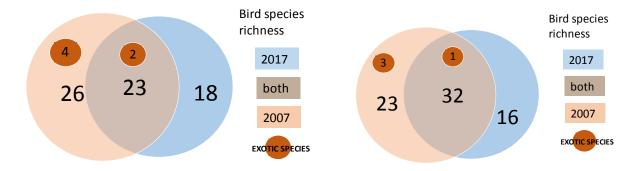


Figure 34 Terrys Creek North- Bird species turnover

Figure 35 Terrys Creek South- Bird species turnover

Key seasonal movers and migrants absent from Terrys Creek in 2017 that were present in 2007 included Rufous fantails, White-plumed Honeyeaters, Fan-tailed Cuckoos, New Holland Honeyeaters and nocturbal birds including Southern Boobooks and Australian Night-jars and more sedentary species including Golden-headed Cisticolas and Grey Butcherbirds.

Species gained includes the Australian Brush-turkey, Superb Lyrebird, Eastern Rosella, White-browed Scrubwren, Satin Bowerbird and the White-throated Treecreeper.



Figure 36 Number of generally resident species vs others by survey

FAUNA SURVEY RESULTS |

#### **Buffalo Creek and Field of Mars Reserve**

Two Buffalo Creek tributaries flow in a easterly direction though two vegetated corridors upstream of their confluence in Barton Park just west of Pidding Road. Both tributaries are named Buffalo Creek. From the confluence Buffalo Creek passes under Pidding Road into the Field of Mars Reserve. Within these two minor corridors the further the reserves are from the confluence the more depauperate they become in terms of fauna. Burrows Park and Minga Reserve form the terminus of the two corridors and both are dominated by aggressive Bird species- Noisy Miners and Rainbow Lorikeets. Barton Park, by comparison, has better diversity and contains some quite magnificent old hollow bearing trees, and a variety of other niche habitats.



Figure 37 Mature, hollow bearing trees in Barton Park.

Field of Mars Reserve is an interesting reserve for fauna. The dry woodland in the northern and eastern portions of the reserve is all good bush but the highest faunal diversity is found on the south side of the reserve between Wellington Road and Buffalo Creek. This area is somewhat wetter, weedier, sheltered and habitat niches more complex. A degraded area planted out with early flowering shrub species just south of Wellington Road is a hotspot for nectivore activity in spring. Buffalo Creek to the east, where it becomes more estuarine in nature supports a different suite of bird species.



Figure 38 A lack of hollows was noted over the eastern and northern section of Field of Mars Reserve and mammal species observed in quite vulnerable positions during the day

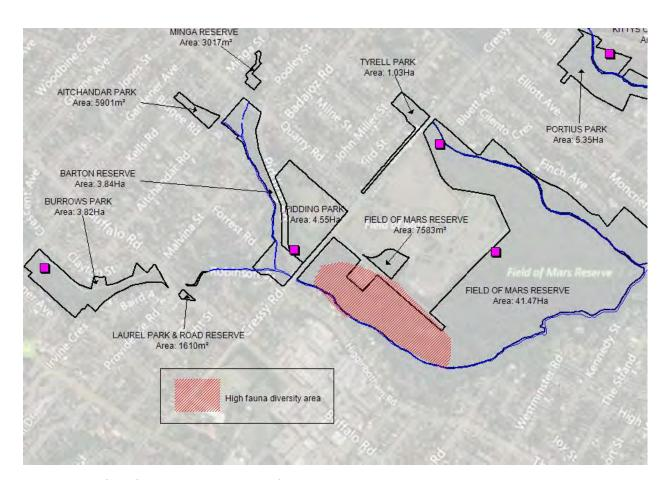


Figure 39 Area of high faunal diversity within Field of Mars Reserve

Faunal "highlights" for this reserve are the thriving Long-nosed Bandicoot population, diversity of microbat species including threatened species, resident breeding pairs of Powerful Owls and Brown Goshawks and a rich variety of small sedentary and migratory birds.

Table 19 Buffalo Creek tributaries - Species richness by Class Class

Table 20 Field of Mars Reserve- Species richness by

CLASS	2007	2017
BIRDS	42	47
REPTILES	5	6
FROGS	3	4
MAMMALS	8	13
TOTAL	58	70

CLASS	2006	2016	2017
BIRDS	43	61	63
REPTILES	10	10	9
FROGS	4	4	4
MAMMALS	15	15	17
TOTAL	72	90	93



Figure 40 (left) Resident Powerful owl, (centre) Brown Goshawk+ nestling, (right) Scarlet Honeyeater all photographed within the identified hotspot depicted in Figure 39.



Figure 41 Species richness by Class- Buffalo Creek

Figure 42 Species richness by Class-Field of Mars Reserve

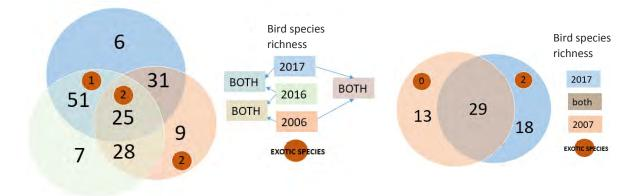


Figure 43 Field of Mars Reserve- Bird species turnover

Figure 44 Buffalo Creek - Bird species turnover

Not surprising, in the Field of Mars Reserve, the surveys conducted in 2016 and 2017 had 51 species in common compared to the survey conducted in 2006 with 28 and 31 species in common respectively. Species not detected in Field of Mars Reserve in 2016 & 2017 that were present in 2006 include the Jacky winter, Nankeen night-heron and Rufous Whistler. Numerous species have been gained that would be considered very common within the reserve including the Brown Gerygone, Brown Thornbill, Golden Whistler, Leaden Flycatcher, Eastern Koel, White-cheeked Honeyeater, Yellow-faced Honeyeater and White-throated Treecreepers.

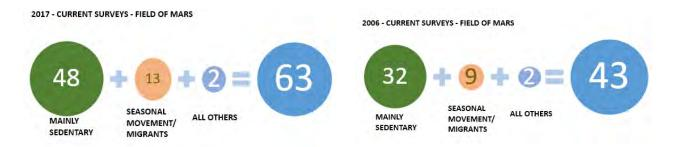


Figure 45 Number of generally resident species vs others by survey – Field of Mars Reserve

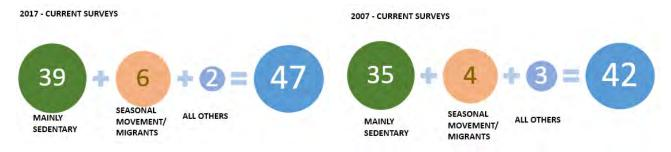


Figure 46 Number of generally resident species vs others by survey – Buffalo Creek

# The following section contains species profiles for fauna detected during the 2017 survey period.

Species profile information is drawn predominantly from "Birds in Backyards" profiles, <a href="http://www.birdsinbackyards.net">http://www.birdsinbackyards.net</a> with additional information from Morecombe, M. 2009. Field Guide to Australian Birds. Steve Parish Publishing, Archerfield, Qld and Menkhorst et al. (2017) The Australian Bird Guide, CSIRO Publishing.

Nomenclature used is consistent with that used in Menkhorst et al. (2017) The Australian Bird Guide, CSIRO Publishing. There are minor differences between this nomenclature and that used by the IOC at the time of development of this report.

#### 4.2 BIRDS

#### 4.2.1 LARGE GROUND DWELLERS

#### Australian Brush-turkey



# Alectura lathami

Status: Abundant		FoM	Terrys Ck	Kittys Ck	
Sedentary	2006-07 RESULTS	×	×	×	
Guild: ground omnivore	2016 RESULTS (FoM only)	$\overline{\checkmark}$			
Size: 60 cm to 75 cm	2017 RESULTS	$\overline{\checkmark}$	$\overline{\checkmark}$	$\checkmark$	
Average weight: 2 274g					
Clutch Size: 50 eggs (from several females)					
Incubation: 49 days					

**Feeding:** insects, seeds and fallen fruits, which are exposed by raking the leaf litter or breaking open rotten logs with their large feet. The majority of food is obtained from the ground, with birds occasionally observed feeding on ripening fruits among tree branches.

**Breeding:** Eggs are incubated in a large mound of organic matter. The male maintains a constant temperature of 33 - 38°C by digging holes in the mound and inserting his bill to check the heat, then adding and removing vegetable matter as required. After hatching, the chicks burrow out of the mound, at which point they are left to fend for themselves. These hatchlings are fully feathered and are able to walk and fend for themselves immediately.

## Superb Lyrebird





Status: rare		FoM/BT	Terrys Ck	Kittys Ck
Sedentary	2006-07 RESULTS	×	×	×
Guild: Sedentary/ dispersive	2016 RESULTS (FoM only)	×		
Size:80-100cm	2017 RESULTS	×	$\overline{\checkmark}$	×

**Feeding**: feeds on insects, spiders, worms and, occasionally, seeds. It finds food by scratching with its feet through the leaf-litter.

**Breeding:** The male secures a territory, attracting potential mates by singing and dancing on one of several mounds within it, while throwing the tail forward over the body and shaking it in display. The male will mate with several females. The female alone builds the nest, incubates the eggs and cares for the young.

Rare within the LGA. Occurs in the Lane Cove National Park and is rare visitor south to the Terrys Creek corridor south of the M2 (Photo: Applied Ecology 2016)

#### 4.2.2 BIRDS OF THE EDGE

Some species of birds have been able to adapt to, and ultimately exploit, changes made to the natural environment by urbanisation such as the Noisy Miner. Other species, such as the Welcome Swallow, often hawk over open space and water bodies near suitable roosting habitat. The species in this section were observed in the bushland corridors but primarily on the edges or in open space within the corridors. Many people will readily identify these species from their backyards, urban parks and sportsfields.

#### Australian White Ibis

#### Threskiornis molucca



Status: Locally common, restricted	2006-07 RESULTS	FoM	Terrys Ck	Kittys Ck
Sedentary and/seasonally dispersive		$\overline{\checkmark}$	$\checkmark$	$\checkmark$
Guild: insectivore/carnivore	2016 RESULTS (FoM only)	$\overline{\checkmark}$		
Size: 69 cm to 76 cm	2017 RESULTS	×	$\checkmark$	$\checkmark$

Feeding: The Australian White Ibis' range of food includes terrestrial and aquatic invertebrates and human scraps.

Breeding: Australian White Ibis nest in large colonies, often with the Straw-necked Ibis, T. spinicollis. Young are born naked and helpless. One or two broods may be reared in a year.

An Aust. White Ibis foraging at Burrows park, Ryde (photos: Applied Ecology 2017)

## Australian Magpie Cracticus tibicen



Status: Common, Widespread	2006-07 RESULTS	FoM	Terrys Ck	Kittys Ck
Sedentary		$\overline{\checkmark}$	$\overline{\checkmark}$	$\overline{\checkmark}$
Guild: ground insectivore /carnivore	2016 RESULTS (FoM only)	$\overline{\checkmark}$		
Lifespan: 25 years	2017 RESULTS	$\overline{\checkmark}$	$\overline{\checkmark}$	$\checkmark$
Mass: 220 – 350 g (Adult)	Clutch size: Female: 2 -	5 (Adult)		

Feeding: Walks along the ground searching for insects and their larvae Breeding: The nest is a platform of sticks and twigs (occasionally wire), with a small interior bowl lined with grass and hair. The nest is constructed in the outer branches of a tree, up to 15 m above the ground

Adult male Australian Magpie at Field of Mars, Ryde (Photo: AE 2017)

#### Australian Raven Corvus coronoides



Status: Common, Widespread		FoM	Terrys Ck	Kittys Ck
Sedentary	2006-07 RESULTS	$\checkmark$	×	×
Guild: Carnivore	2016 RESULTS (FoM only)	$\checkmark$		
Size: 46–53 cm	2017 RESULTS	$\checkmark$	$\checkmark$	$\overline{\checkmark}$
_				

Lifespan: 22 years

Feeding: The Australian Raven is mainly carnivorous - diet may include grains, fruits, insects, small animals, eggs, refuse and carrion.

Breeding: construct a large untidy nest, normally consisting of bowl or platform of sticks, lined with grasses, bark and feathers. Both sexes construct the nest and feed the young. The incubation of the eggs is performed solely by the female, and only one brood is raised in a year.

Adult Australian Raven at Field of Mars, Ryde (Photo: AE 2017)

#### Channel-billed Cuckoo

# Scythrops novaehollandiae



Status: Common		FoM	Terrys Ck	Kittys Ck	Channel-billed Cuckoos were
Migratory	2006-07 RESULTS	$\overline{\checkmark}$	$\overline{\checkmark}$	$\overline{\checkmark}$	commonly heard and observed
Guild: Arboreal frugivore	2016 RESULTS (FoM only)	$\overline{\checkmark}$			during the survey- (left) at Kittys Creek, (right) a pair at Pidding
Size: 58–66 cm	2017 RESULTS	$\overline{\checkmark}$	$\overline{\checkmark}$	$\overline{\checkmark}$	Park (photo: Applied Ecology 2017)

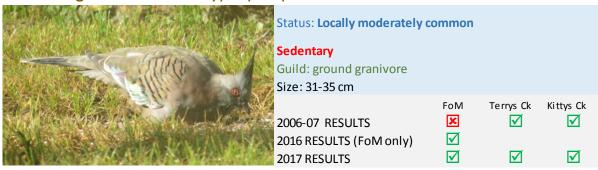
World's largest cuckoo. Large, grey cuckoo, down-curved bill with long barred tail. The feet and legs are black, and the eye is surrounded by prominent red skin. Juvenile's bill is dirty pink in colour, and the skin around the eye is not red.

**Feeding:** The favoured foods of the Channel-billed Cuckoo are native figs and native fruits, though some seeds, insects and even baby birds are also taken.

**Breeding:** The Channel-billed Cuckoo lays its eggs in the nests of the Australian Magpie, Gymnorhina tibicen, the Pied Currawong, Strepera graculina and members of the crow family (Corvidae)

#### **Crested Pigeon**

# Ocyphaps lophotes



A Crested Pigeon utilising open space adjoining houses at Portius Park on Kittys Creek (photo: Applied Ecology 2017)

Feeding: diet consists mostly of native seeds, as well as those of introduced crops and weeds. Some leaves and insects are also eaten

Breeding: Builds a delicate nest of twigs, placed in a tree or dense bush. Both sexes share the incubation of the eggs, and both care for the young.

# Eastern Koel Eudynamys orientalis



Status: Locally common		FoM	Terrys Ck	Kittys Ck
Migratory	2006-07 RESULTS	×	$\checkmark$	$\checkmark$
Guild: Arboreal frugivore	2016 RESULTS (FoM only)	$\checkmark$		
Size: 40-46 cm	2017 RESULTS	$\checkmark$	$\overline{\checkmark}$	$\overline{\checkmark}$

Male Eastern Koel glossy black plumage, tinged with blue and green, and striking red eye. The female has glossed brown upperparts, heavily spotted with white, and a black crown. The underparts are generally buff-cream with numerous fine black bars. Young birds resemble the adult female, but have considerably more buff and a dark eye.

Feeding: Food consists of fruits, especially figs, taken directly from the tree.

Breeding: brood parasite, that is, it lays its eggs in the nests of other bird species. Common hosts are the Red Wattlebird, Anthochaera carnunculata, friarbirds, the Magpie-lark, Grallina cyanoleuca, and figbirds. A single egg is laid in the host's nest and once hatched the chick forces the other eggs and hatchlings out of the nest.

Male Eastern Koel (Photo: AE 2017)

# Grey Butcherbird Cracticus torquatus



Status: Locally, moderately common		FoM	Terrys Ck	Kittys Ck
Sedentary	2006-07 RESULTS	$\overline{\checkmark}$	$\checkmark$	$\checkmark$
Guild: ground insectivore/carnivore	2016 RESULTS (FoM only)	$\checkmark$		
Size: 25-30cm	2017 RESULTS	$\overline{\checkmark}$	×	×

**Feeding**: Aggressive predators. They prey on small animals, including birds, lizards and insects, as well as some fruits and seeds. Uneaten food may be stored in the fork or a branch or impaled.

**Breeding:** Nest is bowl-shaped, normally located within 10 m of the ground. The eggs are incubated by the female and the young birds are fed by both parents. Young remain in the breeding territory and help the parents raise the young of the following season.

Grey Butcherbird (photo: Applied Ecology 2017)

#### Magpie-lark Grallina cyanoleuca



Magpie-larks were commonly observed around edges of reserves, flushing off the ground for refuge in trees in the reserves- seen here at Pidding Park, Ryde ( Photo: Applied Ecology 2017)

Status: Widespread, common		FoM	Terrys Ck	Kittys Ck
Sedentary/seasonal migrant	2006-07 RESULTS	$\overline{\checkmark}$	$\checkmark$	$\checkmark$
Guild: ground insectivore	2016 RESULTS (FoM only)	$\checkmark$		
Size: 26-30 cm	2017 RESULTS	$\overline{\checkmark}$	$\overline{\checkmark}$	$\checkmark$

**Feeding**: Usually seen slowly searching on the ground for a variety of insects and their larvae, as well as earthworms and freshwater invertebrates.

**Breeding**: Builds an unusual mud nest and generally breed from August to December. aggressively defend their nest and territory, which may occupy up to 10 ha. Both parents share the incubation duties and care for the young.

# Masked Lapwing Vanellus miles



A Masked Lapwing utilising open space at Pryor Park on Kittys Creek (photo: Applied Ecology 2017)

Status: Uncommon		FoM/BT	Terrys Ck	Kittys Ck
Sedentary	2006-07 RESULTS	$\checkmark$	$\overline{\checkmark}$	$\checkmark$
Guild: ground insectivore	2016 RESULTS (FoM only)	×		
Size:35-39 cm	2017 RESULTS	$\overline{\checkmark}$	×	$\overline{\checkmark}$

Feeding: feed on insects and their larvae, and earthworms. Most food is obtained from just below the surface of the ground, but some may also be taken above the surface.

Breeding: Both sexes share the building of the nest, which is a simple scrape in the ground away from ground cover. This nest is often placed in inappropriate locations, such as school playing fields or the roofs of buildings. Both sexes also incubate the eggs and care for the young birds. The young birds are born with a full covering of down and are able to leave the nest and feed themselves a few hours after hatching. The Masked Lapwing is notorious for its defence of its nesting site.

#### **Pied Currawong**

# Strepera graculina



Female Pied Currawong on nest this spring (photos: Applied Ecology 2017)

Status: Widespread, common Sedentary/seasonal migrant

Guild: Omnivore
Size: 42-50cm

Feeding: takes a variety of foods including small lizards, insects, caterpillars and berries. May also take a large number of small and young birds, especially around urban areas where suitable cover is scarce. Birds will occasionally hunt as a group. Prey may be stored in a 'larder' (hung on a hook or in a tree fork or crevice).

Breeding: nesting material is gathered by both sexes, female incubates the eggs whilst fed by male. Male supplies food to female to feed chicks after hatching.

2006-07 RESULTS F	oM/BT	Terrys Ck	Kittys Ck
	$\checkmark$	$\checkmark$	$\checkmark$
2016 RESULTS (FoM only)	$\overline{\checkmark}$		
2017 RESULTS	$\overline{\checkmark}$	$\overline{\checkmark}$	$\overline{\checkmark}$

#### Noisy Miner Manorina melanocephala



Noisy miner at Pottius Park (Photo: Applied Ecology 2017)

	FoM/BT	Terrys Ck	Kittys Ck
2006-07 RESULTS	$\overline{\checkmark}$	$\overline{\checkmark}$	$\checkmark$
2016 RESULTS (FoM only)	$\overline{\checkmark}$		
2017 RESULTS	$\overline{\checkmark}$	$\overline{\checkmark}$	$\overline{\checkmark}$

Status: **Abundant** 

Sedentary

Guild: nectarivore/insectivore

Size: 25-28 cm

Mostly grey body and black crown and cheeks. The bill is yellow, as are the legs and the naked skin behind the eye.

Feeding: feeds on nectar, fruits and insects. Very occasionally they will eat small reptiles and amphibians. Food is either taken from trees or on the ground. In keeping with its highly social nature, the Noisy Miner usually feeds in large groups.

Breeding: Noisy Miners breed in small to large colonies and several broods may be reared during a single season. The female constructs the nest and incubates the eggs alone, but both sexes will care for and feed the young birds. Additional 'helpers' usually also feed the young. Interestingly, these helpers are almost always male birds.

## Welcome Swallow Hirundo neoxena



Welcome swallow were commonly observed over open space (Photo: Applied Ecology 2014)

Size · 25-28 cm

Metallic blue-black above, light grey below on the breast and belly, and rust on the forehead, throat and upper breast. It has a long forked tail, with a row of white spots on the individual feathers.

Feeding: feed on a wide variety on insects. They catch prey in flight. The prey is guided into the bird's wide, open mouth with the help of short rictal bristles bordering the bill. These bristles also help protect the bird's eye.

Breeding: nest is an open cup of mud and grass, made by both sexes, and is attached to a suitable structure, such as a vertical rock wall or building. The nest is lined with feathers and fur. The female alone incubates the eggs but the young are fed by both parents. Often two broods are raised in a season.



Young swallows begging for attention as a parent flies in with food (photo: Applied Ecology 2016)

#### 4.2.3 PARROTS

# **Australian King-Parrot**



# Alisterus scapularis

Status: Widespread, common		FoM/BT	Terrys Ck	Kittys Ck
Sedentary	2006-07 RESULTS	×	$\overline{\checkmark}$	×
Guild: arboreal frugivore/granivore	2016 RESULTS (FoM only)	<b>V</b>		
Size: 42-44cm	2017 RESULTS	$\checkmark$	$\checkmark$	$\overline{\checkmark}$

Males are the only Australian parrots with a completely red head. Females are similar to males except have a completely green head and breast. Both sexes - red belly and a green back, green wings, long green tail. Normally encountered in pairs or family groups

Feeding: The King-Parrot mostly forages in trees for seeds and fruit

Breeding: King-Parrots lay their eggs on a bed of decayed wood-dust at the bottom of a deep hollow in the trunk of a tree. Often the entrance is high in the tree (10 m) but the eggs are near the ground (0.5 m).

A male Aust. King Parrot foraging at Portius Park, Ryde (photos: Applied Ecology 2017)

# Crimson Rosella Platycercus elegans



Status: Widespread, common

Sedentary

Guild: ground/arboreal granivore

Size: 32-37cm

Mostly crimson (red) plumage and bright blue cheeks. The flight feathers of the wings have broad blue edges and the tail is blue above and pale blue below and on the outer feathers.

		, 5	in ceys on
2006-07 RESULTS	$\overline{\checkmark}$	$\overline{\checkmark}$	$\overline{\checkmark}$
2016 RESULTS (FoM only)	$\checkmark$		
2017 RESULTS	$\overline{\checkmark}$	$\overline{\mathbf{V}}$	$\overline{\checkmark}$

FOM/RT Terrys Ck Kittys Ck

Crimson rosellas bathing in Kitty's Creek at Portius Park, Ryde (photos: Applied Ecology 2017)

Feeding: Natural foods include seeds of eucalypts, grasses and shrubs, as well as insects and some tree blossoms.

Breeding: nest is a tree hollow, located high in a tree, and lined with wood shavings and dust. The female alone incubates the white eggs, but both sexes care for the young. The chicks remain dependent on their parents for a further 35 days after leaving the nest.

# Eastern Rosella





Status: Common		FoM/BT	Terrys Ck	Kittys Ck
Sedentary	2006-07 RESULTS	$\checkmark$	×	×
Guild: ground/arboreal granivore	2016 RESULTS (FoM only)	×		
Size: 29-33cm	2017 RESULTS	$\overline{\checkmark}$	$\overline{\checkmark}$	$\overline{\checkmark}$

Feeding: feeds on the ground, especially amongst grasses in lawns, pastures and other clearings. Also feeds in trees and bushes. Main dietary items include: seeds, fruits, buds, flowers, nectar and insects.

Breeding: Eastern Rosellas mate for life. The female chooses and prepares the nesting site, usually a hollow in a eucalypt tree (but will sometimes use a nest-box or other artificial site). Eggs are laid on a decayed wood bed and the female incubates the eggs while the male regularly feeds her. The young may be fed for a while after they fledge.

A female Eastern Rosella (photos: Applied Ecology 2016)

# Galah Eolophus roseicapillus



	Status: Uncommon in		FoM/BT	Terrvs Ck	Kittys Ck
ı	reserves		,	,	
l		2006-07 RESULTS	×	$\overline{\checkmark}$	$\overline{\checkmark}$
	Sedentary/seasonal migrant	2016 RESULTS (FoM only)	×		
	Guild: ground granivore	2017 RESULTS	$\checkmark$	×	×

Rose-pink head, neck and underparts, with paler pink crown, and grey back, wings and under tail and on the outer feathers. Lifespan: 40 years.

Feeding: feed on seeds, mostly from the ground.

Breeding: Galahs form permanent pair bonds, although a bird will take a new partner if the other one dies. The nest is a tree hollow or similar location, lined with leaves. Both sexes incubate the eggs and care for the young

Galahs are most commonly sighted feeding in pairs or larger groups on grassed open space adjoining the reserves (photos: Applied Ecology 2017)

# Little Corella Cacatua sanguinea



Status: <b>Uncommon in</b>		FoM/BT	Terrys Ck	Kittys Ck
reserves	2006-07 RESULTS	×	×	$\overline{\checkmark}$
Sedentary/seasonal migrant	2016 RESULTS (FoM only)	$\overline{\checkmark}$		
Guild: ground granivore	2017 RESULTS	$\overline{\checkmark}$	$\overline{\mathbf{V}}$	$\overline{\checkmark}$

Feeding: feed mainly on the ground, and have to drink on a daily basis. The most common foods are grains and grass seeds. Some bulbs and fruits may also be eaten.

Breeding: pair for life and will start breeding at the start of a long period of rain. Nest site is a suitable tree hollow, both sexes incubate the eggs and both care for the young chicks. Breeding pairs nest in large colonies, and several nests may be found in the same tree

Heard flying over reserves more often than observed within reserves- sighted feeding in pairs or larger groups on grassed open space adjoining the reserves (photos: Applied Ecology 2017)

## **Musk Lorikeet**

# Glossopsitta concinna



Status: uncommon, sporadic in					
response to flowering events, not					
widespread		FoM/BT	Terrys Ck	Kittys Ck	
Nomadic	2006-07 RESULTS	×	×	×	
Guild: arboreal nectivore	2016 RESULTS (FoM only)	$\checkmark$			
Size: 21-23cm	2017 RESULTS	$\overline{\checkmark}$	×	×	

Feeding: feed in all levels of the canopy and are very active when foraging. Mainly eats pollen and nectar, also eat seeds, fruits and insects and their larvae.

Breeding: breed in hollow branches and holes in living eucalypts, often near watercourses. The entrance holes are usually very small, so they have to squeeze in. Eggs are laid on a base of chewed or decayed wood. The female incubate the eggs and both parents roost in the hollow at night.

A "Muskie" inspects a hollow at Burrows Park. Large numbers were present when Blackbutts flowered (photo: Applied Ecology 2017)

## Rainbow Lorikeet Trichoglossus haematodus



Status: Abundant, wides pread		FoM/BT	Terrys Ck	Kittys Ck	
Sedentary	2006-07 RESULTS	$\checkmark$	$\checkmark$	$\checkmark$	
Guild: nectivore	2016 RESULTS (FoM only)	$\checkmark$			
Size: 26-31cm	2017 RESULTS	$\checkmark$	$\checkmark$	$\checkmark$	

Feeding: forages on the flowers of shrubs or trees to harvest nectar and pollen, but also eats fruits, seeds and some insects.

Breeding: Eggs laid on chewed, decayed wood, usually in a hollow limb of a eucalypt tree. Both sexes prepare the nest cavity and feed the young, but only the female incubates the eggs

A Rainbow Lorikeet at a hollow in Pembroke Park (photo: Applied Ecology 2017)

# **Sulphur-crested Cockatoo**

# Cacatua galerita



Large flock roost at night in many reserves often preferring the tallest trees such as Blackbutts (photo: Applied Ecology 2017)

Status: Abundant, widespread		FoM/BT	Terrys Ck	Kittys Ck
Sedentary	2006-07 RESULTS	$\checkmark$	$\checkmark$	$\checkmark$
Guild: ground granivore	2016 RESULTS (FoM only)	$\checkmark$		
Size: 45-50cm	2017 RESULTS	$\overline{\checkmark}$	$\overline{\checkmark}$	$\overline{\mathbf{V}}$

Feeding: diet consists of berries, seeds, nuts and roots. Size: 45-50cm

**Breeding:** The eggs are laid in a suitable tree hollow, which is prepared by both sexes. Both birds also incubate and care for the chicks. The chicks remain with the parents all year round and family groups will stay together indefinitely

#### Yellow-tailed Black Cockatoo

# Calyptorhynchus funereus



Status: uncommon, not wides pread		FoM/BT	Terrys Ck	Kittys Ck
Nomadic	2006-07 RESULTS	$\overline{\checkmark}$	×	×
Guild: primarily arboreal granivore	2016 RESULTS (FoM only)	$\checkmark$		
Size: 55-65cm	2017 RESULTS	$\overline{\checkmark}$	$\overline{\checkmark}$	×

**Feeding**: The favoured food is seeds of native trees and pinecones, but birds also feed on the seeds of ground plants. Some insects are also eaten.

**Breeding**: Both sexes construct the nest, which is a large tree hollow, lined with wood chips. The female alone incubates the eggs, while the male supplies her with food. Usually only one chick survives, and this will stay in the care of its parents for about six months.

A make Yellow-tailed Black Cockatoo (left). A family group of YTBC were observed sheltering from the heat in privet along Terry's Creek on hot days (photo: Applied Ecology 2017)



Figure 47 A pair of Yellow-tailed Black Cockatoos near Strangers Creek 2017

#### 4.2.4 LARGER BUSH BIRDS

This section contains birds observed during the surveys undertaken in April 2017- November 2017 that are typically larger than 20cm in size and were consistently observed within bushland, rather than on reserve edges.

#### Black-faced Cuckoo-shrike Coracina novaehollandiae



Status: common		FoM/BT	Terrys Ck Kittys Ck
Sedentary/seasonal migrant	2006-07 RESULTS	$\checkmark$	×
Guild: insectivore	2016 RESULTS (FoM only)	$\checkmark$	
Size: 30-36cm	2017 RESULTS	$\overline{\checkmark}$	<b>✓</b>

**Feeding**: feeds on insects and other invertebrates. These may be caught in the air, taken from foliage or caught on the ground. Some fruits and seeds are also eaten. **Breeding:** may mate with the same partner each year, and may use the same territories year after year. The nest is remarkably small for the size of the bird. It is a shallow saucer of sticks and bark, bound together with cobwebs. Both partners Heard more frequently than seen, this stunning BFCS was regularly observed around the regen area off Wellington Road, Field of Mars (photo: Applied Ecology 2017)

# Dollar Bird Eurystomus orientalis



Status: uncommon		FoM/BT	Terrys Ck	Kittys Ck
Migratory -visits Australia each year to breed	2006-07 RESULTS	×	×	×
Guild: arboreal insectivore	2016 RESULTS (FoM only)	×		
Size: 25-29cm	2017 RESULTS	×	$\overline{\checkmark}$	×

**Feeding:** feeds almost exclusively on flying insects. They search for food from a conspicuous perch and then capture it in skillful aerial pursuits, before returning to the **Breeding**: The white eggs are laid in an unlined tree hollow and are incubated by both adults. The young birds are also cared for by both parents. The same nesting site may be used for several years.

A few Dollarbirds were seen and heard along the Terrys's Creek Corridor, mainly in November 2017 (photo: Jenny Stiles 2017 @ Terrys Creek)

# Eastern Whipbird Psophodes olivaceus



Status: Common		FoM/BT	Terrys Ck	Kittys Ck
Sedentary	2006-07 RESULTS	×	$\checkmark$	×
Guild: ground insectivore	2016 RESULTS (FoM only)	×		
Size: 25-30cm	2017 RESULTS	V	$\overline{\checkmark}$	$\overline{\checkmark}$

**Feeding:** feeds on insects and other small invertebrates, which are caught on the ground by bill. Feeding takes place alone, in pairs or in small family groups.

**Breeding**: A breeding pair of Eastern Whipbirds occupies a territory, which is defended year round, with the mates staying together for many years. The female makes a cup nest of sticks and bark, which is lined with finer grasses, and placed in dense vegetation near *The distinctive call of this bird is commonly heard, while the bird is infrequently than seen. Seen here foraging at Somerset Park, Marsfield (photo: Applied Ecology 2017)* 

FAUNA SURVEY RESULTS |

# Laughing Kookaburra

# Dacelo novaequineae



Status: Abundant		FoM/BT	Terrys Ck	Kittys Ck
Sedentary	2006-07 RESULTS	$\overline{\checkmark}$	$\checkmark$	$\overline{\checkmark}$
Guild: gcarnivore/nsectivore	2016 RESULTS (FoM only)	$\overline{\checkmark}$		
Size: 40-47cm	2017 RESULTS	$\overline{\checkmark}$	$\overline{\checkmark}$	$\overline{\checkmark}$

**Feeding:** feeds mostly on insects, worms and crustaceans, although small snakes, mammals, frogs and birds may also be eaten.

**Breeding**: believed to pair for life. The nest is a bare chamber in a naturally occurring tree hollow or in a burrow excavated in an arboreal (tree-dwelling) termite mound. Both sexes share the incubation duties and both care for the young. Other Laughing Kookaburras, Family groups of LKs were commonly observed and heard at all reserves, here at Lucknow Park, Marsfield

# Little Wattlebird Anthochaera chrysoptera



• •				
Status: Uncommon		FoM/BT	Terrys Ck	Kittys Ck
Sedentary/dispersive	2006-07 RESULTS	×	$\checkmark$	×
Guild: nectarivore/insectivore	2016 RESULTS (FoM only)	$\overline{\checkmark}$		
Size: 28-35cm	2017 RESULTS	$\overline{\checkmark}$	$\overline{\checkmark}$	×

**Feeding:** Primarily nectar- but also insects, flowers, berries and some seeds. **Breeding:** Female constructs the nest, which is a large cup of twigs and grass, lined with soft materials, such as feathers and wool. The nest may be placed in a range of places from the ground up to about 15m. The female also incubates the eggs alone. Both sexes care for the young chicks. Can have up to 3 broods a year.

Observed in good numbers around the early flowering shrubs in the regen area off Wellington Road, Field of Mars, Ryde (photo: Applied Ecology 2017)

## **Noisy Friarbird**

# Philemon corniculatus

(photo: Applied Ecology 2017)



Status: Uncommon		FoM/BT	Terrys Ck	Kittys Ck
Seasonal migrant	2006-07 RESULTS	×	$\checkmark$	×
Guild: nectarivore/insectivore	2016 RESULTS (FoM only)	$\overline{\checkmark}$		
Size: 30-35cm	2017 RESULTS	$\overline{\checkmark}$	$\checkmark$	×

**Feeding:** eats nectar, fruit, insects and other invertebrates and sometimes eggs or baby birds. They spend most of their time feeding on nectar high up in trees.

Breeding:forms long-term pairs, with both parents defending the nest and surrounds. The female builds the large, deep cup-shaped nest from bark and grass, bound with spider webs, slinging it in a tree-fork. She alone incubates the eggs, but both parents feed the This species was observed during a Blackbutt flowering event at Burrows Park. Seen here at Terrys Creek, Epping.Not common locally – best seen during flowering events photos: Jenny Stiles 2014)

## Olive-backed Oriole

# Oriolus sagittatus



Status: Uncommon		FoM/BT	Terrys Ck	Kittys Ck
Seasonal migrant	2006-07 RESULTS	×	$\overline{\checkmark}$	V
Guild: nectarivore/insectivore	2016 RESULTS (FoM only)	$\overline{\checkmark}$		
Size: 26-28cm	2017 RESULTS	×	$\overline{\checkmark}$	×

Feeding: feeds on insects and fruit in canopy trees.

**Breeding**: female builds a cup-shaped nest attached by its rim to a horizontal fork on the outer-edge of the foliage of a tree or tall shrub, usually around 10 m above the ground. Built of strips of bark and grass, bound with spider web. The male does not build the nest, or incubate the eggs, but he feeds the young after the eggs hatch.

Most commonly observed near Epping Road. Absent for most of the survey period (Photo: Applied Ecology 2017)

#### **Red Wattlebird**

#### Anthochaera carunculata



Status: common		FoM/BT	Terrys Ck	Kittys Ck
Sedentary	2006-07 RESULTS	$\checkmark$	$\overline{\checkmark}$	$\overline{\checkmark}$
Guild: nectarivore/insectivore	2016 RESULTS (FoM only)	$\overline{\checkmark}$		
Size: 32-36cm	2017 RESULTS	$\overline{\checkmark}$	$\overline{\checkmark}$	$\overline{\checkmark}$

**Feeding:** feeds on nectar, some insects are also eaten, taken either from foliage or caught in mid-air. Berries and the honeydew produced by some insects add to the bird's diet. **Breeding:** raise one or two broods in a season. Both sexes have been recorded sharing incubation duties, but often the female will do this alone. Both parents feed the young.

Very common species in surburban areas adjoining reserves and within reserves (Photo: Applied Ecology 2017)

# Sacred Kingfisher Todiramphus sanctus



•				
Status: Moderately Common		FoM/BT	Terrys Ck	Kittys Ck
Seasonal Migrant	2006-07 RESULTS	$\checkmark$	$\checkmark$	$\overline{\checkmark}$
Guild: carnivore/insectivore	2016 RESULTS (FoM only)	$\checkmark$		
Size: 19-24cm	2017 RESULTS	$\overline{\checkmark}$	$\overline{\checkmark}$	×

Feeding: forage mainly on the land, only occasionally capturing prey in the water. They feed on crustaceans, reptiles, insects and their larvae and, infrequently, fish. The birds Breeding:For most of the year Sacred Kingfishers are mainly solitary, pairing only for the breeding season. Usually two clutches are laid in a season. Both sexes excavate the nest, which is normally a burrow in a termite mound, hollow branch or river bank. The nest chamber is unlined and can be up to 20m above the ground. Both sexes also incubate the eggs and care for the young.

Seen and heard frequently in last month of surveys. Absent for most of the survey period. Pictured- Field of Mars, Ryde.(Photo: Applied Ecology 2017)

# Satin Bowerbird Ptilonorhynchus violaceus



>	Status: Moderately Common		FoM/BT	Terrys Ck	Kittys Ck
	Sedentary/ dispersive	2006-07 RESULTS	×	×	×
	Guild: nectarivore/insectivore	2016 RESULTS (FoM only)	$\overline{\checkmark}$		
	Size: 28-34cm	2017 RESULTS	$\overline{\checkmark}$	$\overline{\checkmark}$	V

**Feeding:** feeds on nectar, some insects are also eaten, taken either from foliage or caught in mid-air. Berries and the honeydew produced by some insects add to the bird's diet. **Breeding:** The male constructs a bower consisting of two parallel walls of sticks, is built on the ground, and is used as a courtship arena during the breeding season. The male decorates it with bright blue coloured objects that it collects.

Potentially increasing in numbers-female or juvenile pictured here at Kitty's Creek. (Photo: Applied Ecology 2017)

# White-headed Pigeon Columba leucomela



Status: Rare	FoM	Terrys Ck	Kittys Ck
Locally nomadic	2006-07 R	×	×
Guild: frugivore/granivore	2016 RESU	3	
Size: 38-42cm	2017 RESU	<b>☑</b>	×

**Feeding:** feeds on rainforestfruits and seeds, but strongly prefers laurels, such as the introduced Camphor Laurel.

**Breeding:** builds a platform of sticks in dense tree foliage or in tangled vines. Both members of breeding pairs incubate and care for the single young.

A White-headed Pigeon hiding amongst the privet along Terrys Creek (photo: Applied Ecology 2017)

# White-winged Triller

# Lalage sueurii



Status: Rare		FoM	Terrys Ck	Kittys Ck
Locally nomadic	2006-07 RESULTS	×	×	×
Guild: frugivore/granivore	2016 RESULTS (Fo	×		
Size: 17-19cm	2017 RESULTS	$\overline{\checkmark}$	×	×

Feeding: forages busily for insects on the foliage of high trees and also 'hawks' insects in the air. It hunts from a high perch, chasing flying insects. It also feeds on the ground, eating mainly insects, and fruit, seeds and occasionally nectar.

Breeding: breeds in colonies, with many nests in one tree. Both parents incubate and brood the nestlings.

A White-hwinged Triller was resident at FoM for a while during spring (photo: Applied Ecology 2017)



# Willie Wagtail

# Rhipidura leucophrys



Status: Moderately Common		FoM/BT	Terrys Ck	Kittys Ck
Seasonal migrant	2006-07 RESULTS	$\overline{\checkmark}$	$\checkmark$	$\checkmark$
Guild: ground insectivore	2016 RESULTS (FoM only)	$\overline{\checkmark}$		
Size: 19-22cm	2017 RESULTS	$\checkmark$	×	$\overline{\checkmark}$

**Feeding:** feeds on insects. Commonly observed chasing insects across mown grassed areas.

**Breeding**: Nests a neatly woven cup of grasses, covered in spiderweb and lined with soft grasses/hair/fur. Often reused or rebuilt in successive years. Successive broods may be raised and young stay with parents until next brood hatch.

Locally common species in surburban areas adjoining reserves and within reserves - seen here at the Pidding Park Dog off-leash area (Photo: Applied Ecology 2017).

#### 4.2.5 SMALLER BUSH BIRDS

# Black-faced Monarch Monarcha melanopsis



Status: Uncommon		FoM/BT	Terrys Ck	Kittys Ck
Seasonal migrant - summer breed	2006-07 RESULTS	$\overline{\checkmark}$	×	$\checkmark$
Guild: arboreal/aerial insectivore	2016 RESULTS (FoM only)	$\overline{\checkmark}$		
Size: 18-20cm	2017 RESULTS	$\overline{\checkmark}$	$\checkmark$	×

Feeding: forages for insects among foliage, or catches flying insects on the wing.

**Breeding**: arrives in September and returning northwards in March. It may also migrate to Papua New Guinea in autumn and winter.builds a deep cup nest of casuarina needles, bark, roots, moss and spider web in the fork of a tree, about 3 m to 6 m above the ground. Only the female builds the nest, but both sexes incubate the eggs and feed the young.

Seen in the later stages of the project. Pictured here at Pembroke Park , Marsfield (Photo: Applied Ecology 2017)

# Brown Gerygone Gerygone mouki



Status: Abundant		FoM/BT	Terrys Ck	Kittys Ck
Sedentary	2006-07 RESULTS	×	$\checkmark$	×
Guild: insectivore	2016 RESULTS (FoM only)	$\overline{\checkmark}$		
Size: 9.5-11cm	2017 RESULTS	$\checkmark$	$\checkmark$	$\checkmark$

**Feeding:** forages at all heights of the canopy, snapping up flying insects while fluttering around the foliage.

**Breeding**: builds a rounded dome nest with a tapering 'tail' from roots, plant fibres, spider web, moss and lichens, which is suspended from a low branch or vine. Both parents feed the young.

Locally common species especially within riparian zones with deep cover. Seen here at Pembroke Park, Marsfield (Photo: Applied Ecology 2017)

# Brown Thornbill Acanthiza pusilla



Status: Common		FoM/BT	Terrys Ck	Kittys Ck
Sedentary	2006-07 RESULTS	×	$\overline{\checkmark}$	$\overline{\checkmark}$
Guild: insectivore	2016 RESULTS (FoM only)	$\checkmark$		
Size: 9.5-110.5cm	2017 RESULTS	$\overline{\checkmark}$	$\overline{\checkmark}$	×

**Feeding:** feeds mainly on insects, but may sometimes eat seeds, nectar or fruit. They feed, mainly in pairs, at all levels from the ground up, but mostly in understorey shrubs and low

**Breeding**: Breeding pairs hold territories all year round for feeding and breeding purposes, and the bonds between pairs are long-lasting. Females build a small oval, domed nest with a partially hooded entrance near the top out of grasses, bark and other materials, lining it with feathers, fur or soft plant down. The nest is usually low down, in low, prickly bushes, grass clumps, or ferns. The female incubates the eggs and both parents feed the young, who stay with the parents until early autumn.

Busy and noisy -this species is often observed in the reserves. Seen here at Lucknow Park, Marsfield (Photo: Applied Ecology 2017)

#### 



Status: Common		FoM/BT	Terrys Ck	Kittys Ck
Mainly sedentary, some local movements	2006-07 RESULTS	$\checkmark$	$\checkmark$	$\overline{\checkmark}$
Guild: nectarivore/insectivore	2016 RESULTS (FoM only)	$\overline{\checkmark}$		
Size: 9.5-10.5cm	2017 RESULTS	$\overline{\checkmark}$	$\overline{\checkmark}$	×

**Feeding:** feeds on insects and nectar while perched or while hovering.

**Breeding**: nest is a small cup of twigs, grass and bark, combined with hair and spider's web, built in a tree fork, generally between 1 and 5 metres from the ground. Only the female builds the nest and incubates the eggs, but both parents feed the young when they hatch.

With a distinctive call and sound as it flys this species is easy to find in local reserves. Seen here at Lucknow Park, Marsfield (Photo: Applied Ecology 2017)

# Eastern Yellow Robin Eopsaltria australis



Status: Common		FoM/BT	Terrys Ck	Kittys Ck
Sedentary	2006-07 RESULTS	$\overline{\checkmark}$	$\overline{\mathbf{V}}$	×
Guild: ground insectivore	2016 RESULTS (FoM only)	$\overline{\checkmark}$		
Size: 15-16cm	2017 RESULTS	$\overline{\checkmark}$	$\overline{\checkmark}$	$\overline{\checkmark}$

**Feeding:** Feeds on insects, spiders and other arthropods. These are caught mostly on the ground, and are pounced on from a low perch.

**Breeding**: Female builds the nest and incubates the eggs. The nest is a woven cup of bark, grasses and other vegetation, bound together with spider web and lined with finer material and leaves. Both parents, and sometimes some other helpers, care for the young birds.

Often inquisitive- this species is a common sight on most reserve visits. Seen here at Lucknow Park, Marsfield (Photo: Applied Ecology 2017)

# Golden Whistler Pachycephala pectoralis



	i deriyeepiidid peel	.Or aris				
	Status: Moderately Common, widespread		FoM/BT	Terrys Ck	Kittys Ck	0
ģ	Sedentary	2006-07 RESULTS	×	$\overline{\checkmark}$	×	
é	Guild: arboreal insectivore	2016 RESULTS (FoM only)	$\checkmark$			
	Size: 16-18cm	2017 RESULTS	$\checkmark$	$\overline{\checkmark}$	×	
5	Feeding: : feed on insects, spide	ers and other small arthrop	oods. Bei	rries are a	Iso	
Į	eaten					
	Breeding: Both sexes build the	nest, share incubation and	l rearing	of young.	Nest a	/
	shallow bowl of twigs, bark bou	nd with spider's web.				7

Female (left) photographed at Field of Mars, Male (right) photographed at Pembroke Park (Photo: Applied Ecology 2017).

# Grey Fantail Rhipidura albiscapa



Status: Common		FoM/BT	Terrys Ck	Kittys Ck	
Seasonal migrant	2006-07 RESULTS	$\overline{\checkmark}$	$\overline{\checkmark}$	$\overline{\checkmark}$	
Guild: arboreal insectivore	2016 RESULTS (FoM only)	$\overline{\checkmark}$			
Size: 16-18cm	2017 RESULTS	$\overline{\checkmark}$	$\overline{\checkmark}$	×	

**Feeding:** feeds on flying insects, which it catches by chasing them from the edge of foliage at all levels in the canopy.

**Breeding**: Both sexes build the nest, share incubation and rearing of young. Nest is made of fine grass bound together with large amounts of spider web and built in a tree fork usually 2-5 metres above ground.

Often inquisitive- this species is often observed in the company of other small birds (Photo: Applied Ecology 2017)

# Leaden Flycatcher Myiagra rubecula



Status: Uncommon FoM/BT Terrys Ck Kittys Ck

Seasonal migrant 2006-07 RESULTS 

Guild: arboreal/aerial insectivore 2016 RESULTS (FoM only)

Size: 15-16cm 2017 RESULTS

**Feeding:** feeds on insects caught while on the wing or gleaned from foliage.

**Breeding**: : Both sexes build the nest, share incubation and rearing of young. Nest is a shallow, cup-shaped made of bark and grass held together by spider web and decorated with pieces of bark and lichen.

This species arrived late in the survey period-Female leaden Flycatcher at Pembroke Park (Photo: Applied Ecology 2017)

# **Lewins Honeyeater**



# Meliphaga lewinii

Status: Locally common		FoM/BT	Terrys Ck	Kittys Ck
Sedentary	2006-07 RESULTS	×	$\overline{\checkmark}$	×
Guild: :frugivore/insectivore	2016 RESULTS (FoM only)	×		
Size: 19-22cm	2017 RESULTS	$\overline{\checkmark}$	$\overline{\checkmark}$	×

**Feeding:** feed mostly on fruits, favouring berries and small fruits, but also eat insects and nectar.

**Breeding:** It is unclear what roles each parent performs in nest building and incubation, but both care for the young birds. Nest is a large cup of vegetation and other materials, bound together with spider web and lined with soft material

Commonly heard along the Terrys Creek corridor, this species is less common elsewhere (Photo: Applied Ecology 2017)

# New Holland Honeyeater Phylidonyris novaehollandiae



Status: Rare FoM/BT Terrys Ck Kittys Ck Seasonal migrant  $\overline{\mathbf{V}}$  $\square$  $\overline{\mathbf{V}}$ 2006-07 RESULTS Guild: :nectivore/insectivore × 2016 RESULTS (FoM only) Size: 18cm V × × 2017 RESULTS

**Feeding:** mostly eat the nectar of flowers. Other food items include fruit, insects and spiders. **Breeding:** builds cup-shaped nest is made of bark and grasses, bound together with spider web, lined with soft material and is placed in a bush or tree, anywhere from ground level up to 6 m. Both sexes feed the chicks. A pair of adults may raise two or three broods in a year.

Despite being common elsewhere in the region, and in 2006-7, it does not appear to be common in the LGA recently (Photo: Applied Ecology 2017)

FAUNA SURVEY RESULTS |

# Red-browed Finch Neochmia temporalis



 Status: Locally common
 FoM/BT
 Terrys Ck
 Kittys Ck

 Sedentary
 2006-07 RESULTS
 ✓
 ✓
 ✓

 Guild: : ground granivore
 2016 RESULTS (FoM only)
 ✓
 ✓

 Size: 11-12cm
 2017 RESULTS
 ✓
 ✓

**Feeding:** feeds on seeds and insects on the ground, but sometimes perches on seeding grass heads.

**Breeding:** builds large and domed nest, with a side tunnel for an entrance. It is a rough construction of twigs and grass stems built in a dense shrub between 1 and 2 metres from the ground. Both parents share nest-building, incubation of the eggs and feeding of the young when they hatch.

Commonly observed species - often in small parties near edge of tracks (Photo: Applied Ecology 2017)

#### **Rufous Fantail**





Status: Rare		FoM/BT	Terrys Ck	Kittys Ck
Seasonal migrant – leaves NSW completely over winter	2006-07 RESULTS	×	$\overline{\checkmark}$	$\checkmark$
Guild: : shrub insectivore	2016 RESULTS (FoM only)	$\overline{\checkmark}$		
Size: 15-16cm	2017 RESULTS	×	×	V

**Feeding:** feeds on insects, which it gleans from the middle and lower levels of the canopy. **Breeding:** builds a small compact cup nest, of fine grasses bound with spider webs, that is suspended from a tree fork about 5 m from the ground. The bottom of the nest is drawn out into a long stem. Both sexes share nest-building, incubation and feeding of the young. One or two broods may be raised in a season.

One individual spotted in Kittys Creek - Portius Park (pictured) in Autumn. The ususal spring migrants did not arrive during the survey period (Photo: Applied Ecology 2017)

# Rufous Whistler Pachycephala rufiventris



Status: Rare		FoM/BT	Terrys Ck	Kittys Ck
Seasonal migrant	2006-07 RESULTS	$\checkmark$	$\overline{\checkmark}$	$\overline{\checkmark}$
Guild: :arboreal insectivore	2016 RESULTS (FoM only)	×		
Size: 16-18cm	2017 RESULTS	×	$\overline{\checkmark}$	×

**Feeding:** eats insects, and sometimes seeds, fruit or leaves. It usually forages at higher levels than other whistlers, and rarely is seen on the ground. **Breeding:** The Rufous Whistler breeds in monogamous pairs, and both sexes incubate the eggs and care for the young. The female builds a fragile, cup-shaped nest from twigs, grass, vines and other materials, bound and attached to a tree fork with spider web. Two broods may be produced in a season

One individual female was spotted in Terry's Creek - Pembroke Park in Spring. Not commonly encountered in the region (Photo: jenny Stiles SOPA 2017)

# Scarlet Honeyeater Myzomela sanguinolenta



Status: Common		FoM/BT	Terrys Ck	Kittys Ck
Seasonal migrant	2006-07 RESULTS	$\overline{\checkmark}$	$\checkmark$	×
Guild: :nectivore/insectivore	2016 RESULTS (FoM only)	×		
Size: 10-11cm	2017 RESULTS	$\overline{\checkmark}$	$\overline{\checkmark}$	×

Feeding: mostly eat the nectar of flowers. Other food items include fruit, insects and spiders. Breeding: builds cup-shaped nest is made of bark and grasses, bound together with spider web, lined with soft material and is placed in a bush or tree, anywhere from ground level up to 6 m. Both sexes feed the chicks. A pair of adults may raise two or three broods in a year.

They were observed in good numbers during spring . Often high in the canopy their distinctive call is the best, and usually first, indication of their presence. Seen here feeding in the regen area on Wellington Road, Ryde (Photo: Applied Ecology 2017)

# Silvereye Zosterops lateralis westernensis/lateralis lateralis



F A	Status: Common		FoM/BT	Terrys Ck	Kittys Ck
	Seasonal migrant	2006-07 RESULTS	$\checkmark$	$\checkmark$	$\checkmark$
	Guild: : omnivore	2016 RESULTS (FoM only)	×		
į	Size: 11-13cm	2017 RESULTS	$\overline{\checkmark}$	$\overline{\checkmark}$	×

**Feeding:** feeds on insect prey and large amounts of fruit and nectar **Breeding:** pairs actively defend a small territory. Nest-small, neatly woven cup of grasses, hair, fine vegetation, bound with spider web in a horizontal tree fork up to 5m above the ground. The nest is constructed by both sexes, who both also incubate the bluish-green eggs. If conditions are suitable two to three clutches will be raised in a season.

Commonly observed species - often in small foraging parties (Photo: Applied Ecology 2017)

# Spotted Pardalote Pardalotus punctatus



Status: Common		FoM/BT	Terrys Ck	Kittys Ck
Sedentary/seasonal movement	2006-07 RESULTS	$\overline{\checkmark}$	$\overline{\checkmark}$	$\overline{\checkmark}$
Guild: :omnivore	2016 RESULTS (FoM only)	$\overline{\checkmark}$		
Size: 8-10cm	2017 RESULTS	$\overline{\checkmark}$	$\overline{\checkmark}$	$\overline{\checkmark}$

**Feeding:** for ages on the foliage of trees for insects, especially psyllids, and sugary exudates from leaves and psyllids.

**Breeding:** pairs actively defend a small territory. Nest-small, neatly woven cup of grasses, nest is an enlarged, lined chamber at the end of narrow tunnel, excavated in an earth bank. Sometimes they nest in tree hollows and occasionally in artificial structures. Both parents share nest-building, incubation of the eggs and feeding of the young when they hatch.

Commonly heard species throughout study areas (Photo: Applied Ecology 2017)

## Superb Fairy-wren Malurus cyaneus



Status:Abundant		FoM/BT	Terrys Ck	Kittys Ck
Sedentary	2006-07 RESULTS	$\overline{\checkmark}$	$\checkmark$	$\overline{\checkmark}$
Guild: : ground insectivore	2016 RESULTS (FoM only)	$\overline{\checkmark}$		
Size: 10cm	2017 RESULTS	$\overline{\checkmark}$	$\checkmark$	$\overline{\checkmark}$

**Feeding:** feeds on insects and other small arthropods. These are caught mostly on the ground, but may also be taken from low bushes. Feeding takes place in small social groups. **Breeding:** nest-dome-shaped structure of grasses and other fine material, usually placed in a low bush - constructed by the female. The female incubates the eggs alone, both

Commonly encountered species throughout study areas. Female left, male right. (Photos: Applied Ecology 2017)



# Variegated Fairy-wren

#### Malurus lamberti



vi eii /via/a	ras rannser a						
Status: Locally common		FoM/BT	Terrys Ck	Kittys Ck			
Sedentary	2006-07 RESULTS	×	$\overline{\checkmark}$	×			
Guild: ground insectivore	2016 RESULTS (FoM only)	$\overline{\checkmark}$					
Size: 10cm	2017 RESULTS	$\overline{\checkmark}$	$\overline{\checkmark}$	×			
Feeding: feeds on insects and a small amount of seeds.							

Breeding: Male does not have a harem – the small groups actually consist of an adult female with younger or non-breeding birds. Nest is an oval-shaped dome, constructed of grasses, and placed in a low shrub. The female alone constructs the nest and incubates the eggs, but is assisted by other group members in feeding the chicks.

Commonly encountered species throughout study areas. Female left, male right. (Photos: Applied Ecology 2017)



#### White-browed Scrubwren

# Sericornis frontalis



Status: Abundant		FoM/BT	Terrys Ck	Kittys Ck
Sedentary	2006-07 RESULTS	$\checkmark$	×	×
Guild: : ground insectivore	2016 RESULTS (FoM only)	$\overline{\checkmark}$		
Size: 11-13cm	2017 RESULTS	$\overline{\checkmark}$	$\overline{\checkmark}$	$\overline{\checkmark}$

Feeding: feed mostly on insects and other small arthropods. Occasionally, they eat some seeds.

Breeding: Breed communally-nest consists of a large ball of grasses and other plant material, a side entrance tunnel leading to a cup lined with feathers. This is normally located on or near to the ground, in thick vegetation, but may be in a tree fork a few metres high. The eggs are pale blue to pale purple and are spotted with brown at the base.

Commonly encountered species throughout study areas. . (Photos: Applied Ecology 2016)

# White-cheeked Honeyeater

# Phylidonyris niger



Status: Locally common		FoM/BT	Terrys Ck	Kittys Ck
Sedentary/blossoming events nomad	2006-07 RESULTS	×	$\overline{\checkmark}$	×
Guild: : nectivore/insectivore	2016 RESULTS (FoM only)	$\overline{\checkmark}$		
Size: 16-19cm	2017 RESULTS	$\overline{\checkmark}$	$\overline{\checkmark}$	×

Feeding: feed mainly at flowers, in foliage, on bark or in the air and mainly eat nectar, but also insects.

Breeding: pair monogamously for the breeding season, with males defending breeding territories that can be held for several years. Female builds a cup-shaped nest from twigs, bark, and other plant materials, lined with pieces of flowers. The nest is placed low in forked branches of trees or shrubs, often close to the ground, but well-concealed in dense foliage or in grass below shrubs and ferns. Both parents feed young.

They were observed in good numbers during spring. Seen here feeding in the regen area on Wellington Road, Ryde (Photo: Applied Ecology 2017)

# White-throated Tree-creeper Cormobates leucophaea



Status: Locally common FoM/BT Terrys Ck Kittys Ck Sedentary × ×  $\square$ 2006-07 RESULTS Guild: insectivore  $\overline{\mathbf{V}}$ 2016 RESULTS (FoM only) Size: 14cm  $\overline{\mathbf{V}}$ M × 2017 RESULTS

**Feeding:** feeds mainly on ants, but will eat other invertebrates as well as nectar. Forages in an upward direction.

**Breeding:** female builds the nest and incubates the eggs, but both sexes care for the young. Two broods may be raised in a season. The nest is made in a tree cavity, which is lined with bark, fur and hair.

Frequently heard & sometimes observed in several key locations including boundary area of Lucknow & Somerset Parks, central area of Pembroke Park, Kunzea Track Field of Mars. Also observed roosting in the overhang at Pembroke Park. (Photo@FoM: Applied Ecology 2017)

# Yellow Thornbill Acanthiza nana



Status: Locally common		FoM/BT	Terrys Ck	Kittys Ck
Sedentary	2006-07 RESULTS	×	$\checkmark$	V
Guild: canopy mid-storey insectivore	2016 RESULTS (FoM only)	$\checkmark$		
Size: 10cm	2017 RESULTS	$\overline{\checkmark}$	$\overline{\checkmark}$	×

Feeding: feeds mainly on insects, but may sometimes eat seeds.

**Breeding:** female builds the nest and incubates the eggs, but both sexes Sometimes with helpers) care for the young. Females build a rounded domed nest, with a narrow, hooded entrance near the top out of grass/barklining with fur or soft plant material.

Occassionally heard & observed in good bush areas. Sometimes in company/mixed flocks(Photo: Applied Ecology 2017)

# Yellow-faced Honeyeater Lichenostomus chrysops chrysops



· · · · · · · · · · · · · · · · · · ·	•	,	•			
Status: Common				FoM/BT	Terrys Ck	Kittys Ck
Migratory		2006-0	7 RESULTS	×	×	V
Guild: nectarivore/insectivore	j	2016 R	ESULTS (FoM only)	$\overline{\checkmark}$		
Size: 16-18cm		2017 R	ESULTS	$\checkmark$	$\checkmark$	×

**Feeding:** feed on nectar, pollen, fruit, seeds, insects and their products.

**Breeding:** Breeding pairs of YFHEs defend territories during the season. The female builds a neat, woven, sometimes fragile, cup from green materials such as moss, in the understorey of forests or in hedges, vines and other garden shrubs. She incubates the eggs alone, but both parents feed the young.

Migrating flocks observed in several location. Single birds and small flocks observed sporadically in reserves (Photo: Applied Ecology 2017)

1 FAUNA SURVEY RESULTS |

#### 4.2.6 "WATER" BIRDS

# **Australian Wood Duck**



### Chenonetta jubata

Status: Locally common		FoM	Terrys Ck	Kittys Ck
Sedentary/ Dispersive	2006-07 RESULTS	×	×	×
Guild: herb/gran/insectivore	2016 RESULTS (FoM only)	$\checkmark$		
Size: 45-60 cm	2017 RESULTS	$\checkmark$	×	×

**Feeding:**. eats grasses, clover and other herbs, and occasionally, insects. Prefers dabbling in shallow water, or on grass.

**Breeding:** forms monogamous breeding pairs that stay together year round. It nests in tree holes, above or near water, often re-using the same site. Both parents feed young and young birds remain with them up to a month after fledging.

A pair of Australian Wood Ducks at Field of Mars Reserve (photo: Applied Ecology 2017)

#### **Chestnut Teal**

#### Anas castanea



Status: Locally common		FoM	Terrys Ck	Kittys Ck
Sedentary, local movements	2006-07 RESULTS	$\checkmark$	×	×
Guild: herb/gran/insectivore	2016 RESULTS (FoM only)	$\overline{\checkmark}$		
Size: 38-48 cm	2017 RESULTS	$\overline{\checkmark}$	×	×

 $\textbf{Feeding:}.\ \ \textbf{eats}\ \textbf{seeds}\ \ \textbf{and}\ \textbf{insects}, \textbf{along}\ \textbf{with}\ \textbf{some}\ \textbf{vegetation}\ +\ \textbf{molluscs}\ \textbf{and}\ \textbf{crustaceans}\ \textbf{in}\ \textbf{more}\ \textbf{coastal}\ \textbf{habitats}.$ 

**Breeding: monogamous pairs** that stay together outside the breeding season. Both parents choose and defend a nest site and the males stay with the female while she incubates the eggs. The nest is usually located over water, in a down-lined tree hollow about 6 m to 10 m high. Sometimes nests are placed on the ground, among clumps of grass near water. Young hatch ready to swim and walk within a day, are strongly defended by both parents.

This species was only observed on Buffalo Creek. A male is pictured (photo: Applied Ecology 2017)

### Little Pied Cormorant

# Microcarbo melanoleucos



Sta	atus: Uncommon		FoM	Terrys Ck	Kittys Ck
Se	dentary, Idispersive	2006-07 RESULTS	$\checkmark$	×	$\overline{\checkmark}$
Gu	ild: carnivore	2016 RESULTS (FoM only)	×		
Siz	e:50-66 cm	2017 RESULTS	$\overline{\checkmark}$	×	×

**Feeding:** feed on a wide variety of aquatic animals, from insects to fish. **Breeding:** breed either in colonies or, less commonly, in single pairs. The nest is a flat platform of sticks, lined with green leaves and is usually placed in a tree. Both adults share in egg incubation and care of the young.

Pictured here on the Buffalo Creek boardwalk-This species was only observed roosting in this area but observed flying elsewhere over the subject reserves (photo: Applied Ecology 2017)

# Pacific Black Duck Anas superciliosa



Status: Common FoM Terrys Ck Kittys Ck

Nomadic 2006-07 RESULTS 

Guild: herb/gran/insectivore 2016 RESULTS (FoM on Size: 50-60 cm 2017 RESULTS 

FoM Terrys Ck Kittys Ck

X

X

**Feeding:** mainly vegetarian, feeding on seeds of aquatic plants. Also small crustaceans, molluscs and aquatic insects.

**Breeding**: coincides with availability of sufficient food and water, and often with the onset of heavy rains or when waterways are at their peak. Female often initiates breeding, and, other than copulation, the male helps little in the breeding process. Often, two broods will be raised in a year.

A Pacific Black Duck at Burrows Reserve (photo: Applied Ecology 2017)

### White-faced Heron Egretta novaehollandiae



Status: Locally common

Sedentary/Dispersive

2006-07 RESULTS

Guild: Ground carnivore/insec

2016 RESULTS (FoM on Size: 60-70 cm

2017 RESULTS

**Feeding:** feeds on a wide variety of prey, including fish, insects and amphibians **Breeding:** White-faced Herons may breed outside the breeding season in response to rainfall. Both sexes share the building of the nest, incubation of the eggs and care of the young. The nest is an untidy structure of sticks, placed in a tree. Normally only one brood of young is raised in a year.

A white-faced heron was often observed foraging in the grass along the edge of bushland at Pidding Park (photo: Applied Ecology 2017)



A pair of Pacific Black ducks cruising up Terrys Creek near Epping Road. (Photo: Applied Ecology 2017)

#### 4.2.7 BIRDS OF PREY

### **Grey Goshawk**

# Accipiter novaehollandiae



Status: Rare		FoM	Terrys Ck	Kittys Ck
Sedentary/Dispersive	2006-07 RESULTS	×	×	×
Guild: Carnivore/insectivore	2016 RESULTS (FoM only)	×		
Size: 38-55 cm	2017 RESULTS	×	$\checkmark$	×

**Feeding:** preys on birds, small mammals, reptiles and insects. It pursues its prey in flight, striking at speed.

**Breeding**: forms permanent pairs that defend a home territory year round. Both sexes constructs a stick nest lined with leaves high in a tree fork, and often re-use the same nest. Female does most of the incubation, the male relieves her when she needs to feed, and catches most of the food for the young.

One bird was observed in Pembroke park during the survey. Known to breed near Browns waterhole. (Photograhed here by Jenny Stiles at Terrys Creek 2017)

### Brown Goshawk Accipiter fasciatus



Ì	Status: Uncommon		FoM	Terrys Ck	Kittys Ck
-	Sedentary/Dispersive	2006-07 RESULTS	×	×	×
ľ	Guild: Carnivore/insectivore	2016 RESULTS (FoM only)	$\overline{\checkmark}$		
	Size: 37-55 cm ♀ larger	2017 RESULTS	$\overline{\mathbf{V}}$	×	$\overline{\checkmark}$

**Feeding:** feeds on small mammals, with rabbits a particularly important prey item, as well as birds reptiles and insects and sometimes, carrion (dead animals).

**Breeding:** Established pairs will reuse the same area year after year, and often use the same nest The female incubates the eggs, with the male helping when she needs to leave the nest to feed. The male does the bulk of the hunting to feed the young, which remain dependent on their parents for up to three weeks after fledging. Young birds disperse widely.

A Brown Goshawk on her nest at Field of Mars this spring (above) and nestlings/fledglings a few weeks later -"Where's Mum?" (photos: Applied Ecology 2017)

Note that nest photography has the potential to disturb nesting birds to the point where they will abandon nests. These photos were taken from 60 metres away with a powerful telephoto lens. Practice ethical birding at all times.



#### 4.2.8 NOCTURNAL BIRDS

# Australian Owlet-nightjar

### Aegotheles cristatus



Status: Rare		FoM	Terrys Ck	Kittys Ck
Sedentary	2006-07 RESULTS	$\overline{\checkmark}$	$\overline{\checkmark}$	×
Guild: Insectivore	2016 RESULTS (FoM only)	×		
Size: 20-25 cm	2017 RESULTS	$\overline{\checkmark}$	×	×

Feeding: feeds at night on a variety of insects. Birds will readily take flying prey, or will pounce on prey either on the ground or in trees.

Breeding: Both sexes construct the nest, which is a bed of green leaves, placed in a suitable tree hollow or rock crevice. Both birds also incubate the eggs and care for the chicks. The birds form permanent bonds, and pairs occupy the same territory throughout the year.

FAUNA SURVEY RESULTS |

#### Powerful Owl Ninox strenua



Adult at Terrys Creek.(Photo: Applied Ecology 2017)

#### **THREATENED SPECIES**

Status: Locally common		FoM	Terrys Ck	Kittys Ck
Sedentary	2006-07 RESULTS	$\overline{\checkmark}$	$\overline{\checkmark}$	×
Guild: carnivore	2016 RESULTS (FoM only)	V		
Size: 55 cm	2017 RESULTS	$\overline{\checkmark}$	$\checkmark$	$\checkmark$

**Feeding:** The Powerful Owl is a carnivore, eating mainly medium to large tree-dwelling mammals, particularly the Common Ringtail Possum and various gliders. It will also take roosting birds, flying-foxes and sometimes small ground-dwelling mammals. It forages mainly in trees, attacking silently, taking prey with its feet. Most of the prey biomass for the species is from mammals (Higgins 1999; Kavanagh 2002a).

Breeding and social biology: mates for life (over 30 years in some cases) and pairs defend exclusive nesting territories within larger, defended home ranges of 400-4000 ha, depending on habitat quality and prey densities. Habitat modelling in the Sydney basin was undertaken by Bain et al. (2014) using data collected by the Birdlife Australia's "Powerful Owl Project" revealing pairs in high density breeding site areas (includes the City of Parramatta) is one site (one pair of owls) per 569 ha of modelled foraging habitat.

Powerful Owls nest in large hollows up to 1 m wide and 2 m deep in big old trees (usually alive but sometimes dead). The male prepares the nest. A clutch of usually two eggs is laid in autumn to winter, with a single attempt per year. The incubation period is 38 days. The female incubates the eggs and broods the young. The nestling period is two months, and the male provides the female and young with a constant

supply of food during the early part of this nesting period with the female emerging later in the nesting period to hunt for food along with the male .

Young birds remain with the parents for several months after fledging and may stay within their parents' territory for over a year. Breeding productivity is 0.4-1.4 young per pair per year, depending on habitat quality (low in dry, fragmented inland forest, high in productive coastal forest). Bain et al. (2014) reports the average annual fledging rate in Sydney from 2011 to 2014 as 1.22 chicks, noting this was similar to the annual fledging success of 1.28 chicks (51 fledglings from 40 breeding attempts) reported by Kavanagh (2003).



A pair roosting at Kitty's Creek (photo: Applied Ecology 2017)



The "Kitty's Creek owlet" (photo: Applied Ecology 2017) – 3 weeks younger below.



Applied Ecology can confirm the presence of a breeding pair in Terry's Creek, Kitty's Creek and Buffalo Creek in Filed of Mars (south side) this spring. Owlets have been observed in all these locations with aprent(s) nearby. The location of breeding hollows is unknown.

#### Threatened species determination

All the large forest owls in NSW including the largest, the Powerful Owl, were included in the Endangered fauna (Interim Protection) Act 1991 and automatically transferred to schedule 2 (Vulnerable) when the Threatened Species Act came into effect in 1995. Literature pertaining to the species was reviewed in 2008 to assess status of the species.

# Reviewed September 2008 as a VULNERABLE SPECIES in Part 1 of Schedule 2 of the Act and transferred listing to the Boidiversity Conservation Act in 2016

The reasons contributing to the listing of the Powerful Owl were: population size between 1,000 and 10,000 individuals, population suspected to be declining, current distribution within NSW is between 10001 – 100 000 Km. Area of occupancy within this range is about 20 000 km2. The number of mature individuals of the Powerful Owls has been estimated as 7 000 globally (Garnett & Crowley 2000), of which over half would occur in NSW on the basis of geographic range, or more than 3 500 birds. This estimate is assigned a medium level of reliability (Garnett & Crowley 2000). Other estimates suggest a minimum population in NSW of 2 000 pairs, or 10 000 birds (DEC 2006).

Bain et al. (2014) estimates the population of Powerful owls in Sydney to be **120 adult birds**. Based on observations made during this survey habitat in the LGA is a very important as roosting/breeding/refugia. The deep shade offered by weedy creek lines is a very important habitat for this species.

FAUNA SURVEY RESULTS | appliedecology

The NSW Scientific Committee details the threats to this species in the committee's review of literature and includes the following key issues, most of which are applicable to the resident owls of the LGA:

- Land clearing
- Loss of hollow bearing trees with OEH (2014) noting the species require "large tree hollows (at least 0.5 m deep), in large eucalypts (diameter at breast height of 80-240 cm) that are at least 150 years old"
- Competition for hollows (nest sites and prey nest sites) by feral honey bees
- Inbreeding- Powerful Owls are known to disperse up to 18 km, including across sparsely wooded areas (Higgins 1999; Cooke & Hogan 2008), so population fragmentation is unlikely. However, dispersal may be somewhat inhibited in urbanised areas, with consequent inbreeding (Hogan et al. 2008)
- Predation of owlets by the Red Fox
- Too frequent fires
- Reliance on protocols and codes to protect breeding & roost sites
- Injury or death from vehicle collisions, overhead wires, entanglement on fences

In addition to these threats Bain et al. (2014) has documented disturbance of breeding sites by bird watchers and photographers (including one site in Carlingford) that ultimately resulted in Powerful Owls abandoning the site. In the sixteen nesting failures documented between 2011 – 2014 by the Powerful Owl Project, two were directly attributed to Sulphur-crested Cockatoos taking over a breeding site prior to resident Powerful Owl chicks fledging, with a further two failures also likely to be directly attributable to Sulphur-crested Cockatoos. Competition for breeding sites with Sulphur-crested Cockatoos is likely to be a key threat in the City of Ryde, noting that locally abundant parrot species also compete for hollows with key prey species.



Pembroke Park adult Powerful Owl (photo: Applied Ecology 2017)

It is strongly recommended that the location of roosting sites are not dessiminated widely by Council or Bushcare volunteers that work within the reserves , this includes the removal of all GPS-embedded data from any images prior to sharing particularly on any form of social media. Nest sites locations should never be publicised with Birdlife Australia recommending that the location of nesting sites of rare species or species of conservation significance only being divulged to relevant conservation authorities.

It is recommended that Council actively promote ethical bird watching through signage and its education programmes.

# Tawny Frogmouth *Podargus strigoides*



Status: Locally common	FoN	И	Terrys Ck	Kittys Ck
Sedentary	2006-07 RESULTS	$\overline{\checkmark}$	$\overline{\checkmark}$	$\checkmark$
Guild: carnivore	2016 RESULTS (FoM only)	$\checkmark$		
Size: 34-53 cm	2017 RESULTS	$\overline{\checkmark}$	×	$\overline{\checkmark}$

 $\textbf{Feeding:}\ diet is\ made\ up\ of\ nocturnal\ insects, worms, slugs\ and\ snails. Small\ mammals, reptiles, frogs$ and birds are also eaten. Most food is obtained by pouncing to the ground from a tree or other elevated perch. Some prey items, such as moths, are caught in flight

**Breeding**: August – December. Both sexes incubate the eggs. The male sits during the day, but both sexes share sitting at night. The nest is a loose platform of sticks, which is usually placed on a horizontal  $forked\ tree\ branch.\ Normally\ only\ one\ brood\ is\ raised.$ 

 $This species \ was usually \ observed \ during \ spotlighting \ and \ quite \ common \ in \ Field \ of \ Mars. \ A \ breeding \ pair \ successfully \ raised$ chicks in Barton Park (photos: Applied Ecology 2017)



#### 4.2.9 INTRODUCED BIRDS

# Red-whiskered Bulbul



# Pycnonotus jocosus

F	оМ	Terrys Ck	Kittys Ck
2006-07 RESULTS	$\overline{\checkmark}$	$\overline{\checkmark}$	×
2016 RESULTS (FoM only)	$\overline{\checkmark}$		
2017 RESULTS	$\overline{\checkmark}$	$\overline{\checkmark}$	×

Very common in suitable habitat - particularly in areas of dense weeds. Pictured here at Strangers Creek (Photo: Applied Ecology 2017)

# Common Myna Sturnus tristis



	FoM	Terrys Ck	Kittys Ck
2006-07 RESULTS	$\overline{\checkmark}$	$\overline{\checkmark}$	×
2016 RESULTS (FoM only)	$\checkmark$		
2017 RESULTS	$\overline{\checkmark}$	×	$\overline{\checkmark}$

Common on reserve edges- does not penetrate into areas of good bush.

(Photo: Applied Ecology 2017)

# Spotted Turtle-Dove Streptopelia chinensis



Fo	М	Terrys Ck	Kittys Ck		
2006-07 RESULTS	$\checkmark$	$\overline{\checkmark}$	×		
2016 RESULTS (FoM only)	×				
2017 RESULTS	$\checkmark$	$\checkmark$	$\checkmark$		
Often heard calling from nearby backyards. Only on edges					

(Photo: Applied Ecology 2016)

The following species profiles contain species information, species image and a table showing prescence/absence by corridor in this survey and previous surveys by others. Presence during this survey is not an indication of the species abundance or distribution within a corridor.

#### 4.1 AMPHIBIANS

Four species of frogs were recorded in the LGA during this survey.

The following profiles are primarily compiled from Cogger (2014) Reptiles and Amphibians of Australia, <sup>2</sup>https://frogs.org.au, OEH species profiles and Robinson (2002). A Field Guide to Frogs of Australia, and calling periods from: <sup>3</sup> Lemckert, F. and Mahony, M. 2008. Core calling periods of the frogs of temperate New South Wales, Australia. Herpetological Conservation and Biology 3: 71-76.



Figure 48 An unfortunate Brown Marsh Frog (Limnodynastes peronii) makes a hearty meal for this Laughing Kookaburra. Photographed near the "Pimelia" quad in Field of Mars Reserve 2017.

# 4.1.1 Southern frogs (families Myobatrachidae & Limnodynastidae)

# Brown or Striped Marsh Frog

# Limnodynastes peronii



	FoM	Terrys Ck	Kittys Ck
2006-07 RESULTS	$\overline{\checkmark}$	$\checkmark$	$\overline{\checkmark}$
2016 RESULTS (FoM only)	$\overline{\checkmark}$		
2017 RESULTS	$\checkmark$	$\checkmark$	$\overline{\checkmark}$

Adult Striped Marsh Frog (left) and foam mass(below) at Buffalo Creek, Field of Mars Reserve (Photos: Applied Ecology)

#### **Protected Status**

Other C	ommo	n Nam	es	Str	iped n	narsh Fr	og							
		С	all	Α'	A "tock" or "poc" with similar inflections to a hen's "cluck".									
	De	scripti	on	Αl	arge w	etland-	dwellii	ng fro	g and v	oraciou	s hunt	er, this	frog ea	ts almost any
				an	imal sr	naller th	nan its	elf, in	cluding	small fr	ogs.			
				Adult length: 45-75mm. Range from pale fawn to golden-brown with dark brown										
				or black longitudinal stripes along the back. <b>Juveniles</b> may have only a series of										
					_	-	_	•	or strea	ks. <b>Tad</b> l	poles a	ire usua	ally ligh	t brown or silvery
				_	•	oth boo	•							
		Habit	tat	Found in open forests and usually associated with permanent water. This species										
				does well in disturbed habitats										
Habitat av	ailabili	ty in C	oR	Widespread but not in large numbers, small localised populations call from										
					specific areas - particularly drainage lines entering the larger creek lines.									
		Breedi	ng	Males call from the water concealed in vegetation or sometimes concealed under										
				the egg masses. Females lay their eggs in floating foam masses attached to vegetation in still waters. Tadpoles grow to a maximum length of 60 mm.										
2	I	I		ve	_	n in stil	I wate		dpoles	grow to	a max		ength c	of 60 mm.
2	Jan	Feb	M	lar	Apr	May	Jun	Jul	Aug	Sept	Oct	Nov	Dec	
Breeding														
<sup>3</sup> Calling														
Eggs														
Tadpoles														



# Common Eastern Froglet Crinia signifera



	FoM	Terrys Ck	Kittys Ck
2006-07 RESULTS	$\checkmark$	$\overline{\checkmark}$	$\overline{\checkmark}$
2016 RESULTS (FoM only)	$\checkmark$		
2017 RESULTS	$\overline{\mathbf{V}}$	$\overline{\checkmark}$	$\overline{\checkmark}$

A "Crinia" in the drainage line along Wellington Road, Field of Mars Reserve. One individual in the hand (above) and another floats in the water (below)-(Photos: Applied Ecology 2017).

Status	Protected
Other Common Names	Common Froglet, "Crinia"
Call	Cricket-like heard year long. Series of three to five pulsed calls, with a chirping quality, rapidly repeated in a long series - "crick crick crick crick crick".
Description	A small ground dwelling frog, it is one of Eastern Australia's most common and widespread species.
	Adult length: 18-28mm. Highly variable even within a single location. They have a granular belly which is white or muddy white, heavily mottled with black or dark brown. The patterning on the back is variable but three patterns (morphs) are common: [1] ridged (longitudinal ridges along back); [2] lyrate (boomerang shaped ridges over the shoulder and on the back); and [3] smooth (back smooth, unpatterned, or with small warts). <b>Tadpoles</b> are light grey or brown all over with scattered dark flecks.
Habitat	Found in natural and disturbed areas - shelters under logs and other debris, usually in moist depressions or near water. It is not uncommon to find dozens of individuals under one log or rock. <b>Eggs</b> and <b>tadpoles</b> are aquatic and can be found in ponds, dams, swamps, flooded grassland, ditches and hollows.
Habitat availability in CoR	Widespread but not common anywhere. More common in small drainage lines than in mapped creeklines.
Breeding	Males call from among vegetation at the waters edge or floating in open water supported by vegetation.

Aug

Oct

Sept

Nov

Dec

Breeding						
Calling						
Eggs						
Tadpoles						

May

Jun

Jul

Feb

Jan

Mar

Apr

# 4.1.2 Tree frogs (Family Hylidae)

# Leaf-green Tree Frog Litoria phyllochroa



This species is typically green but can be quite variable -a classic green individual at Terrys Creek (left), a dark individual from Kittys Creek (centre) and a drab green individual at Somerset Park. (Photos: Applied Ecology 2017).

Status	Protected
Other Common	Leaf Green Frog
Names	
Call	Variable - often 'erkerk' sound
Description	A small, secretive frog, rarely seen
	<b>Adult length</b> 40mm. Light green to dark olive green in colour, but can change rapidly to match its surrounding environment. It has a pale yellow or gold stripe running down its sides from behind its eyes, underlined with a black or brown stripe. The armpits, groin and the backs of its thighs are dark red. Its belly is granular and white with occasional darker flecks. The skin on its back is smooth. Irises are gold.
Habitat	Waterside vegetation lining rocky streams, swamps and mountain streams
CoR	Fairly common but nowhere abundant during this survey- found around shallow pools in many of the larger streams where there was some baseflow.
Breeding	The male can be heard calling from the ground near water or hidden in waterside vegetation.  The female lays her eggs in clumps on submerged vegetation in streams and ponds.

	Jan	Feb	Mar	Apr	May	Jun	Jul	Aug	Sept	Oct	Nov	Dec
<sup>3</sup> Calling												
Breeding												

# Perons Tree Frog Litoria peronii



	FoM	Terrys Ck	Kittys Ck
2006-07 RESULTS	$\checkmark$	$\overline{\checkmark}$	×
2016 RESULTS (FoM only)	$\checkmark$		
2017 RESULTS	$\overline{\checkmark}$	$\overline{\mathbf{V}}$	$\overline{\checkmark}$



Peron's Tree Frog at Pembroke Park (Photos: Applied Ecology 2017).

#### **Protected Status**

Other Common Names	Laughing Tree Frog, Emerald-spotted Tree Frog, Maniacal Cackle Frog
Call	The call is very long and drawn out, slowly pulsed and increasing in loudness - "cra-ah-ah-ah-ah-ah-ahhk", drill-like.
Description	A large and agile, climbing frog. Note silver eyes with cross shaped pupil.  Adult length 40mm. The Peron's Tree Frog has the ability to quickly change colour. By day it is usually a pale green-grey colour that changes to a reddish brown with emerald green flecks at night. It also has bright black and yellow markings on its thighs. It has a cross-shaped pupil and a silver iris.
Habitat	Adults frequent wet and dry forest, woodlands, shrublands, and open areas; often long distances from the water where they spawn during breeding season.
CoR	Fairly common & widespread, not abundant at any one location. Patchily distributed.
Breeding	Eggs and tadpoles are found in still water in swamps, dams, streamside ponds, and lagoons

	Jan	Feb	Mar	Apr	May	Jun	Jul	Aug	Sept	Oct	Nov	Dec
<sup>3</sup> Calling												

### 4.2 **REPTILES**

Twelve species of reptile were observed during current surveys.

The following profiles are primarily compiled from Cogger (2014) Reptiles and Amphibians of Australia, Atlas of Living Australia http://bie.ala.org.au, Australian Museum <a href="https://australianmuseum.net.au">https://australianmuseum.net.au</a> and OEH species profiles

#### 4.2.1 DRAGONS

**Eastern Water Dragon** 

Intellagama lesueurii



A male basking at Kittys Creek (Photos: Applied Ecology 2017).

Status	Protected
Other Common Names	Water Dragon
Description	Large semi-aquatic, arboreal dragon. A male Water Dragon can reach a length of 90- 100cm and weigh about 1 kg. Two-thirds of the length of a Water Dragon is its tail. Females are notably smaller and less robust.
	Distinctively deep angular head and nuchal crest of spinose scales that joins the vertebral crest extending down the length of its body to the tail. The jowls are large and ear is exposed and of almost equal size of the eye. The dorsal ridge and tail are laterally compressed and the limbs are strong and robust with particularly long toes on the hind legs. The tail is capable of regeneration when lost, furthermore, regenerated tails can also grow back if severed.
Habitat	Flowing water with ample tree cover and basking sites appear to be the key to habitat preference for this species. Water dragons will be found in built-up urban areas provided that the above conditions can be found and water quality is fair.
Diet	Insectivorous as juveniles, however as they grow they become more omnivorous with

CoR Biology/Breeding vegetable matter gradually making up to almost half of the diet

Widespread and common

Groups of dragons are usually comprised of several females, juveniles of various ages and a dominant male who will defend as much of the territory as possible from other males. Water Dragons communicate through a variety of dominant and submissive signals including head-bobbing, saluting and substrate licking. In the Sydney region, the breeding season begins in September, when courtship and mating begins, and concludes in January when the last clutches of eggs are laid. Usually active in the Sydney region from September to June, becoming inactive during the cooler months. To survive the low winter temperatures Water Dragons will enter established burrows or scrape their own between boulders and logs in or near creek banks and pack dirt into the opening to seal themselves off. Once entombed they will slow their metabolism and enter a state of brumation until spring arrives.

	FoM	Terrys Ck	Kittys Ck
2006-07 RESULTS	$\checkmark$	$\checkmark$	$\overline{\checkmark}$
2016 RESULTS (FoM only)	$\checkmark$		
2017 RESULTS	$\overline{\checkmark}$	$\overline{\checkmark}$	$\overline{\checkmark}$




A large male basking at Barton Park (left) and a female at Pembroke Park (below) (Photos: Applied Ecology 2017).



# 4.2.2 GECKOES

# Broad-tailed gecko *Phyllurus platurus*



Beautifully camouflaged on sandstone – Lucknow Park (Photo: Applied Ecology 2017)

FoM	Terrys Ck	Kittys Ck
$\checkmark$	$\checkmark$	$\checkmark$
$\checkmark$		
$\overline{\checkmark}$	$\overline{\checkmark}$	$\overline{\checkmark}$
	<ul><li>✓</li><li>✓</li></ul>	


Status	Protected
Other Common	Leaf-tail Gecko, Southern Leaf-tailed Gecko
Names	
Description	A moderately-large gecko with a flat body and a broad flat tail tapering to a point.
	Brown to grey with a mottled pattern that resembles the habitat where it lives. It has
	rough, scaly skin. Females tend to be larger than males. Body length up to 9.9 cm.
Habitat	Coastal sandstone woodland and heath where sandstone escarpment is present,
	including urban areas
Diet	Insectivorous
CoR	Common where suitable habitat exists
Biology/Breeding	Nocturnal species. Females usually lay two eggs in a crevice; after eight to ten weeks
	the young hatch and have to fend for themselves.

#### **4.2.3 SKINKS**

Eight species of skink were observed during the current surveys. Four of these are the "little brown lizards" commonly observed. Of these the Dark-flecked Garden Sunskink or Garden Skink was the most abundant. The Pale-flecked Sunskink or Grass Skink was also very common. The other two "little brown skinks", the Weasel Skink and the Elegant Snake-eyed Skink typically occupy different niches and are not as readily confused by observers.



# Lampropholis delicata



#### Status Protected

Other Common Names	Delicate Skink, Garden Skink, Garden Sun-skink.
Description	Average snout-vent length of about 40mm, up to 51mm with total length 90mm. Grey to copper-brown above with a broad dark brown zone on the upper flanks. The flank and back colours are often separated by a thin pale line. A well-defined white stripe may be present on the lower flanks.
Habitat	Found in open and closed forests, woodlands, coastal heaths and modified landscapes
Diet	Insectivorous
CoR	Common to abundant throughout
Biology/Breeding	Communal nesting is well-known in this genus and the eggs of many females can be found in the same nest site. Eggs are laid by the females within a short time of each other so they hatch more or less together. Because of their small size, this species is sometime preyed on by invertebrate predators. It has been found tangled in spider webs and is also captured by huntsman spiders. This species reaches sexual maturity within one year. Females lay a clutch of 1–7 eggs.

# Pale-flecked Garden Sunskink

FoM

 $\checkmark$ 

 $\overline{\mathbf{V}}$ 


# Lampropholis guichenoti



2006-07 RESULTS
2016 RESULTS (FoM only)

Terrys Ck Kittys Ck

Note the darker dorsal stripe, not always present, but useful for quick ID (Photos: Applied Ecology @ Field of Mars Reserve 2017)



Status	Protected
Status	Protected

Other Common	Grass Skink, Grass Sun-skink, Common Garden Skink
Names	
Description	Average snout-vent length of about 40mm, up to 51mm with total length 90mm. Greybrown to copper-brown above with dark and pale flecking <b>usually with darker</b>
	vertebral stripe.
Habitat	Broad array of habitats -found in open and closed forests, woodlands, coastal heaths
	and modified landscapes – often with <i>L. delicata</i> .
Diet	Insectivorous
CoR	Common throughout
Biology/Breeding	Communal nesting is well-known in this genus and the eggs of many females can be
	found in the same nest site. Eggs are laid by the females within a short time of each
	other so they hatch more or less together. Because of their small size, this species is
	sometime preyed on by invertebrate predators. It has been found tangled in spider
	webs and is also captured by huntsman spiders. This species reaches sexual maturity
	within one year. Females lay a clutch of 1–7 eggs.

#### Eastern Blue-tongue Lizard 7

# Tiliqua scincoides



Only one EBTL was observed during this survey – a large adult observed at Kittys Creek (Photo: Applied Ecology 2017)

	FoM	Terrys Ck	Kittys Ck
2006-07 RESULTS	×	×	×
2016 RESULTS (FoM only)	×		
2017 RESULTS	×	×	$\overline{\checkmark}$

#### Status

#### **Protected**

Other Co	mmon Names	
	Description	

Habitat

Diet

### Common Blue-tongue Skink, Blue-tongue, Bluey

Average snout-vent length of about 300mm with a total length up to 600mm. Variable colouring but is overall silvery-grey or white with broad dark brown or blackish bands across the back and tail. Sometimes bright flushes of yellow or orange can be present, usually on the skinks sides, often has a black stripe between the eye and the ear which can extend backwards along the neck

Inhabits open areas including woodlands and grasslands with plenty of ground cover such as tussock grasses, rocks or logs under which they shelter at night or during cold periods.

Within urban environments Common Blue-tongues have adapted to shelter under a variety of human debris (tin, tiles), garden plants, or buildings and are common inhabitants of many suburban yards in Eastern Australia.

Omnivorous – slow moving prey such as the introduced garden snail, low growing flowers, fleshy leBirds and some fruits.

#### CoR Rare during this survey, likely uncommon

Biology/Breeding

Between September and November males pursue females and mating occurs.

Birth takes place between December and January. They do not lay eggs, instead giving birth to live young. The embryos develop in the female's oviduct with the help of a placenta, which is as well-developed as that of many mammals. When the young are born, they are covered in a placental membrane, which they eat.

Within a few days, they shed their skin for the first time and are ready to look after themselves, dispersing into the bush.

# Eastern Water-skink Eulamprus quoyii

Revision of this genus is ongoing and potential splitting of the genus may occur. Shea (2010) excludes *Eulamprus heatwolei* from the Sydney Reptiles and Amphibians and *Eulamprus tenuis*, previously recorded in by **Biosphere in 2006 &2007 has been shown to be a composite of five species**, and has been separated into the genus *Concinnia* (see next page).



	FoM	Terrys Ck	Kittys Ck
2006-07 RESULTS	$\checkmark$	$\overline{\checkmark}$	$\overline{\checkmark}$
2016 RESULTS (FoM only)	$\checkmark$		
2017 RESULTS	$\overline{\mathbf{V}}$	$\overline{\checkmark}$	$\overline{\checkmark}$





Common throughout all corridors in a variety of micro habitats. Found around pathways in Burrows to good bush in the heart of Pembroke park. All photos taken at Barton and Burrows Parks (Applied Ecology 2017)

Status	Protected
Other Common Names	Eastern Water Skink
Description	Average snount to vent 95mm, total length up to 300mm.
	Golden olive brown above with black flecks and with a narrow whitish to pale yellow dorsolateral stripe from the eye extending back midway along the body or
	to the upper tail. The under-surface is white to pale yellow, often with fine grey
	or black specks.
Habitat	Often found near creeklines but can also also be found on ridges away from
	water.
Diet	Omnivorous – small invertebrates, worms, insects and, occasionally, fruits and
	berries.
CoR	Abundant
Biology/Breeding	After a spring mating, female water skinks carry the developing young until they
	are born in summer. Up to nine tiny skinks may be born in one litter.



### **Bar-sided Skink**

### Concinna tenuis





2006-07 RESULTS
2016 RESULTS (FoM only)
2017 RESULTS

refrys Ck Kittys Ci

×

×

×

#### Status Protected

Other Common Names	Bar-sided Forest Skink
Description	Average snout to vent 85mm, total length up to 300mm.
	Coppery to pale brown above with small black blotches. Irregular dark bands on
	tail.
Habitat	Often found near rocky outcrops, on trees, sheltering in park, agile, arboreal
	active.
Diet	Omnivorous – small invertebrates, worms, insects and, occasionally, fruits and
	berries.
CoR	Uncommon, potentially locally common
Biology/Breeding	Live-bearing



Only observed at Field of Mars Reserve. Note barring on tail on individual (left) vs no barring on tail of individual (above) that has a regenerating tail.

Both these lizards were photographed on large mature trees along Wellington Road.

(Applied Ecology 2017)

# Elegant Snake-eyed Skink Cryptoblepharus pulcher

Revision of this genus has recently occurred. *Cryptoblepharus virgatus*, previously recorded in the LGA, has been renamed in this location *C. pulcher subsp. pulcher* 



This Elegant Snake-eyed Skink (left) shared a tree with a Bar-sided Skink. Both species were observed on mature to scenecent trees only during this survey.

Status	Protected
Other Common Names	Fence Skink, Wall Skink, White-lined Skink
Description	Snout to vent is typically 50mm. Coppery-brown with a pair of dark-edged pale stripes along its back.
Habitat	Arboreal – often seen on tree tunks, fences.
Diet	Insectivorous - an active hunter and feeds on invertebrates such as small insects.
CoR	Locally common
Biology/Breeding	Lays a clutch of 2 eggs

# Three-toed Skink Saiphos equalis



	FoM	Terrys Ck	Kittys Ck
2006-07 RESULTS	×	×	×
2016 RESULTS (FoM only)	$\checkmark$		
2017 RESULTS	$\overline{\mathbf{V}}$	×	×



Status	Protected
Other Common Names	Yellow-bellied three-toed Skink
Description	Snout to vent is typically 65mm. Grey-brown to dark brown above with a glossy sheen, sometimes with darker spots. Sides are darker, brown to black. Under-surface yellow to orange. A long tail as thick as the body and short limbs with only three very short toes. Limbs with three digits.
Habitat	Burrowing species – most common in moist forests under logs and rock in soil, also suburban gardens.
Diet	Insectivorous
CoR	Probably more common than the survey observations
Biology/Breeding	Burrows, usually under logs or rocks in soil or in litter piles. Common in coastal areas of eastern Australia. In urban areas they are often found in compost heaps and in the garden. When disturbed they can look like a snake, because they thrash about with their legs out of sight, trying to burrow to safety. This is one of only three reptile species in the world that are known to display geographic variation in reproductive mode. Different populations are: oviparous (egg-laying) with long (15-day) incubation periods; or oviparous with short (5-day) incubation periods; or viviparous (live-bearing; 0-day incubation periods).

Observations during this survey came from targeted reptile surveys- individuals observed after rolling embedded and decaying logs. (Photos at Field of Mars Reserve: Applied Ecology 2017)

#### Weasel Skink Saproscincus mustelinus



Observations during this survey came from targeted reptile surveys - individuals observed after rolling embedded and decaying logs. (Photos at Field of Mars Reserve: Applied Ecology 2017)

Status	Protected
Other Common Names	None
Description	Snout to vent is typically 65mm. Light brown to golden above, with scattered paler flecks. Lateral surface (sides) similar, but with a distinctive cream-white spot at the corner of the eye and an orange-red dorsolateral hip-stripe that runs above the hind limbs to the base of tail and continues over much of its upper surface. Underneath white with yellowish flush to abdomen. Body size up to 6.5 cm.
Habitat	Surface active species – most common in moist forests, also suburban gardens.
Diet	Insectivorous
CoR	Probably more common than the survey observations
Biology/Breeding	Surface active; usually only seen amongst leaf litter or ground debris at dusk or shortly after dark on warm nights. It feeds on small invertebrates. Females lay up to four eggs per clutch, sometimes in a communal nest containing the eggs of numerous females

Red-bellied Black Snake Pseudechis porphyriacus



Status	Protected

Other Common Names	Black Snake
Description	Body black and shiny, underneath red to white often extending along the side. Up to 1.7 m long.
Habitat	Usually near streams, swamps or lagoon areas.
Diet	Carnivore – primarily frogs but also other reptiles (including snakes), small mammals and birds.
CoR	More common than the survey observations suggest –contact with local residents suggests they are uncommon but widespread in suitable habitat.
Biology/Breeding	Live-bearer- gives birth to up to 20 live young.

Only two RBBS were observed during the survey. Both were large adults – one at the north end of Barton Park and the other deep within Terrys Creek corridor (Photos at Somerset Park-: Applied Ecology 2017)

	FoM	Terrys Ck	Kittys Ck
2006-07 RESULTS	$\overline{\checkmark}$	$\overline{\checkmark}$	×
2016 RESULTS (FoM only)	$\overline{\checkmark}$		
2017 RESULTS	$\overline{\checkmark}$	$\overline{\mathbf{V}}$	×

# Eastern Long-necked Turtle C

**Status** 

# Chelodina longicollis



Other Common Names	Snake-necked Turtle
Description	Carapace up to 28cm, black to brown. Neck is long, typically 60% of shell length.
	Females larger with deeper body.
Habitat	Broad range of freshwater aquatic habitats but is more abundant in shallow,
	ephemeral wetlands often remote from permanent rivers
Diet	Carnivore that feeds on a broad range of plankton, nekton and benthic macro-
	invertebrates, carrion, as well as terrestrial organisms that fall upon the water.
CoR	Appears to be nowhere abundant - this status is likely to be threatened in the
	future due to nest predation by foxes.
Biology/Breeding	It is relatively slow to mature (7–8 yrs for males and 10–12 yrs for females), lays

produce up to 3 clutches per year.

between 6 and 23 hard-shelled eggs during spring and late summer, and can

	FoM	Terrys Ck	Kittys Ck
2006-07 RESULTS	×	×	×
2016 RESULTS (FoM only)	$\overline{\checkmark}$		
2017 RESULTS	×	$\overline{\checkmark}$	×

**Protected** 

Only two LNT were observed during the survey. Both were near Epping Road basking on rocks along Terrys Creek (Photos at Terrys Creek -: Applied Ecology 2016)

#### 4.3 MAMMALS

Twenty-two species of mammal were recorded during the current survey, of these nine were microbats and six are introduced species. Mammal observations includes seven threatened species and two locally significant species (the Swamp wallaby and Long-nosed bandicoot).

Species profile information from: <sup>1</sup> Department of Environment and Heritage Protection www.ehp.qld.gov.au

<sup>2</sup>Australian Museum <a href="https://australianmuseum.net.au">https://australianmuseum.net.au</a> <sup>3</sup> <a href="https://www.environment.nsw.gov.au">https://www.environment.nsw.gov.au</a>

#### Trichosurus vulpecula Common Brushtail Possum



Status	Protected
<sup>1</sup> Other Common Names	Brush-tailed Possum
Description	It is a large possum with a bushy tail and pointy ears. Usually silvery grey in colour with a black band across the snout, they have a white to brownish-yellow belly. Adults can weigh around 1.5-4 kg. The combined head and body length is between 35 and 55 cm and tail length is 25-40 cm.
Habitat	Urban areas, forests and woodlands and heath.
Diet	In the wild, the Common Brushtail Possum's diet consists of leBirds, blossoms and fruits, also insects, eggs and meat may also be eaten infrequently. In suburbia the diet becomes more opportunistic and will eat a variety of other foods.
CoR	Common- widespread
Biology/Breeding	Nocturnal -retreats to a hollow or similar during the day. Breeds throughout the year, with the majority of births occurring between March and November. Females reach sexual maturity of approximately one year and males in their second year. A single furless young is born after a 17.5 day gestation, weighing 200 mg and measuring approximately 15 mm. It makes its first pouch exit at around 121 days and permanently leBirds the pouch at around 150 days.

Terrys Ck

 $\overline{\mathbf{V}}$ 

 $\overline{\checkmark}$ 

Kittys Ck

 $\overline{\mathbf{V}}$ 

 $\overline{\mathbf{V}}$ 

Common Brushtail Possums were regularly captured on remote cameras deployed during the survey revealing the wide variety of habitats they persist in. They were also one of the most common species detected by hairtubing. These remote techniques were more successful in detecting the species than spotlighting.



# Common Ringtail Possum *Pseudocheirus peregrinus*



	FoM	Terrys Ck	Kittys Ck
2006-07 RESULTS	$\checkmark$	$\overline{\checkmark}$	$\checkmark$
2016 RESULTS (FoM only)	$\checkmark$		
2017 RESULTS	$\overline{\checkmark}$	$\overline{\checkmark}$	$\overline{\checkmark}$

Common Ringtail Possums were one of the most commonly observed species during spotlighting – seen here under a red filter at Pembroke Park (Photos at Terrys Creek -: Applied Ecology 2017). They were also detected by remote cameras..

#### Status Protected

Ringtail Possum
Body 300 mm - 350 mm, Tail 300 mm - 350 mm, weight 700 - 1100 g. Short rounded ears, rounded head with dlightly bulging eyes, variable grey to nearblack back, sometimes tinged red-orange, white to red-orange below; red-orange legs. Tapering prehensile tail with a white tip, naked underside, furred above. Carried in coil when not used.
Exclusively tree-dwelling, the Common Ringtail Possum lives in in forests, woodlands, rainforests, dense scrub and suburban gardens
Herbivore-eats a variety of leBirds of both native and introduced plants, as well as flowers and fruits. By eating its own faecal pellets, it digests its food twice to extract the maximum amount of nutrients.
Widespread, common
During the day, the Common Ringtail Possum sleeps in its spherical nest or 'drey' made from grass and shredded bark. It builds the drey in a tree hole, tree fork or dense vegetation, and several individuals may share the one nest. The majority of the young are born between May and July. The average litter is made up two young and very occasionally triplets. They leave their mother's pouch at 120–130 days. However, lactation usually continues until 180–220 days after birth. When the mother is feeding, the male carries the young on his back and cares for them.





01 FAUNA SURVEY RESULTS |

#### Grey-headed Flying-fox Pteropus poliocephalus FED-V



GHFF were one of the most commonly observed species during spotlighting. They were seen feeding in all corridors in response to flowering events and feeding in figs in Kittys Creek and Privet along Buffalo Creek and Terrys Creek.

### **THREATENED SPECIES**

	FoM	Terrys Ck	Kittys Ck
2006-07 RESULTS	$\overline{\checkmark}$	$\overline{\checkmark}$	$\overline{\checkmark}$
2016 RESULTS (FoM only)	$\overline{\checkmark}$		
2017 RESULTS	$\overline{\checkmark}$	$\overline{\checkmark}$	$\overline{\checkmark}$

Status			Threatened	
	3	Other Common	Erwit Bot	

Status	Tilleateneu
<sup>3</sup> Other Common Names	
Description	Largest Australian bat, with a head and body length of 23 - 29 cm. It has dark grey fur on the body, lighter grey fur on the head and a russet collar encircling the neck. The wing membranes are black and the wingspan can be up to 1 m. It can be distinguished from other flying-foxes by the leg fur, which extends to the ankle.
Habitat	Subtropical and temperate rainforests, tall sclerophyll forests and woodlands, heaths and swamps as well as urban gardens and cultivated fruit crops.
Diet	Nectar and pollen of native trees, in particular Eucalyptus, Melaleuca and Banksia, and fruits of rainforest trees and vines. Also gardens and crops.
CoR	Widespread- observed feeding in most corridors – particularly in response to flowering events
Biology/Breeding	Roosting camps are generally located within 20 km of a regular food source and are commonly found in gullies, close to water, in vegetation with a dense canopy. Individual camps may have tens of thousands of animals and are used for mating, and for giving birth and rearing young. Annual mating commences in January and conception occurs in April or May; a single young is born in October or November. Site fidelity to camps is high; some camps have been used for over a century. Can travel up to 50 km from the camp to forage; commuting distances are more often <20 km

### Long-nosed Bandicoot

#### Perameles nasuta



Status	Protected

3	Other Common
	Names
	Description

#### None

Nocturnal marsupial of medium size. Adults range from 310 - 425 mm in head and body length, tail length varies from 120 - 155 mm and body weight may vary from 850 - 1100 grams. Males are larger than females. Colour is typically dark, greyish-brown above and creamy white below. The forefeet and upper surfaces of the hindfeet are also creamy white. The muzzle is long and pointed and the ears are distinctly larger and more pointed than short-nosed bandicoots of the genus *Isoodon*.

# Habitat

#### Lives in forests and woodlands, and heath

Diet

Forages mainly at or after dusk, digging for invertebrates, fungi and tubers. The conical holes it leBirds in the soil are often seen on tracks

CoR

# Common in FoM and Pembroke Park and lower numbers north of Epping Road – absent elsewhere

Biology/Breeding

Shelters during the day in a well-concealed nest based on a shallow hole lined with leBirds and grass, sometimes under debris, sometimes hidden with soil and with the entrance closed for greater concealment. Mating takes place at night and may occur throughout the year in the Sydney region, although there is a trough in breeding activity from late autumn (April) to mid-winter (June). Has a very high reproductive capacity. There are 8 teats in the pouch and litter sizes range from one to five but usually two to three. Birth takes place during the daylight hours after a gestation of only 12.5 days. The young are carried in the pouch for 50 to 54 days and are then left in the nest. When the young are

about 50 days old the mother may mate again and produce another litter several days after the previous one has been weaned. In good years, females may produce up to 4 litters. Female bandicoots may begin breeding at about four months of age and males at about five months.



Despite evidence the species is common in Pembroke Park and Field of Mars Reserve only two individuals were observed during spotlighting.

Remote cameras and indirect evidence (such as conical diggings typical of the species (bottom left) were the best techniques for detecting the presence of the species and understanding their distribution within the reserves.

Bandicoot scats at FoM (top left) and a dead LNB (centre) on the Buffalo Creek Boardwalk (2017)





### Short-beaked echidna

# Tachyglossus aculeatus



SBE were detected by remote cameras in Field of Mars Reserve and in Somerset Park (image below), by spotlighting in Pembroke Park and during a diurnal survey in Forrester Park (Pictured left and below)



FoM Terrys Ck Kittys Ck  $\overline{\mathbf{V}}$ X × 2006-07 RESULTS X 2016 RESULTS (FoM only) V  $\overline{\mathbf{V}}$ × 2017 RESULTS

#### **Status Protected**

<sup>2</sup> Other Common	None
Names	
Description	Easily recognised by its sharp spines, short legs and long snout.
Habitat	forests and woodlands, heath, grasslands and arid environments.
Diet	Breaks into ant and termite nests and catches its prey by flicking its long sticky
	tongue in and out. It also catches a lot of dirt in the process and this is expelled in
	the droppings.
CoR	Moderately common
Biology/Breeding	the Short-beaked Echidna is an egg-laying mammal or monotreme and lays one
	egg at a time. The eggs hatch after about 10 days and the young, emerge blind
	and hairless. Clinging to hairs inside the mother's pouch, the young echidna
	suckles for two or three months. Once it develops spines and becomes too
	prickly, the mother removes it from her pouch and builds a burrow for it. It
	continues to suckle for the next six months.

# Sugar Glider Petaurus breviceps



This species was detected by hairtube samples in the Terrys
Creek corridor and in Field of Mars Reserve. Targeted surveys as
a follow up to hair tubing failed to detect the species indicating
they are likely to be persisting in low numbers.
Indirect evidence such as old chew marks at Field of Mars

Indirect evidence such as old chew marks at Field of Mars Reserve (right) indicates there may have been a higher density of animals in the past.

of	

Status	Protected
<sup>2</sup> Other Common	None
Names	
Description	Small arboreal marsupial- head-body length of 16 – 21 cm and a 16 – 21 cm tail.
	Adults weigh 100 – 160 grams, with males slightly heavier than females. The
	body is covered with grey to brown fur with a prominent dark dorsal stripe that
	extends to the forehead. Its tail is long, well-furred and prehensile. It has a
	membrane extending from its fifth finger to its ankle enabling it to glide up to 50
	m between trees.
Habitat	Occurs in forest & woodland where suitable hollows are available
Diet	7 71 1 1
	eucalypt sap it leBirds distinctive "glider chews" on trees.
CoR	Uncommon– Corymbia gummifera and Acacia decurrens are potentially
	important local species for Sugar gliders
Biology/Breeding	The Sugar Glider is most active at night, sleeping by day in nests made of leBirds
	in tree hollows. Groups of up to seven adults and their young may form a 'clan'
	and share a nest. Among their own clan they are playful and social but will
	defend their territory aggressively and noisily if threatened by other animals or
	approached by Sugar Gliders from a different clan. Dominant males mark other
	clan members and the territory around the nest with secretions from scent
	glands on their chest. The Sugar Glider commonly gives birth to twins, which
	remain in the pouch for just over two months. They then leave the nest to forage
	for food, usually with their mother.

# Swamp Wallaby Wallabia bicolor



Status	Protected
<sup>2</sup> Other Common	Black Wallaby
Names	
Description	Upper body fur dark brown with underparts yellow to orange-brown. Face dark, often with a white stripe. Hops with head and shoulders low, and tail held horizontal. Body up to 85 cm, tail up to 86 cm.
Habitat	Forest, woodland and heath where there are patches of dense undergrowth for cover during the day
Diet	Swamp Wallabies feed on the leBirds of shrubs, ferns, fungi and grasses.
CoR	Uncommon to locally common
Biology/Breeding	A solitary species, home ranges often overlap substantially. Breeding occurs
	throughout the year. The pouch life of each joey is eight to nine months,
	although they may continue to suckle until 15 months of age.

This species was detected by a variety of techniques and appears to be well established (and breeding) south of Epping Road in the Terrys Creek corridor at Pembroke Park. It occurs in low densities in Field of Mars Reserve. Wallaby tracks (pictured overleaf) were observed under the bridge and wallaby scats were found in Barton Park. The open woodland across much of FoM does not provide the refugia this species requires. It is likely to utilize the moister bush and weed thickets on the southern side of the reserve. Wallabies were detected by remote cameras in Portius Park and wallaby scats were collected in Martin Park.



Swamp wallaby tracks under the Pidding Road Bridge between the Field of Mars Reserve and Barton Park.

Swamp wallaby scats below.



# 4.3.1 MICROBATS

# White-striped Free-tailed Bat



#### Austronomus australis

	FoM	Terrys Ck	Kittys Ck
2006-07 RESULTS	$\overline{\checkmark}$	$\overline{\checkmark}$	×
2016 RESULTS (FoM only)	$\overline{\checkmark}$		
2017 RESULTS	$\overline{\checkmark}$	$\overline{\checkmark}$	<u> </u>

 $Austronomus\ australis\ -\ White-striped\ Free-tailed\ Bat\ (Photo\ Michael\ Pennay,\ \underline{http://bie.ala.orq.au})$ 

NSW status:	Protected
Distribution:	Most of Australia, except for Tasmania and northern Australia (north of tropic of Capricorn)
City of Ryde	Widely distributed, mainly in larger reserves
Distinguishing	Large distinctive species with white stripes along the sides of the belly and on to the
features:	wings. Some individuals have white patches on the chest. Prominent throat pouch present in both sexes.
	Very low frequency echolocation makes this one of the few microbats with an audible call – heard as a regular metallic ting ting ting ting
Habitat:	Urban areas, forest, woodland, shrubland, open agricultural landscapes with scattered trees. In summer they move south to cooler areas, in the north they tend to forage later in the night. Migration is driven by average minimum temperature of the area – below 21°C to dissipate heat generated by flying.
Roosting:	Tree dwellers, roosting in small groups up to 25, usually less than 10, often solitary. Maternity colonies up to 300, usually in large trunk cavities with multiple entrances, sometimes sharing with possums but rarely with other microbats. Become torpid but do not hibernate.
Foraging:	Fast flying species to 60km/h, poor manoeuvrability, usually catch prey 50m or more above the ground. Very agile on the ground, but prefer to climb something before taking off.
Diet:	Moths, beetles, grasshopper, also ants and non-flying beetles which they catch on the ground.
Reproduction:	Copulate, ovulate, fertilise late August. Young born December to January, young are weaned by May, and females are sexually mature by August.

109 FAUNA SURVEY RESULTS |

#### Chalinolobus gouldii Gould's Wattled Bat



	FoM	Terrys Ck	Kittys Ck
2006-07 RESULTS	$\checkmark$	$\checkmark$	×
2016 RESULTS (FoM only)	$\checkmark$		
2017 RESULTS	$\overline{\mathbf{V}}$	$\overline{\mathbf{V}}$	<b>V</b>

Photo:: weekendnotes.com

NSW status:	Protected
Distribution:	Throughout Australia, except Cape York Peninsula and Nullabor Plain
City of Ryde	Widely distributed throughout LGA, most commonly recorded species
Distinguishing	Fur is brown on the back and belly, with blackish fur on the head and shoulders.
features:	Muzzle is short, ears are short and broad, and there is a large lobe of skin (wattle) at
	the corner of the mouth, and a secondary long lobe along the lower lip.
	Often emerge early after sunset while there is still a lot of light. Vulnerable to
	predation by owls, falcons, butcherbirds, currawongs, feral cats
Habitat:	Found from alpine regions to tropical rainforests, eucalypt forest, woodland,
	shrubland, agricultural landscapes and urban areas.
Roosting:	Most commonly in tree hollows, especially river red gums and cypress pine, but also
	buildings and other roost sites. Males are usually solitary, females form colonies up
	to 80, generally less than 40, depending on the roost size. Hibernate in cooler areas,
	torpor in other areas. Use torpor to regulate water loss in arid areas. Alternate daily
	between roost sites within a small area.
Foraging:	Usually forage 5-10km from the roost site, but can forage up to 15km away. Fast agile
	fliers up to 36km/h, feeding just below or within the lower level of the tree canopy,
5	along forest edges and creeklines.
Diet:	Moths and bugs, also winged ants, cockroaches, stoneflies, katydids, field crickets,
	cicadas, beetles, flies, caterpillars.
Reproduction:	Copulate May to June, female stores sperm over winter, ovulate and fertilise late
	August. Usually bear twins, young are born in late September in the north, becoming
	later further south, until late November. Young reach adult size and independence in
	6 weeks.

# Chocolate Wattled Bat

# Chalinolobus morio



	FOM	Terrys Ck	Kittys Ck	
2006-07 RESULTS	$\checkmark$	×	$\overline{\checkmark}$	
2016 RESULTS (FoM only)	$\checkmark$			
2017 RESULTS	$\checkmark$	×	$\checkmark$	

# Photo Michael Pennay <a href="http://bie.ala.org.au">http://bie.ala.org.au</a>

NSW status:	Protected
Distribution:	Southern Australia, including Tasmania, along east coast north to Townsville, with several isolated inland populations
City of Ryde	Sparsely distributed throughout LGA, not a common species
Distinguishing	Fur is uniform milk chocolate brown on the back and belly, sometimes paler on the
features:	belly. Head is steeply domed with a short muzzle and a distinct ridge of fur across the
	muzzle. Ears are short and broad, and a small lobe (wattle) at the corner of the
	mouth, but the secondary long lobe along the lower lip is semicircular and easily
	seen.
	Usually the last to enter hibernation and the first to emerge in spring.
Habitat:	Rainforests, eucalypt forest, woodland, shrubland, and water courses in inland areas.
	Prefer continuous forest to small patches.
Roosting:	Roost in tree hollows, houses, under bark, in fairy martin nests, culverts, bridges and
	cBirds (in some areas), but mostly in trees. Males are usually solitary, females form
	colonies of 6 to 70, although larger colonies will develop in buildings. Alternate daily
	between roost sites within a small area.
Foraging:	Usually forage up to 5km from the roost site, using the same area each night. Mostly
	forage in the open zone between the top of the understorey and the canopy. Flight is
	usually fast and direct (up to 28km/h), often using a gliding attack combined with
	sudden vertical drops.
Diet:	Moths and bugs, also termites, flies, bugs, ants, lacewings and wasps. Choice of prey
	tends to reflect the availability of aerial insects.
Reproduction:	Copulate autumn to winter, young are born late spring to early summer. Lactation is
	complete by early February.

#### Miniopterus orianae oceanensis NSW-V Eastern Bentwing-bat



	FoM	Terrys Ck	Kittys Ck
2006-07 RESULTS	×	×	×
2016 RESULTS (FoM only)	×		
2017 RESULTS	$\checkmark$	$\checkmark$	$\overline{\checkmark}$

**THREATENED SPECIES** 

Photo: Flora and Fauna Research Collective

NSW status:	Vulnerable
Distribution:	East coast of Australia, from Cape York Peninsula to Castlemaine, Victoria
City of Ryde	Sparsely distributed in the east of the LGA, mainly around Parramatta River
Distinguishing	Dark reddish brown to dark brown fur on its back, slightly paler on its belly. Muzzle is
features:	short, with a domed head. The bent-wing name comes from its unique anatomy -
	with on the third 'finger' of its wing the last bone is four times longer than the middle
	one, giving a bent appearance.
Habitat:	Rainforests, wet and dry schlerophyll forest, open woodland, and open grasslands.
Roosting:	Cave dwelling, but also use abandoned mines and culverts. Populations are centred
	on a maternity cave that is used annually. Each population disperses to other cBirds
	during the rest of the year. In the south, bats overwinter in hibernation cBirds, while
	in the north they remain active and forage nightly.
Foraging:	High flying species that forages from just above the canopy to many times canopy
	height. Also open areas where they forage just above the ground. Fast flying with
	swift shallow dives, foraging long distances from the roost site (up to 65km in one
	night).
Diet:	Moths, also flies, cockroaches, and beetles.
Reproduction:	Mating occurs May to June, conception occurs but implantation is delayed till August.
	Up to 100,000 females congregate in October into maternity colonies, and give birth
	December to January. Young are left in creches while the mothers forage. They can
	fly by 7 weeks, reach adult size and are weaned by 10 weeks. The mothers then
	disperse to their winter roost, followed by a mass exodus of juveniles, and the
	maternity colony is deserted by April.

# Ride's Free-tailed Bat

# Mormopterus ridei



	FoM	Terrys Ck	Kittys Ck
2006-07 RESULTS	×	×	×
2016 RESULTS (FoM only)	×		
2017 RESULTS	$\overline{\checkmark}$	$\overline{\checkmark}$	$\overline{\mathbf{V}}$

Photo Lindy Lumsden in Australian Bats 2<sup>nd</sup> Ed, Sue Churchill 2008

NSW status:	Protected
Distribution:	Eastern coastal Australia, from Cape York Peninsula to Geelong, Victoria, and along the Murray River
City of Ryde	Widely distributed throughout LGA, a commonly recorded species
Distinguishing features:	Medium sized species, fur on the back is usually a rich brown colour with a light creamy base to the hairs, belly fur is slightly paler. The skin of the face, ears and wing is dark grey.
	The common name is derived from a length of "free" tail, projecting beyond the end of the uropatagium – the membrane that connects the base of the tail to the hind legs.
Habitat:	Rainforests, tall open forest, river red gum and yellow box woodland, riparian open forest, and dry sclerophyll forest.
Roosting:	Most commonly in tree hollows and under bark, also buildings and cracks in posts.  Colonies up to several hundred, and will share with other microbat species, eg.  Chalinolobus gouldii, Scotorepens orion.
Foraging:	Usually forage in spaces between trees, active in riparian habitats.
Diet:	Bugs, flies and beetles, with some ants, moths and spiders.
Reproduction:	Young are born in November, usually single. Lactation occurs until mid to late January when young are free flying.

#### Large-footed Myotis Myotis macropus NSW-V









Photos: Applied Ecology- Meredith Brainwood

NSW status:	Vulnerable
Distribution:	Primarily coastal, from Kimberleys around northern and eastern Australia Cape York
	Peninsula to Victoria, and along the Murray River
City of Ryde	Widely distributed throughout LGA, a commonly recorded species
Distinguishing	Distinguished by its disproportionally large feet, over 8mm long, greater than half the
features:	length of the tibia, giving rise to the common name for the species. Fur colour varies
	from dark grey to reddish brown.
Habitat:	Strong association with streams and permanent waterways, mostly in flat to
	undulating country, and usually vegetated rather than cleared, but will live anywhere
	as long as it is near water.
Roosting:	Near water in cBirds, tree hollows, among vegetation, bridges, old mines, tunnels,
	culverts, stormwater drains.
Foraging:	Usually forage in spaces between trees, active in riparian habitats.
Diet:	Bugs, flies and beetles, with some ants, moths and spiders.
Reproduction:	Young are born in November, usually single. Lactation occurs until mid to late January
	when young are free flying.

# a Long-eared Bat Nyctophilus sp

for example:

#### Nyctophilus geoffroyi **Lesser Long-eared Bat**



Nyctophilus geoffroyi Photo Meredith Brainwood

NSW status:	Protected
Distribution:	Throughout NSW and most of Australia, except for east coast of northern
	Queensland
City of Ryde	Widely distributed throughout LGA, a very commonly recorded species
Distinguishing	Distinguished by its very long ears, light grey fur over the back, and distinctly lighter
features:	often grey fur on the belly. Has ears that join across the top of the head, and a high
	muzzle ridge with a distinctive "Y" shaped groove.
Habitat:	Widespread in wet to dry sclerophyll forests, woodlands, grasslands, mangroves,
	agricultural and urban areas.
Roosting:	Common in crevices, under lifting and peeling bark, in tree hollows, fairy martin
	nests, and buildings. Usually roost alone or in small groups of two or three, but
	maternity colonies of 10 to 15. Occasionally in cBirds.
Foraging:	Slow and highly manoeuvrable flyers, foraging close to vegetation and into the
	canopy. Flight is characterised by sharp and sudden changes in direction.
Diet:	Moths, crickets and grasshoppers, but also ants, spiders, beetles, cockroaches, bugs,
	flies and lacewings.
Reproduction:	Mating starts in April, females store sperm till spring. Usually twins, born in October
	to November, young can fly by December, and weaned by early February.

115 FAUNA SURVEY RESULTS |

# Yellow-bellied Sheath-tailed Bat



# Saccolaimus flaviventris

NSW-V

	FoM	Terrys Ck	Kittys Ck
2006-07 RESULTS	×	×	×
2016 RESULTS (FoM only)	×		
2017 RESULTS	$\overline{\checkmark}$	×	$\overline{\checkmark}$

**THREATENED SPECIES** 

Photo: Luke Hogan Queensland Herbarium, DSITIA, 2002

NSW status:	Vulnerable

TTOTT Status:	· · · · · · · · · · · · · · · · · · ·
Distribution:	Throughout NSW and most of Australia, except for southern WA and western SA.
City of Ryde	Widely distributed throughout LGA, a commonly recorded species
Distinguishing	Large species with shiny black fur on the back and bright white, cream or yellow fur
features:	on the belly. Males have a throat pouch; no wing pouch in either sex.
Habitat:	Widespread in wet to dry sclerophyll forests, woodlands, grasslands, mangroves, agricultural and urban areas. Migrate to southern Australia in January to April – only recorded here during this period.
Roosting:	In large tree hollows in mixed sex groups, usually around six but up to 30.
Foraging:	Fast and straight flyers, usually above the canopy but lower in open spaces.
Diet:	Beetles, crickets and grasshoppers, also leafhoppers, shield bugs, wasps, and flying ants.
Reproduction:	Mating starts in August, single young is born in December to March, but usually weaned by March.

#### Vespadelus darlingtoni Large Forest Bat



	FoM	Terrys Ck	Kittys Ck
2006-07 RESULTS	×	×	×
2016 RESULTS (FoM only)	×		
2017 RESULTS	×	×	$\overline{\checkmark}$

### Photo Robert Bender

NSW status:	Protected
Distribution:	Along the Great Dividing Range from Gold Coast to Adelaide Hills, SA
City of Ryde	Presumed to be widely distributed but rarely recorded in the LGA in the current study
Distinguishing	Distinctive Vespadelus species with long fur and comparatively large size, dark brown
features:	to rusty brown fur all over. Dark skin on the ears and wings.
Habitat:	Rainforest, wet to dry sclerophyll forests, open forest, woodlands, forested wetlands
	and regrowth areas.
Roosting:	Found in tree hollows, usually smooth barked species, and 15-20m above the ground.
	Solitary males, colonies of 5 or 6 females, but up to 80 bats. Sexes do not share
	roosts; also found occasionally in older buildings
Foraging:	Less manoeuvrable than most <i>Vespadelus</i> species. Fly fast and avoid cluttered
	regrowth, foraging mainly in the spaces between trees, or between the canopy and
	the understorey. Flight is characterised by rapid wing beats that are interrupted by
	gliding changes in direction to catch insects.
Diet:	Ants, beetles, bugs, flies and moths and spiders. Adapted to cool climates, able to
	forage during mild winters
Reproduction:	Mating in March, females store sperm till spring. Single young, born in late November
	to December, and weaned by early February.

117 FAUNA SURVEY RESULTS |

# 4.4 INTRODUCED MAMMALS

# Black Rat Rattus rattus



	FoM	Terrys Ck	Kittys Ck
2006-07 RESULTS	$\checkmark$	$\overline{\checkmark}$	$\checkmark$
2016 RESULTS (FoM only)	$\checkmark$		
2017 RESULTS	$\overline{\checkmark}$	$\overline{\mathbf{V}}$	$\overline{\mathbf{V}}$

#### Status

Status	
<sup>2</sup> Other Common Names	Roof rat, Ship rat
Description	Black Rat is usually brown or grey. A distinctive characteristic of rats that helps distinguish them from similarly sized carnivorous marsupials is their front teeth: a pair of chisel shaped incisors with hard yellow enamel on the front surfaces. Other characteristics that identify a Black Rat from other rats include the following:
	<ul> <li>Long pointed head (can be more rounded in juvenile).</li> <li>Large thin ears (20mm+) which reach middle of eye when bent forward.</li> <li>Charcoal grey to black or light brown above, cream or white below; sleek smooth coat.</li> <li>Scaly tail, much longer than head and body.</li> </ul>
	Body 165-205 mm, Tail 185-255 mm, Weight 95-340 g.
Habitat	Urban areas, urban reserves
Diet	Omnivore - including seeds, fruit, stems, leBirds, fungi, and a variety of invertebrates and vertebrates
CoR	Widespread and abundant. Common even in the centre of largest corridors.
Biology/Breeding	The Black Rat is a prolific breeder. Females have litters of about five to ten young and may have up to six litters per year. The young are born blind but develop rapidly and are weaned after 20 days.

#### Cat Felis catus

During the survey cats were spotlighted, observed during the day and detected by remote cameras. They were also noted on the edges of reserves in several locations. It is likely that most of the cats observed or recorded by remote techniques were roaming domestic pets (as evidenced by lack of fear of observer, good body condition, collars)



Left – Cat, clearly domestic, investigating a bait canister, Strangers Creek

Below- another cat deep in the Field of Mars Reserve

	FoM	Terrys Ck	Kittys Ck
2006-07 RESULTS	$\overline{\checkmark}$	$\overline{\checkmark}$	$\overline{\checkmark}$
2016 RESULTS (FoM only)	$\checkmark$		
2017 RESULTS	<b>V</b>	$\overline{\checkmark}$	<b>V</b>



119 FAUNA SURVEY RESULTS | appliedecology

## Dog Canis lupus familiaris

Numerous dogs were observed during the survey. Most were on leash with their owners on defined tracks. Some dogs were off leash but were clearly domestic as evidenced by collars, demeanour and condition.

Scats were collected that were dog, and in all probability are wild dog. Grooming hairs in the scats were identified as dog and the scats contained prey items like birds, beetles, rabbits and seeds.



	FoM	Terrys Ck	Kittys Ck
2006-07 RESULTS	×	$\overline{\checkmark}$	$\overline{\checkmark}$
2016 RESULTS (FoM only)	×		
2017 RESULTS	×	$\overline{\checkmark}$	$\overline{\checkmark}$

#### House Mouse Mus musculus

House Mice were observed in the Terrys Creek corridor during spotlighting on 2 occassions . The species was not captured on remote cameras nor detected by hairtubes.

	FoM	Terrys Ck	Kittys Ck
2006-07 RESULTS	$\checkmark$	$\overline{\checkmark}$	×
2016 RESULTS (FoM only)	×		
2017 RESULTS	×	$\overline{\checkmark}$	×

#### Oryctolagus cuniculus Rabbit

	FoM	Terrys Ck	Kittys Ck
2006-07 RESULTS	$\checkmark$	$\checkmark$	×
2016 RESULTS (FoM only)	$\checkmark$		
2017 RESULTS	<b>✓</b>	$\overline{\checkmark}$	×




Rabbits were commonly observed along the eastern boundary of Pembroke Park, the northern boundary of Pidding Park and along Wellington Road at Field of Mars Reserve. They were also detected by remote camera and in hairtubes.

# Red Fox Vulpes vulpes



This introduced predator was directly observed (young cub above in Barton Park 2017), captured on remote camera (right, with unidentified prey) and detected and identified by hairtubes and scat collection numerous times across all three corridors.



# Status Introduced, predation identified as Key Threatening Process

Fox, European fox
Body red or sandy coloured with thin black legs. Chin and throat are white. Tail
thick and often white at the tip. Body up to 74 cm, tail up to 45 cm.
Widely distributed- urban, rural, forested areas, arid zone
Omnivore- eats introduced animals such as the rabbit and native animals, also
insects and fruits.
Abundant , widespread
Primarily nocturnal the species emerges at dusk to hunt (although it can be seen during the day – particularly early morning). Both males and females are sexually mature at the age of one year. Litters, averaging four cubs, are born during August and September, and emerge from natal dens in late spring. The cubs move away from the family territory in late summer or autumn.

#### 4.5 OTHER SURVEY RESULTS

#### 4.5.1 SCAT COLLECTION

A total of 22 "carnivore" type scats were collected during the project. 19 of these scats were identified as fox scats and the contents analyzed by an expert in this field.

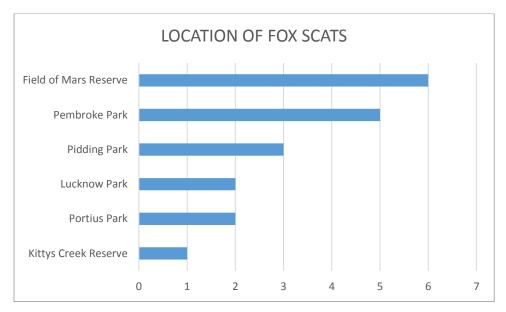


Figure 49 Location of fox scats collected

The remaining scats were identified as dog (wild -2 scats) and potentially a waterbird. Dog scats were collected in Field of Mars Reserve and Pembroke Park. Looking at fox scats only-vertebrate species were the most common diet items (Figure 51). Up to 4 diet items were identified in each of the scats (Figure 50).

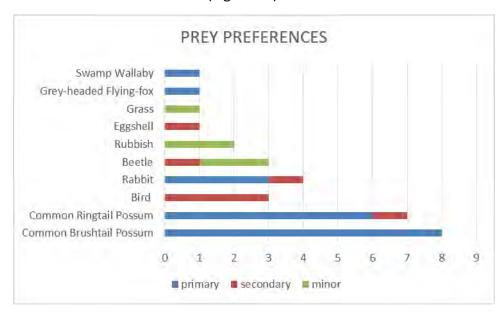


Figure 50 Indicative prevalence of each item in the scat where "Primary prey" has the highest content and Minor the lowest.

FAUNA SURVEY RESULTS | appliedecology

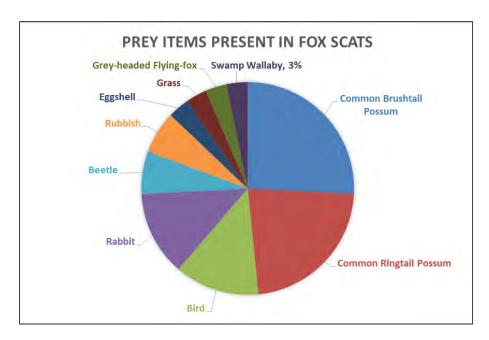


Figure 51 Proportion of scats containing a given prey item. Most scats contain more than one item.



Wild dog scats predominantly contained Common Ringtail Possum, Common Brushtail Possum and also bird, eggshell and beetles.



Figure 52 Wild dog scat in Pembroke Park – it predominantly contained Common Ringtail Possum

#### 4.5.2 HAIR AND PELLET ANALYSIS

36 samples of fur obtained from hairtubes baited with peanut butter, honey and rolled oats were analysed to determine genus/ species. Results are illustrated in Figure 53.

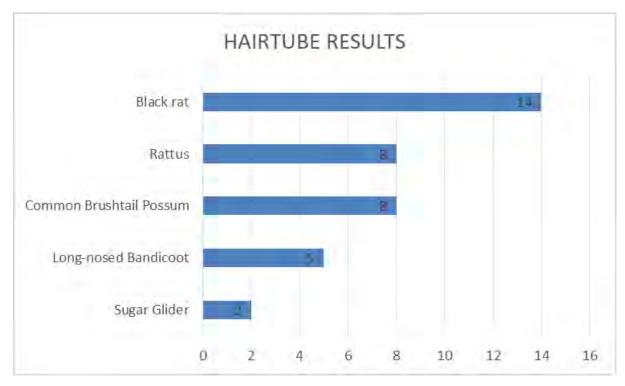


Figure 53 Hairtube hair analysis results

Four Powerful Owl pellets were collected. Three consisted solely of Common Brushtail Possum with the exception of one pellet which contained both Common Ringtail Possum and Common Brushtail Possum.

#### 4.5.3 FISH

Native fish were largely absent in the waterways of the subject sites. This may be a reflection of low rainfall the previous summer causing creeks to dry completely.

Four species of fish were detected during fish surveys and other inspections of Waterways.

These species are:

Small-mouthed Hardyhead Atherinosoma microstoma Buffalo Creek

Striped Gudgeon Gobiomorphius australis Pembroke Park

Long-finned Eel Anguilla reinhardtii Buffalo Creek (between Burrows

Park and Laurel Park)

Unidentified Eels – likely Sort-finned Eels (x2) Buffalo Creek, Field of Mars Reserve

Plague Minnow \* Gambusia holbrooki Field of Mars Reserve







Figure 55 Small-mouthed Hardyhead at Buffalo Creek

<sup>\*</sup>introduced species

#### 4.5.4 INVERTEBRATES

Invertebrate fauna surveys included timed searches in quadrats, with additional surveys conducted more generally throughout the reserves. These were supplemented with opportunistic sightings of invertebrates during other surveys. Quadrat searches involved 20 minutes of targeted searching through the quadrat for any invertebrates. This was specifically spent looking under rocks and logs, digging through the litter layer and surface of the soil, and looking through vegetation – under bark, on branches and in foliage. Effort was made to ensure enough time was spent in each area of invertebrate habitat.

#### Invertebrates in quadrats

There were considerably fewer taxa of invertebrates collected in any of the quadrats surveyed in spring compared to those surveyed in autumn (Figure 56). This can be attributed to the very dry weather conditions leading up to, and during the spring survey period. Soil biota were notably absent during the spring surveys.

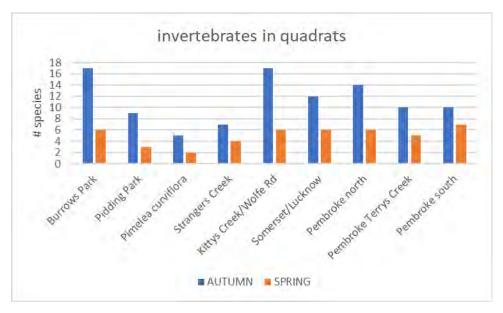


Figure 56 Invertebrate species richness in quadrats in 2017

Soil moisture, and ambient moisture in general has been linked with greater invertebrate diversity in similar studies (Ives et al, 2007). Riparian zones are significantly taxonomically richer than 'upland' non-riparian areas and that invertebrate assemblage structures are significantly different between these two habitat patch types, a pattern that was noted for the current study. Fire has also been found to significantly influence the taxonomic structure of invertebrate communities, although this relationship is poorly understood. The two quadrats that have been affected by fire are in Field of Mars Reserve, and are located outside a riparian zone. A consistently lower invertebrate taxa diversity was recorded in the Strangers Creek and Pimelea curviflora quadrats.

#### Invertebrates in corridors/reserves

Habitats that had undergone bush regeneration have also been found to have significant variation in invertebrate faunal structure, particularly within riparian zones. Again, this relationship is poorly understood, but may affect the rates of recovery for areas with significant weed infestations in riparian areas that are completely cleared during bush regeneration. The following tables summarise the invertebrates collected during timed quadrat searches and other surveys throughout each of the creek corridors.

Table 21 Numbers of families and taxa recorded in seasonal surveys in Terrys Creek corridor

TERRYS CREEK		AUT	AUTUMN		SPRING	
TAXONOMIC GROUP	COMMON NAMES	FAMILY	TAXA	FAMILY	TAXA	
Areneae	spiders	4	5	2	2	
Collembolae	springtails	1	2	0	0	
Blatodea	cockroaches	3	3	1	1	
Dipterae	true flies, mosquitos	2	2	2	2	
Hemiptera	true bugs	1	1	1	1	
Hymenoptera	ants, wasps, bees	4	10	3	3	
Isopoda	woodlice	3	3	0	0	
Lepidoptera	butterflies, moths	3	3	2	2	
Diplopoda	millipedes	2	2	1	1	
Isoptera	termites	3	2	2	2	
Oligocheata	earthworms	1	1	0	0	
Acari	ticks, mites	1	1	0	0	
Collembolae	springtails	1	2	0	0	
Coleoptera	beetles	2	2	1	1	
Neuroptera	antlions, lacewings	1	1	1	1	
		32	40	16	16	

Table 22 Numbers of families and taxa recorded in seasonal surveys in Buffalo Creek corridor

BUFFALO CREEK		AUTUMN		SPRING	
TAXONOMIC GROUP	COMMON NAMES	FAMILY	TAXA	FAMILY	TAXA
Diplopoda	millipedes	2	2	0	0
Aranea	spiders	4	9	1	1
Dipteria	true flies, mosquitos	3	4	1	1
Ephemeroptera	mayflies	1	1	0	0
Gastropoda	snails	1	1	0	0
Hemiptera	true bugs	7	7	6	6
Hydrophilidae	water beetles	1	1	0	0
Hymenoptera	ants, wasps, bees	3	4	1	1
Isoptera	termites	1	1	1	1
Lepidoptera	butterflies, moths	4	4	4	3
Megradrilacea	earthworms	2	3	1	1
Odonata	dragonflies/damselflies	5	6	0	0
		34	43	15	14

Table 23 Numbers of families and taxa recorded in seasonal surveys in Kittys Creek corridor

KITTYS CREEK		AUTUMN		SPRING	
TAXONOMIC GROUP	COMMON NAMES	FAMILY	TAXA	FAMILY	TAXA
Areneae	spiders	5	5	0	0
Collembolae	springtails	1	1	0	0
Blatodea	cockroaches	1	1	1	1
Dipterae	flies, mosquitoes	2	2	2	2
Hemiptera	true bugs	2	2	3	2

KITTYS CREEK		AUTUMN		SPRING	
TAXONOMIC GROUP	COMMON NAMES	FAMILY	TAXA	FAMILY	TAXA
Hymenoptera	ants, wasps, bees	3	5	3	4
Isopoda	woodlice	1	3	0	0
Lepidoptera	butterflies, moths	1	1	2	3
Diplopoda	millipedes	1	1	0	0
Isoptera	termites	1	1	2	2
Coleoptera	beetles	4	6	1	1
Chilopoda	centipedes	1	1	0	0
Odonata	dragonflies, damselflies	1	1	3	3
Pseudoscorpionida	pseudoscorpion	1	1	0	0
		25	31	17	18

#### Habitat use by invertebrates

To better understand the reduced invertebrate taxa, they were allocated to broad habitat preferences, based on where found and literature support. Soil biota formed the smallest component, possibly because many of these organisms are microinvertebrates. Greatest reductions in taxa were reported for leaf litter/under bark dwelling organisms. There was some reduction in canopy taxa as well, and both these trends may have been exacerbated by dry weather.

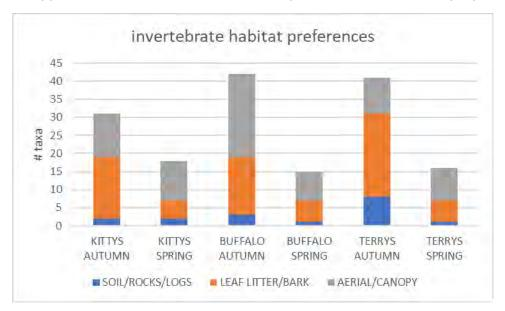


Figure 57 Habitat preferences for invertebrates recorded in surveys in 2017





Figure 58 Common Crows (Euploea core) and Blue Triangle (Graphium sarpedon) were frequently sighted during surveys – photographed here at Buffalo Creek.



Figure 59 A Potter Wasp (Vespirdae - Eumeninae) at work (left) and the finished product (right) on an old Blackbutt along Wellington Road, 2017.



Figure 60 Jumping Jacks or Bull (dog) Ants (Myrmecia nigrocinctata) are common throughout the study area. Photographed here at Barton Park 2017



Figure 61 (left) Bess beetles (centre) Brown stag beetles (Rysonnatus nebulosus) and (right) a large beetle larvae were common under decaying and embedded logs. Photographed here at Portius Park 2017

FAUNA SURVEY RESULTS |

#### **Dural Land Snail**

The Dural Land Snail (*Pommerhelix duralensis*) was recorded at several new sites in the northeastern part of the Parramatta LGA in recent surveys (Applied Ecology, 2017). This raised the question of potential habitat in City of Ryde LGA. The ecology of the DLS is poorly known, as is its distribution.

It has been described as having a strong affinity for communities in the interface region between shale-derived and sandstone-derived soils, with forested habitats that have good native cover and woody debris (Ridgeway et al, 2014). It is similar in appearance to the Cumberland Land Snail but is never found in the same area. The two species are parapatric, meaning they are found within the same region in potentially adjacent habitats but are restricted to specific habitats that do not significantly overlap (Clark 2005). Visually, DLS can be recognised by a pink "lip" on the underside of the shell.

Despite targeted searches, and perhaps because of unsuitably dry weather, the DLS was not located in the current study. Wet weather in summer provides the best conditions for finding this species.




Figure 62 Potential locations for the Dural Land Snail, based on soil and vegetation types

#### 5 SUMMARY OF FAUNA RESULTS

#### 5.1 Bird species richness, autumn and spring, 2017

#### **5.1.1** Creek corridors/reserves

For the current study in 2017, Bird species richness was greatest in Terrys Creek in spring, followed by Field of Mars Reserve (Figure 63). Diversity was greater in both these reserve corridors in spring, compared to autumn of the same year, in contrast to Buffalo Creek, where there were slightly fewer species in spring.

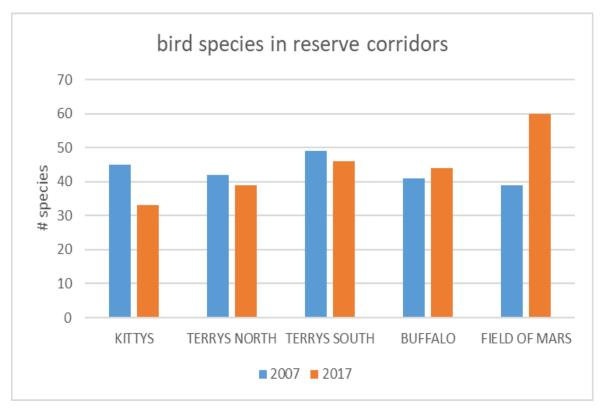


Figure 63 Bird species richness in reserve corridors in 2017

#### 5.1.2 Quadrats

Timed searches were conducted in each of the nine 20x20m quadrats, giving a consistent survey area and survey effort. Greatest diversity was reported in spring for the Somerset/Lucknow Park quadrat, closely followed by the more urban affected Pembroke south quadrat (Figure 64). There was no consistent pattern in diversity in the quadrats, with some reporting greater diversity in autumn and others in spring.

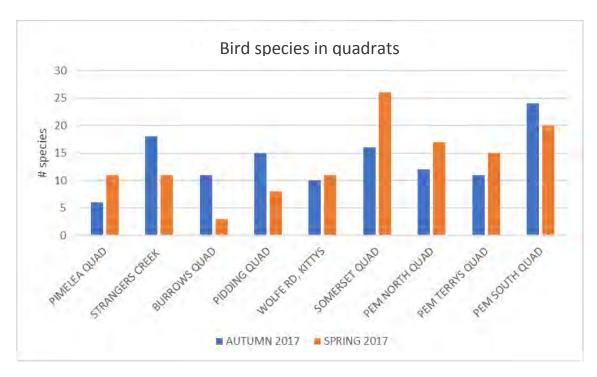


Figure 64 Bird species richness in quadrats in 2017

#### 5.2 Changes over time – 2007 to 2017

Data from the 2017 surveys was then compared with that reported in 2007 (Figure 65). Bird species richness recorded was greatest in Field of Mars Reserve in 2017, with an equivalent diversity reported by ACA for this reserve in 2016 (60 species). Diversity was lower for Kittys Creek in 2017, but roughly similar for the other sites surveyed.

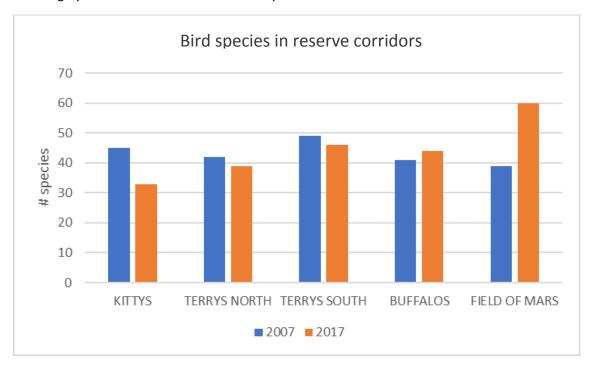


Figure 65 Bird species richness for reserve corridors from 2007 and 2017

### 5.3 Reptiles and Amphibians and mammal species richness

### 5.3.1 Reptiles and Amphibians

The greatest diversity of Reptiles and Amphibians was recorded in Terrys Creek southern section in 2007, and appears an anomaly as this is a highly urbanised part of this creek corridor (Figure 66). Elsewhere, diversity was greatest in Field of Mars Reserve consistently for the three years of survey data.

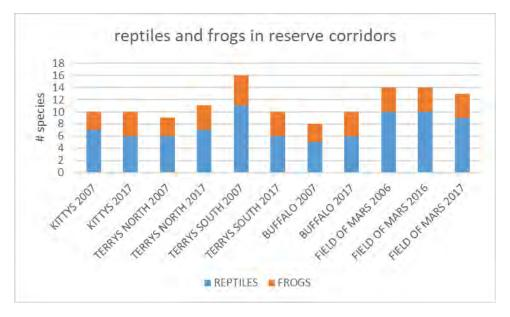


Figure 66 Reptiles and Amphibians species richness for reserve corridors from 2007 and 2017

#### 5.3.2 Mammalian fauna

There was a consistent trend of greater numbers of mammal species recorded in 2017 surveys for all reserves (Figure 67). Fewer introduced mammals were recorded in Field of Mars Reserve in 2017, while more introduced mammals were recorded in Terrys Creek southern section in 2017..

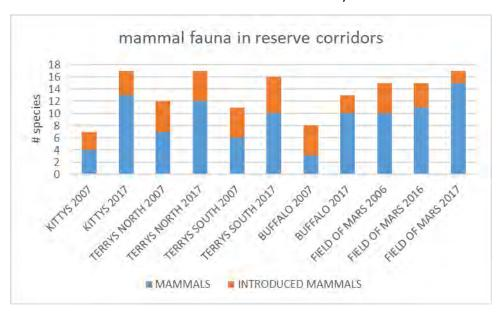


Figure 67 Mammalian fauna species richness for reserve corridors from 2007 and 2017

#### 5.4 Total vertebrate diversity

All of the data from the previous sections was then combined to give an understanding of the vertebrate fauna populations of each reserve corridor (Figure 68). Collectively, species richness was greatest in Field of Mars Reserve in 2016 and 2017, with around 90 species recorded in each survey. Of note is the unusually high diversity in Terrys Creek southern section for 2007. In reality, much of the perceived variations in diversity recorded may simply be an artefact of survey effort — better equipment, better analysis (especially for microbat species), and more time spent on the ground. What is apparent is that each reserve corridor supports a fairly consistent level of diversity, and they all make an important contribution to the conservation of native fauna in the City of Ryde LGA.

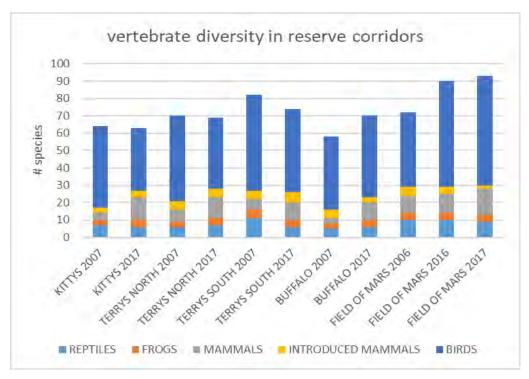


Figure 68 Vertebrate species richness for reserve corridors from 2007 and 2017

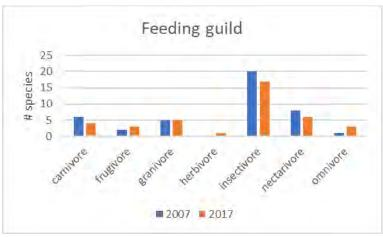


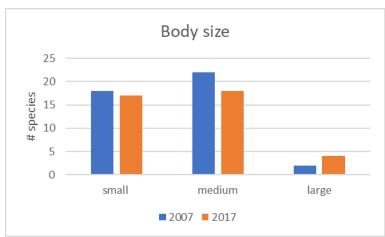
Figure 69 Variations in diversity recorded may simply be an artefact of survey effort

#### 5.5 What native birds live where

#### 5.5.1 Terrys Creek north section

Bird species were allocated to a series of categories for a range of life history characteristics. Bird fauna in the northern reserves of Terrys Creek Corridor is dominated by small to medium, sedentary and insectivorous species. In general, more species were recorded in each category in 2007 compared to 2017. Carnivores and nectarivores were well represented, and seasonal migrants were also present in low numbers. Extensive areas of forest with dense understorey exist in this reserve, providing good habitat for small birds.





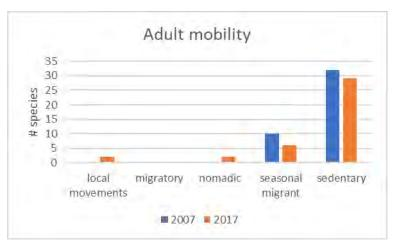




Figure 70 Feeding guilds, body size, and adult mobility patterns for Birds in Terrys Creek north section

### 5.5.2 Terrys Creek south section

Bird fauna in the southern reserves on Terrys Creek were dominated by insectivorous small and medium birds. Most of the other feeding guilds were also represented, and there were more frugivores and granivores in 2017 than 2007. Adult birds were predominantly sedentary, although there were a number of seasonal migrants present. Vegetation in this part of the corridor is more degraded, but still provides plenty of habitat resources.

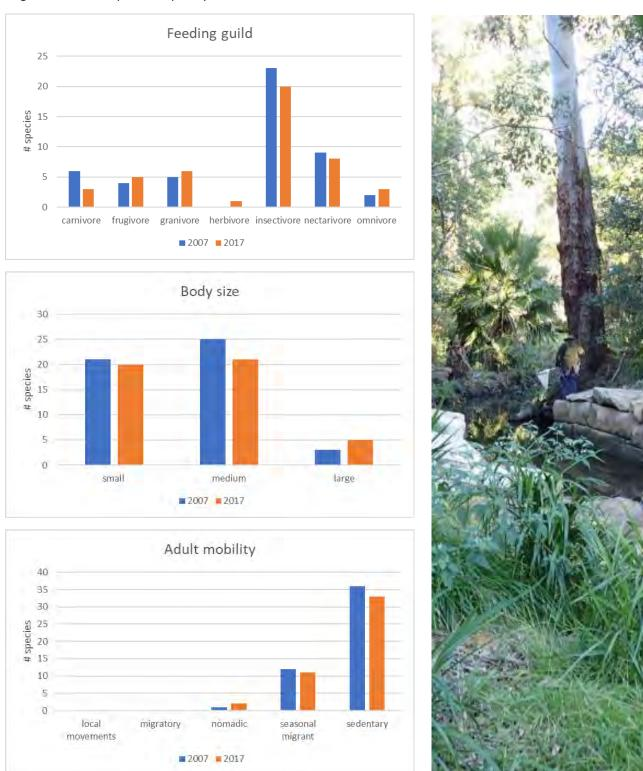
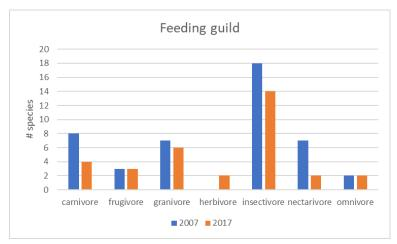
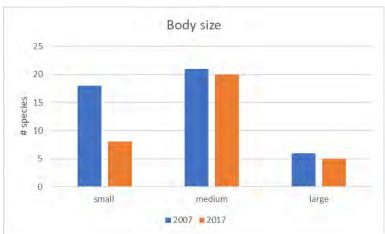


Figure 71 Feeding guilds, body size, and adult mobility patterns for Birds in Terrys Creek south section

### 5.5.3 Kittys Creek corridor

There were fewer species of birds recorded in Kittys Creek in 2017 than in 2007, overall and for each guild and category. Also, in 2007 birds flying overhead (Silver Gulls, Australian Pelicans etc) were included in the survey results. In 2017 these types of observations were excluded. Like the Terrys Creek corridor, Kittys Creek Birds was dominated by insectivores, with some carnivores, granivores and nectarivores. Birds were predominantly small to medium, although there were fewer species of small birds in 2017. Most species were sedentary, and the seasonal migrants recorded in 2007 were notably absent in 2017.





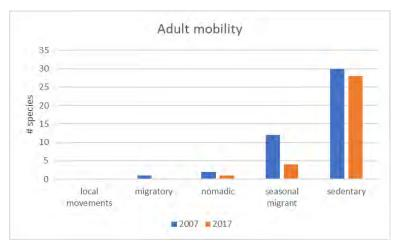




Figure 72 Feeding guilds, body size, and adult mobility patterns for Birds in Kittys Creek corridor

#### 5.5.4 Buffalo Creek corridor

Birds in the Lane Cove River catchment in the Ryde LGA follow a very similar pattern of predominantly insectivorous small to medium species that are most sedentary with some seasonal migrants. In this catchment, slightly more species were recorded in 2017 compared to 2007. Large areas of dense weeds are interspersed with newer and more established bush regeneration sites. Key issues for this corridor are the very narrow reserves along much of the creekline.

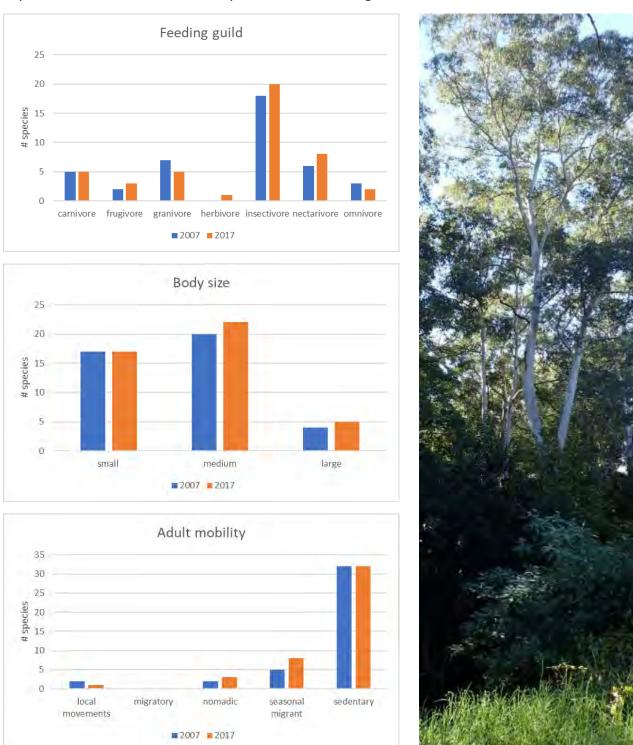
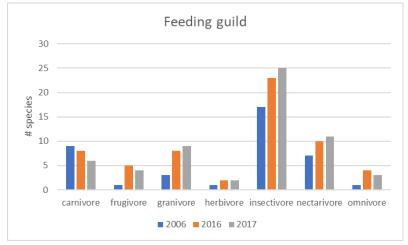
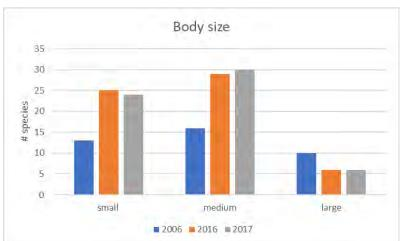


Figure 73 Feeding guilds, body size, and adult mobility patterns for Birds in Buffalo Creek corridor

#### 5.5.5 Field of Mars Reserve

Field of Mars Reserve has a much larger core bushland area, with good quality habitat, and had considerably more species of birds recorded, especially in 2016 and 2017. Despite this, the local Birds followed the same pattern as other reserves, with predominantly insectivorous small and medium birds that are sedentary or seasonally migratory. Other feeding guilds were also reasonably well represented in this reserve.





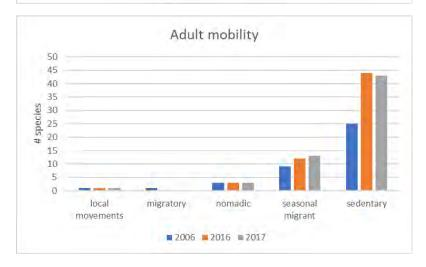




Figure 74 Feeding guilds, body size, and adult mobility patterns for Birds in Field of Mars Reserve

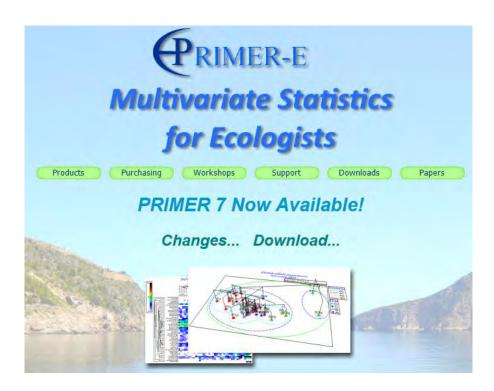
#### 6 COMPARISON WITH PREVIOUS SURVEYS

#### 6.1 Statistical analysis methods

Data was collated for each of the fauna groups assessed during this study, namely (i) Birds, (ii) Reptiles and Amphibians, and (iii) mammal fauna. We used PRIMER-e version 7 for analysis. This program is specifically designed to analyse large datasets with suites of species present at a number of sites. Datasets with large numbers of zeros for species not recorded at a given site are accommodated during pre-treatment of the data. Data was standardised by transforming to presence/absence to reduce any bias from different survey effort.

A similarity matrix for species at survey sites was calculated from this using Bray-Curtis similarity scores. Sample sites were grouped based on these similarity scores using a CLUSTER routine to produce a dendrogram that demonstrates similarity relationships between sites. Sites were compared based on when they were surveyed. Non-metric Multi-Dimensional Scaling (nMDS) was applied to the resemblance matrix to produce an nMDS plot. This grouped the sites based on the similarity between each site and every other site. The resulting network of relationships is then compressed into 2 dimensional space, which causes some "stress" to the visual representation. A stress of 0.11 or less indicates the 2 dimensional representation is a good approximation.

Dendrograms and nMDS plots provide a good visual overview of relationships between different groups of sites – in this case, 2007 (included FOM in 2016) and 2017 (included FOM in 2016). We then used Analysis Of Similarity (ANOSIM) to determine whether the level of difference is significant. This produces a global R statistic, which gives an indication of the degree of difference between sites (effectively the dissimilarity). The closer the global R statistic is to 1, the greater the difference in the suites of Birds present at the survey sites. The statistical significance of this value is also calculated – a value less than 5% equates with p < 0.05, and indicates that the difference is real.



#### 6.2 Birds 2007 to 2017

The bird fauna recorded at survey sites in 2006/7 was different to that recorded at the same sites in 2016/7. Clustering showed that sites surveyed in 2006/7 had birds that was more similar to other sites surveyed in that study than any sites surveyed in 2016/7 (Figure 75).

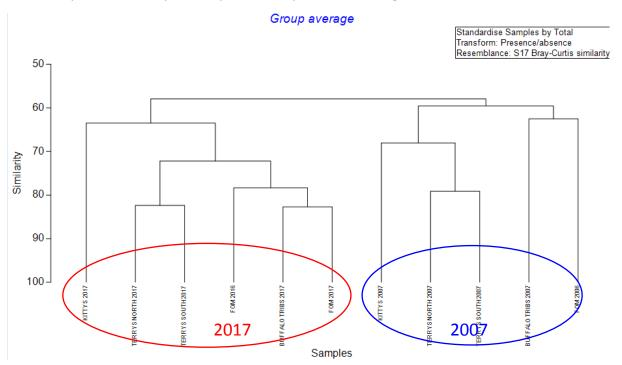


Figure 75 A dendrogram of clustering of for transformed data for suites of Birds in Lane Cove River catchments of Ryde LGA

An nMDS plot was produced to further understand similarities between sites surveyed (Figure 76).

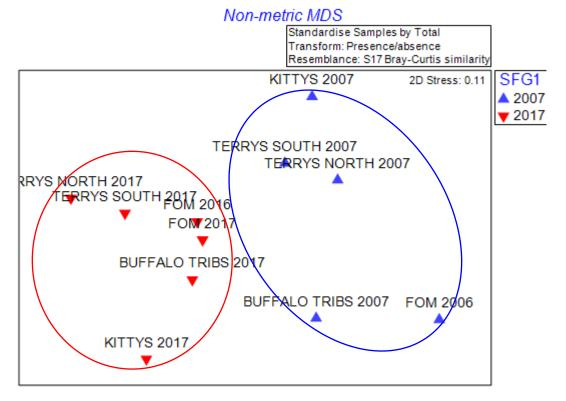


Figure 76 nMDS plot of dissimilarities between suites of Birds recorded in Lane Cove River catchments in Ryde LGA

From this it can be seen that in 2006/7 the Bird population at Field of Mars Reserve was most like that at Buffalo Creek, and not very similar to other sites. In 2007 the two Terrys Creek sections had similar bird fauna, and this was also similar to Kittys Creek. In 2017, the two Terrys Creek sections had similar bird fauna to Field of Mars Reserve and Buffalo Creek, but Kittys Creek was different again.

**Interpretation**: In addition to differences between years, there were differences between the suites of birds present in reserves in the same year. For each survey, the birds in Terrys Creek sections were very similar, and Buffalo Creek were similar to Field of Mars Reserve. Despite its proximity, Kittys Creek Birds were quite different to Field of Mars Reserve.

ANOSIM was then used to understand the degree of difference between sites, and whether this was statistically significant. The resulting global R statistic = 0.0.643, with a significance level of 0.2% (equivalent to p value of 0.002). Thus suites of birds at sites in different years and in several different creek corridors/reserves have a real difference, and this difference is moderately large.

**Interpretation**: In addition to changes over time, there is some partitioning of habitat, and resources, between the various creek corridors, so that each contributes resources to a different suite of species.

## 6.3 Reptiles and Amphibians 2007 to 2017

Clustering of reptiles and amphibians recorded at survey sites in 2006/7 was not clearly different to that recorded at the same sites in 2016/7. Clustering showed that sites surveyed in 2006/7 had Birds that was more similar to other sites surveyed in that study than any sites surveyed in 2016/7 (Figure 77).

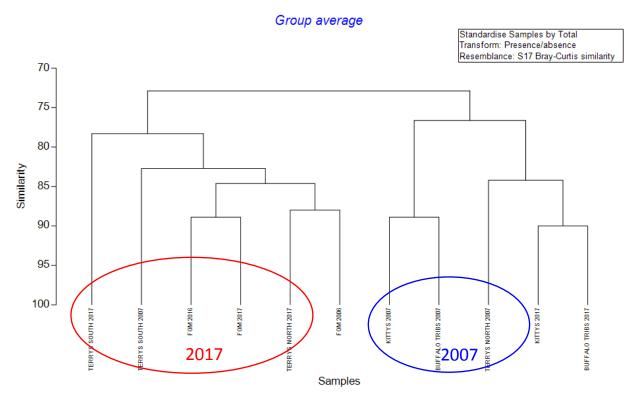


Figure 77 A dendrogram of clustering of for transformed data for suites of Reptiles and Amphibians in Lane Cove River catchments of Ryde LGA

An nMDS plot was produced to further understand similarities between sites surveyed (Figure 76).

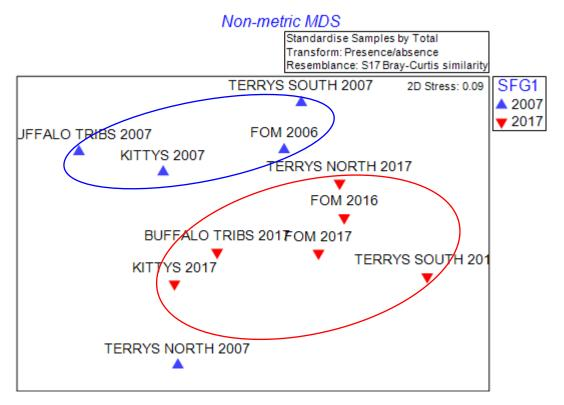


Figure 78 nMDS plot of dissimilarities between suites of Reptiles and Amphibians recorded in Lane Cove River catchments in Ryde LGA

From Figure 78 it can be seen that in 2006/7 most of the creek corridors and reserves surveyed had moderately similar suites of reptiles and amphibians present, with the exception of Terrys Creek northern section. In 2016/7, there was a moderate level of similarity between reptiles and amphibians species recorded, especially when compared to those recorded in 2006/7.

**Interpretation**: In addition to some differences between years, there were some differences between the suites of reptiles and amphibians present in reserves in the same year. In general, suites of species present in a given year were more similar to those at other sites when surveyed in the same year than to the same site in a different year.

ANOSIM was then used to understand the degree of difference between sites, and whether this was statistically significant. The resulting global R statistic = 0.0.272, with a significance level of 4.1% (equivalent to p value of 0.041). Suites of reptiles and amphibians at sites in different years and in several different creek corridors/reserves have a real difference, but this difference is only minor.

**Interpretation**: There appears to be a fairly consistent core group of Reptiles and Amphibians species that are present at each of the creek corridors/reserves surveyed and this has not changed greatly over time. Some differences in the composition of the core group at each site are evident.







### 6.4 Mammal fauna 2007 to 2017

The mammal fauna recorded at survey sites in 2006/7 was different to that recorded at the same sites in 2016/7. Clustering showed that sites surveyed in 2006/7 had mammal fauna that was more similar to other sites surveyed in that study than any sites surveyed in 2016/7 (Figure 79).

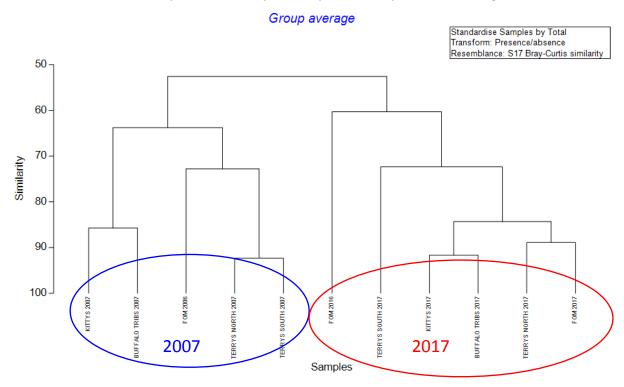


Figure 79 A dendrogram of clustering of for transformed data for suites of mammal fauna in Lane Cove River catchments of Ryde LGA

An nMDS plot was produced to further understand similarities between sites surveyed (Figure 80).

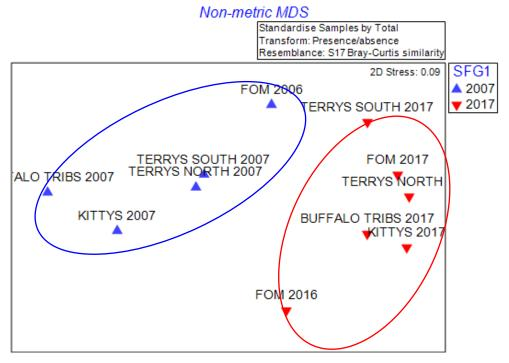


Figure 80 nMDS plot of dissimilarities between suites of mammal fauna recorded in Lane Cove River catchments in Ryde LGA

From Figure 80 it can be seen that in 2006/7 most of the creek corridors and reserves surveyed had very similar suites of mammal fauna present. In 2016/7, there was also a high level of similarity between suites of mammal fauna species recorded. However, when compared to those recorded in 2006/7 there were some clear differences.

**Interpretation**: There were marked differences between mammal fauna recorded in different years. These differences were greater for the same site in different surveys than for different sites surveyed in the same year.

ANOSIM was then used to understand the degree of difference between sites, and whether this was statistically significant. The resulting global R statistic = 0.0.813, with a significance level of 0.2% (equivalent to p value of 0.002). From this, suites of mammal fauna at the same sites in different years have a real difference, and this difference is very large.

**Interpretation**: There have been considerable changes over time to the native mammalian fauna recorded in reserves on Lane Cove River catchments in Ryde LGA. The changes have been consistent across reserves so that in each survey year the resulting mammal fauna is more like other reserves surveyed in the same year than the same reserve surveyed in a different year.

Some potential reasons for these results are discussed in the following sections of this report.

#### **6.5** Fish

Survey results from 2007 were separated by season and were provided as a list of species collected for each creek corridor surveyed. In 2007 higher diversity was recorded in spring. This pattern of observation was repeated in 2017 surveys. A higher diversity of species was detected in 2017 than in 2007 (Figure 81) with the highest diversity detected in the Field of Mars Reserve in 2006 (Figure 82).

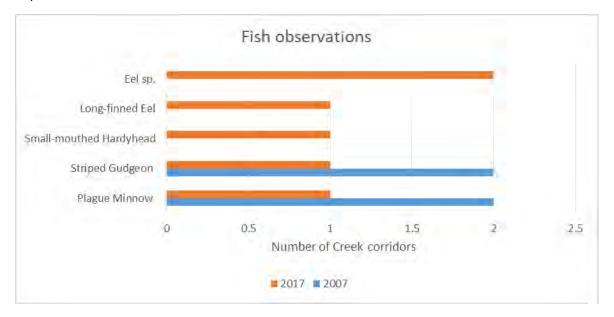


Figure 81 Number of creeks each species were observed

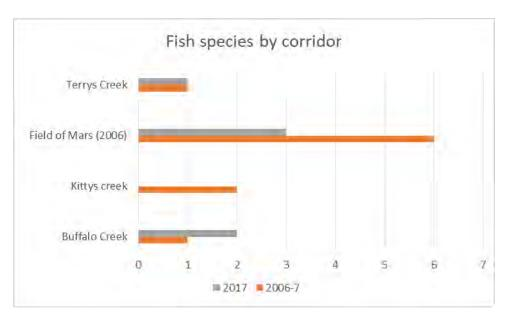


Figure 82 Number of species detected in each creek corridor

It is worth noting that spotlighting (at night) was the best method for detecting species during the 2017 surveys. Attempts were made to then confirm identification by capturing specimens with hand nets. Some species were able to be caught at night such as the Small-mouthed Hardyhead, or identification confirmed by observation without needing capture such as the Striped Gudgeon. In the Field of Mars Reserve many fish observed, specifically very small species, were not able to be caught thus total species diversity is likely to be considerably underestimated. These small species were highly elusive and/or sort refuge in debris and vegetation in the water. The use of passive "minnow traps" and active enclosure tarps (pop drop and throw) may be useful techniques to increase species detected.

## 6.6 Invertebrates

Survey results from 2007 were not separated by season, but were provided as a list of taxa collected for each creek corridor surveyed. These summary lists from 2007 were compared with similar summaries from 2017.

### Terrys Creek

A total of 69 taxa were reported from 2007, while 57 taxa were recorded in 2017. A number of the more unusual insect families were present in 2007 but not recorded in 2017. Several of these are sensitive to habitat degradation. For most taxonomic groups, more taxa were recorded in 2007 than in 2017.

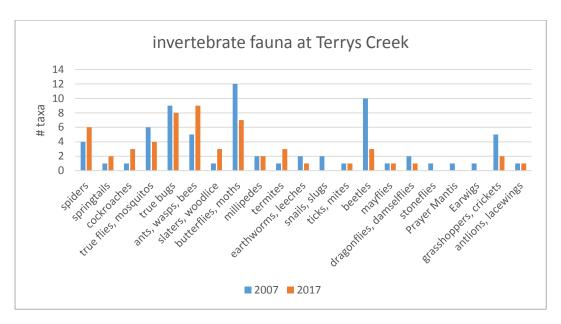


Figure 83 Comparison of invertebrate fauna taxa recorded at Terrys Creek in 2007 and 2017

To gain an understanding of how the available habitats are partitioned by invertebrates, taxa were allocated to broad habitat groupings, and these were compared over the two survey periods.

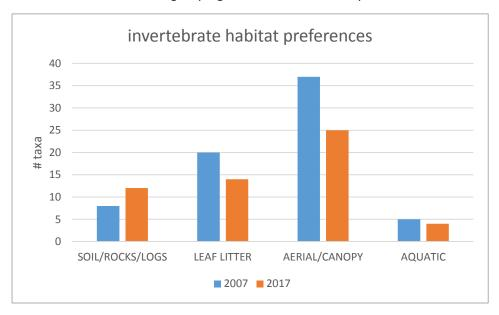


Figure 84 Comparison of distribution of invertebrate taxa in different habitat niches at Terrys Creek

Species richness was greatest for flying insects and invertebrates that live in the canopy – also predominantly insects. Detritivores were common in soils and leaf litter and play an important role in the ecosystem. Overall, for Terrys Creek, species richness of taxa in each habitat niche was greater in 2007 than in 2017. Using pooled data for the comparison did not compensate for the reduced invertebrate diversity recorded in spring 2017 which would be expected to be more diverse compared to autumn 2017.

#### **Kittys Creek**

A total of 70 taxa were reported from 2007, while 48 taxa were recorded in 2017. A number of the more unusual insect families were present in 2007 but not recorded in 2017. Several of these are

sensitive to habitat degradation. For the more common insect families, more taxa were recorded in 2007 than in 2017, and there was a notably greater invertebrate diversity in 2007 overall.

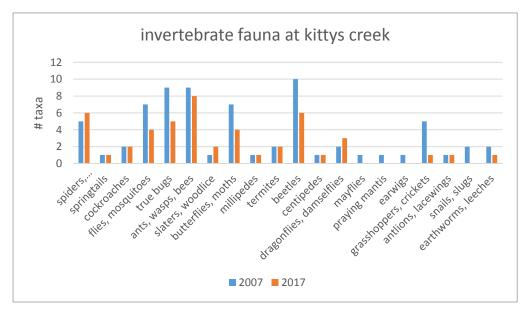


Figure 85 Comparison of invertebrate fauna taxa recorded at Kittys Creek in 2007 and 2017

To gain an understanding of how the available habitats are partitioned by invertebrates, taxa were allocated to broad habitat groupings, and these were compared over the two survey periods.

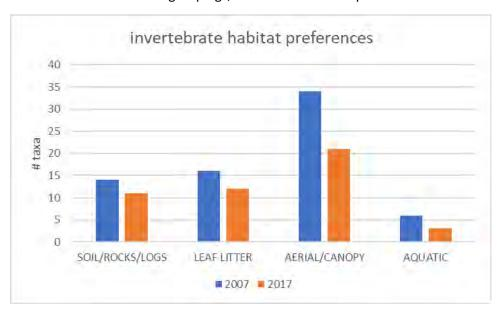


Figure 86 Comparison of distribution of invertebrate taxa in different habitat niches at Kittys Creek

Like Terrys Creek, invertebrate diversity was greatest for flying insects and arboreal insects. Overall, for Kittys Creek, species richness of taxa in each habitat niche was greater in 2007 than in 2017. Like Terrys Creek, using pooled data for the comparison did not compensate for the reduced invertebrate diversity recorded in spring 2017 which would be expected to be more diverse compared to autumn 2017.

## **Buffalo Creek**

A total of 44 taxa were reported from 2007, while 54 taxa were recorded in 2017. A number of the more unusual insect families were present in 2007 but not recorded in 2017. Several of these are

sensitive to habitat degradation. For the more common insect families, more taxa were recorded in 2017 than in 2007.

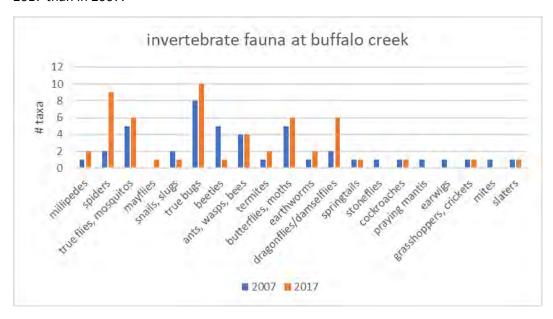


Figure 87 Comparison of invertebrate fauna taxa recorded at Buffalo Creek in 2007 and 2017

To gain an understanding of how the available habitats are partitioned by invertebrates, taxa were allocated to broad habitat groupings, and these were compared over the two survey periods.

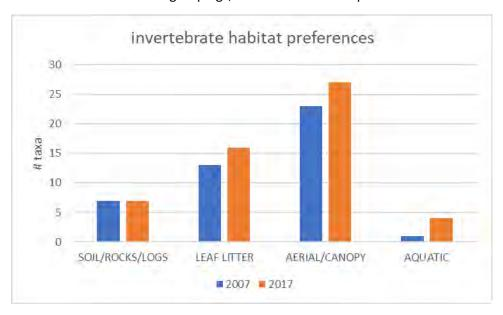


Figure 88 Comparison of distribution of invertebrate taxa in different habitat niches at Buffalo Creek

Distribution trends for invertebrate fauna in Buffalo Creek were similar to those observed for Terrys and Kittys Creeks. Unlike these other creek corridors, for Buffalo Creek the overall species richness of taxa in each habitat niche was greater in 2017 than in 2007. Since sensitive taxa were not recorded in 2017, possible explanations are reduced predation of invertebrates by resident vertebrate fauna, although this is not particularly likely.

# 7 DISCUSSION

The previous sections have presented summary data for fauna recorded in surveys during autumn and spring in 2017 and provided comparisons between 2007 and 2017 species inventories. While diversity remains high, there has been multiple "losses and gains" in species recorded. This needs to be taken with caution, however, and a good understanding of some of the contextual factors that may have contributed to the perceived changes.

In the ten years since 2007 there have been massive changes in technology, including the now very affordable remote cameras which captured unquestionably some of the more secretive of the nocturnal fauna. Bat detectors for microbats have become more durable and weather resistant, and can be left for days on end chained up a tree, increasing the likelihood of recording less common species. These passive sampling techniques drastically increase the "time on the ground" that is required to collect a more comprehensive understanding of fauna diversity in urban reserves. As well, urban fauna species have often developed avoidance behaviours that mean they are rarely seen by people, but will be captured by non-invasive passive monitoring. For other species, actual time on the ground will contribute to sightings – as the old saying goes, "don't look, won't find". The 2017 survey has the benefit of hindsight as well – a record of a more cryptic species 10 years ago was enough to encourage targeted searches in the current survey.

Other mitigating factors are the normal crop of unpredictable, and often severe, changes in environmental conditions that can influence transitional trajectories for populations – fire, flood and drought. For example, the majority of Field of Mars Reserve was seriously burnt about 15 years ago, so that in 2007 the fauna population would still have been in a recovery trajectory. Ten years on from that the trajectory would be more stable, unless there was another stochastic event, such as drought. Extremely dry weather during winter and spring, and into summer, for the City of Ryde LGA (and much of coastal Sydney) has reduced food resources, inhibited breeding success, and contributed directly to the loss of animals from populations. Seasonal migrants were late arriving due to the unfavourable conditions. Even the invertebrate fauna failed to produce the normal spring explosion of animals due to the dry conditions, and soil dwelling invertebrates were almost absent in spring.

These responses to unpredictable events help to highlight the fragility of life for urban fauna. Moving to an area with more favourable conditions is not always an option. Simply staying alive can be difficult, and not just avoiding being eaten. Food resources become very limited, and the effects for animal populations are very real. For some faunal groups, such as microbats, reduced insect numbers due to drought can compound other stressors for some species. This, combined with loss of old growth, hollow bearing trees may be enough to lead to local extinction, as appears to be happening for the forest bats (*Vespadelus* species). When this is happening in other areas, a series of local extinctions becomes potential extinction for the species. Or at a minimum, urgent listing on the new Biodiversity Conservation Act's threatened species register.

Active and adequate conservation management is required if these and other species are not to join those other common species that have become rare. In all probability, urbanisation will be an ongoing and escalating process, with the ensuing negative impacts for flora and fauna in the shrinking urban reserve network continuing unabated. Even simple things will help, like installing bat boxes in Field of Mars Reserve, where the trees are predominantly mature regrowth which is unlikely to develop good habitat hollows for another 50 to 100 years. A series of specific

management recommendations for key species and for each reserve corridor is provided later in this report.



Figure 89 Meadow Argus (Junonia villida) in Pidding Park

### 7.1 MICROBATS SURVEYS

The majority of threatened fauna species detected in the study belong to this group. Further discussion of the results and microbat ecology is provided in the following sections.

## 7.1.1 Overview of species present

A total of 12 species of microbats were identified during the current study (Table 24). Of these, 4 species are listed as Vulnerable under the NSW Threatened Species Conservation Act 1995. One genus of microbats cannot be identified to species using echolocation calls, and has been assumed to be a single species. An additional group of calls were also identified to genus, but three species of this genus were identified, and it is almost certain that these calls belong to one of these species, rather than representing an additional species.

Table 24 Microbat species recorded, conservation status, and number of reserves where species were present

COMMON NAME	SPECIES NAME	BioCon Act	# RESERVES
			2017
White-striped Free-tailed Bat	Austronomus australis		5
Gould's Wattled Bat	Chalinolobus gouldii		4

153 DISCUSSION | appliedecology

Chocolate Wattled Bat	Chalinolobus morio		3
Eastern Bentwing-bat	Miniopterus orianae oceanensis	V	4
East-coast Free-tailed Bat	Mormopterus norfolkensis V 1		1
Ride's Free-tailed Bat	Mormopterus ridei		5
Large-footed Myotis	Myotis macropus	V	2
a Long-eared Bat	Nyctophilus sp		5
Yellow-bellied Sheath-tailed Bat	Saccolaimus flaviventris	V	4
Large Forest Bat	Vespadelus darlingtoni		1
Southern Forest bat	Vespadelus regulus		1
A forest bat	Vespadelus sp		N/A
Little Forest Bat	Vespadelus vulturnus		1

The White Striped Free-tailed Bat (*Austronomus australis*), Ride's Free-tailed Bat (*Mormopterus ridei*), and a Long-eared Bat (*Nyctophilus* sp) were recorded in all the creek corridors and in Field of Mars Reserve. Of the threatened species, two were recorded in four of the five reserve areas, namely the Eastern Bentwing Bat (*Miniopterus orianae oceanensis*) and the Yellow-bellied Sheathtailed Bat (*Saccolaimus flaviventris*). Interestingly, this puts them among the more common species in the survey areas.

For this part of the study, the Terrys Creek Corridor was divided into two sections: Terrys Creek South, which includes the more urbanised sections of the corridor, is separated by Epping Road from Terrys Creek North, and this is constrained by the M2 motorway at the downstream end. Some reserves also had more microbat species recorded present, and the observed species diversity was compared between autumn and spring for 2017, and between the current study and the previous study in 2007. For Field of Mars Reserve, additional data was available for 2016 (Table 25).

Table 25 Distribution of microbat species in bushland reserve corridors, 2007 and 2017

COMMON NAME	SPECIES NAME	KI	TTYS	TERRY	S NORTH	TERRY	's south	BUFFA	ALO CREEK FON		FOM	
		2007	2017	2007	2017	2007	2017	2007	2017	2006	2016	2017
White-striped Free- tailed Bat	Austronomus australis		х	х	х	х	х		х	х	х	х
Gould's Wattled Bat	Chalinolobus gouldii	х	х	х	Х	х			х	х	Х	х
Chocolate Wattled Bat	Chalinolobus morio		х						х	х	х	х
Eastern Bentwing- bat	Miniopterus orianae oceanensis		х		Х				х			х
East-coast Free- tailed Bat	Mormopterus norfolkensis										х	
Ride's Free-tailed Bat	Mormopterus ridei		х		х		х		Х			х
Large-footed Myotis	Myotis macropus		х							х		Х
a Long-eared Bat	Nyctophilus sp		х		х		х		Х			Х
Yellow-bellied Sheath-tailed Bat	Saccolaimus flaviventris		Х		х				X*			х
Large Forest Bat	Vespadelus darlingtoni		х									
Southern Forest bat	Vespadelus regulus										Х	
a Forest Bat	Vespadelus sp									х		
Little Forest Bat	Vespadelus vulturnus			х							х	
		1	9	3	6	2	3	0	6	5	6	8
									*possible			

155 DISCUSSION | appliedecology

Table 26 Distribution of microbat species in bushland reserve corridors, autumn and spring 2017

SPECIES NAME	COMMON NAME	КІТ	KITTYS		KITTYS TERRYS NORTH			TERRYS E SOUTH		BUFFALO CREEK		FOM		# RESERVES	
		autumn	spring	autumn	spring	autumn	spring *	autumn	spring	autumn	spring	autumn	spring		
Austronomus australis	White-striped Free-tailed Bat	х		х		х			х	х	х	4	2		
Chalinolobus gouldii	Gould's Wattled Bat	х	х	х	х			х	х		х	3	4		
Chalinolobus morio	Chocolate Wattled Bat	х	х					х		х	х	3	2		
Miniopterus orianae oceanensis	Eastern Bentwing-bat	х	х	х	х			х	х	х	х	4	4		
Mormopterus norfolkensis	East-coast Free-tailed Bat											0	0		
Mormopterus ridei	Ride's Free-tailed Bat	х	х	х	х	х		х	х	х	х	5	4		
Myotis macropus	Large-footed Myotis		х							х		1	1		
Nyctophilus sp	a Long-eared Bat	х	х		Х	х			х	х	х	3	4		
Saccolaimus flaviventris	Yellow-bellied Sheath-tailed Bat		х	х					х		х	1	3		
Vespadelus darlingtoni	Large Forest Bat	х										1	0		
Vespadelus regulus	Southern Forest bat											0	0		
Vespadelus vulturnus	Little Forest Bat											0	0		
		7	7	5	4	3	0	4	6	6	7				

<sup>\*</sup> note: detector failed at Terrys Creek South in spring

Nyctophilus species cannot be identified to species based on echolocation calls (Pennay et al, 2004). Four Nyctophilus species have been recognised in NSW, of which three have been reported from the Sydney Basin (NSW Wildlife Atlas, OEH, 2017). These are N. corbeni (Corben's Long-eared Bat), a threatened species, and the more common N. geoffroyi (Lesser Long-eared Bat) and N. gouldi (Gould's Long-eared Bat). Both N. geoffroyi and N. gouldi have been reported in the vicinity of the City of Parramatta LGA, with identification confirmed by trapping, making either of these the most likely species present.

Vespadelus species can also be difficult to identify to species from echolocation calls alone (Pennay et al, 2004). Vespadelus darlingtoni calls can have overlapping frequencies with V. vulturnus and a third species, V. regulus. As well, there is potential for confusion with Miniopterus schreibersii oceanensis in the Sydney Basin. By referring call analysis to a specialist, we aim to have avoided this as much as possible.

# 7.1.2 Distribution of species

The number of microbat species recorded in each creek corridor/reserve was consistently greater in 2017 than in 2007 (Figure 90). The most likely explanation for this is increased survey effort – the current study aimed to maximise the number of species recorded, and Anabat detectors were positioned in fixed locations for several nights at a time. Several habitats were surveyed for each reserve, for example, detectors over waterways would record large numbers of calls but generally only from a few species. Detectors were also positioned in forested areas away from creeklines to maximise the number of species recorded. Improvements in technology over the 10 years may have also contributed to the increased survey effort. Until recently, Anabat detectors were very susceptible to moisture, and it was common practice to walk around with them for surveys, or leave them in a stationary location for several hours. Now, with waterproof housings, there is an option to leave them in a safe location for up to several days.

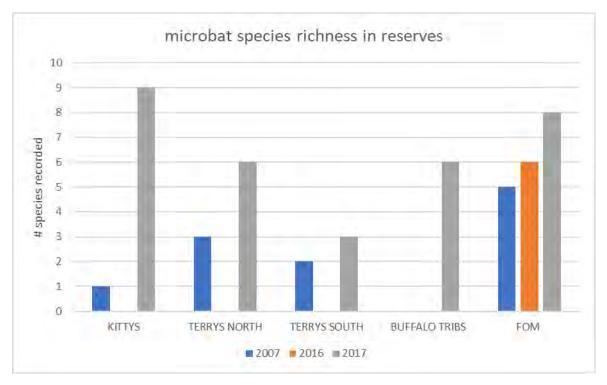


Figure 90 Comparison of microbat species richness for the current study with previous studies

157 DISCUSSION | appliedecology

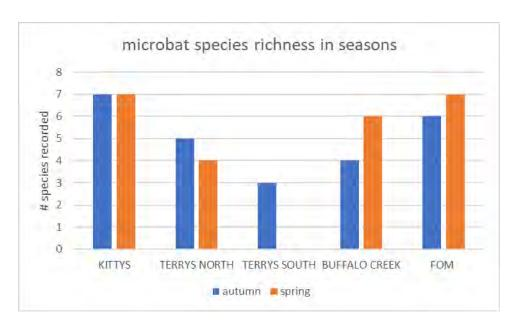


Figure 91 Comparison of microbat species richness between autumn and spring, 2017 (note: detector failed at Terrys Creek South in spring)

There was a maximum of 7 species of microbats recorded in any given reserve in either season surveyed (

Table 26). Diversity was consistently greater in Kittys Creek and Field of Mars Reserve ( microbat species richness in seasons

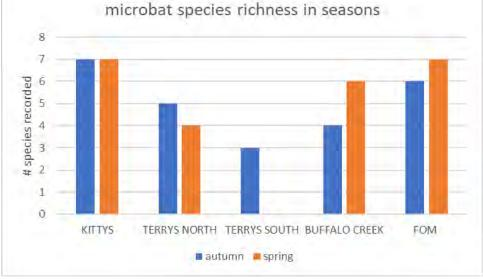


Figure 91). Kittys Creek corridor is a small series of reserves that are well connected to Lane Cove River. Terrys Creek North is also quite close to Lane Cove River, but separated by the M2 motorway. Terrys Creek South is highly urbanised, and Buffalo Creek tributaries are also highly urbanised. In reality, however, there was very little difference in suites of species present between seasons and between sites. Of greatest note is the apparent decline of Vespadelus species, the forest bats, evidenced by sporadic and infrequent observations in both this survey and in 2016.

# 7.1.3 Habitat partitioning in Lane Cove River catchments in Ryde LGA

Microbat echolocation calls fall within a spectrum of frequencies. Lower frequency calls travel further but are not always able to locate very small insects and other items. Higher frequency calls do not travel as far, but are very good for locating small insects close by. Combining this with flight speed and manoeuvrability means that some microbats are better suited to foraging in open sky while others are well adapted to foraging in or around the canopy and shrub layers. Some of the observed foraging niche selection is also influenced by potential exposure to predation.

Key life history characteristics for microbats in City of Ryde LGA are summarised in Table 27.



159 DISCUSSION | appliedecology

Table 27 Key life history characteristics for microbats recorded in City of Ryde LGA in 2017 (see below for data sources)

SPECIES NAME	COMMON NAME	DMMON NAME ECHOLOCATION FLIGHT PATTERNS FLIGHT PATTERNS		FORAGING NICHE**	SENSITIVE TO URBANISATION*	CORRIDORS PRESENT #
Austronomus australis	White-striped Free-tailed Bat	low	fast, low manoeuvrability		tolerant	5#
Chalinolobus gouldii	Gould's Wattled Bat	low	low fast, high E		tolerant	4#
Chalinolobus morio	Chocolate Wattled Bat	high	fast, moderate manoeuvrability	Edge	moderately sensitive	3 #
Miniopterus orianae oceanensis	Eastern Bentwing Bat	medium	fast, moderate manoeuvrability	Edge	tolerant	4#
Mormopterus norfolkensis	East-coast Free-tailed Bat	low	fast, low manoeuvrability	Open	moderately sensitive	2016 only
Mormopterus ridei	Ride's Free-tailed Bat	low	medium, moderate manoeuvrability	Open	tolerant	5#
Myotis macropus	Large-footed Myotis	linear	medium, moderate manoeuvrability	Clutter	very sensitive	2
Nyctophilus sp	a Long-eared Bat	linear	slow, high manoeuvrability	Clutter	moderately sensitive	5#
Saccolaimus flaviventris	Yellow-bellied Sheath- tailed Bat	low	fast, low manoeuvrability	Open	unknown	4
Vespadelus darlingtoni	Large Forest Bat	medium	fast, moderate manoeuvrability	Clutter	unknown	1
Vespadelus regulus	Southern Forest Bat	medium	fast, moderate manoeuvrability	Clutter	moderately sensitive	2016 only
Vespadelus vulturnus	Little Forest Bat	high	fast, high manoeuvrability	Clutter	moderately sensitive	2016 only #

<sup>#</sup> also recorded by Joanna Haddock in FOM in 2017

Foraging spaces were defined following Milne et al (2004) and Adams et al (2009) as: 1) open-space; 2) edge-space; and 3) clutter (known gleaning species). Overall sensitivity to urbanisation is described in Threlfall et al (2012). Echolocation ranges are based on Reinhold et al (2001) and Pennay et al (2004) with characteristic call frequency ranges: low <38 kHz; medium 38-48 kHz; high >48 kHz; or linear (vertically linear calls).

In general, microbats with greater sensitivity to urbanisation were recorded at fewer reserves in the current study, moderately sensitive species showed a broad range of distribution frequencies, and tolerant species were recorded at most or all of the reserves (Figure 92). Some minor exceptions to this pattern were evident for several of the moderately sensitive species that were only recorded at one reserve, while the one very sensitive species – the Large-footed Myotis (*Myotis macropus*) was recorded in two reserve corridors.

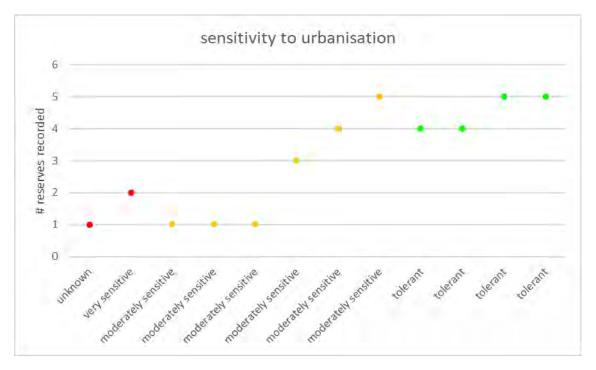


Figure 92 Sensitivity of microbat species and number of reserves they were recorded at during 2017

This observation agrees with those recorded in a recent study in the adjoining City of Parramatta LGA, where the Large-footed Myotis was recorded at 9 of 14 large bushland reserves surveyed (Applied Ecology, 2017). This species forages over and in open water, trawling and catching surface insects, and large macroinvertebrates and even small fish under the surface of the water. Its relatively high presence in the current study could easily be attributed to the presence of large bodies of open water. *Vespadelus vulturnus*, the Little Forest Bat, is classed as a moderately sensitive species but was identified at one reserve only. This tiny species of microbat is an obligate hollow dweller, and has been seriously affected by ongoing clearing of hollow bearing trees in the Sydney basin. As well, its small size means that it is disadvantaged in exclusive competition for the available hollows.

Of the tolerant taxa recorded in this study, *Miniopteris orianae oceanensis*, a threatened species, was recorded at 4 of the 5 reserve corridors. This species regularly undertakes long seasonal migrations – up to 300km at a time – to one cave for overwintering where they roost in many thousands, and then females migrate a further 200-300km to a maternity cave in one of several locations in NSW. After the young are weaned the adult females return to their normal habitat areas, where they congregate in small groups of 15-20 individuals in a roost, sometimes including

161 DISCUSSION | appliedecology

mixed species in the colony. Increasing pressure on this species in any of its life history locations or phases can drastically affect ongoing success for the species.

#### 7.1.4 DISCUSSION

#### Microbats in urban areas

Microbats comprise a major component of remnant mammalian fauna in urban areas. Urbanisation can negatively affect bat communities through noise, artificial lighting, collisions with cars and predation from domestic animals (Gehrt and Chelsvig 2004). Overseas studies on the effects of urbanisation on bats in Europe and North America identified the high ecological value of habitat remnants, and this is generally true for Australia as well (Basham et al. 2011; Threlfall et al. 2011).

Microbat assemblages along the urban gradient appear to be influenced by a complex interaction between the extent of habitat available (site area), the degree of urban development, past land use practices, particularly clearing of old growth trees, as well as the current availability of important habitat features such as hollow-bearing trees and tree species diversity. There does not appear to be a clear trend for the effects of urbanisation on microbats. In reality, the needs of different species vary greatly, and many species have quite specialised habitat needs and behaviours. As well, there tends to be a rather ad hoc arrangement of forested parks within larger cities, such as the larger bushland corridors in City of Ryde LGA. These may offset the habitat loss caused by urbanisation, and to some degree mitigate any negative impacts for microbats at the regional scale.

A review of studies on microbats in urban environments (Jung & Threlfall, 2016) reported relatively high bat activity and species richness in areas with remaining vegetation such as older residential areas, riverine habitats or parklands. Certain bat species appear to thrive in these urban environments, and success has been linked to species-specific traits (Duchamp and Swihart 2008). Favoured bat species are those with high wing loadings and aspect ratios that are adapted to foraging in open areas, and which also roost primarily in human structures; these species appear well adjusted to urban environments, provided that there is sufficient tree cover (Dixon 2012).

In general, there is a clear trend of a positive relationship with native remnant vegetation in urban areas in Australian cities and larger towns. Some studies report a reduced richness and greater dominance of a few species in highly urbanised areas (Jung and Kalko 2011), but in other cases there is greater species richness in urban parks and residential areas (Hourigan et al. 2010; Threlfall et al. 2012). Old growth trees in remnant native vegetation provide the essential roost sites and forage availability that ensure the persistence of microbat species in urban environments. The availability of these resources can be affected by past and present land-use practices, such as clearing and urban development, and particularly by the current trend of medium density housing following complete clearing of the subdivision area. Other considerations for microbats include interspecific competition for roost sites, especially tree hollows (Threlfall et al. 2013).

### Resources required for feeding and drinking

Most microbats are highly mobile species, and can forage up to 5km from their roost sites. As well, they may alternate between several roost sites in different parts of their range. They have been described as the most persistent group of native fauna following the ongoing impacts of urbanisation – their mobility, combined with their capacity to roost almost opportunistically so long as there are suitable locations, have contributed to the persistence of these species.

Within the microbats there are notable differences in feeding behaviours, speed and manoeuvrability in flight, all of which contribute to the development of preferred niches for individual species. Like other animals, microbats need water for drinking, and will access this in

rivers, creeks, ponds, dams, pools and wetlands – anywhere with suitable open water. Concentrations of insects, especially flying insects, tends to be higher on or around water, thus bats are able to access most of their required intakes in these areas. All the reserve corridors in the current study are centred on or near a named watercourse.

Differences in distribution in the current study are not likely to be related to the distance from water, but the observed species may be present at least in part because of these streams, especially in the more degraded bushland reserves. Increasing urbanisation has been linked to a decrease in abundance of nocturnal insects (Wilson et al, 2012). This has also been linked to diversity and abundance of microbat species, with more bats from more species present in areas with greater nocturnal insect abundance. Within the urban matrix, there tends to be greater insect abundance in riparian areas, bushland remnants and residential areas than in golf courses, industrial areas and urban parks.

Differences in abundance and biomass for nocturnal insect biomass have been linked to soil fertility, with shale influenced soils generally supporting more insects than the nutrient poor sandstone based soils (Threlfall et al, 2012a). Consequently, the feeding activity of bats tends to be much greater in bushland and riparian areas on more fertile soils. Variation in insect biomass is not directly linked to microbat foraging activity, however, as there tends to be reduced feeding activity in highly urbanised areas due to avoidance of overlit areas by some species.

## Habitat preferences

Trees are important for bats because they provide focal points for navigation and foraging (Law, Chidel & Turner 2000; Lumsden & Bennett 2005). Tree density has also been related to microbat activity, with both species richness and activity peaking at intermediate tree densities (Hanspach et al, 2012). Areas with low tree cover tend to be dominated by larger, fast flying species, while areas with high tree cover tend to be dominated by smaller, highly manoeuvrable species, a pattern that has been consistently reported from studies around the world.

Presence of hollow bearing trees is a major determinant in microbat diversity and abundance. Nearly 60% of all microbat species in Australia are dependent on tree hollows for roosting habitat and/or maternity habitat. Research indicates that hollow-bearing trees are in decline across all forest types within Australia, and particularly in urban areas. In urban landscapes, the persistence of hollow-dependent bats arguably depends upon the protection of roosting habitat, the hollow bearing trees. Key differences in microbat diversity have been linked to the presence of hollow bearing trees, on which a number of bat species are almost completely dependent (Treby & Castley, 2016). For the microbat species recorded in the Lane Cove River catchments in Ryde, obligate hollow dwelling microbats include the *Vespadelus* species, and these were notably absent from the current study.

Other species that are affected by urbanisation include the threatened *Mormopterus norfolkensis* which has been noted to avoided urban areas (McConville et al, 2014), in contrast with other *Mormopterus* species, such as *M. ridei*, which occurred frequently in urban bushland. In the current study, *M. ridei* was recorded in every reserve in both seasons – and was the only species recorded this frequently.

Nyctophilus gouldi, one of the more common Long-eared bats, has been reported to have a preference for trees with a greater amount of understory and canopy cover, and only roosted where the extent of forest cover in the local landscape was greatest (Threlfall et al, 2012). Maternity roosts also tend to be predominately located in gullies, and closer to creek lines, making all of the reserves in the current study important for this species. Birds have been observed occupying bat roosts on days following bat occupancy, but microbats tend to roost in trees where there were fewer hollow-

163 DISCUSSION | appliedecology

using birds. Thus abundant, urban-adapted, hollow nesting birds may render hollows a limiting resource to hollow-users such as bats in urban landscapes.

Reserve size/area has a significant effect on many microbat species (Beninde et al, 2015). One well documented example of this is the threatened species, *Miniopteris orianae ocenaensis*, which has only been recorded in larger and more intact areas (Treby & Castley, 2016). Despite this, *M. orianae oceanensis* is believed to be relatively tolerant to urbanised landscapes, mainly because it will utilise man-made structures for roosting sites, including stormwater drains, tunnels and culverts, and buildings. *Miniopteris orianae ocenaensis* was recorded in every reserve corridor but Terrys Creek South, which includes the more urbanised part of the creek corridor, and was recorded in each reserve in autumn and spring. This may be a fortunate artefact of the timing of surveys in these reserves, as the species is a seasonal migrant to overwintering cBirds in Wellington, Cliefden (near Canowindra), Colong, Jenolan, and several other cave systems. Males return to their normal foraging areas in spring, while females will raise their young in large nurseries in maternity cBirds located at Wee Jasper and Bungonia, rejoining the males after weaning the young.

Chalinobolus gouldii is reported to be very tolerant to the effects of urbanisation with a widespread distribution throughout larger and smaller urban areas (Threlfall et al 2012a). It is a hollow-using species that favours large flyways and low level of forest clutter. This preference for an open understorey (Lloyd et al. 2006) makes the species highly adapted to foraging in cities, with the result that they are one of the most common city microbats in Australia (Richards et al. 2012). This species was recorded in every reserve but Terrys Creek South, and nearly always in both seasons.

Austronomus australis has been found to make extensive use of the urban matrix where it has been recorded more frequently foraging above cleared and grassy flood-plains (Threlfall et al 2012a). In the current study it was recorded in every reserve corridor, but generally only in autumn. The preference for open spaces may mean that A. australis tends to forage away from bushland as a first preference, returning to forage over the canopy in autumn when nocturnal insect numbers are lower. Another explanation is that the location of Anabat detectors away from flyways during many of the survey nights did not favour detection of this species.

Clutter tolerant species, such as *Vespadelus regulus* and *V. darlingtonia*, and clutter dependent species, such as *V. vulturnus*, belong to a group of microbats that are most vulnerable to the effects of habitat fragmentation and urbanisation (Threlfall et al. 2012a). These species were poorly represented in the current study, with one record of V. darlingtonia in autumn in Kittys Creek. This absence of forest bats is a pattern that was noted in a recent study in the adjoining City of Parramatta LGA, and is of concern. Other microbat researchers around Sydney are also reporting significant reduction in numbers for *Vespadelus* species.

#### Predatory and competitive birds

The following bird species recorded in this study are considered potential predators of bats (adapted from Luck et al, 2013): laughing kookaburra (*Dacelo novaeguineae*), grey butcherbird (*C. torquatus*), pied currawong (*Strepera graculina*) and Australian raven (*Corvus coronoides*).

The following hollow-nesting bird species were considered potential competitors of bats: little corella (*Cacatua sanguinea*), Galah (*Eolophus roseicapillus*), Sulphur-crested cockatoo (*C. galerita*), Rainbow lorikeet (*Trichoglossus haematodus*), Musk lorikeet (*Glossopsitta concinna*), Australian king parrot (*Alisterus scapularis*), Crimson rosella (*Platycercus elegans*), Eastern rosella (*P. eximius*a) and the Common myna (*S. tristis*).

#### 7.1.5 MAIN IMPACTS FOR MICROBATS

Despite their comparative ability to persist and thrive with increasing levels of urbanisation, microbats are still detrimentally affected by several environmental factors. These are discussed in the following sections.

## Artificial lighting

Fast flying bats exploit insect attraction to city lighting and road lighting (Beier, 2006). Slow flying gleaner and flutter detector bats avoid street lighting (Rydell, 2006). In some areas this has led to competitive exclusion of species when two species both hunt the same prey but one species hunts in the lit zone and the other avoids the lit zone, while the prey is attracted to the lit zone.

Artificial lighting influences both microbats and their prey species. Impacts on bats and their prey depend on the light spectra produced by street lights. Ultraviolet (UV) wavelengths attract more insects and consequently insectivorous bats (Rowse et al, 2016). Bat responses to lighting are species-specific and reflect differences in flight morphology and performance; fast-flying aerial hawking species frequently feed around street lights, whereas relatively slow flying bats that forage in more confined spaces are often light-averse. Increasing light levels have a negative influence on microbat species that are tolerant of 'clutter' in the environment, such as *Myotis* and *Vespadelus* species, regardless of the type of artificial lighting.

Insectivorous bats that hunt in open spaces above the canopy (open-space foragers) or along vegetation edges such as forest edges, tree lines or hedgerows (edge foragers) are the most tolerant of artificial lighting (Jung and Threlfall 2016). When foraging at street lights, open-space foragers typically fly above the lamps, diving into the light cone to catch insects (Jung and Kalko 2010). Edge foragers tend to be more manoeuvrable than open-space foragers (Kalko et al. 2008), and some conduct circuits inside the light cone when hunting insects at street lights.

In highly urbanised areas, roosts and insect habitats are both lacking, and those insects which are present tend not to aggregate at street lamps because the pervasive artificial lighting in city centres causes a dilution effect, rendering the lights less attractive for bats (Jung & Threlfall 2016). Lighting technologies are changing rapidly, with the use of light-emitting diode (LED) lamps increasing. Rapid changes in street lighting offer the potential to explore mitigation methods such as part-night lighting (PNL), dimming, directed lighting, and motion-sensitive lighting that may have more beneficial consequences for light-averse bat species.

Most forest-dwelling bat species emerge from their roosts relatively late in the evening, presumably to minimise predation risk from diurnal birds of prey (Jones and Rydell 1994) and so may be 'hardwired' to be light-averse. Furthermore, these slow-hawking forest bats use echolocation calls that are adapted for short-range prey detection among clutter, and so these may not be suitable for orientation in semi-open habitats where most street lights are positioned. As an example, the chocolate wattled bat *Chalinolobus morio*, recorded in the current study at Kittys Creek, Buffalo Creek and Field of Mars Reserve, was reported to avoid parks when lights were switched on (Scanlon and Petit 2008).

## Effects of noise for microbats

Ambient noise influences the availability and use of acoustic information in animals in many ways. For example, *Nyctophilus* and *Myotis* species are part of an especially vulnerable group of gleaning bats that rely on listening for prey rustling sounds to find food. This strategy of 'passive listening' is adopted by bat species specialized to glean arthropods from vegetation or the ground where prey echoes are masked by overlapping, strong background echoes. For such 'passive listening' bats, it is

165 DISCUSSION | appliedecology

conceivable that environmental noise interferes with the detection of prey. As these bats use echolocation for spatial orientation, the reception of relevant echoes could potentially be impaired by noise as well (Gillam and McCracken, 2007).

#### Microbats and fire

Fire in bushland is most commonly a result of anthropogenic ignition, either accidentally or as deliberate burns for landscape management (Abbott & Burrows, 2003). This has led to considerable debate over whether current fire regimes are beneficial for many species of flora and fauna (Green & Sanecki, 2006), leading to numerous studies investigating the responses of various animals and plants to disturbance by fire. Despite this there have been very few studies of the effects of fire on microbats (Simmons & Wetterer, 2010), and even less have investigated the immediate effects of fire on microbat activity and community structure (Inkster-Draper et al, 2013).

In general, immediately post fire there may be an increase in activity for some species, but a decrease in activity for others. Most of of this can be attributed to the change in vegetation structure following fire, in particular the reduction in "clutter". Loeb and Wardrop (2008) attributed this type of trend to an increase in prey availability, although it is more likely to be an increase in prey accessibility.

Changes to the bat community structure following fire are consistent with the relationships between body and wing morphology, and flying behaviour and habitat. Thus, the physical structure of the environment provides a significant influence on bat community assemblage. The reduction in vegetation clutter makes the habitat more favourable for less manoeuvrable, faster flying species, and less favourable for highly manoeuvrable species that are adapted to hunting within the canopy.

No studies seem to recognise the loss of individual animals as a result of fire, since most prescribed burns occur during the day when microbats are asleep in their tree hollow or tree bark roosts. For well managed burns the height of flames is kept at or below 2m, but the reality is that many of these burns are not well managed, and can even be the start of serious wildfire events. Unlike prescribed burns, wildfire will ignite canopy vegetation as well as groundlayer and shrub layers, and will ignite loose bark, burn through hollow trees, and create extremely high temperatures within tree trunks that can be seen post fire through trunk scarring and splitting. Even when flame height is kept below 2m, there is often a significant amount of smoke created, with a great potential for lung damage for microbats and other very small animals.

## Summary of potential impacts for microbats

Main potential impacts identified for microbats from literature and the current study include:

- Reduced clutter through simplification of vegetation, eg following too frequent fire
- Increasing density of urbanisation
- Loss of hollow bearing trees and other roost sites
- Disruption to flyways, especially for regionally migratory species
- Artificial lighting
- Exposure to predation
- Lack of understanding, eg vilification as 'disease-ridden vermin'



# 8.1 Summary of 2017 surveys

Full flora species lists were compiled for each of the subject reserve in each reserve corridor. These lists are provided in Appendix 3 of this report. Species richness for native flora and introduced species is summarised in Table 28 for each reserve, and for each creek corridor.

Table 28 Summary of 2017 flora surveys

2017 SURVEY RESULTS	# NATIVE SP	# INTRODUCED
TERRYS CREEK CORRIDOR	(253 sp)	(141 sp)
Jim Walsh Park	34	52
Yarramar Reserve	5	not recorded
Forsyth Park	85	58
Forrester Park	54	63
Pembroke Park	174	74
Lucknow/Somerset Parks	178	50
Ivanhoe Park	79	49
KITTYS CREEK CORRIDOR	(181 sp)	(67 sp)
Pryor Park	78	27
Portius Park	93	40
Kittys Creek Reserve	61	17
Martin Reserve	68	30
BUFFALO CREEK CORRIDOR	(187 sp)	(132 sp)
Burrows Park	115	64
Laurel Park	42	51
Barton Park	67	66
Aitchander Park	50	56
Minga Reserve	50	44
Pidding Park	118	57
Tyrell Park	20	not recorded
FIELD OF MARS RESERVE	(298 sp)	(81 sp)





Native flora species diversity was greatest in Field of Mars Reserve. This is most likely to be a result of the reserve's larger size, smaller perimeter to area ratio resulting in a larger core area, and diversity of vegetation communities in the reserve. The Terrys Creek Corridor also had a high overall species diversity, despite the areas of narrow, degraded reserves at the top of the

The Kittys Creek Corridor is much smaller, but still has areas of intact and diverse vegetation. In contrast, the Buffalo Creek Corridor, which comprises two main tributaries, has mainly narrow and degraded reserves surrounded by housing. This is reflected in the lower diversity of native flora recorded in the corridor.

catchment.



In most cases, the opposite situation existed for introduced flora species, most of which are considered environmental weeds in bushland areas, or noxious weeds (now known as priority control weeds under the new NSW Biosecurity Act 2016).

Weed diversity was greatest in Terrys Creek Corridor and Buffalo Creek Corridor. Terrys Creek Corridor has several small but highly degraded reserves at the top of the corridor. This creek has a complex management history with three LGAs responsible for different sections. The upper catchment is in Parramatta LGA, while the subject section of the corridor has the LGA boundary running along the creekline itself. Until recently the reserves on the northern side of the creek were in The Hills Shire, but following the reorganisation of Sydney's council boundaries, many of these reserves are now managed by City of Parramatta, and The Hills Shire retains just a few reserves at the downstream end of the creek.

The Buffalo Creek Corridor also has a series of reserves interspersed with degraded private lands. Long established urbanisation directly impacting on narrow reserves based around a watercourse has created a situation where there is a source of weeds and a means to convey them through the whole series of reserves, with the result that Buffalo Creek Corridor has high weed diversity and lower native flora diversity.

Parts of the Field of Mars Reserve are downstream from the Buffalo Creek Corridor, and are directly impacted by this legacy of weeds being introduced from the upstream environment. Some parts of the reserve are quite degraded as a result, but most of the degraded areas fall outside the Field of Mars Reserve boundary.

Kittys Creek Corridor has a much smaller catchment, and also comprises a series of mainly narrow reserves along two tributaries of the creek. Bush regeneration in the upper section of the creek is having a positive effect on native species diversity as well as on weed diversity. The lower section of this creek, however, has large areas of very degraded bushland, especially immediately around the creek itself. Many of the ongoing weed management issues can be attributed, at least in part, to poor water quality. High nutrient levels favour weed growth over native flora species, which are adapted to nutrient poor conditions that were the norm in Australia before European settlement set in train an ongoing series of degrading land

management practices. Urbanisation is one of the most significant of these.







FLORA SURVEY RESULTS | appliedecology

## 8.2 Comparison of 2017 surveys with 2007 surveys

Flora species data was collected for many of these reserves 10 years ago by Biosphere (2007; see Appendix 3). Numbers of species for each reserve, and reserve corridor group, were compared to see how many species were present in each study, how many of these were recorded in both studies, and how many were only recorded in one of the studies. This final comparison gave an indication of species turnover during the 10 year interval. This assessment was completed for 4 reserves in Terrys Creek Corridor, 3 reserves in Kittys Creek Corridor, 4 reserves in Buffalo Creek Creek Corridor, and for Field of Mars Reserve.

# 8.2.1 Terrys Creek Corridor

Native flora diversity recorded in Terrys Creek Reserves was greatest in Pembroke Park and Somerset/Lucknow Parks in 2007 and again in 2017 (Table 29). The species richness for these reserves was fairly consistent in the two surveys, although there was a turnover of species of around 15-50%. For Ivanhoe Reserve and Forsyth/Forrester Reserves native species richness doubled from one survey to the next. Despite the differences in species diversity for individual reserves, the net change for the corridor was 15-25%.

TERRYS CREEK	2007	2017	TOTAL	IN BOTH	IN 2007	IN 2017
TERRYS CREEK	2007	2017	RECORDED	SURVEYS	ONLY	ONLY
Forsyth/Forrester Reserves	60	108	125	43	17 (-13%)	65 (+52%)
Pembroke Park	153	174	215	112	41 (-19%)	62 (+29%)
Somerset/Lucknow Parks	185	178	228	135	50 (-22%)	43 (+19%)
Ivanhoe Reserve	45	79	96	28	17 (-18%)	51 (+53%)
TERRYS CREEK CORRIDOR	229	253	302	180	49 (-16%)	73 (+24%)

Table 29 Summary of changes in native flora species richness 2007 to 2017 for Terrys Creek Corridor

Collectively, there was some increase in native flora species richness from 2007 to 2017, and around 25-30% turnover of species between surveys (Figure 93).



Figure 93 Comparison of species richness from 2007 to 2017 for Terrys Creek Corridor



Figure 94 Native flora from Terrys Creek Corridor: Grevillea buxifolia, Lasiopetalum parviflorum, Leucopogon ericoides

# 8.2.2 Kittys Creek Corridor

Native flora diversity recorded in Kittys Creek Corridor was greatest in Portius Park/Kittys Creek Reserve in 2007 and in 2017 (Table 30). Together, these reserves are much larger than the other reserves, and have a large area of comparatively unimpacted bushland.

Table 30 Summary of changes in native flora species richness 2007 to 2017 for Kittys Creek Corridor

KITTYS CREEK	2007	2017	TOTAL	IN BOTH	IN 2007	IN 2017
KIIII OKELK	2007	2017	RECORDED	SURVEYS	ONLY	ONLY
Pryor Park	60	78	106	32	28 (-26%)	46 (+43%)
Portius Park/Kittys	105	119	148	76	29 (-20%)	43 (+29%)
Creek Reserve						
Martin Reserve	74	68	97	45	29 (-30%)	23 (+24%)
KITTYS CREEK CORRIDOR	150	156	202	104	46 (-23%)	52 (+26%)

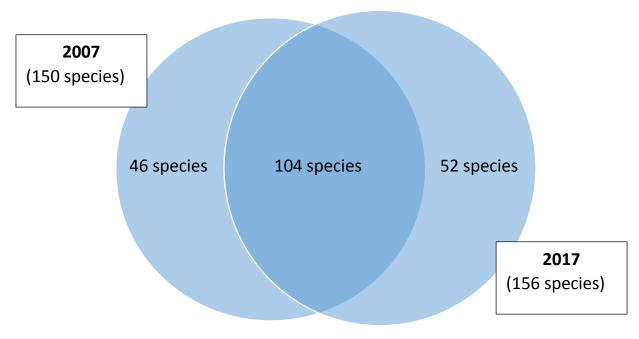


Figure 95 Comparison of species richness from 2007 to 2017 for Kittys Creek Corridor

FLORA SURVEY RESULTS | appliedecology

There was little change in species richness for Pryor Park and Martin Reserve, with a species turnover generally of around 20-30%. A similar pattern was noted for the Kittys Creek Corridor as a whole (Figure 95).



Figure 96 Native flora from Kittys Creek Corridor: Glycine microphylla, Dillwinia retorta, Glochidion ferdinandi

### 8.2.3 Buffalo Creek Creek Corridor & Field of Mars Reserve

Native flora species richness was similar in many of the reserves in the Buffalo Creek Corridor, except for Minga Reserve (Table 31). This is a small, highly modified reserve with a small area of bushland that continues onto several private properties. There was only a minor increase in native flora species richness for most of the reserves, but a species turnover of around 15-40%. Unlike all the other reserves, Barton Park reported a net loss of species.

Field of Mars Reserve was assessed separately as this is a much larger and more floristically diverse area of bushland. Native floristic diversity was greater in this reserve than in any of the three urban creek corridors.

Table 31 Summary of changes in native flora species richness 2007 to 2017 for Buffalo Creek Corridor and Field of Mar.	ŝ
Reserve	

BUFFALO CREEK	2007	2017	TOTAL RECORDED	IN BOTH SURVEYS	IN 2007 ONLY	IN 2017 ONLY
Burrows Park	84	115	130	69	15 (-12%)	46 (+35%)
Minga Reserve	42	50	68	24	18 (-27%)	26 (+38%)
Barton Park	98	67	119	46	52 (-44%)	21 (+18%)
Pidding Park	91	108	130	68	22 (-17%)	40 (+31%)
BUFFALO CREEK	164	179	203	140	24 (-12%)	39 (+19%)
CORRIDOR						
FIELD OF MARS RESERVE	285	298	344	239	46 (-13%)	59 (+17%)

There was only a minor increase in species richness for the Buffalo Creek Corridor between 2007 and 2017 (Figure 97). Turnover of species was around 12-20%, which was more consistent than for any of the individual reserves. This suggests that while species may not have been recorded in the original reserves, they were recorded elsewhere within the catchment. A very similar pattern was noted for Field of Mars Reserve, with minimal increase in species richness from 2007 to 2017, and a species turnover of 13-17% (Figure 98).

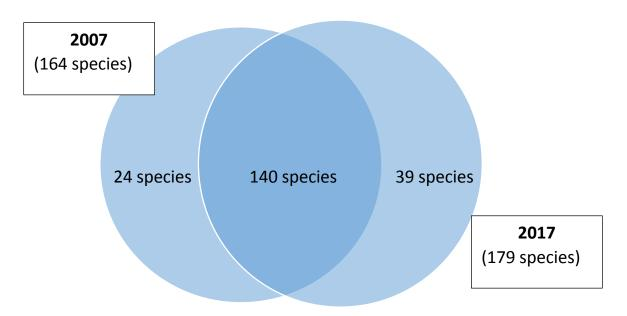


Figure 97 Comparison of species richness from 2007 to 2017 for Buffalo Creek Corridor

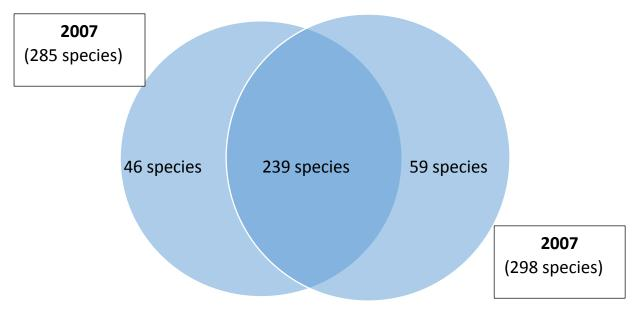


Figure 98 Comparison of species richness from 2007 to 2017 for Field of Mars Reserve



Figure 99 Native flora from Buffalo Creek Corridor: Pimelea linifolia, Hakea dactyloides, Persoonia pinifolia

FLORA SURVEY RESULTS | appliedecology

# 8.3 Regionally significant plant species

Regionally significant plant species were noted for each of the three Creek corridors. Regionally significant status was based on Kubiak's (2005) report Native Plants of the Ryde District -The Conservation Significance of Ryde's Bushland Plants, with supplementary assessments taken from Rare Bushland Plants of Western Sydney (James, McDougall & Benson, 1999).

## 8.4 Access database for reserves species lists

Each of the species recorded in any of the previous surveys (general reserve random meander, ground truthing, targeted threatened species searches) was entered into an Access® database for future use by City of Ryde Council staff.

# 8.5 PIDDING PARK QUADRAT

# 8.5.1 Quadrat location and description

Pidding Park quadrat is located just off Pidding Rd at the eastern end of the reserve (Figure 100).



Figure 100 Location of Pidding quadrat in Pidding Park



Figure 101 Typical view of Pidding Park quadrat (corner marked with orange flagging tape)

FLORA SURVEY RESULTS | appliedecology

Bushland condition in the quadrat at the time of survey was very dry, with a thick layer of leaf litter between trees and shrubs in open woodland (Figure 101).

## 8.5.2 Summary of species: 2007-2017

There was a notable change in species richness between 2007 and 2017, with 2 native flora species gained since 2007, and 16 native flora species not recorded in the subsequent 2017 survey (Table 32). Most of the species not recorded were forbs (5 species) and small shrubs (7 species). Extremely dry conditions would have affected the germination success for forbs on site, and these species may still be present as underground structures or in the soil seedbank. Similarly, small shrubs show less resilience in prolonged dry conditions, and this may have affected the observed species composition. Like forbs, it is very likely that the 'missing' shrubs are present in the soil seedbank.

In native bushland, introduced species are considered weeds. Reduction in diversity is generally the result of weed control activities (contract bush regeneration, bushcare). Increase in species numbers is due to invasion by new species to the area, in this case, the survey quadrat. Three species of introduced forbs were not recorded in 2017, and may be absent from the current survey due to dry weather conditions. Additional species were recorded in 2017, including a vine, small shrub and tree, suggesting that there has been little or no weed control in the area over recent years.

Table 32 Change in sp	ecies numbers in Pidding Park quadrat for plants wit	th different growth habits between 2007 and 2017
PLANT FORM	NATIVE SPECIES	INTRODUCED SPECIES

PLANT FORM	ľ	NATIVE SPECIE	:S	INT	INTRODUCED SPECIES			
	2007	2017	CHANGES	2007	2017	CHANGES		
Ferns	2	3	+1	0	0	No change		
Herbs	9	4	-5	4	1	-3		
Grasses	14	12	-2	3	3	No change		
Scrambler/vines	7	7	+1,-1	2	2	+1,-1		
Small shrubs	19	12	-7	2	3	+1		
Tall shrubs	6	5	-1	1	1	No change		
Trees	3	3	No change	2	3	+1		
TOTAL	60	46	+2, -16	14	13	+3, -4		

### 8.5.3 Changes in cover

Changes in vegetation composition are the result of two factors: a change in the species present, and a change in the relative cover of those species that are present. Species were grouped as native or introduced, and then categorised according to growth form. For each native species, the cover class either (i) was unchanged, (ii) increased, or (iii) decreased (Figure 102). For forbs and small shrubs, more than half the species present showed a reduction in cover in 2017 when compared to 2007. Both of these species groups therefore showed a reduction in species richness and a reduction in cover, or unchanged cover extent by each of the species present in 2017. Very few of these species showed an increase in cover.

The same was observed for introduced forb species in the quadrat, with all species showing a reduction in cover. Introduced species in each of the other floristic habit groups showed a fairly consistent increase in cover extent (Figure 103).

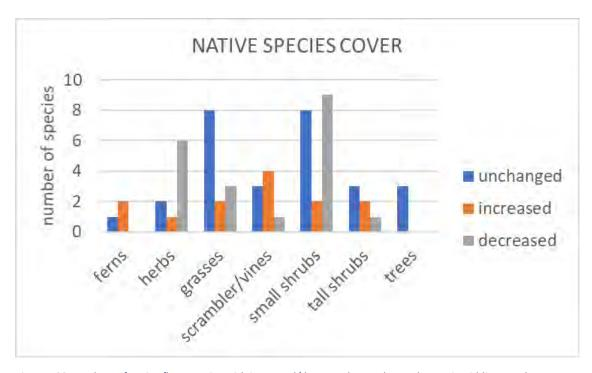


Figure 102 Numbers of native flora species with increased/decreased or unchanged cover in Pidding quadrat

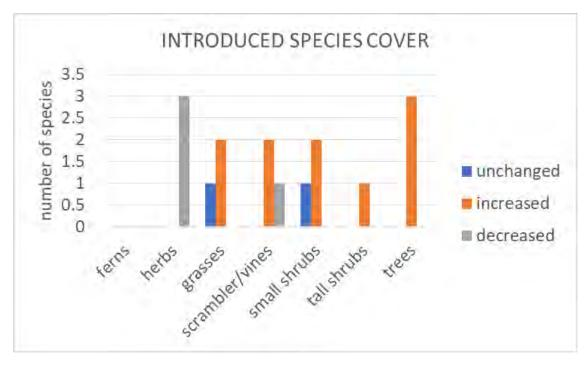


Figure 103 Numbers of introduced flora species with increased/decreased or unchanged cover in Pidding quadrat

Given the net decrease in native species richness (-14 species), and decrease or absence of increase in cover extent for native flora, coupled with a general increase in the cover extent for introduced species, the condition trajectory for this quadrat is degrading.

7 FLORA SURVEY RESULTS | appliedecology

# 8.6 STRANGERS CREEK QUADRAT

# 8.6.1 Quadrat location and description

Strangers Creek quadrat is located just off the Sand Track at the northwestern end of Field of Mars Reserve (Figure 104).



Figure 104 Location of Strangers Creek quadrat in Field of Mars Reserve



Figure 105 Typical view of Strangers Creek quadrat (left of orange flagging tape which marks the western boundary)

Vegetation in Strangers Creek quadrat shows the effects of a lengthy dry period, with limited flowering and seeding observed, some wilting of vegetation, and a noteworthy layer of leaf litter (Figure 105).

## 8.6.2 Summary of species: 2007-2017

There was a notable change in species richness between 2007 and 2017, with 7 native flora species gained since 2007, and 19 native flora species not recorded in the subsequent 2017 survey (Table 33). While there was some loss of forbs (-4 species), most of the species not recorded were small shrubs (11 species). Extremely dry conditions may have affected the germination success for forbs on site, and these species would still be present in the soil seedbank.

The Field of Mars Reserve Fires devastated part of the reserve by bush fires in 2002 (Wikipedia, accessed December 2017). Five years later, during the first survey in 2007, there were numerous *Acacia* species recorded. Acacias are good colonisers and will respond rapidly post fire, resulting in a major presence in the quadrat in 2007. Ten years later, however, the vegetation has become more stabilised, and colonising species tend to be less well represented. Many of the smaller Acacias have reached the end of their lifespan between 5 and 15 years post fire, and it is not surprising that there were notably fewer of these species present. As well, small shrubs show less resilience in prolonged dry conditions, and this may have affected the observed species composition. These species may also have been affected by browsing or grazing, possibly by rabbits, bandicoots or macropods. Like the forbs, it is very likely that the 'missing' shrubs are present in the soil seedbank.

In native bushland, introduced species are considered weeds. Reduction in diversity is generally the result of weed control activities (contract bush regeneration, bushcare). Increase in species numbers is due to invasion by new species to the area, in this case, the survey quadrat. Two species of introduced flora were not recorded in 2017, and may be absent from the current survey due to dry weather conditions, or possibly as a result of ongoing targeted weed control activities. No additional species of introduced flora were recorded in 2017. The absence of change in species numbers for small shrubs and tall shrubs since 2007 supports the observed reduction in species numbers being due to weather as woody weeds are generally among the first to be targeted during bush regeneration.

Table 33 Change in species numbers in Strangers Creek quadrat for plants with different growth habits between 2007 & 2017

PLANT FORM	NATIVE SPECIES			INTRODUCED SPECIES		
	2007	2017	SPECIES	2007	2017	SPECIES
Ferns	3	2	-1	0	0	No change
Herbs	11	7	-4	0	0	No change
Grasses	16	15	+1,-2	2	1	-1
Scrambler/vines	6	7	+1	1	0	-1
Small shrubs	28	19	+2,-11	3	3	No change
Tall shrubs	2	3	+2,-1	1	1	No change
Trees	3	4	+1	0	0	No change
TOTAL	69	57	+7, -19	7	5	-2

### 8.6.3 Changes in cover

Changes in vegetation composition are the result of two factors: a change in the species present, and a change in the relative cover of those species that are present. Species were grouped as native

or introduced, and then categorised according to growth form. For each native species, the cover class either (i) was unchanged, (ii) increased, or (iii) decreased (Figure 106). For forbs and small shrubs, more than half the species present showed a reduction in cover in 2017 when compared to 2007. Both of these species groups therefore showed a reduction in species richness and a reduction in cover, or unchanged cover extent by each of the species present in 2017. Very few of these species showed an increase in cover.

The same was observed for introduced forb species in the quadrat, with all species showing a reduction in cover. Introduced species in each of the other floristic habit groups showed a fairly consistent increase in cover extent (Figure 107).

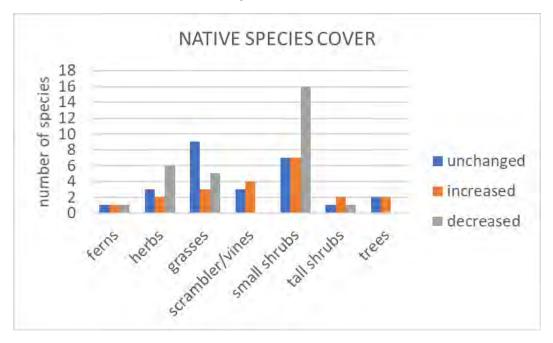


Figure 106 Numbers of native flora species with increased/decreased or unchanged cover in Strangers Creek quadrat

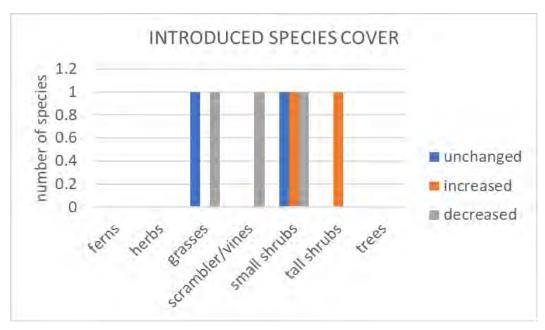


Figure 107 Numbers of introduced flora species with increased/decreased or unchanged cover in Strangers Creek quadrat

# 8.7 PIMELEA CURVIFLORA QUADRAT

# 8.7.1 Quadrat location and description

The *Pimelea curviflora* quadrat is located behind crypts in Field of Mars Reserve Cemetery (Figure 108).



Figure 108 Location of Pimelea curviflora quadrat in Field of Mars Reserve



Figure 109 Typical view of Pimelea curviflora quadrat (corner tagged with orange flagging tape, string line showing boundary)

FLORA SURVEY RESULTS |

Vegetation in *Pimelea curviflora* quadrat shows the effects of a lengthy dry period, with limited flowering and seeding observed, some wilting of vegetation, and a thick layer of leaf litter (Figure 109).

#### 8.7.2 Summary of species: 2007-2017

There was no net change in species richness between 2007 and 2017, with 8 native flora species gained since 2007, and 8 native flora species not recorded in the subsequent 2017 survey (Table 34), although this is a proportionally high turnover of species. The greatest changes in diversity were for small shrubs, with 3 species gained and 5 species 'lost'. The Field of Mars Reserve Fires devastated part of the reserve by bush fires in 2002 (Wikipedia, accessed December 2017). Five years later, during the first survey in 2007, there were numerous *Acacia* species recorded. Acacias are good colonisers and will respond rapidly post fire, resulting in a major presence in the quadrat in 2007. Ten years later, however, the vegetation has become more stabilised, and colonising species tend to be less well represented. Many of the smaller Acacias have reached the end of their lifespan between 5 and 15 years post fire, and it is not surprising that there were notably fewer of these species present. As well, small shrubs show less resilience in prolonged dry conditions, and this may have affected the observed species composition. These species may also have been affected by browsing or grazing, possibly by rabbits, bandicoots or macropods. Like the forbs, it is very likely that the 'missing' shrubs are present in the soil seedbank.

In native bushland, introduced species are considered weeds. Reduction in diversity is generally the result of weed control activities (contract bush regeneration, bushcare). Increase in species numbers is due to invasion by new species to the area, in this case, the survey quadrat. Three species of introduced forbs were not recorded in 2017, and may be absent from the current survey due to dry weather conditions. Additional species were recorded in 2017, including a vine, small shrub and tree, suggesting that there has been little or no weed control in the area over recent years.

Table 34 Change in species numbers in Pimelea quadrat for plants with different growth habits between 2007 and 2017
---

PLANT FORM	NT FORM NATIVE SPECIES			INTRODUCED SPECIES			
	2007	2017	CHANGES	2007	2017	CHANGES	
Ferns	0	0	No change	0	0	No change	
Herbs	8	6	-2	0	0	No change	
Grasses	14	14	+1,-1	0	0	No change	
Scrambler/vines	4	5	+1	0	1	+1	
Small shrubs	20	18	+3, -5	0	1	+1	
Tall shrubs	3	5	+2	0	0	No change	
Trees	4	5	+1	0	1	+1	
TOTAL	53	53	+8, -8	0	3	+3	

## 8.7.3 Changes in cover

Changes in vegetation composition are the result of two factors: a change in the species present, and a change in the relative cover of those species that are present. Species were grouped as native or introduced, and then categorised according to growth form. For each native species, the cover class either (i) was unchanged, (ii) increased, or (iii) decreased (Figure 110). For most floristic forms, most of the species present remained unchanged or showed an increase in cover in 2017 compared to 2007. Overall, species richness was unchanged and cover extent was unchanged or increased for each of the species present in 2017.

In contrast, for introduced species in the quadrat, there was a fairly consistent increase in cover extent (Figure 111) that accompanied the net increase in species numbers.

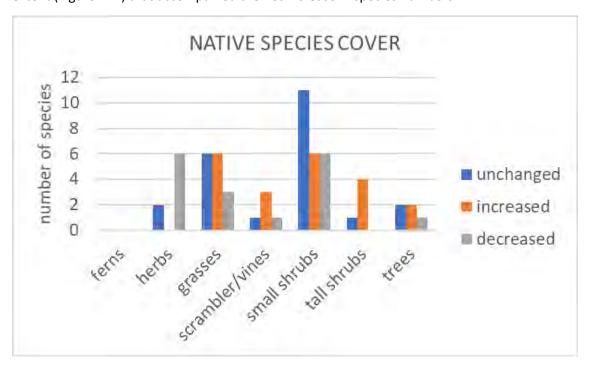


Figure 110 Numbers of native flora species with increased/decreased or unchanged cover in Pimelea curviflora quadrat

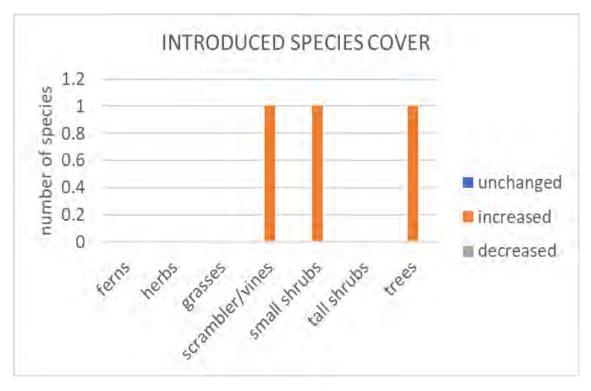


Figure 111 Numbers of introduced flora species with increased/decreased or unchanged cover in Pimelea curviflora quadrat

183

# 8.8 BURROWS PARK QUADRAT

# 8.8.1 Quadrat location and description

The Burrows Park quadrat is located behind houses, just off Princes St, Ryde (Figure 112).



Figure 112 Location of Burrows quadrat in Burrows Park



Figure 113 Typical view of Burrows Park quadrat (looking towards southwestern corner)

Vegetation in Burrows quadrat shows the effects of a lengthy dry period, with limited flowering and seeding observed, extensive wilting of vegetation, and a thick layer of leaf litter (Figure 113).

#### 8.8.2 Summary of species: 2007-2017

There was a notable change in species richness between 2007 and 2017, with 4 native flora species gained since 2007, and 13 native flora species not recorded in the subsequent 2017 survey (Table 35). Many of the species not recorded were forbs (6 species), although 'loss' of species was noted for most floristic forms. Extremely dry conditions would have affected the germination success for forbs on site, and these species may still be present as underground structures or in the soil seedbank. Similarly, many of the other floristic forms would have been affected by prolonged dry conditions, and this may have affected the observed species composition. Like forbs, it is very likely that the 'missing' species are present in the soil seedbank.

In native bushland, introduced species are considered weeds. Reduction in diversity is generally the result of weed control activities (contract bush regeneration, bushcare). Increase in species numbers is due to invasion by new species to the area, in this case, the survey quadrat. Eight species of introduced forbs were not recorded in 2017, and may be absent from the current survey due to dry weather conditions. Five additional species were recorded in 2017, and these may have been introduced to the site from neighbouring properties. Despite this, there is evidence of bush regeneration on site, and there were less weeds recorded in the current survey than in 2007. Other evidence for bush regeneration activities on site include the absence of corner posts for the quadrat. Three were unable to be located, and the fourth was found accidentally after more than an hour of searching, hidden in a dense clump of Lomandras. The other three posts may have been removed during bush regeneration works.

Table 35 Change in species numb	bers in Burrows auadrat for p	lants with different growth	habits between 2007 and 2017

PLANT FORM	NATIVE SPECIES			INTRODUCED SPECIES			
	2007	2017	CHANGES	2007	2017	CHANGES	
Ferns	1	0	-1	0	0	No change	
Herbs	8	2	-6	7	2	-5	
Grasses	12	10	-2	2	1	-1	
Scrambler/vines	8	6	-2	4	3	+1,-2	
Small shrubs	8	8	+2,-2	1	2	+1	
Tall shrubs	1	4	+2	2	4	+2	
Trees	3	3	No change	2	3	+1	
TOTAL	41	33	+4, -13	18	15	+5, -8	

#### 8.8.3 Changes in cover

Changes in vegetation composition are the result of two factors: a change in the species present, and a change in the relative cover of those species that are present. Species were grouped as native or introduced, and then categorised according to growth form. For each native species, the cover class either (i) was unchanged, (ii) increased, or (iii) decreased (Figure 114). In Burrows Park quadrat, there was a significant reduction in cover extent for forbs in 2017 when compared to 2007. Many of the other species groups also showed a reduction in cover, or unchanged cover extent by each of the species present in 2017. Few species showed an increase in cover.

Changes in cover extent were mixed for introduced species. Most floristic groups showed consistent increases in cover for introduced species, but some groups also had a number of species that had

reduced cover. In particular, around two thirds of the species of forbs had reduced cover extent in 2017 compared to 2007 (Figure 115).

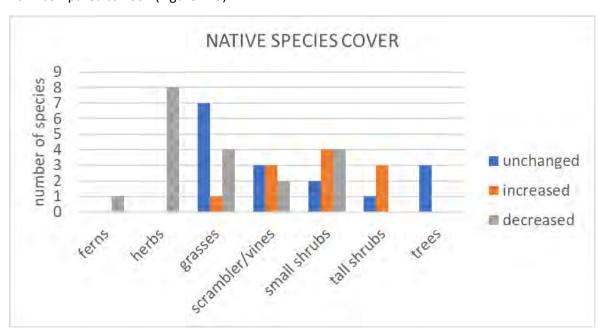


Figure 114 Numbers of native flora species with increased/decreased or unchanged cover in Burrows quadrat

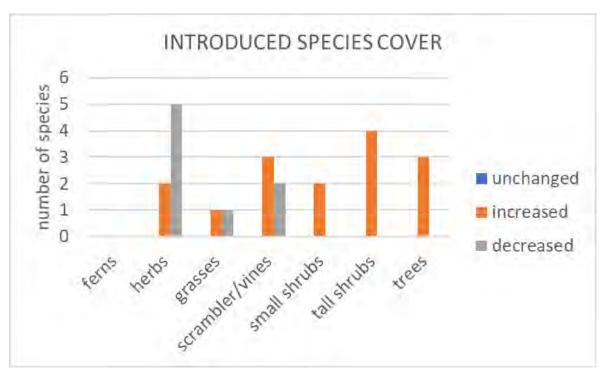


Figure 115 Numbers of introduced flora species with increased/decreased or unchanged cover in Burrows quadrat

# 8.9 KITTYS CREEK QUADRAT

# 8.9.1 Quadrat location and description

The Portius Park survey quadrat is located behind houses off Blue Gum Drive/Wolfe Rd (Figure 116).



Figure 116 Location of Wolfe Rd quadrat in Portius Park



Figure 117 Typical view of Wolfe Rd quadrat (corner marked with orange flagging tape)

Bushland condition in the quadrat at the time of survey was very dry, with a thick layer of leaf litter between Xanthorrhoeas, trees and shrubs in open woodland (Figure 117).

#### 8.9.2 Summary of species: 2007-2017

There was a notable change in species richness between 2007 and 2017, with 2 native flora species gained since 2007, and 17 native flora species not recorded in the subsequent 2017 survey (Table 36). Most of the species not recorded were forbs (10 species) and small shrubs (6 species). Extremely dry conditions would have affected the germination success for forbs on site, and these species may still be present as underground structures or in the soil seedbank. Forbs, in particular, may have been affected by smothering from the dense leaf litter layer present. Similarly, small shrubs show less resilience in prolonged dry conditions, and this may have affected the observed species composition. Like forbs, it is very likely that the 'missing' shrubs are present in the soil seedbank.

In native bushland, introduced species are considered weeds. Reduction in diversity is generally the result of weed control activities (contract bush regeneration, bushcare). Increase in species numbers is due to invasion by new species to the area, in this case, the survey quadrat. Three additional species were recorded in 2017, including a small shrub, tall shrub, and tree. Woody weeds such as these are often introduced through bird droppings, where birds feed on fleshy fruits elsewhere, and then deposit the seed with their droppings while perching on roost trees around the edge of the reserve.

Table 36 Change in species numbers in	Wolfe Rd auadrat f	for plants with different of	growth habits between 2007 and 2017

PLANT FORM	NATIVE SPECIES			INTRODUCED SPECIES		
	2007	2017	CHANGES	2007	2017	CHANGES
Ferns	1	1	No change	0	0	No change
Herbs	13	3	-10	0	0	No change
Grasses	11	11	No change	0	0	No change
Scrambler/vines	3	3	No change	1	1	No change
Small shrubs	22	18	+2,-6	0	1	+1
Tall shrubs	6	6	No change	0	1	+1
Trees	4	3	-1	0	1	+1
TOTAL	60	45	+2, -17	1	4	+3

### 8.9.3 Changes in cover

Changes in vegetation composition are the result of two factors: a change in the species present, and a change in the relative cover of those species that are present. Species were grouped as native or introduced, and then categorised according to growth form. For each native species, the cover class either (i) was unchanged, (ii) increased, or (iii) decreased (Figure 118). For forbs and small shrubs, more than half the species present showed a reduction in cover in 2017 when compared to 2007. Interestingly, a number of small shrubs and tall shrubs showed an increase in cover since 2007, while species with other floristic forms were unchanged or had minor changes in cover extent.

The opposite was observed for introduced forb species in the quadrat, with all species showing a increase in cover. This pattern was consistent for species in each of the larger floristic form groupings (Figure 119).

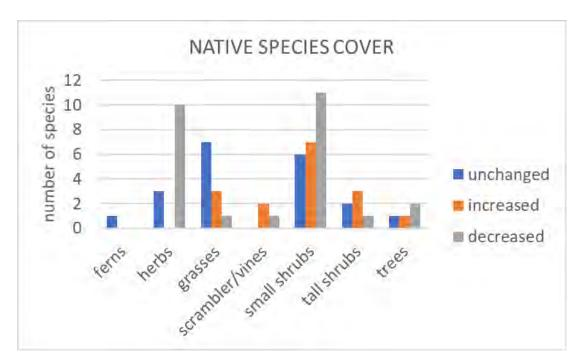
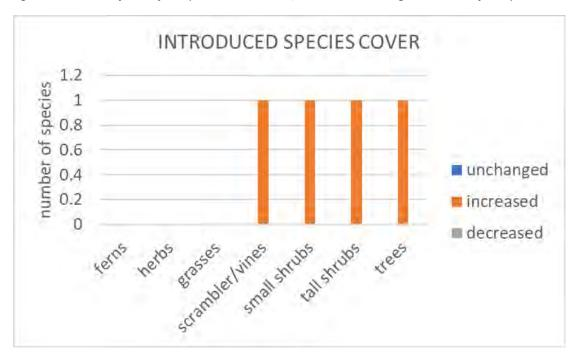


Figure 118 Numbers of native flora species with increased/decreased or unchanged cover in Wolfe Rd quadrat



Figure~119~Numbers~of~introduced~flora~species~with~increased/decreased~or~unchanged~cover~in~Wolfe~Rd~quadrat

189

# **8.10 LUCKNOW PARK QUADRAT**

# 8.10.1 Quadrat location and description

The Lucknow/Somerset quadrat is located in the road reserve between the two parks, off Crimea Rd in Marsfield (Figure 120).



Figure 120 Location of Lucknow/Somerset quadrat between Lucknow and Somerset Parks



Figure 121 Typical view of Lucknow/Somerset quadrat (looking toward northeastern corner)

Vegetation in Lucknow/Somerset quadrat shows the effects of a lengthy dry period, with limited flowering and seeding observed, some wilting of vegetation, and a thick layer of leaf litter (Figure 121).

#### 8.10.2 Summary of species: 2007-2017

There was a small net change in species richness between 2007 and 2017, with 4 native flora species gained since 2007, and 9 native flora species not recorded in the subsequent 2017 survey (Table 37). Most of the species not recorded were small shrubs (5 species). Extremely dry conditions would have affected the germination success for many species on site, and these species may still be present as underground structures or in the soil seedbank. Similarly, small shrubs show less resilience in prolonged dry conditions, and this may have affected the observed species composition. The observed changes in this quadrat raise questions about a reasonable or expectable level of turnover of species within a bushland patch, or vegetation community patch.

In native bushland, introduced species are considered weeds. No introduced species were recorded in this quadrat in 2007 or in 2017.

Table 37 Change in species numbers in Lucknow/Somerset quadrat for plants with different growth habits between 20	<i>207</i>
and 2017	

PLANT FORM	NATIVE SPECIES			INT	RODUCED S	SPECIES
	2007	2017	CHANGES	2007	2017	CHANGES
Ferns	1	1	No change	0	0	No change
Herbs	12	10	-2	0	0	No change
Grasses	16	15	-1	0	0	No change
Scrambler/vines	3	4	+1	0	0	No change
Small shrubs	30	27	+2,-5	0	0	No change
Tall shrubs	5	5	+1,-1	0	0	No change
Trees	2	2	No change	0	0	No change
TOTAL	69	64	+4, -9	0	0	No change

#### 8.10.3 Changes in cover

Changes in vegetation composition are the result of two factors: a change in the species present, and a change in the relative cover of those species that are present. Species were grouped as native or introduced, and then categorised according to growth form. For each native species, the cover class either (i) was unchanged, (ii) increased, or (iii) decreased (Figure 102). For most of the floristic form groupings, more than half the species present showed no change in cover extent in 2017 when compared to 2007. Small shrub species showed a reduction in cover extent, or unchanged cover extent in 2017. Very few of the floristic form groupings showed a notable increase in cover.

Again, there were no introduced species recorded in the quadrat in 2007 or in 2017, and so there was no observed change in cover extent. This was accompanied by a high native species richness (Figure 123).

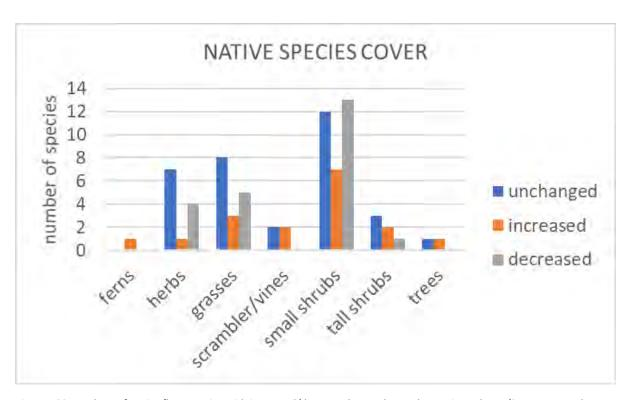


Figure 122 Numbers of native flora species with increased/decreased or unchanged cover in Lucknow/Somerset quadrat



Figure 123 There was a high native flora species richness and an absence of introduced flora in the Lucknow/Somerset quadrat

# **8.11 PEMBROKE SOUTH QUADRAT**

# 8.11.1 Quadrat location and description

Pembroke South quadrat is located behind the APZ for houses on Menzies Rd, Marsfield (Figure 124).



Figure 124 Location of Pembroke South quadrat in Pembroke Park



Figure 125 Typical view of Pembroke South quadrat (looking towards southwestern corner, marked with orange tape)

Bushland condition in the quadrat at the time of survey was very dry, with a thick layer of leaf litter between trees and shrubs in open woodland (Figure 125).

#### 8.11.2 Summary of species: 2007-2017

There was a notable change in species richness between 2007 and 2017, with 5 native flora species gained since 2007, and 10 native flora species not recorded in the subsequent 2017 survey (Table 38). Most of the species not recorded were forbs (5 species) and small shrubs (7 species). Extremely dry conditions would have affected the germination success for forbs on site, especially since this quadrat is located higher on the top of a sandstone ridge, with shallow and well drained soils. These species may still be present in the soil seedbank. Similarly, small shrubs show less resilience in prolonged dry conditions, and this may have affected the observed species composition. Like forbs, it is very likely that the 'missing' shrubs are present in the soil seedbank.

In native bushland, introduced species are considered weeds. Reduction in diversity is generally the result of weed control activities (contract bush regeneration, bushcare). Increase in species numbers is due to invasion by new species to the area, in this case, the survey quadrat. Three species of introduced forbs were not recorded in 2017, and may be absent from the current survey due to dry weather conditions. Additional species were recorded in 2017, including a vine and a tree, suggesting that there has been little or no weed control in the area over recent years.

Table 38 Change in species numbers in Pembroke South quadrat for plants with different growth habits between 2007 ar	d
2017	

PLANT FORM		NATIVE SPECIES			RODUCED SPE	CIES
	2007	2017	CHANGES	2007	2017	CHANGES
Ferns	0	0	No change	0	0	No change
Herbs	7	3	-4	2	1	-1
Grasses	12	11	-1	2	0	-2
Scrambler/vines	2	3	+1	1	2	+1
Small shrubs	15	15	+3,-3	1	1	No change
Tall shrubs	6	4	-2	1	1	No change
Trees	3	4	+1	0	1	+1
TOTAL	45	40	+5, -10	7	6	+2, -3

#### 8.11.3 Changes in cover

Changes in vegetation composition are the result of two factors: a change in the species present, and a change in the relative cover of those species that are present. Species were grouped as native or introduced, and then categorised according to growth form. For each native species, the cover class either (i) was unchanged, (ii) increased, or (iii) decreased (Figure 126). For this quadrat there was no clear pattern. For forbs, all of the species present showed a reduction in cover in 2017 when compared to 2007. Graminoids and small shrubs were predominantly unchanged in the extent of cover, while the other floristic form groupings had increased cover extent for some species and decreased cover extent for others.

The same was observed for introduced species in the quadrat, with most floristic form groupings showing a reduction in cover extent for some species and an increase in cover for others (Figure 127). Graminoids were the exception to this pattern, with all species showing a reduction in cover extent since 2007, possibly because of grazing predation from the high numbers of rabbits and bandicoots observed in the area.

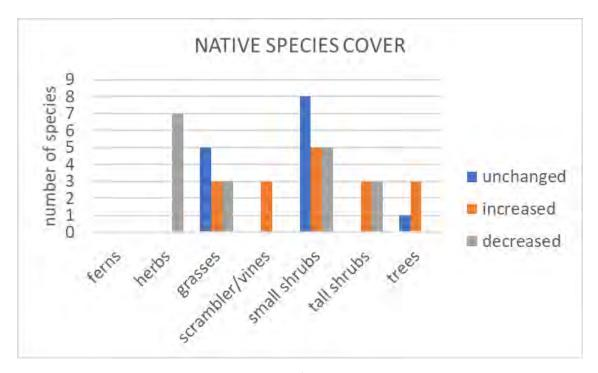


Figure 126 Numbers of native flora species with increased/decreased or unchanged cover in Pembroke South quadrat

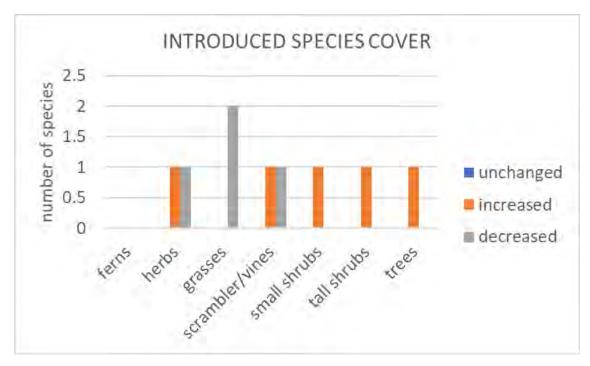


Figure 127 Numbers of introduced flora species with increased/decreased or unchanged cover in Pembroke South quadrat

## 8.12 PEMBROKE - TERRYS CREEK QUADRAT

# 8.12.1 Quadrat location and description

Pembroke Terrys Creek quadrat is located on Terrys Creek Walk, at the bottom of an informal track from Menzies Rd, Marsfield (Figure 128).



Figure 128 Location of Pembroke Terrys Creek quadrat in Pembroke Park



Figure 129 Typical view of Pembroke Terrys Creek Park quadrat (looking across quadrat from southeastern corner)

Bushland condition in the quadrat at the time of survey was dry, with a thick layer of leaf litter on top of a dense groundcover between trees and shrubs in open forest (Figure 129).

## 8.12.2 Summary of species: 2007-2017

There was a notable change in species richness between 2007 and 2017, with 9 native flora species gained since 2007, and 7 native flora species not recorded in the subsequent 2017 survey (Table 39). Unlike most other quadrats, there were more species recorded in 2017 compared to 2007. The major area of gain was for vines and scramblers with an increase from 4 species in 2007 to 8 species in 2017. Other floristic form groupings typically had no net change, with one or more species 'lost' and the same number gained over the 10 years.

In native bushland, introduced species are considered weeds. Reduction in diversity is generally the result of weed control activities (contract bush regeneration, bushcare). Increase in species numbers is due to invasion by new species to the area, in this case, the survey quadrat. For this quadrat, there was no change in the number of introduced species, nor in the species composition present.

Table 39 Change in species numbers in Pembroke Terrys Creek quadrat for plants with diff	ferent growth habits between
2007 and 2017	

PLANT FORM	NATIVE SPECIES			INT	RODUCED SP	ECIES
	2007	2017	CHANGES	2007	2017	CHANGES
Ferns	1	1	No change	0	0	No change
Herbs	5	5	+1,-1	0	0	No change
Grasses	12	12	+1,-1	0	0	No change
Scrambler/vines	4	8	+4	0	0	No change
Small shrubs	19	19	+3,-3	2	2	No change
Tall shrubs	6	4	-2	1	1	No change
Trees	3	3	No change	1	1	No change
TOTAL	50	52	+9, -7	4	4	No change

#### 8.12.3 Changes in cover

Changes in vegetation composition are the result of two factors: a change in the species present, and a change in the relative cover of those species that are present. Species were grouped as native or introduced, and then categorised according to growth form. For each native species, the cover class either (i) was unchanged, (ii) increased, or (iii) decreased (Figure 130). For small shrubs, around half the species present showed an increase in cover in 2017 when compared to 2007. Graminoids were predominantly unchanged in the extent of cover, while vines showed a slight overall change in cover, probably due to the presence of new species. There was no real trend in cover for the other floristic form groupings for this quadrat.

The same was observed for introduced species in the quadrat, with half the species recorded showing no change in cover. Minor increases in cover extent for some small shrub species were accompanied by minor decreases for other small shrub species (Figure 131).

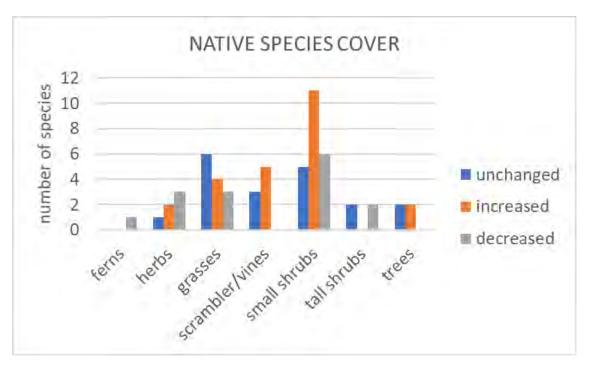


Figure 130 Numbers of native flora species with increased/decreased or unchanged cover in Pembroke Terrys Creek quadrat

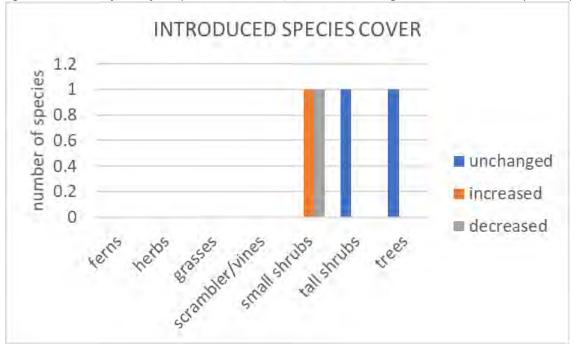


Figure 131 Numbers of introduced flora species with increased/decreased or unchanged cover in Pembroke Terrys Creek quadrat

# **8.13 PEMBROKE NORTH QUADRAT**

# 8.13.1 Quadrat location and description

Pembroke North quadrat is also located on Terrys Creek Walk, behind CSIRO premises (Figure 132).



Figure 132 Location of Pembroke North quadrat in Pembroke Park



Figure 133 Typical view of Pembroke North quadrat (corner marked with orange flagging tape)

Bushland condition in the quadrat at the time of survey was dry, with a scattered layer of leaf litter between trees and shrubs in open woodland (Figure 133). Areas of bare or nearly bare earth could easily be attributed to the activities of Brush Turkeys on the site, with a very large mound beside Terrys Creek Walk, just outside the quadrat boundary.

### 8.13.2 Summary of species: 2007-2017

There was a notable change in species richness between 2007 and 2017, with 4 native flora species gained since 2007, and 13 native flora species not recorded in the subsequent 2017 survey (Table 40). Most of the species not recorded were forbs (5 species) and graminoids (4 species). Extremely dry conditions would have affected the germination success for forbs on site, and these species may still be present as underground structures or in the soil seedbank. Reduction in cover extent for graminoids may be the result of grazing by rabbits and bandicoots, although, like forbs, it is very likely that the 'missing' shrubs are present in the soil seedbank. Ongoing scratching and scraping of the litter layer and soil surface by Brush Turkeys may have had an impact on the observed species richness, especially when coupled with the very dry weather conditions.



Figure 134 Brush Turkey mound near the quadrat

In native bushland, introduced species are considered weeds. Reduction in diversity is generally

the result of weed control activities (contract bush regeneration, bushcare). Increase in species numbers is due to invasion by new species to the area, in this case, the survey quadrat. For this quadrat, there was very little change in species composition for introduced species.

Table 40 Change in species numbers in Pembroke North quad for plants with different growth habits between 2007 and	
2017	

PLANT FORM NATIVE SPECIES				INTRODUCED SPECIES		
	2007	2017	CHANGES	2007	2017	CHANGES
Ferns	1	1	no change	0	0	No change
Herbs	6	1	-5	1	0	-1
Grasses	12	10	+2,-4	0	0	No change
Scrambler/vines	5	5	+1,-1	0	1	+1
Small shrubs	11	10	+1,-2	2	2	No change
Tall shrubs	4	3	-1	1	1	No change
Trees	4	4	no change	3	2	-1
TOTAL	43	34	+4, -13	7	6	+1, -2

### 8.13.3 Changes in cover

Changes in vegetation composition are the result of two factors: a change in the species present, and a change in the relative cover of those species that are present. Species were grouped as native or introduced, and then categorised according to growth form. For each native species, the cover class either (i) was unchanged, (ii) increased, or (iii) decreased (Figure 135). For this quadrat, changes

in cover extent appeared random. Within most floristic form groupings, there were increases in cover for some species and decreases for others, or some species had constant cover.

The same was observed for introduced forb species in the quadrat, with no clear pattern of changes in cover. In general, most introduced species in each of the other floristic habit groups showed a fairly consistent decrease in cover extent (Figure 136).

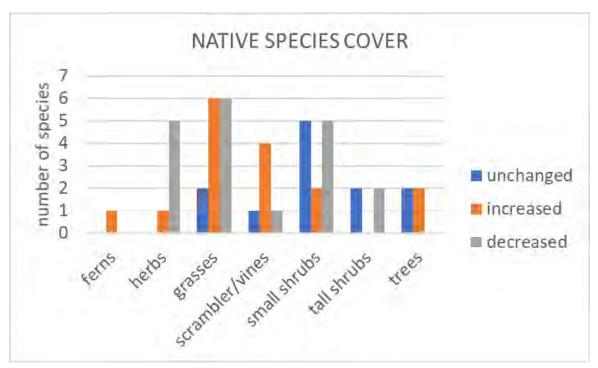


Figure 135 Numbers of native flora species with increased/decreased or unchanged cover in Pembroke North quadrat

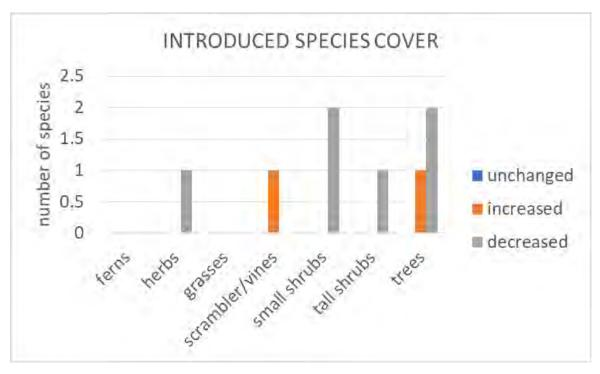


Figure 136 Numbers of introduced flora species with increased/decreased or unchanged cover in Pembroke North quadrat

201

#### 8.14 SUMMARY OF VEGETATION CHANGES OVER TIME

#### 8.14.1 Species richness

Species richness in each quadrat varied between 2007 and 2017 (Figure 137). The quadrats with the greatest species diversity in 2007 were Strangers Creek (69 species) and Lucknow/Somerset (69 species). These were also the most floristically diverse in 2017, but both quadrats had fewer native species than in 2007. This trend of fewer native flora species was fairly constant across all the quadrats, with the exception of *Pimelea curviflora* quadrat, which had no net change, and Pembroke-Terrys Creek, which had a small increase in species richness.

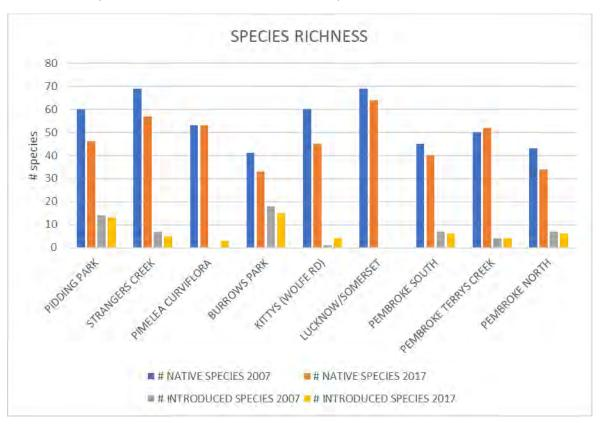


Figure 137 Comparison of native and introduced flora species richness between 2007 and 2017 for survey quadrats

The quadrats with the most introduced species were similar in both survey periods, with Burrows Park quadrat having the greatest number of weed species, followed by Pidding Park quadrat. Both of these reserves have a high level of impact from surrounding areas, and this is reflected in the weed burden throughout the reserves. Again, there was a fairly consistent reduction in introduced flora species richness for each quadrat between 2007 and 2017, with the exception of Pimelea curviflora quadrat and Kittys Creek quadrat, both of which had an increase in weed species, and Lucknow/Somerset Parks quadrat which was weed free during both survey periods.

## 8.14.2 Vegetation condition

Using the relative change in species richness and cover extent for native species, and the corresponding relative change in species richness and cover extent for introduced species, it is possible to estimate an overall vegetation health trajectory for each quadrat. The defining characteristics of trajectory conditions is provided in Table 41.

Table 41 Defining characteristics for species richness and cover extent of native and introduced species for vegetation condition trajectories

TRAJECTORY	DEFINING CHARACTERISTICS
DEGRADING	decrease in numbers and cover extent for native species with
	increase in numbers or cover extent for introduced species
MINOR	decrease in numbers or cover extent for native species with
DEGRADING	unchanged numbers or cover extent for introduced species OR
	unchanged numbers or cover extent for native species with
	increased numbers or cover extent for introduced species
STABLE	little or no change in numbers or cover extent for native species with
	no change in numbers or cover extent for introduced species
IMPROVING	no change or increase in numbers or cover extent for native species with
	no change or decrease in numbers or cover extent for introduced species

Data collected for each of the detailed condition survey quadrats was assessed to determine the overall vegetation condition changes and express this as a vegetation health trajectory (Table 42). Species numbers and cover extent were considered to be unchanged if the net change (species gained minus species not recorded) was 0, and included +/-1 species. A change of more than 1 species counted as an increase or decrease in species richness or number of species with a change in cover class.

Table 42 Changes in species richness and cover extent of native and introduced species used to determine vegetation condition trajectories for detailed survey quadrats

QUADRAT	NO. NATIVE SPECIES	NO. INTRODUCED SPECIES	COVER EXTENT NATIVES	COVER EXTENT INTRODUCED SPECIES	OVERALL CONDITION TRAJECTORY
BUFFALO CREEK	CORRIDOR				
BURROWS PARK	decreased	decreased	decreased or unchanged	increased	DEGRADING
PIDDING PARK	decreased	unchanged	decreased or unchanged	increased	DEGRADING
FIELD OF MARS F	RESERVE ADDITIONAL O	QUADRATS			
STRANGERS CREEK	decreased	decreased	decreased or unchanged	unchanged	MINOR DEGRADING
PIMELEA CURVIFLORA	unchanged	increased	unchanged or increased	increased	MINOR DEGRADING
KITTYS CREEK CO	RRIDOR				
KITTYS (WOLFE RD)	decreased	increased	decreased or unchanged	increased	DEGRADING
TERRYS CREEK CO	ORRIDOR				
LUCKNOW- SOMERSET	decreased	absent	unchanged or decreased	absent	STABLE
PEMBROKE NORTH	decreased	unchanged	decreased or unchanged	decreased	MINOR DEGRADING
PEMBROKE TERRYS CREEK	increased	unchanged	increased or unchanged	unchanged	IMPROVING
PEMBROKE SOUTH	decreased	unchanged	decreased or unchanged	unchanged	MINOR DEGRADING

## 9 GROUND TRUTHING VEGETATION COMMUNITY MAPPING

A total of 49 mapped vegetation community patches were ground truthed, using detailed quadrat surveys, spot quadrat surveys, reserve based random meanders, or data collected by ACA in 2016 for some vegetation patches in Field of Mars Reserve. Eight different vegetation communities were assessed, including two Critically Endangered Ecological Communities (CEECs) listed under the NSW Biodiversity Conservation Act 2015 and the federal Environmental Protection & Biodiversity Conservation Act 1999. These CEECs are afforded considerable protection under each legislative instrument. Some vegetation communities were more common than others in the surveyed reserve corridors (Table 43).

Table 43 Number of vegetation patches tested for each vegetation community

VEGETATION COMMUNITY	# PATCHES
Smooth-barked Apple - Red Bloodwood open forest on enriched sandstone slopes	15
Turpentine-Grey Ironbark open forest on shale (aka Sydney Turpentine Ironbark Forest CEEC)	9
Sydney Peppermint-Smooth-barked Apple-Red Bloodwood shrubby open forest on slopes of moist sandstone gullies	8
Smooth-barked Apple-Blackbutt-Peppermint moist shrubby forest in sandstone gullies	5
Coastal Shale Sandstone Forest	5
Coastal Sandstone Gallery Rainforest	4
Sydney Blue Gum-Blackbutt-Smooth-barked Apple moist shrubby open forest on shale ridges (aka Blue Gum High Forest CEEC)	2
Dwarf Apple - Broad-leaved Scribbly Gum - Sydney Peppermint low open woodland on sandstone ridges	1

Six quadrats were unable to be tested as they did not have the minimum number of native flora species. In most cases this was because of high weed abundance.

Nine quadrats failed the diagnostic test for their respective vegetation communities – there were sufficient species of native flora, but not enough diagnostic species to be confirmed as that community. Of these nine, three quadrats failed by being one diagnostic species short of the required number for the community. Two others failed in 2017, but passed based on the species recorded in 2007.

Three quadrats were tested twice, against different communities with different criteria.

- Pembroke Terrys Creek was mapped as Coastal Sandstone Sheltered Peppermint-Apple Forest (now Coastal Sandstone Gully Forest), and FAILED to meet the diagnostic criteria.
   When the floristic data was retested as Coastal Sandstone Gallery Rainforest it PASSED.
- Pembroke North was mapped as Coastal Sandstone Sheltered Peppermint-Apple Forest (now Coastal Sandstone Gully Forest), and UNABLE TO BE TESTED. When the floristic data was retested as Coastal Sandstone Gallery Rainforest it PASSED.
- Ivanhoe Reserve was mapped as Coastal Sandstone Gully Forest, and FAILED to meet the diagnostic criteria. When the floristic data was retested as Coastal Enriched Sandstone Dry Forest it FAILED (short 1 diagnostic species).

This indicates that there are some apparent errors in the current mapping for these vegetation patches (Table 44). Species lists that were recorded, and results of diagnostic testing are provided for each vegetation patch in Appendix 4.

Table 44 Results of ground truthing for vegetation community patches in Terrys, Kittys, Buffalo Creeks, and Field of Mars Reserve (failed tests highlighted in orange, unable to test due to insufficient native species highlighted in blue)

RESERVE/PARK	MAPPED PLANT COMMUNITY TYPE (OEH 2013)	PCT/CODE	QUADRAT	NO. NATIVE SPECIES	NO. DIAGNOSTIC SPECIES	TEST RESULTS
<b>BUFFALO CREEK</b>	AND FIELD OF MARS RESERVES					
Aitchandar Park	Sydney Turpentine-Ironbark Forest (CEEC)	PCT#1281 S_WSF09	RANDOM MEANDER	50	23	more than 35 sp, min 20 diagnostic, CONFIRMED
Barton Reserve	Coastal Enriched Sandstone Moist Forest	PCT#1841 S_WSF02	RANDOM MEANDER	67	25	more than 33 sp, min 17 diagnostic, CONFIRMED
Barton Reserve	Sydney Turpentine-Ironbark Forest (CEEC)	PCT#1281 S_WSF09	RANDOM MEANDER	67	28	more than 35 sp, min 20 diagnostic, CONFIRMED
Burrows Park	Coastal Enriched Sandstone Moist Forest	PCT#1841 S_WSF02	SPOT MEANDER	44	23	more than 33 sp, min 17 diagnostic, CONFIRMED
Burrows Park	Sydney Turpentine-Ironbark Forest (CEEC)	PCT#1281 S_WSF09	BURROWS	33	28	more than 35 sp, min 20 diagnostic, CONFIRMED (note in 2007 total 41 sp, 36 diagnostic)
Field of Mars Reserve (cemetery)	Coastal Shale Sandstone Forest	PCT# 1845 S_WSF06	ACA GT QA	42	21	more than 39, min 20 diagnostic, CONFIRMED
Field of Mars Reserve (main)	Coastal Enriched Sandstone Moist Forest (east)	PCT#1841 S_WSF02	SPOT MEANDER	40	19	more than 33 sp, min 17 diagnostic, CONFIRMED
Field of Mars Reserve (main)	Coastal Enriched Sandstone Moist Forest (west)	PCT#1841 S_WSF02	SPOT MEANDER	46	21	more than 32, min 17 diagnostic, CONFIRMED
Field of Mars Reserve (main)	Coastal Enriched Sandstone Dry Forest (centre)	PCT#1776 S_DSF04	ACA FOM#5	57	37	more than 38, min 21 diagnostic, CONFIRMED
Field of Mars Reserve (main)	Coastal Enriched Sandstone Dry Forest (centre)	PCT#1776 S_DSF04	ACA GT QC	49	35	more than 38, min 21 diagnostic, CONFIRMED
Field of Mars	Coastal Enriched Sandstone Dry	PCT#1776	SPOT	53	29	more than 38, min 21 diagnostic,

RESERVE/PARK	MAPPED PLANT COMMUNITY TYPE (OEH 2013)	PCT/CODE	QUADRAT	NO. NATIVE SPECIES	NO. DIAGNOSTIC SPECIES	TEST RESULTS
Reserve (main)	Forest	S_DSF04	MEANDER			CONFIRMED
	(centre)					
Field of Mars	Coastal Enriched Sandstone Dry	PCT#1776	SPOT	43	17	more than 38, min 21 diagnostic,
Reserve (main)	Forest (east)	S_DSF04	MEANDER			FAILED
Field of Mars	Coastal Enriched Sandstone Dry	PCT#1776	SPOT	35	21	more than 38, min 21 diagnostic,
Reserve (main)	Forest	S_DSF04	MEANDER			CONFIRMED
	(west)					
Field of Mars	Coastal Shale Sandstone Forest	PCT# 1845	PIMELEA	61	29	more than 39, min 20 diagnostic,
Reserve (main)	(centre)	S_WSF06				CONFIRMED
Field of Mars	Coastal Shale Sandstone Forest	PCT# 1845	STRANGERS	57	38	more than 39, min 20 diagnostic,
Reserve (main)	(north)	S_WSF06				CONFIRMED
Field of Mars	Coastal Shale Sandstone Forest	PCT# 1845	SPOT	42	20	more than 39, min 20 diagnostic,
Reserve (main)	(south)	S_WSF06	MEANDER			CONFIRMED
Field of Mars	Coastal Shale Sandstone Forest	PCT# 1845	SPOT	48	20	more than 39, min 20 diagnostic,
Reserve (main)	(west)	S_WSF06	MEANDER			CONFIRMED
Field of Mars	Sydney Turpentine-Ironbark	PCT#1281	SPOT	29	13	more than 35 sp, min 20 diagnostic,
Reserve (main)	Forest (CEEC)	S_WSF09	MEANDER			UNABLE TO TEST
	(east)					
Field of Mars	Sydney Turpentine-Ironbark	PCT#1281	ACA GT QD	53	30	more than 35 sp, min 20 diagnostic,
Reserve (main)	Forest (CEEC)	S_WSF09				CONFIRMED
	(west)					
Laurel Park	Coastal Enriched Sandstone	PCT#1841	RANDOM	42	16	more than 33 sp, min 17 diagnostic,
	Moist Forest	S_WSF02	MEANDER			FAILED (short 1 diagnostic species)
Minga Reserve	Sydney Turpentine-Ironbark	PCT#1281	RANDOM	50	21	more than 35 sp, min 20 diagnostic,
	Forest (CEEC)	S_WSF09	MEANDER			CONFIRMED
Pidding Park	Coastal Enriched Sandstone Dry	PCT#1776	PIDDING	46	33	more than 38, min 21 diagnostic,
	Forest *	S_DSF04				CONFIRMED
Tyrell Park	Sydney Turpentine-Ironbark	PCT#1281	SPOT	21	14	more than 35 sp, min 20 diagnostic,
	Forest (CEEC)	S_WSF09	MEANDER			UNABLE TO TEST

RESERVE/PARK	MAPPED PLANT COMMUNITY TYPE (OEH 2013)	PCT/CODE	QUADRAT	NO. NATIVE SPECIES	NO. DIAGNOSTIC SPECIES	TEST RESULTS		
KITTYS CREEK RE	TTYS CREEK RESERVES							
Kittys Creek Reserve	Coastal Enriched Sandstone Dry Forest	PCT#1776 S_DSF04	RANDOM MEANDER	60	26	more than 38, min 21 diagnostic, CONFIRMED		
Kittys Creek Reserve	Coastal Sandstone Gully Forest	PCT#1250 S_DSF09	RANDOM MEANDER	61	21	more than 45 sp, min 32 diagnostic, FAILED		
Martin Reserve	Coastal Enriched Sandstone Dry Forest	PCT#1776 S_DSF04	RANDOM MEANDER	68	20	more than 38, min 21 diagnostic, FAILED (short 1 diagnostic species)		
Portius Park	Coastal Enriched Sandstone Dry Forest (north)	PCT#1776 S_DSF04	SPOT MEANDER	46	20	more than 38, min 21 diagnostic, FAILED (short 1 diagnostic species)		
Portius Park	Coastal Enriched Sandstone Dry Forest(south)	PCT#1776 S_DSF04	SPOT MEANDER	47	25	more than 38, min 21 diagnostic, CONFIRMED		
Portius Park	Coastal Sandstone Gallery Rainforest	PCT#1250 S_DSF09	SPOT MEANDER	43	10	more than 15 sp, min 3 diagnostic, CONFIRMED		
Portius Park	Coastal Sandstone Gully Forest	PCT#1250 S_DSF09	WOLFE RD	45	35	more than 45 sp, min 32 diagnostic, CONFIRMED (note in 2007 total 60 sp, 43 diagnostic)		
Pryor Park	Sydney Turpentine-Ironbark Forest (CEEC)	PCT#1281 S_WSF09	RANDOM MEANDER	78	22	more than 35 sp, min 20 diagnostic, CONFIRMED		
TERRYS CREEK R	ESERVES							
Forrester Park	Sydney Turpentine-Ironbark Forest (CEEC)	PCT#1281 S_WSF09	RANDOM MEANDER	54	17	more than 35 sp, min 20 diagnostic, FAILED (note in 2007 total 60 sp, 31 diagnostic)		
Forsyth Park	Coastal Enriched Sandstone Dry Forest	PCT#1776 S_DSF04	RANDOM MEANDER	85	29	more than 38, min 21 diagnostic, CONFIRMED		
Ivanhoe Reserve	Coastal Sandstone Gully Forest (mapped) OR	PCT#1250 S_DSF09	RANDOM MEANDER	79	23	more than 45 sp, min 32 diagnostic, FAILED		
Ivanhoe Reserve	RETESTED AS: Coastal Enriched Sandstone Dry	PCT#1776 S_DSF04	RANDOM MEANDER	79	20	more than 38, min 21 diagnostic, FAILED (short 1 diagnostic species)		

RESERVE/PARK	MAPPED PLANT COMMUNITY TYPE (OEH 2013)	PCT/CODE	QUADRAT	NO. NATIVE SPECIES	NO. DIAGNOSTIC SPECIES	TEST RESULTS
	Forest					
Jim Walsh Park	Blue Gum High Forest(CEEC)	PCT#1237 S_WSF01	RANDOM MEANDER	34	7	more than 33 sp, min 22 diagnostic, FAILED
Lucknow Park	Coastal Enriched Sandstone Dry Forest	PCT#1776 S_DSF04	LUCKNOW	64	25	more than 38, min 21 diagnostic, CONFIRMED
Lucknow Park	Coastal Sandstone Gallery Rainforest	PCT#1828 S_RF02	SPOT MEANDER	31	9	more than 15 sp, min 3 diagnostic, CONFIRMED
Lucknow Park	Coastal Sandstone Gully Forest	PCT#1250 S_DSF09	SPOT MEANDER	56	36	more than 45 sp, min 32 diagnostic, CONFIRMED
Pembroke Park	Coastal Enriched Sandstone Dry Forest (north)	PCT#1776 S_DSF04	SPOT MEANDER	53	30	more than 38, min 21 diagnostic, CONFIRMED
Pembroke Park	Coastal Enriched Sandstone Dry Forest (south)	PCT#1776 S_DSF04	PEM-C	39	23	more than 38, min 21 diagnostic, CONFIRMED
Pembroke Park	Coastal Sandstone Gully Forest (mapped) OR	PCT#1250 S_DSF09	PEM-TC	52	23	more than 45 sp, min 32 diagnostic, FAILED (note in 2007 total 50 sp, 23 diagnostic)
Pembroke Park	RETESTED AS: Coastal Sandstone Gallery Rainforest	PCT#1828 S_RF02	PEM-TC	52	4	more than 15 sp, min 3 diagnostic, CONFIRMED
Pembroke Park	Coastal Sandstone Gully Forest	PCT#1250 S_DSF09	SPOT MEANDER	67	37	more than 45 sp, min 32 diagnostic, CONFIRMED
Pembroke Park	Coastal Sandstone Gully Forest (mapped) OR	PCT#1250 S_DSF09	PEM-N	34	16	more than 45 sp, min 32 diagnostic, UNABLE TO TEST
Pembroke Park	RETESTED AS: Coastal Sandstone Gallery Rainforest	PCT#1828 S_RF02	PEM-N	34	6	more than 15 sp, min 3 diagnostic, CONFIRMED
Somerset Park	Coastal Sandstone Gully Forest	PCT#1250	SPOT	46	34	more than 45 sp, min 32 diagnostic,

RESERVE/PARK	MAPPED PLANT COMMUNITY TYPE (OEH 2013)	PCT/CODE	QUADRAT	NO. NATIVE SPECIES	NO. DIAGNOSTIC SPECIES	TEST RESULTS
		S_DSF09	MEANDER			CONFIRMED
Somerset Park	Hornsby Enriched Sandstone	PCT#1782	SPOT	37	15	more than 38 sp, min 21 diagnostic,
	Exposed Woodland	S_DSF10	MEANDER			UNABLE TO TEST
	on sandstone ridges					
Yarramar	Blue Gum High Forest(CEEC)	PCT#1237	RANDOM	5	4	more than 33 sp, min 22 diagnostic,
Reserve		S_WSF01	MEANDER			UNABLE TO TEST



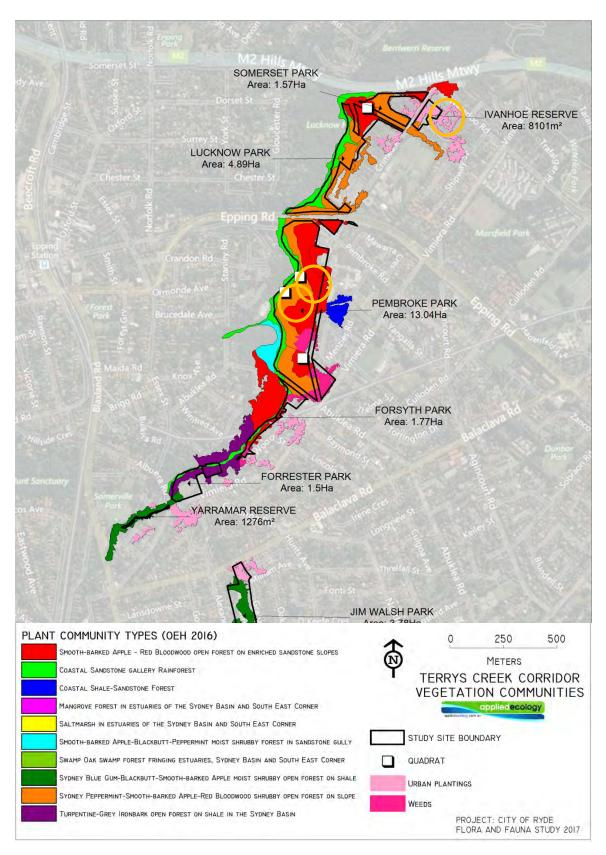


Figure 138 Areas where current vegetation mapping is not supported by vegetation on the ground (shown in orange circles)

## 10 VEGETATION COMMUNITY DESCRIPTIONS

A description of each of the main vegetation communities in City of Ryde LGA is provided below. These are drawn from OEH's (2016) Native Vegetation Mapping of the Sydney Metropolitan Area.

# 10.1 PCT#1776 Smooth-barked Apple - Red Bloodwood open forest on enriched sandstone slopes around Sydney and the Central Coast

#### Formerly Coastal Enriched Sandstone Sheltered (Dry) Forest (S\_DSF04)

Coastal Enriched Sandstone Dry Forest is commonly encountered on the upper slopes and dry gullies of Sydney urban areas. It is a tall open eucalypt forest with an understorey of dry sclerophyll shrubs with ferns and forbs amongst the ground cover. The commonly recorded eucalypts are smooth-barked apple (Angophora costata), red bloodwood (Corymbia gummifera) and Sydney Peppermint (Eucalyptus piperita). Blackbutt (Eucalyptus pilularis) is common on gully slopes of the north shore. A sparse layer of small trees such as Allocasuarina littoralis and old-man banksia (Banksia serrata) is common above a variety of wattles, tea-trees, gee bungs and grass trees.

	Average Height & Height Range (m)	& Cover Range (%)	Typical Species
Trees	20 m ±5 8-30	29% =   F 5-85	Angophora costata Corymbia gummifera, Eucalyptus piperita, Eucalyptus pilularis, Eucalyptus umbra, Syncarpia giomulifera
Small Trees	8 m =4 2-15	20% ±15 3-55	Allocasuarina littoralis, Banksia serrata, Elaeocarpus reticulatus, Pittosporum undulatum, Ceratopetalum gummiferum
Shrubs	3.4 m ±2.0 0.5-10.0	19% ± 14 2-60	Acacia ulicifolia, Leptospermum trinervium, Persoonia levis, Acacia suaveolens, Acacia terminalis Lomatia silaifolia, Dodonaea triquetra, Banksia spinulosa
Ground Covers	1.3 m ±0 fi 0.5-3.0	27% ±21 3-90	Dianella caerulea, Entolasia stricta, Lomandra longifolia, Pteridium esculentum, Xanthosia pilosa
Vines & Climbers	N/A	N/A	Smilax glyciphylla, Billardiera scandens, Cassytha pubescens



Figure 139 PCT#1776 Smooth-barked Apple - Red Bloodwood open forest, seen in Lucknow Park (Terrys Creek)

# 10.2 PCT#1250 Sydney Peppermint-Smooth-barked Apple-Red Bloodwood shrubby open forest on slopes of moist sandstone gullies, eastern Sydney Basin

# Formerly Coastal Sandstone Gully (Sheltered Peppermint-Apple) Forest (S\_DSF09)

Coastal Sandstone Gully Forest is widely distributed along the eastern extent of the Sydney sandstone plateaus. It occupies sheltered aspects on infertile Hawkesbury sandstone in areas that receive more than 1000 millimetres of mean annual rainfall. Sydney peppermint (*Eucalyptus piperita*) and smoothbarked apple (*Angophora costata*) form a moderately tall open forest. These are rocky environments and the understorey is a diverse mix of heath and shrub species such as banksias, tea-trees and wattles. The taller NSW Christmas bush (*Ceratopetalum gummiferum*) is also commonly encountered and is conspicuous in early summer when it flowers profusely.

	Average Height & Height Range (m)	& Cover Range (%)	Typical Species
Trees	16 m ±5 6-25	30% ±14 5-65	Angophora costata, Corymbia gummifera, Eucalyptus piperita, Eucalyptus sieberi
Small Trees	8 m ±5 2-20	29% ±23 5-85	Banksia serrata, Ceratopetalum gummiferum
Shrubs	3.6 m ±1 7 1.0-8.0	30% ±18	Leptospermum trinervium, Persoonia levis, Banksia ericifolia subsp. ericifolia, Persoonia pinifolia, Dillwynia retorta, Platysace linearifolia, Acacia terminalis, Acacia suaveolens, Pimelea linifolia, Epacris longiflora, Lambertia formosa, Petrophile pulchella, Pultenaea stipularis, Woollsia pungens, Bossiaea heterophylla
Ground Covers	1.3 m ±0 7 0.4-3.0	22%±16 3-65	Entolasía stricta, Lomandra longifolia, Caustis flexuosa, Gonocarpus teucrioides, Lomatia silaifolia, Pteridium esculentum, Xanthosia tridentata, Lepyrodia scariosa, Lomandra obliqua, Dianella caerulea, Lepidosperma laterale, Xanthosia pilosa, Doryanthes excelsa
Vines & Climbers	N/A	N/A	Smilax glyciphylla



Figure 140 PCT#1250 Sydney Peppermint-Smooth-barked Apple-Red Bloodwood shrubby open forest seen in Pembroke Park

# 10.3 PCT#1237 Sydney Blue Gum-Blackbutt-Smooth-barked Apple moist shrubby open forest on shale ridges of the Hornsby Plateau, Sydney Basin

## Formerly Blue Gum High Forest (S\_WSF01)

Blue Gum High Forest (Benson and Howell 1990) is a tall wet sclerophyll forest found on fertile shale soils in the high rainfall districts of Sydney's north shore. It is dominated by Sydney blue gum (*Eucalyptus saligna*), blackbutt (*Eucalyptus pilularis*) and turpentine (*Syncarpia glomulifera*) with a number of other eucalypts occurring patchily. A sparse to open cover of small trees is found at most sites and includes a variety of sclerophyllous and mesophyllous species. The ground layer is variable in both composition and cover. It may be ferny, grassy or herbaceous depending on topographic situation and disturbance history. At some sites vines and climbers are prolific. Blue Gum High Forest is found on a range of shale or shale-influenced substrates in areas receiving higher annual rainfall. It is most common across the ridgelines between Castle Hill and St Ives with small areas occurring in Ryde, Lane Cove and Willoughby where it is found at lower elevations.

	& Height Range (m)	& Cover Range (%)	Typical Species
Trees	32 m ±6 20-55	33% ± ( ≧ 8-50	Eucalyptus saligna, Eucalyptus pilularis, Eucalyptus paniculata, Syncarpia glomulifera, Angophora costata
Small Trees	13 m ± ₹ 2-30	24% ±18 2-60	Pittosporum undulatum, Syncarpia glomulifera, Elaeocarpus reticulatus, Acacia implexa.
Shrubs	4.3 m = 5 = 1.5-15.0	17% ±46 2-80	Polyscias sambucifolia, Pittosporum undulatum, Pittosporum revolutum, Breynia obiongifolia, Leucopogon juniperinus, Ozothamnus diosmifolius, Notelaea longifolia, Clerodendrum tomentosum, Maytenus silvestris, Trema tomentosa
Ground Covers	1.1 m ±0 8 0.3-5.0	52% ±31 2-95	Entolasia marginata, Pseuderanthemum variabile, Oplismenus aemulus, Lomandra longifolia, Microlaena stipoides, Dianella caerulea, Dichondra repens, Poa affinis, Oplismenus imbecillis, Sigesbeckia orientalis, Adiantum aethiopicum, Pratia purpurascens
Vines & Climbers	N/A	N/A	Eustrephus latifolius, Pandorea pandorana, Clematis glycinoides, Tylophora barbata, Cayratia clematidea, Glycine microphylla



Figure 141 PCT#1237 Sydney Blue Gum-Blackbutt-Smooth-barked Apple moist shrubby open forest in Forrester Park

# 10.4 PCT#1841 Smooth-barked Apple-Blackbutt-Peppermint moist shrubby forest in sandstone gullies forests on coastal plateaux of the Sydney Basin

## Formerly Coastal Enriched Sandstone Moist Forest (S\_WSF02)

Coastal Enriched Sandstone Moist Forest is a tall open eucalypt forest with a distinctive mesic shrub and small tree layer. The canopy may be dominated by various combinations of eucalypts although smooth-barked apple (*Angophora costata*) is invariably present. On the north shore and inner harbours turpentine (Syncarpia glomulifera), blackbutt (*Eucalyptus pilularis*) and Sydney blue gum (*Eucalyptus saligna*) are dominant trees. Elsewhere, Sydney peppermint (*Eucalyptus piperita*) may dominate. A tall stand of forest oak (*Allocasuarina torulosa*) is often present below the eucalypt canopy. Tall small trees tend to be rainforest plants such as coachwood (*Ceratopetalum apetalum*), blueberry ash (*Elaeocarpus reticulatus*) and occasionally cabbage tree palms (*Livistona australis*). The forest floor is covered by a sparse to dense cover of ferns and twiners.

	Average Height & Height Range (m)	& Cover Range (%)	Typical Species
Trees	25 m ±6 15-35	34% ± 15 10-65	Angophora costata, Syncarpia glomulifera, Eucalyptus piperita, Eucalyptus pilularis, Eucalyptus saligna, Eucalyptus botryoides
Small Trees	10 m ±5 4-20	30% ±21 2-80	Elaeocarpus reticulatus, Pittosporum undulatum, Ceratopetalum apetalum, Allocasuarina torulosa, Glochidion ferdinandi
Shrubs	4.1 m ±2 9 1.0-10.0	25% ±18 3-80	Notelaea longifolia, Pittosporum undulatum, Dodonaea triquetra, Leucopogon lanceolatus var. lanceolatus, Polyscias sambucifolia, Pittosporum revolutum, Breynia oblongifolia, Myrsine variabilis
Ground Covers	1.3 m ±6.7 0.3-3.0	28% ± 111 5-75	Dianella caerulea, Lomandra longifolia, Calochlaena dubia, Entolasia stricta, Pteridium esculentum, Poa affinis, Pseuderanthemum variabile, Lepidosperma laterale, Microlaena stipoides var. stipoides, Entolasia marginata, Gonocarpus teucrioides,
Vines & Climbers	N/A	N/A.	Smilax glyciphylla, Pandorea pandorana, Eustrephus latifolius, Hibbertia dentata, Billardiera scandens, Cissus hypoglauca



Figure 142 PCT#1841 Smooth-barked Apple-Blackbutt-Peppermint moist shrubby forest in Field of Mars Reserve

### 10.5 PCT# 1845 Coastal Shale Sandstone Forest

#### Formerly Coastal Shale Sandstone Forest (S\_WSF06)

Coastal Shale-Sandstone Forest is often a tall open eucalypt forest with a sparse layer of dry sclerophyllous shrubs and a grassy ground cover. It occurs on clay-influenced soils, shale bands in the sandstone bedrock or downslope shale wash on exposed sandstone slopes. Trees that occur consistently are tall red bloodwood (*Corymbia gummifera*) and smooth-barked apple (*Angophora costata*), but it is the local abundance of blackbutt (*Eucalyptus pilularis*), turpentine (*Syncarpia glomulifera*) and mahogany (*Eucalyptus resinifera*, *E. umbra*) that make the forest distinctive from the surrounding sandstone woodlands. A tall sparse layer of casuarinas (*Allocasuarina littoralis*) is found above an open layer of dry shrubs including banksias, wattles, hakeas and geebungs. A diverse combination of grasses, rushes and herbs provide a continuous ground cover. A thin layer of clay soil retains the grassy ground covers that distinguish the community.

	Average Height & Height Range (m)	Average Cover & Cover Range (%)	Typical Species
Trees	24 m ± 0 15-35	37% ±16- 5-75	Angophora costata, Corymbia gummifera, Eucalyptus pilularis, Syncarpia glomulifera, Eucalyptus resinifera
Small Trees	9 m ±6 1-20	20% ±17 3-70	Pittosporum undulatum, Allocasuarina littoralis
Shrubs	3.9 m ±2 9 1.5-15.0	25% ± 1h 5-65	Lomatia silaifolia, Acacia linifolia, Banksia spinulosa Hakea sericea, Persoonia levis, Polyscias sambucifolia, Bossiaea obcordata, Dodonaea triquetra, Leptospermum trinervium, Goodenia hederacea, Lomandra multiflora
Ground Covers	0.9 m ±0 4 0.4-2.0	34% ±26 4-80	Entolasia stricta, Dianella caerulea, Phyllanthus hirtellus, Lomandra obliqua, Lepidosperma laterale, Pteridium esculentum, Lomandra longifolia, Austrostipa pubescens, Imperata cylindrica var. major, Microlaena stipoides var. stipoides, Themeda australis, Brunoniella pumilio
Vines & Climbers	N/A	N/A	Billardiera scandens, Cassytha pubescens, Smilax glyciphylla




Figure 143 Coastal Shale Sandstone Forest in Field of Mars Reserve

# 10.6 PCT#1281 Turpentine-Grey Ironbark open forest on shale in the Sydney Basin

# Formerly Sydney Turpentine Ironbark Forest (S\_WSF09)

Sydney Turpentine-Ironbark Forest (Benson and Howell 1990) is a tall open forest found on shale and shale-enriched sandstone soils on the coast and hinterland of Sydney. It has been extensively cleared but was once widely distributed. The forest is characterised by open midstrata of mesic and sclerophyllous shrubs and small trees with a grassy ground cover. Typically, it is recognised by a canopy dominated by turpentine (*Syncarpia glomulifera*), red mahogany (*Eucalyptus resinifera*) and various ironbarks of which *Eucalyptus paniculata* is most often recorded. On the north shore these forests are found on shale-enriched sheltered sandstone slopes where ironbarks are less common and blackbutt (*Eucalyptus pilularis*) is prevalent, such as found in occurrences in City of Ryde.

# Floristic Summary\*

	Average Height & Height Range (m)	& Cover Range (%)	Typical Species
Trees	23 m ±6 15-35	35% ±20 5-85	Syncarpia giomulifera, Angophora costata, Eucalyptus pilularis, Eucalyptus resinifera, Eucalyptus paniculata subsp. paniculata, Eucalyptus fibrosa, Eucalyptus crebra
Small Trees	9 m ±6 1-25	23% ±20 5-80	Pittosporum undulatum, Syncarpia glomulifera
Shrubs	2.9 m ±1 lb 1.0-10.0	16% ± 13 1-60	Pittosporum undulatum, Leucopogon juniperinus, Polyscias sambucifolia, Breynia oblongifolia, Ozothamnus diosmifolius, Notelaea longifolia, Hibbertia aspera subsp. aspera, Dodonaea triquetra, Pittosporum revolutum, Bursaria spinosa
Ground Covers	0.8 m ±0 d 0.3-2.0	50% ± 26 5-90	Microlaena stipoides var. stipoides, Dianella caerulea, Pratia purpurascens, Entolasia marginata, Entolasia stricta, Lepidosperma laterale, Lomandra longifolia, Echinopogon caespitosus var. caespitosus, Dichondra repens, Lomandra multiflora, Themeda australis, Aristida vagans, Pseuderanthemum variabile
Vines & Climbers	N/A	N/A	Pandorea pandorana, Billardiera scandens, Glycine microphylla, Eustrephus latifolius, Glycine clandestina



Figure 144 Regenerating Turpentine-Grey Ironbark open forest at the upper end of Barton Park (Buffalo Creek catchment)

# 10.7 PCT#1828 Coastal Sandstone Gallery Rainforest

#### Formerly Coastal Sandstone Gallery Rainforest (S\_RF02)

This depauperate warm-temperate rainforest is found on sandy alluvium or rocky streams in deep protected sandstone gully systems across the greater Sydney region. Coachwood (*Ceratopetalum apetalum*) usually dominates the tallest stratum with black wattle (*Callicoma serratifolia*), lilly pilly (*Acmena smithii*), water gum (*Tristaniopsis laurina*) and tree ferns (*Cyathea* spp.) forming a scattered cover of small trees in the sub-canopy layer. These are rainforests of low species diversity compared to more complex rainforests associated with richer soils. The array of lianes and climbers that are common in other rainforest assemblages are absent here. Instead, the ground cover is an open cover of ferns amongst sandstone boulders and fallen logs.

In the Sydney area these narrow ribbons of rainforest form small disjunct patches restricted to very incised Hawkesbury sandstone gullies and sandstone alluvium.

Floristic Sumi	nary*		
	Average Height & Height Range (m)	Average Cover & Cover Range (%)	Typical Species
Emergent	24 m ± 16 8-40	18% ±19 5-40	Syncarpia glomulifera, Eucalyptus piperita
Trees	15 m ±7 10-20	55% ±42 25-85	Ceratopetalum apetalum, Callicoma serratifolia, Tristaniopsis laurina, Acmena smithii, Pittosporum undulatum, Melaleuca linariifolia
Shrubs	4.0 m ±3 = 2.0-8.0	45.0% =43 5-90	Acacia parramattensis, Acacia longifolia Austromyrtus tenuifolia, Leptospermum polygalifolium subsp. polygalifolium, Acmena smithii
Ground Covers	0.5 m ±0.0 0.5-0.5	36% ±56 2-100	Calochlaena dubia, Doodia caudata, Lomandra longifolia, Juncus usitatus, Oplismenus spp., Viola hederacea
Vines & Climbers	N/A	N/A	Morinda jasminoides, Cassytha pubescens



Figure 145 Coastal Sandstone Gallery Rainforest in Portius Park (Kittys Creek corridor)

# 11 TARGETED THREATENED SPECIES SEARCHES

#### 11.1 KEY THREATENED SPECIES PROFILES

# Deane's Paperbark - profile

Scientific name: Melaleuca deanei

Conservation status in NSW: Vulnerable Commonwealth status: Vulnerable 

✓

Gazetted date: 17 Sep 1999
Profile last updated: 07 Sep 2017

Description

Deane's Paperbark is a shrub to 3 m high with fibrous, flaky bark. New stems are furry and white, though the mature stems are hairless. The smooth leBirds are not paired. They are narrow, to 25 mm long and 6 mm wide, with pointed tips. The many white flowers form spikes to 6 cm long, on a furry stem. The five petals are less than 5 mm long; each is paired with a bundle of 17 - 28 stamens. The woody fruits are barrel-shaped, to 7 mm in diameter.

# Distribution

Deane's Paperbark occurs in two distinct areas, in the Ku-ring-gai/Berowra and Holsworthy/Wedderburn areas respectively. There are also more isolated occurrences at Springwood (in the Blue Mountains), Wollemi National Park, Yalwal (west of Nowra) and Central Coast (Hawkesbury River) areas.

# **Habitat and ecology**

- The species occurs mostly in ridgetop woodland, with only 5% of sites in heath on sandstone.
- Flowers appear in summer but seed production appears to be small and consequently the species exhibits a limited capacity to regenerate.



Figure 146 Melaleuca deanei: (left) fruit and foliage, (right) foliage and form (Photos: © Steve Douglas, OEH profile)

# Epacris purpurascens var. purpurascens - profile

Scientific name: Epacris purpurascens var. purpurascens

Conservation status in NSW: Vulnerable

Commonwealth status: Not listed ≥

Gazetted date: 24 Dec 1999

Profile last updated: 01 Dec 2017

# Description

An erect shrub, 50 - 180 cm high; older stems with prominent short, broad leaf scars. LeBirds are spreading and recurved above, ovate to heart-shaped, 7 - 21 mm long, 4.4 - 9 mm wide, with sharply pointed tips. Flowers are showy, 7 - 10 mm diam., covering much of the branchlets, white or sometimes pinkish. Fruit approximately 2 mm long.

# Distribution

Recorded from Gosford in the north, to Narrabeen in the east, Silverdale in the west and Avon Dam vicinity in the South.

# **Habitat and ecology**

- Found in a range of habitat types, most of which have a strong shale soil influence.
- Lifespan is recorded to be 5-20 years, requiring 2-4 years before seed is produced in the wild.
- Killed by fire and re-establishes from soil-stored seed.



Figure 147 Epacris purpurascens var purpurascens, various images from OEH profile © photographer



Figure 148 Flowering branch of Epacris purpurascens var purpurascens. © Greg Steenbeeke, Orkology (from OEH profile)

# Pimelea curviflora var. curviflora - profile

Scientific name: Pimelea curviflora var. curviflora

Conservation status in NSW: Vulnerable

Gazetted date: 31 Jul 1998

Profile last updated: 01 Dec 2017

# Description

A much-branched subshrub or shrub 20 to 120cm high with hairy stems. Flowers are red to yellow, hairy and occur in terminal heads of 4 - 12 flowers. LeBirds are 5 - 10 mm long, 2 - 4 mm wide, with a sparsely hairy lower surface. The curved fruit is 2 - 4 mm long.

# Distribution

Confined to the coastal area of the Sydney and Illawarra regions. Populations are known between northern Sydney and Maroota in the north-west. New population discovered at Croom Reserve near Albion Park in Shellharbour LGA in August 2011. Formerly recorded around the Parramatta River and Port Jackson region including Five Dock, Bellevue Hill and Manly.

# **Habitat and ecology**

- Occurs on shaley/lateritic soils over sandstone and shale/sandstone transition soils on ridgetops and upper slopes amongst woodlands. Also recorded in Illawarra Lowland Grassy Woodland habitat at Albion Park on the Illawarra coastal plain.
- Flowers October to May.
- Has an inconspicuous cryptic habit as it is fine and scraggly and often grows amongst
  dense grasses and sedges. It may not always be visible at a site as it appears to survive for
  some time without any foliage after fire or grazing, relying on energy reserves in its tuberous
  roots.
- Likely to be fire tolerant species capable of resprouting following fire due to the presence of a tap root. Seedlings have been observed following fire.





Figure 149 Pimelea curviflora var curviflora: (left) flower, (right) form. @Australian National Botanic Gardens (from OEH profile)

#### 11.2 MELALEUCA DEANEI

# 11.2.1 Previous sightings

Melaleuca deanei was recorded at the downstream end of Terrys Creek in Somerset Park in February 2011. The description for the listing of the sighting included a reasonably accurate identification of the location of the sighting. The area around this point was searched to a distance of around 20m.

# 11.2.2 Results of searches

Targeted searches for *Melaleuca deanei* were undertaken in spring, although the species is reported to flower in summer. Searches were undertaken on 19<sup>th</sup> September, 27<sup>th</sup> September, 5<sup>th</sup> October, 9<sup>th</sup> November, 17<sup>th</sup> November 2017. No *Melaleuca deanei* were located during these searches.

# 11.3 EPACRIS PURPURASCENS VAR PURPURASCENS

# 11.3.1 Previous sightings

*Epacris purpurascens* var *purpurascens* has been recorded in several locations in Field of Mars Reserve (Figure 150), including near the Strangers Creek quadrat in 2006, and in the centre of the reserve in 2010. A wide search area was adopted to ensure that any and all specimens on site were located (Figure

151). Searches were undertaken in September and October 2017 as this is the recorded flowering time for this species.



Figure 150 Epacris purpurascens var purpurascens: DATE OF SIGHTINGS, LEFT TO RIGHT: 1/9/2006, 16/5/2010, 1989

Without flowers, Epacris *purpurascens* var *purpurascens* is difficult to differentiate from a similar species, *Epacris pulchella*, which flowers most of the year, but has more sparse leBirds and flowers along its stems. Another confusing species, *Woollsia pungens*, has similar leBirds, but differs with white flowers that have a "crumpled" appearance.

#### 11.3.2 Results of searches

Five individual plants were located for the target species, all of them fairly close to the edge of the path (Figure 151). Photos were taken to aid with future identification, including flowering stem (Figure 152), detail of flowers (Figure 153), and plant showing habit and habitat (Figure 154).

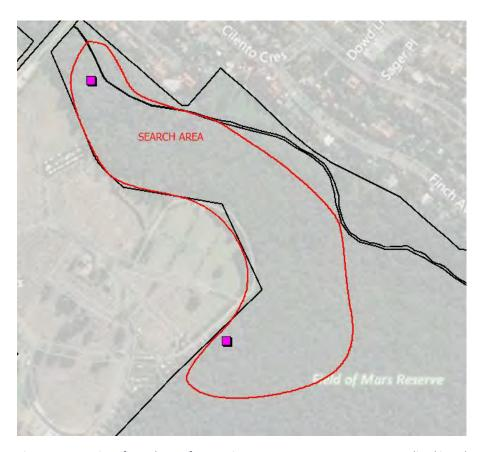


Figure 151 Location of search area for Epacris purpurascens var purpurascens outlined in red, and locations of quadrats in Field



Figure 152 Epacris purpurascens var purpurascens flowering spike, Field of Mars Reserve (Photo: Meredith Brainwood)



Figure 153 Epacris purpurascens var purpurascens detail of flowers, Field of Mars Reserve (Photo: Meredith Brainwood)



Figure 154 Epacris purpurascens var purpurascens habit and habitat, Field of Mars Reserve (Photo: Meredith Brainwood)

# 11.4 PIMELEA CURVIFLORA VAR CURVIFLORA

# 11.4.1 Previous sightings

*Pimelea curviflora* var *curviflora* was recorded from the quadrat of that name in Field of Mars Reserve in 2007 (Figure 155).



Figure 155 Pimelea curviflora var curviflora: BioNET SIGHTING DATES, LEFT TO RIGHT: 2011, 1914, 1/3/2007

# 11.4.2 Results of searches

A wide area around the Pimelea quadrat was searched on on 19<sup>th</sup> September, 27<sup>th</sup> September, 5<sup>th</sup> October, 9<sup>th</sup> November, 17<sup>th</sup> November, and 12<sup>th</sup> December 2017. No *Pimelea curviflora* var *curviflora* were located during these searches.



Figure 156 Pimelea curviflora var curviflora search area around the quadrat in Field of Mars Reserve

Pimelea curviflora var curviflora is one of 6 varieties of *P. curviflora* currently recognised by the National Herbarium of NSW, held by Royal Botanic Gardens in Sydney. PlantNet provides a key to the varieties, and describes *P. curviflora* var curviflora as having "lower surface of leBirds sparsely hairy with coarse appressed or loosely appressed hairs", compared with the other varieties, which have "Lower surface of leBirds with appressed or spreading hairs of variable thickness, length and density". Another discernible difference is for flower colour: *P. curviflora* var curviflora have "flowers red to yellow, with long coarse appressed hairs" while the other varieties have "flowers greenish yellow, sepals often dark red, sparsely hairy with short hairs"; and for fruit: *P. curviflora* var curviflora have "fruit curved" while other varieties have "fruit straight, rarely curved in var. *gracilis*".

The threatened species profile for *P. curviflora var curviflora* describes the plant as flowering from October to May. The plant has "an inconspicuous cryptic habit as it is fine and scraggly and often grows amongst dense grasses and sedges. It may not always be visible at a site as it appears to survive for some time without any foliage after fire or grazing, relying on energy reserves in its tuberous roots". From observations of *Pimelea curviflora* var *sericea* elsewhere, the plant is readily grazed, and will resprout and rapidly flower in spring or summer following sufficient rainfall. During dry conditions it remains dormant. The following pictures have been included as an initial guide to identification (Figure 157).



Figure 157 Pimelea curviflora var sericea, showing stems, leaf margins and lower leaf surface with appressed hairs, and upper leaf surface sparsely hairy and somewhat glabrous; flowers sparsely hairy with short coarse appressed hairs

Key differences for P. curviflora var curviflora include the sparsely hairy lower surface of leBirds, and more densely hairy floral tube, especially on the persistent base. The characteristic curved floral tube helps to distinguish this plant from similar species. Again, P. curviflora var curviflora may have a reddish flower, and will grow taller than P. curviflora var curviflora, but almost certainly look very similar in earlier growth stages (Figure 158).





Figure 158 Pimelea curviflora var sericea showing habit and size relative to surrounding vegetation

# 12 DISCUSSION

# 12.1 Vegetation changes over time

Like all the biological systems, plant communities are temporally and spatially dynamic; they change at all possible scales. Dynamism in vegetation is defined primarily as changes in species composition and/or vegetation structure. Temporally, a large number of processes or events can cause change, but for sake of simplicity they can be categorized roughly as either abrupt or gradual. Abrupt changes are generally major disturbances, and are often catastrophic and usually arise from an external origin. These can range from floods and fire to extreme wind and weather conditions, landslides and so on, and are natural processes that generally occur independently of the natural processes of the community, such as germination, growth, death, etc. Such events can change vegetation structure and composition very quickly and for long time periods, and they can do so over large areas. Very few ecosystems are without some type of disturbance as a regular and recurring part of the long term system dynamic.

Fire and localised flood (overtopping of banks) disturbances are particularly common causes of major changes in vegetation communities in urban reserves. Fire can destroy living plants, along with seeds and spores, although many native flora species in Australia have developed adaptations that enable the species to recover from fire. Too frequent fire, however, will result in removal of some species from an area over time, and is recognised as a key threatening process for bushland in NSW. Urban stormflows have a fast time of concentration, so that lots of water will quickly arrive at discharge points to creeks and bushland. This results in ongoing erosion and sedimentation – erosion at discharge points, and vulnerable points along the stream's channel, and sedimentation at other points downstream. Both of these actions destroy habitat, one by washing it away and the other by smothering. For larger storms, more water is delivered more quickly, with greater potential erosive force. As well, urban stormwater inevitably carries high nutrient loads to bushland surrounding streams. Australian native flora species are adapted to nutrient poor soils, and do not perform well with high nutrient levels, thus they become disadvantaged. In contrast, introduced species do not always adapt well to the low nutrient soils, but quickly flourish in higher nutrient regimes.

Evidence of both these mechanisms of change was noted in each of the creek corridors (stormflows), and in Field of Mars Reserve (bushfire). Other changes happen more slowly, and are considered successional changes that arise as the vegetation itself modifies various environmental variables over time, including light, water and nutrient levels. These modifications change the suite of species most adapted to grow, survive and reproduce in an area, causing floristic changes. These floristic changes contribute to structural changes that are inherent in plant growth even in the absence of species changes (especially where plants have a large maximum size, i.e. trees), causing slow and broadly predictable changes in the vegetation. Succession can be interrupted at any time by disturbance, setting the system either back to a previous state, or off on another trajectory altogether. Because of this, successional processes may or may not lead to some stable, final state. Accurately predicting the characteristics of such a state, assuming it does arise, is not always possible. In reality, vegetative communities are subject to many variables that together set limits on the predictability of future conditions.

The two factors, fire and flood, can interact synergistically to affect native and introduced flora. In a recent study of several bushland sites on low fertility sandstone soils in Wahroonga and Pennant Hills, the effects of soil nutrient enrichment on post fire recovery was assessed (Thomson & Leishman, 2005).

At these sites, fire did not promote the invasion of exotic plants into areas that were not nutrient-enriched. In nutrient-enriched areas after fire, the diversity of native species was lower than in the non-enriched areas. Some native species were able to survive and compete with the exotic species in terms of abundance, per cent cover and plant height. However, these successful species were a different suite of natives to those commonly found in the non-enriched areas.



Figure 159 Fifteen years post fire, blackened bark is still visible on some trees and large shrubs near Strangers Creek FoM

As a general rule, the larger an area, the more likely it is that the vegetation will be heterogeneous across it. Different areas will be at different developmental stages due to different local histories, particularly the times since last major disturbance. This factor interacts with inherent environmental variability, such as in soils, climate, topography, etc, which is also a function of area. Environmental variability constrains the suite of species that can occupy a given area, and the two factors together interact to create a mosaic of vegetation conditions across the landscape. In natural systems, there is always heterogeneity, although its scale and intensity will vary greatly.

#### 12.1.1 Bioturbation

A recent driver for change in the Terrys Creek corridor and Field of Mars Reserve is the presence of vertebrate fauna that turn over and dig in the soil. This process is called bioturbation and species that facilitate this process are known as bioturbators. Bioturbation alters the chemical and structural properties of soil, increases water penetration and retention, creates microhabitats that capture organic matter (including seeds), facilitates germination, moves fungal spores around which in turn increases available nutrients and is thus generally associated with improved ecosystem health and function and promoting species diversity (Ceballos 1999, Davidson et al. 2008).

Many bioturbators have suffered significantly in the past 200 years from predation by introduced animals, changed fire regimens and loss of habitat and are now absent from many Australian landscapes. However, bioturbators have reappeared in good numbers in the study areas in the past 5-10 years. Evidence of bioturbation is obvious throughout the Field of Mars Reserve and around Terrys Creek, particularly the diggings of Long-nosed Bandicoots and scratchings of Australian Brush-turkeys,

231 DISCUSSION | appliedecology

but other, less obvious species such as Swamp Wallabies and Short-beaked Echidnas also play a role in bioturbation. Swamp wallabies consume quite significant amounts of fungi with Hollis et al. (1986) reporting seasonal variation in fungi consumption forming an annual average of 15% of diet of Swamp wallabies in North eastern NSW. Claridge et al. (2001) found post-fire fungi consumption by Swamp wallabies to be comparable to heavily mycophagous (fungi eating) ground-dwelling mammals such as bandicoots, potoroos and bettongs, and suggests that Swamp Wallabies may fulfil a general spore dispersal role in disturbed habitats, and in the re-establishment of mycorrhizal fungi after fire. Longnosed bandicoots are possibly the most significant bioturbators present in the reserves with a study by Valentine et al. (2013) showing how a similar sized species, the Southern brown bandicoot, turns over 3.9 tonnes of soil per year. The role that the bioturbators play in changing the health and floral diversity of the bushland reserves will likely become evident in future studies of the reserves particularly where large reserves without bioturbators can be compared to the Field of Mars Reserve and the Terrys Creek corridor.

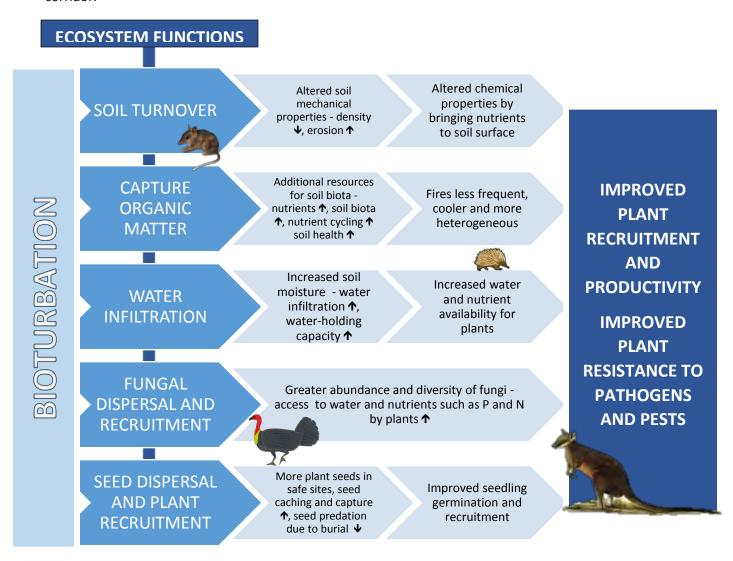


Figure 160 Five main ecosystem functions of bioturbation particularly by digging mammals (text adapted from Fleming et al. 2013).

# **12.2** How much change is reasonable?

All of this raises the important question of what is a reasonable level of change over time? To address this, we undertook a literature search for studies on urban bushland in Sydney. Surprisingly, few papers have been published, and of these, less surprisingly, most focused on mechanisms of weed invasion rather than flora species dynamics in a 'reference state' bushland patch. After more than 200 years of aggressive change to the natural environment, most of the bushland reserves in Sydney have experienced some level of impact, and smaller reserves in more urbanised settings are exposed to higher levels of ongoing change.

Repeated decadal surveys using vegetation transects were undertaken at a reserve in Beecroft on Sydney's North Shore, starting in 1976. The reserve had a small remnant of Blue Gum High Forest that was actively managed for long term conservation over the 32 years until the most recent survey in 2008 (Benson & Picone, 2009). Over the 30-year period the structure of the understorey changed markedly, and despite ongoing weeding programs, the frequency of species identified as significant for conservation continued to decrease. Changes in flora species were linked with plant form, for example, vines were seen to increase steadily in diversity and cover. This was noted for several quadrats in the current study, including the Pimelea quadrat (FoM), and Pembroke Terrys Creek, where the diversity for vines doubled and the extent of cover increased as well.

Other trends reported over the 30 year period were an increase followed by a decrease in cover for forbs and graminoids, and increase in tall shrubs but a decrease in small shrubs. Many of these trends were recorded for the detailed survey quadrats in the current study. However, the inconsistency in results from Benson and Picone's (2009) study suggest that changes gleaned from what effectively amounts to a random snapshot across time need to be considered in the context of factors that drive vegetation successional change, ranging from climate to bush regeneration.

Benson and Picone (2009) noted that suites of flora species present in bushland sites include not only those species that are obvious in the existing above-ground vegetation. Many species have a soil-stored seedbank, supressed rootstock or soil-stored tubers, and others may be able to disperse into suitable habitat from adjacent areas. Some species require fire to stimulate germination, such as Fabaceae species. Others respond to disturbance, and only germinate when this has occurred. Still others respond well to good rainfall following one or more years of dry weather. Many of these are herbaceous species that are short-lived, and are likely to remain in the soil seedbank as viable seed for much longer than 10 years.

In a study of mechanisms promoting weed invasion into bushland in western Sydney, Hill et al (2004) found that areas within 2 m of a creek edge had higher exotic species richness and cover than areas further from the creek edge. This spatial relationship was apparent in Terrys Creek and Buffalo Creek Creek corridors, although the extent of weed invasion is much greater than 2m. Rate of spread within the stream corridor is quite likely to be affected by channel and bank forms, with steeper banks creating an environment that is colonised more slowly. Rate of spread is also likely to be affected by the nutrient levels in stormflows, and the frequency of bank overtopping storm events. For Terrys Creek, nutrient levels are often higher than average, and localised flooding is quite frequent during wet weather for the Ryde section of the creek.

233 DISCUSSION | appliedecology



Figure 161 Weeds extended well beyond 2m from the creek (left) in Pembroke Park (TC), and (right) in Laurel Park (BC)

Factors such as site history and propagule pressure may be more important in determining exotic species success (Hill et al, 2004). Both of these are evident in the three creek corridors, and in Field of Mars Reserve. The Field of Mars Reserve Common was gazetted in 1804, then resumed as crown land in 1874 and cleared for streets and allotments. In the 1880s an area of 85 acres was proclaimed for public recreation, and Ryde Council became the trustee of the land. The reserve continued to be grazed and used as a source of building materials, and for general recreation until the mid 1950s, and then in the 1960s pressure started to increase to preserve, manage and develop the Field of Mars Reserve as a flora and fauna sanctuary, until in 1975 the reserve was proclaimed a wildlife refuge under the NSW National Parks and Wildlife Act. Despite this lengthy history of disturbance, the site has clearly retained a high level of resilience, and large areas appear as predominantly intact bushland. This suggests that the reserve has retained a high level of native seed in the soil, and there has been limited propagule pressure in these areas.

Propagule pressure was most apparent along all of the creek corridors. Areas downslope from roads, and areas along the immediate riparian corridor are the most susceptible to weed invasion (Hill et al, 2004). For the narrower creek corridors, such as Buffalo Creek Creek and upper sections of Terrys Creek, there is a combination of these two factors, resulting in a narrow strip of bushland being invaded from both sides. This is reflected in the diversity of native and introduced species reported from individual reserves in these areas, with Laurel Park (Buffalo Creek Creek) and Yarramar Reserve (Terrys Creek) being the most extreme examples.

# 13 CONCLUSIONS

Decadal surveys are not enough to really understand vegetation dynamics. Results from a series of snapshot surveys over time need to be considered in the context of unpredictable events (climate and weather patterns), as well as localised changes (bush regeneration, increased bioturbation, erosion and stabilisation works, or bushfire). Good replication over extended periods of time can be adversely affected by simple things such as inability to relocate quadrat or transect markers (eg. Benson & Picone, 2009). This may result from poor recording of marker locations, or from the markers being disturbed or removed. Simple actions such as informing contractors of the importance of leaving markers in place, and why, will help to ensure their ongoing usefulness.

Good understanding of reference condition for each of the relevant vegetation communities is also important. This should be used to guide management for conservation within a dynamic vegetation framework. Effective management needs to have clearly identified goals, and progress should be able to be measured against these goals over time. Conservation management of bushland reserves should also take into consideration the external impacts that are affecting vegetation dynamics within reserves and corridors. Sometimes, wins should be taken at a catchment or corridor level, and losses may not be final until many years have passed.

# 14 RECOMMENDATIONS

# 14.1 Management of reserves for fire

Urban reserves constitute very small remnants of the forest and woodland ecosystems that used to cover the whole of the Sydney Basin. The fire regimes that existed in this previous time helped to shape the flora and fauna that lived there. This in no way implies that any species of flora or fauna needs fire to live or reproduce, but does mean that most species have developed a response to fire that facilitates their short and long term survival. Today, however, the fires that most reserves experience are not the same as the fires that shaped the ecosystem millennia ago. Most burns are anthropogenic in origin, and mainly prescribed burns for hazard reduction, or arson. Naturally ignited fires are comparatively few and far between, and historically would have been contained, or at least constrained, by the landscape itself.

Gullies, wet vegetation and otherwise non-combustible vegetation, are among the landscape features that constrain the spread of fire. In the past, they provided important refuge areas for wildlife from a range of faunal groups. Today, however, these fire refuges are often all that remain of the original landscape, and are now being subject to the burns that once were excluded. The result of this is that we now target fauna refuge areas for hazard reduction burns, and in doing so, risk the destruction of the remaining sources for recolonization post fire.

Wildfire is a landscape forming event but is not a desirable event in modern landscapes. Burns for hazard reduction rarely achieve this over anything but very short term, and the observed fuel loads are comparable to unburnt areas within 2 years. Regular repeated burning destroys the whole ecosystem, including habitat features, flora and fauna refuges, sources for recolonization, and ultimately creates a homogenous landscape that will only support generalist species. To prevent this, the following management recommendations are provided:

- Whole of reserve burns are to be avoided at all cost
- Mosaic burns should burn less than half of any reserve, and there should be good dispersal of burnt and unburnt areas, ideally with a range of fire intensities for the burnt areas
- Native fauna species need to be able to move through the landscape to emigrate, access refuge areas, or remain in in-situ refuges, if they are to survive a fire
- Some species are not able to avoid fire, such as the Dural Land Snail, and some areas should be dedicated as 'fire excluded' for this species
- A more holistic approach to fire management be adopted by council and any relevant fire authorities, such as NPWS, RFS, NSW Fire & Rescue

235 RECOMMENDATIONS | appliedecology

# 14.2 Managing for specific fauna species/groups

Specific management actions for fauna species and/or faunal groups have been provided throughout this report. These are summarised here to facilitate the development of management plans for the protection of Ryde's fauna biodiversity.

#### 14.2.1 Bird fauna

Large ground dwelling birds (includes Brush Turkeys and Lyre Birds)

- Encourage residents to keep cats inside at night and wear bells during the day
- Educate residents on the importance of responsible pet ownership

Hollow dependent birds (and other species)

- Retain standing stags and dead limbs on trees. If necessary, fence around the tree to prevent limb drop in areas where there is risk of injury
- Retain old growth trees on development sites adjoining reserves
- If hollow bearing trees are being removed, harvest hollow bearing branches before felling the tree; relocated hollows in younger trees in areas of forest regeneration
- If stags are being removed, consider relocating to a reserve as a standing stag
- Consider hollow augmentation in younger mature trees in areas where there are little or no natural hollows. Monitor and share the results, and monitor successes of other hollow augmentation projects, eg. Swift Parrot in Tasmania, Superb Parrot in Central Tablelands of NSW

#### Small woodland birds

- Use staged removal of weedy shrubs
- Combine with revegetation planting to re-establish a comprehensive shrub layer for small birds;
   ensure that supplementary planting includes a range of food resource species that are
   appropriate to that vegetation community
- Exclude fire or limit to strictly monitored patchy burns, with less than half of the area burnt at any given time, and that there is a suitable inter-fire interval and time since fire

Birds of prey (includes Powerful Owls)

- Where possible do not use feral animal control methods that might leave toxic carcasses, eg 1080, pindone
- Ensure that large shrubby weed control along creeklines is conducted in a staged manner to prevent over disturbance to existing roost sites for Powerful Owls
- Exclude fire from known roosting sites

Nocturnal birds (includes nightjars, boobooks and other owls, and tawny frogmouths)

- Exclude fire from areas with ground nesting bird species, at least during their breeding seasons
- Consider establishing noise constraint areas around reserves with known breeding sites for nocturnal birds, eg construction noise restrictions

#### 14.2.2 Other animals

#### **Amphibians**

- Monitor and manage water quality in creeks to reduce impacts on frogs
- Retain a range of vegetation around waterways to ensure a more diverse range of frog habitats
- Exclude fire from areas around drainage lines to prevent inbreeding depression and loss of genetic diversity

# Reptiles

 Limit fire to patch burns, ensuring that no more than 50% of the area is burnt at any one time, and that there is a suitable inter-fire interval and time since fire

# Possums and gliders

- Maintain hollow bearing trees, supplement with nest boxes and translocated hollows
- Limit fire to cool autumn burns with flame height less than 2m
- Exclude fire from smaller reserves, especially in areas with newer urban development where there is limited opportunity for animals to escape using temporary emigration

#### Flying foxes

- Maintain food resources for this species in the LGA
- Include food plants in revegetation planting species selections
- Promote a positive attitude in the community to flying foxes

#### **Swamp Wallabies**

- Where possible do not use feral animal control methods that might affect swamp wallabies, such as pindone and 1080
- Ensure that shrubby weed control is conducted in a staged manner to prevent over disturbance to existing refuge sites
- Limit fire to patch burns, ensuring that no more than 50% of the area is burnt at any one time, and that there is a suitable inter-fire interval and time since fire

#### Microbats

- Maintain street trees, especially larger and older trees, to provide navigation, foraging opportunities and refuge from predation
- Prevent removal of hollow bearing trees, supplement available hollows with harvested limbs
- Ensure that old structures such as buildings, culverts, bridges, etc are adequately surveyed for microbats before removal







Figure 162 Competition for available hollows in Lucknow/ Somerset Park, spring 2017

RECOMMENDATIONS | appliedecology

- Ensure that all new outdoor lighting is shielded with full cutoff covers; where possible use timers to turn lights off when they are not required, or use motion sensors
- Encourage staged replacement of existing lighting with full cutoff covers and timers or motion sensors as part of maintenance activities
- Maintain or improve vegetated corridors from bushland reserves to Lane Cove River
- Promote a positive attitude in the community to microbats

#### **Dural Land Snail**

- Monitor for this species in likely habitat in suitable season and weather conditions
- Encourage bush regeneration contractors and bushcare volunteers to learn to identify the species; if found, structure works so that they can avoid trampling it or disturbing habitat for the Dural Land Snail

# 14.3 Management of corridors/reserves

This section provides key management actions for promotion of native fauna biodiversity in key bushland reserves. These are individually tailored for each reserve/corridor, and aim to address the main issues identified for significant fauna and/or significant impacting factors.

# 14.3.1 General recommendations

- Maintain connectivity between reserves and corridors to ensure genetic diversity is maintained, and that animals have adequate access to refuge areas during fire and other perturbations
- Consider introducing Wildlife Protection Areas for the most significant bushland reserves
- Manage fire to ensure the ongoing persistence of sensitive species
- Use signage to educate and restrict reserve use to established tracks and inform of key reserve wildlife assets
- Encourage landholders in neighbouring areas to plant local native species as food for wildlife, and to minimise their use of fertilisers and chemicals to reduce impacts on water quality and invertebrate fauna.
- Undertake to transition to more suitable (for fauna) lighting around public reserves

#### 14.3.2 Field of Mars Reserve

- Consider nest boxes/hollow augmentation- there is a lack of hollow bearing trees thus reduced opportunities for successful breeding events for a wide range of fauna.
- The early flowering species planted in the regen area proved to be a hotspot of nectivore activity this spring- consider planting more of these species along disturbed edges or other areas requiring planting out.











 Dense weeds between Wellington Road and Buffalo Creek should not be allowed to expand but should not be removed until alternate habitat vegetation has been established. They provide the best refugia in the park for Swamp Wallabies and Bandicoots. Develop a stages removal/replacement plan for weed management in the reserve that accommodates these species

# 14.3.3 Terrys Creek corridor

- Continue improvements to water quality to promote healthy populations of native fauna. Liaise and engage with City of Parramatta to manage stormwater and sewer issues as a joint problem
- Use staged weed control with supplementary planting as required to ensure a good shrub layer is retained, especially along the creekline; liaise with Parramatta council to coordinate this.
- Consider developing a joint management plan or masterplan for the Terrys Creek catchment with Parramatta Council and The Hills Shire.
- Ensure any new trails do not reduce the amount of deep shade available to birds. Limit the development of informal tracks and track loops by cyclists – engage in community education to ensure they understand the impacts of this, and potential fines
- Install logs, rocks etc with appropriate plantings to encourage fauna use of the area as an underpass for the M2 motorway
- Exclude fire near Powerful Owl roosts and breeding hollows
- Monitor for Dural Land Snail in likely habitat in suitable season and weather conditions

#### 14.3.4 Kittys Creek corridor

- Avoid over-clearing at Martin Park- Swamp Wallabies use the weed thicket.
- Widen the riparian corridor on the northern side by planting a dense layer of shrubs/ground covers/ grasses to avoid creating more Noisy Miner habitat (avoid planting canopy trees).
- Continued weed control is important in Kittys Reserve and Portius Park. Use staged weed control with supplementary planting to ensure a good shrub layer is retained, especially along the creekline
- Exclude fire near Powerful Owl roosts and breeding hollows
- Consider Installing nest boxes to supplement existing hollows









Figure 163 Brightly coloured birds make a good focal point for conservation activities

RECOMMENDATIONS | appliedecology

# 14.3.5 Buffalo Creek corridor

- Install nest boxes to supplement existing hollows
- Manage impacts from informal "camp" area
- Avoid over-clearing in Barton Park, Laurel Park and road reserve, near the Pidding Rd bridge, and Aitchander Park. Use staged weed control with supplementary planting as required to ensure a good shrub layer is retained, especially along the creekline
- Manage exotic grasses (kikuyu) from adjoining sporting facilities; minimise use of fertilisers on the oval to avoid changes to soil nutrient levels in bushland below



# 15 REFERENCES & FURTHER READING

Backyard Buddies (2010). Nest boxes for microbats http://www.backyardbuddies.net.au/PDFs/microbatRoostbox.pdf

Basham R, Law B, Banks P (2011) Microbats in a 'leafy' urban landscape: are they persisting, and what factors influence their presence? Austral Ecology 36:663–678

Benson DH, Howell J (2002) Cumberland Plain Woodland ecology then and now: interpretations and implications from the work of Robert Brown and others. *Cunninghamia* **7**, 631-650.

Bureau of meteorology http://www.bom.gov.au/jsp/ncc/cdio/weatherData/

Buchalski MR, Fontaine JB, Heady PA III, Hayes JP, Frick WF (2013) Bat Response to Differing Fire Severity in Mixed-Conifer Forest California, USA. PLoS ONE 8(3): e57884. doi:10.1371/journal.pone.0057884

Chambers, J., Wilson J.C., Williamson I. (2006) Soil pH influences embryonic survival in *Pseudophryne bibronii* (Anura: Myobatrachidae) Austral Ecology, Volume 31, Issue 1: 68-75.

Ceballos G (1999) Influence of prairie dogs (Cynomys Iudovicianus) on habitat heterogeneity and mammalian diversity in Mexico. Journal of Arid Environments 41: 161–172

Claridge, A.W., Trappe, J.M. and Claridge, D.L., (2001) Mycophagy by the swamp wallaby (Wallabia bicolor). Wildlife Research 28, p. 643

Cogger, H. 2000. Reptiles and Amphibians of Australia. Chelsea Green Publishing Co, Sydney

Cox M P G, Dickman C R And Cox W G (2000) Use of habitat by the black rat (Rattus rattus) at North Head, New South Wales: an observational and experimental study Austral Ecology **25** pp. 375–385

Crawshaw, P. 2009, The Future of GreenWays in Sydney. Faculty of the Built Environment University of New South Wales. Accessed at

http://www.fbe.unsw.edu.au/schools and engagement/resources/ notes/5A2 41.pdf

Davidson, A. and Lightfoot, D. (2008) Burrowing rodents increase landscape heterogeneity in a desert grassland. Journal of Arid Environments 72: 1133–1145.

Davidson, A., Lightfoot, D. and McIntyre, J. (2008) Engineering rodents create key habitat for lizards. Journal of Arid Environments 72: 2142–2149.

Debus, S.J.S., 2008. The effect of Noisy Miners on small bush birds: An unofficial cull and its outcome. Pacific Conservation Biology, 14, 185-190

Debus, S., 2009. The owls of Australia: a field guide to Australian night birds. Envirobook, Canterbury NSW

DEC. (2004) The Vertebrate Fauna of South Western Blue Mountains National Park."Unpublished report funded by the Central Directorate Parks and Wildlife Division Biodiversity Survey Priorities Program by NSW Department of Environment and Conservation, Conservation Assessment and Data Unit, Metropolitan Branch, Environment Protection and Regulation Division.

DECCW, 2009. The Native Vegetation of the Sydney Metropolitan Catchment Management Authority Area (draft report). Department of Environment and Climate Change NSW, Hurstville.

Drinnan, I.N. (2005). The search for fragmentation thresholds in a Southern Sydney suburb. *Biological Conservation* 124: 339-49.

Drinnan, I.N., 2010. Planning and implementing conservation networks in Sutherland Shire, New South Wales. Australasian Plant Conservation 18(3), p 5-6

Fleming, P., Anderson, H., Prendergast, A., Bretz, M., Valentine, L., and Hardy, G. (2013). Is the loss of Australian digging mammals contributing to a deterioration in ecosystem function? Mammal Review. 44. . 10.1111/mam.12014.

FitzGibbon S I Putland DA and Goldizen A W (2007) The importance of functional connectivity in the conservation of a ground-dwelling mammal in an urban Australian landscape, Landscape Ecology 22 pp 1513–1525

Ford H A, Barrett G W, Saunders D A and Recher H F (2001) Why have birds in the woodlands of Southern Australia declined? Biological Conservation 97 1 pp.71-88. Garden *et al.* 2010

Franklin, J. (2009) Mapping species distributions: spatial inference and prediction. Cambridge University Press, Cambridge, UK.

Gehrt SD, Chelsvig JE (2003) Bat activity in an urban landscape: patterns at the landscape and microhabitat scale. Ecological Applications 13:939–950

Gehrt SD, Chelsvig JE (2004) Species specific patterns of bat activity in an urban landscape. Ecological Applications 14:625–635

Gibbons, P, Lindenmayer, D.B. 2002. Tree Hollows and Wildlife Conservation in Australia. CSIRO Publishing, Melbourne, Australia

Gillam, E. H. and McCracken, G. F. (2007). Variability in the echolocation of Tadarida brasiliensis: effects of geography and local acoustic environment. Anim. Behav. 74, 277-286

Goerlitz, H. R., Greif, S. and Siemers, B. M. (2008). Cues for acoustic detection of prey: insect rustling sounds and the influence of walking substrate. J. Exp. Biol. 211, 2799-2806.

Green, K., and Sanecki, G. (2006). Immediate and short-term responses of bird and mammal assemblages to a subalpine wildfire in the Snowy Mountain, Australia. Austral Ecology 31, 673–681. doi:10.1111/j.1442-9993.2006.01629.x

Grey M. J., Clarke M. F. and Loyn R. H. (1997) Initial changes in the Bird communities of remnant eucalypt woodlands following a reduction in the abundance of Noisy Miners, *Manorina melanocephala*. Wildlife Research 24, 631–648.

Griffiths, K. 2006. Frogs and Reptiles of the Sydney Region. Reed New Holland, Sydney

Harden, G.J. (ed), 1990-2007. Flora of New South Wales, Volumes 1-4. New South Wales University Press, Kensington, NSW

Hollis, C. J., Robertshaw, J. D., and Harden, R. H. (1986). Ecology of the swamp wallaby (Wallabia bicolor) in north-eastern NSW. I. Diet. Australian Wildlife Research 13,p.355

Ipswich City Council (2009). Nest boxes for microbats http://www.ipswich.qld.gov.au/documents/environment/nest box specs p4.pdf

Jellinek S, Driscoll D A, and Kirkpatrick J B (2004) Environmental and vegetation variables have a greater influence than habitat fragmentation in structuring lizard communities in remnant urban bushland. Austral Ecology 29 pp 294–304.

Jones, C., Parish, S. 2005. Field Guide to Australian Mammals. Parish Publishing, Sydney

Kavanagh, R,P., Debus, S., Tweediw, T. and Webster, R. 1995 Distribution of Nocturnal Forest Birds and Mammals in North-eastern New South Wales: Relationships with Environmental Variables and management History, Wildlife Research 22, pp 359-377

Keith D, Pellow B, Tozer M (2005) Can't see the biodiversity for the trees? Implications of alternative landscape models for conservation of Cumberland Plain Woodlands. P6 in (Eds. B Pellow, C. Morris, M Bedward, S. Hill, J Sanders, J Clark) The ecology and management of Cumberland Plain habitats: a symposium (University of Western Sydney: Campbelltown).

Little S J, Harcourt R G and Clevenger A P (2002) Do wildlife passages act as prey-traps? Biological Conservation 107 2 pp. 135-145.

Lowe K, C Taylor and Major R (2011) Do Common Mynas significantly compete with native birds in urban environments? Journal of Ornithology: 1-13.

MacNally R. and Horrocks G. (2002) Relative influence of patch, landscape and historical factors on birds in an Australian fragmented landscape. Journal of Biogeography 29, 395–410.

Major R E, Gowing G and Kendal C E (1996) Nest predation in Australian urban environments and the role of the pied currawong, Strepera graculina. Australian Journal of Ecology 21 pp. 399–409.

May, S and Norton, TW. Influence of fragmentation and disturbance on the potential impact of feral predators on native fauna in Australian forest ecosystems. *Wildlife Research* 1996. 23:4, 387-400.

McLoughlin, L. (1994) The Natural Environment of Bankstown. Published and printed by Bankstown City Council, Civic Centre, Bankstown.

Morecombe, M. 2009. Field Guide to Australian Birds. Steve Parish Publishing, Archerfield, Qld

National Trust Bushland Management, 2005. Recovering Bushland on the Cumberland Plain: Best practice guidelines for the management and restoration of bushland. DECC, Sydney.

Parsons, H., Major, R.E. & French, K., 2006. Species interactions and habitat associations of birds inhabiting urban areas of Sydney, Australia. Austral Ecology.

Pellow B (2003) Flora study of the Defence Establishment Orchard Hills. Janet Cosh Herbarium, Wollongong.

Piper, S.D. & Catterall, C.P., 2003. A particular case and a general pattern: Hyperaggressive behaviour by one species may mediate Birdsl decreases in fragmented Australian forests. Oikos, 101(3), 602-614

Pizzey, G. 2000. The Australian Bird-Garden: Creating havens for native birds. Angus & Robertson, Sydney

Pizzey G. and Knight F. (2001) The Field Guide to the Birds of Australia. Harper Collins, Sydney, NSW.

Robinson, L. (1998). Field Guide to the Native Plants of Sydney (2<sup>nd</sup> ed). Kangaroo Press, East Roseville, NSW

Robinson, M. (2002). A Field Guide to Frogs of Australia. Australian Museum/Reed New Holland: Sydney

Saunders G and McLeod L (2007) Improving fox management strategies in Australia. Bureau of Rural Sciences, Canberra http://adl.brs.gov.au [ accessed June 2011]

Shaw, P., 2003. Multivariate statistics for the environmental sciences. Hodder Arnold, London, 233p

Shea, G.M., 2010. The suburban terrestrial reptile fauna of Sydney - winners and losers. In D. Lunney, P. Hutchings, & D. Hochuli, eds. The Natural History of Sydney. Sydney: Royal Zoological Society of NSW.

Triggs B, Brunner H and Cullen, J M (1984). The Food of Fox, Dog and Cat in Croajingalong National Park, South-Eastern Victoria. *Australian Wildlife Research* 11, 491–499.

Trounson, D., Trounson, M. 2008. Australian Birds: A concise photographic field guide. Murray David Publishing, Sydney

Valentine, L., Anderson, H., Hardy, J. and Fleming, PA (2013) Foraging activity by the southern brown bandicoot (*Isoodon obesulus*) as a mechanism for soil turnover. Australian Journal of Zoology 60: 419–423.

Wilson, S., Swan, G. 2005. A complete guide to the Reptiles of Australia. Reed New Holland, Sydney

Wintle, .A., Kavanagh, R.P., Mccarthy, M.A. and Burgman, M.A. 2005. Estimating And Dealing With Detectability In Occupancy Surveys For Forest Owls And Arboreal Marsupials. Journal of Wildlife Management 69 (3), pp. 905-917

#### **15.1 MICROBAT REFERENCES**

Abbott, I., and Burrows, N. (2003). 'Fire in Ecosystems of South-west Western Australia: Impacts and Management.' (Backhuys Publishers: Leiden, The Netherlands.)

Adams, M. D. et al. 2009. Vegetation structure influences the vertical stratification of open- and edge-space aerial-foraging bats in harvested forests. For. Ecol. Manage. 258: 2090-2100.

Basham R, Law B, Banks P (2011) Microbats in a 'leafy' urban landscape: are they persisting, and what factors influence their presence? Austral Ecology 36:663–678

Beier P (2006) Effects of artificial night lighting on terrestrial mammals. In: Rich C, Longcore T, (eds) Ecological consequences of artificial night lighting. Island Press, Washington, DC, pp 19–42

Beninde J, Veith M, Hochkirch H (2015) Biodiversity in cities needs space: a meta-analysis of factors determining intra-urban biodiversity variation. Ecology Letters, 18:581–592

Dixon MD (2012) Relationship between land cover and insectivorous bat activity in an urban landscape. Urban Ecosystems, 15:683–695

Duchamp J, Swihart R, 2008. Shifts in bat community structure related to evolved traits and features of human-altered landscapes. Landscape Ecology, 23:849–860

Gehrt SD, Chelsvig JE (2004) Species specific patterns of bat activity in an urban landscape. Ecological Applications 14:625–635

Gillam, E. H. and McCracken, G. F. (2007). Variability in the echolocation of Tadarida brasiliensis: effects of geography and local acoustic environment. Anim. Behav. 74, 277-286

Green, K., and Sanecki, G. (2006). Immediate and short-term responses of bird and mammal assemblages to a subalpine wildfire in the Snowy Mountain, Australia. Austral Ecology 31, 673–681. doi:10.1111/j.1442-9993.2006.01629.x

Hanspach, J, Fischer, J, Ikin, K, Stott, J, Law, BS, 2012. Using trait-based filtering as a predictive framework for conservation: a case study of bats on farms in southeastern Australia. Journal of Applied Ecology, August, 2012. DOI: 10.2307/23259190

Hourigan CL, Catterall CP, Jones D, Rhodes M, 2010. The diversity of insectivorous bat assemblages among habitats within a subtropical urban landscape. Austral Ecology, 35:849–857

Inkster-Draper, TE, SheBirds, M, Johnson, CN, Robson, SKA, 2013. Prescribed fire in eucalypt woodlands: immediate effects on a microbat community of northern Australia. Wildlife Research, 40, 70–76. http://dx.doi.org/10.1071/WR12133

Jones G, Rydell J (1994) Foraging strategy and predation risk as factors influencing emergence time in echolocating bats. Phil Trans R Soc Lond B 346:445–455

Jung K, Kalko EKV (2010) Where forest meets urbanization: foraging plasticity of aerial insectivorous bats in an anthropogenically altered environment. J Mammal 91:144–153

Jung K, Kalko EKV (2011) Adaptability and vulnerability of high flying Neotropical aerial insectivorous bats to urbanization. Divers Distrib 17:262–274

Jung K, Threlfall CG (2016) Urbanisation and its effects on bats—a global meta-analysis approach. In: Bats in the Anthropocene: conservation of bats in a changing world. Springer International AG, Cham, pp. 13–28

Kalko EKV, Villegas SE, Schmidt M et al (2008) Flying high—assessing the use of the aerosphere by bats. Integr Comp Biol 48:60–73

Law, B.S., Chidel, M.& Turner, G. (2000) The use by wildlife of paddock trees in farmland. Pacific Conservation Biology, 6, 130–143.

Lloyd A, Law B, Goldingay R, 2006. Bat activity on riparian zones and upper slopes in Australian timber production forests and the effectiveness of riparian buffers. Biological Conservation 129: 207–220.

Loeb, S. C., and Waldrop, T. A. (2008). Bat activity in relation to fire and fire surrogate treatments in southern pine stands. Forest Ecology and Management 255,1–8.

Luck, GW, Smallbone, L, Threlfall, C, Law, B, 2013. Patterns in bat functional guilds across multiple urban centres in south-eastern Australia. Landscape Ecology, 28:455–469

Lumsden LF, Bennett AF (2005) Scattered trees in rural landscapes: foraging habitat for insectivorous bats in southeastern Australia. Biol Conserv 122:205–222

McConville, A, Law, BS, Mahony, MJ, 201. Are Regional Habitat Models Useful at a Local-Scale? A Case Study of Threatened and Common Insectivorous Bats in South-Eastern Australia. PLoS ONE 8(8): e72420. doi:10.1371/journal.pone.0072420

Milne, D. J. et al. 2004. A comparison of three survey methods for collecting bat echolocation calls and species-accumulation rates from nightly anabat recordings. Wildl. Res. 31: 57-63.

Pennay, M, Law, BD, Rheinhold, L. 2004. Bat calls of New South Wales: region-based guide to the echolocation calls of microchiropteran bats. NSW Dept of Environment and Conservation.

Reinhold, L., Law, B., Ford, G. and Pennay, M. 2001, Key to the bat calls of southeast Queensland and north-east New South Wales. Forest Ecosystem Research and Assessment Technical paper 2001-07, Department of Natural Resources and Mines, Queensland.

Richards G, Hall L, Parish S (2012) A natural history of Australian Bats. CSIRO, Collingwood

Rowse, EG, Lewanzik, D, Stone, EL, Harris, S, Jones, G, 2016. Dark Matters: the effects of artificial lighting on bats. In: C.C. Voigt and T. Kingston (eds.), Bats in the Anthropocene: Conservation of Bats in a Changing World, pp. 187-214. DOI 10.1007/978-3-319-25220-9\_7

Rydell J (2006) Bats and their insect prey at streetlights. In: Rich C, Longcore T (eds) Ecological consequences of artificial night lighting. Island Press, Washington, DC, pp 43–60

Scanlon AT, Petit S, 2008. Effects of site, time, weather, and light on urban bat activity and richness: considerations for survey effort. Wildlife Research, 35:821–834

Threlfall CG, Law B, Banks PB (2012a) Influence of Landscape Structure and Human Modifications on Insect Biomass and Bat Foraging Activity in an Urban Landscape. PLoS ONE 7(6): e38800. doi:10.1371/journal.pone.0038800

Threlfall CG, Law B, Banks PB (2012) Sensitivity of insectivorous bats to urbanization: implications for suburban conservation planning. Biol Conserv 146:41–52

Threlfall CG, Law B, Banks PB (2013). Roost selection in suburban bushland by the urban sensitive bat Nyctophilus gouldi. Journal of Mammalogy, 94(2): 307-319

Threlfall, C., Law, B., Penman, T.& Banks, P.B. (2011) Ecological processes in urban landscapes: mechanisms influencing the distribution and activity of insectivorous bats. Ecography, 34, 814–826.

Treby, DL, Castley, JG, 2016. Determinants of microbat communities in urban forest remnants: a rapid landscape scale assessment. Urban Ecosystems, DOI 10.1007/s11252-016-0552-2

Wilson, c, van der Ree, R, Lumsden, L, Wintle, B, 2012. The effects of urbanisation on the diversity of abundance of nocturnal insects: Implications for microbat conservation. Conference paper, 97<sup>th</sup> ESA Annual Convention, August, 2012.

#### **15.2 FIRE IMPACTS REFERENCES**

Adams, M., Attiwill, P., 2011. Burning issues: sustainability and management of Australia's southern forests. CSIRO Publishing, Melbourne, Victoria, Australia.

Banks, SC, Dujardin, M, McBurney, L, Blair, D, Barker, M, Lindenmayer, DB, 2011a. Starting points for small mammal population recovery after wildfire: Recolonisation or residual populations? Oikos 120:26–37.

Banks, SC, Knight, EJ, McBurney, L, Blair, D, Lindenmayer, DB, 2011b. The effects of wildfire on mortality and resources for an arboreal marsupial: resilience to fire events but susceptibility to fire regime change. PLoS ONE 6:e22952.

Bassett, M, Leonard, S, Chia, EK, Clarke, MF, Bennett, AF, 2017. Interacting effects of fire severity, time since fire and topography on vegetation structure after wildfire. Forest Ecology and Management 396:26-34. DOI: 10.1016/j.foreco.2017.04.006

Berry, LE, Driscoll, DA, Banks, SC, Lindenmayer, DB, 2015b. The use of topographic fire refuges by the Greater Glider (*Petauroides volans*) and the Mountain Brushtail Possum (*Trichosurus cunninghami*) following a landscape-scale fire. Australian Mammalogy 37:39–45.

Berry, LE, Driscoll, DA, Stein, JA, Blanchard, W, Banks, SC, Bradstock, RA, Lindenmayer, DB, 2015a. Identifying the location of fire refuges in wet forest ecosystems. Ecological Applications, 25(8), 2337–2348. <a href="https://doi.org/10.1071/WF15204">https://doi.org/10.1071/WF15204</a>

Boyles, J. G., and Aubrey, D. P. (2006). Managing forests with prescribed fire: implications for a cavity dwelling bat species. Forest Ecology and Management 222, 108–115. doi:10.1016/j.foreco.2005.09.024

Bradstock, RA, Hammill, KA, Collins, L, Price, O, 2010. Effects of weather, fuel and terrain on fire severity in topographically diverse landscapes of south-eastern Australia. Landscape Ecology 25:607–619.

Buchalski MR, Fontaine JB, Heady PA III, Hayes JP, Frick WF (2013) Bat Response to Differing Fire Severity in Mixed-Conifer Forest California, USA. PLoS ONE 8(3): e57884. doi:10.1371/journal.pone.0057884

Burgess, E, Maron, M, 2015. Does the response of bird assemblages to fire mosaic properties vary among spatial scales and foraging guilds? Landscape Ecology, DOI: 10.1007/s10980-015-0275-4

Chia, E. K., M. Bassett, D. G. Nimmo, S. W. J. Leonard, E. G. Ritchie, M. F. Clarke, and A. F. Bennett. 2015. Fire severity and fire-induced landscape heterogeneity affect arboreal mammals in fire-prone forests. Ecosphere 6(10):190. <a href="http://dx.doi.org/10.1890/ES15-00327.1">http://dx.doi.org/10.1890/ES15-00327.1</a>

Christensen, PES, 1980. 'The Biology of *Bettongia penicillata* Gray, 1837, and *Macropus eugenii*, (Desmarest, 1817) in Relation to Fire.' Forests Department of Western Australia, Bulletin No. 91: Perth.

Clarke, MF, 2008. Catering for the needs of fauna in fire management: science or just wishful thinking? Wildlife Research, 35(5), 385-394

Collins, L, Bradstock, RA, Tasker, EM, Whelan, RJ, 2012a. Can gullies preserve complex forest structure in frequently burnt landscapes? Biological Conservation 153:177–186.

Collins, L, Bradstock, RA, Tasker, EM, Whelan, RJ, 2012b. Impact of fire regimes, logging and topography on hollows in fallen logs in eucalypt forest of south eastern Australia. Biological Conservation 149(1) 23-31.

Croft, P, Hunter, JT, Reid, N, 2016. Forgotten fauna: Habitat attributes of long-unburnt open forests and woodlands dictate a rethink of fire management theory and practice. Forest Ecology and Management, 366, 166

Dunham, J, Rosenberger, A, Luce, C, Rieman, B. 2007. Influences of wildfire and channel reorganization on spatial and temporal variation in stream temperature and the distribution of fish and amphibians. Ecosystems, 10, 335–346.

Engbrecht, NJ, Lannoo, MJ, 2012. Crawfish frog behavioral differences in postburned and vegetated grasslands. Fire Ecology, 8,63–76.

Foster, CN, Barton, PS, Sato, CF, Wood, JT, MacGregor, CI, Lindenmayer, DB, 2016. Herbivory and fire interact to affect forest understory habitat, but not its use by small vertebrates. Animal Conservation, 19(1), p15-25

Garvey, N., D. Ben-Ami, D. Ramp, and D. B. Croft. 2010. Survival behaviour of Swamp Wallabies during prescribed burning and wildfire. Wildlife Research 37:1–12.

Greenburg, CH, Waldrop, TA, 2008. Short-term response of reptiles and amphibians to prescribed fire and mechanical fuel reduction in a southern Appalachian upland hardwood forest. Forest Ecology Management, 255, 2883–2893.

Haslem, A, Kelly, KT, Nimmo, DG, Watson, SJ, Kenny, SA, Taylor, RS, Avitabile, SC, Callister, KE, Spence-Bailey, LM, Clarke, MF, Bennett, AF, 2011. Habitat or fuel? Implications of long-term, post-fire dynamics for the development of key resources for fauna and fire. Journal of Applied Ecology 2011, 48, 247–256. doi: 10.1111/j.1365-2664.2010.01906.x

Haslem, A, Avitabile, SC, Taylor, RS, Kelly, LT, Watson, SJ, Kenny, SA, Callister, KE, Spence-Bailey, LM, Bennett, AF, Clarke, MF, 2012. Time-since-fire and inter-fire interval influence hollow availability for fauna in a fire-prone system. Biological Conservation. 152, 212-221

Homan, P, 2012. Survival and recolonization following wildfire at Moyston West, Western Victoria. 1. Mammals. The Victorian Naturalist, 129(6), 192-202

Hope, B, 2012. Short-term response of the long-nosed bandicoot, *Perameles nasuta*, and the southern brown bandicoot, *Isoodon obesulus obesulus*, to low-intensity prescribed fire in heathland vegetation. Wildlife Research, 39(8), p6-16

Hossack, B.R., Lowe, W.H. & Corn, P.S. (2013) Rapid increases and time-lagged declines in amphibian occupancy after wildfire. Conservation Biology, 27, 219–228.

Kelly, L. T., Haslem, A, Holland, GJ, Leonard, SWJ, MacHunter, J, Bassett, M, Bennett, AF, Bruce, MJ, Chia, EK, Christie, FJ, Clarke, MF, Di Stefano, J, Loyn, R, McCarthy, MA, Pung, A, Robinson, N, Sitters, H, Swan, M, York, A, 2017. Fire regimes and environmental gradients shape vertebrate and plant distributions in temperate eucalypt forests. Ecosphere 8(4):e01781. 10.1002/ecs2.1781

Keyser, P.D., Sausville, D.J., Ford, W.M., Schwab, D.J. & Brose, P.H. (2004) Prescribed fire impacts to amphibians and reptiles in shelterwood-harvested oak-dominated forests. Virginia Journal of Science, 55,159–168.

Knox, K, Morrison, DA, 2005. Effects of inter-fire intervals on the reproductive output of resprouters and obligate seeders in the Proteaceae. Austral Ecology 30(4):407 – 413. DOI: 10.1111/j.1442-9993.2005.01482.x

Lacki, M. J., Cox, D. R., Dodd, L. E., and Dickinson, M. B. (2009). Response of northern bats (*Myotis septentrionalis*) to prescribed fires in eastern Kentucky forests. Journal of Mammalogy 90, 1165–1175. doi:10.1644/08-MAMM-A-349.1

Leonard, SWJ, Bennett, AF, Clarke, MF. 2014. Determinants of the occurrence of unburnt forest patches: potential biotic refuges within a large, intense wildfire in south-eastern Australia. Forest Ecology and Management 314:85–93.

Lindenmayer, DB, Blanchard, W, McBurney, L, Blair, D, Banks, SC, Driscoll, D, Smith, AL, Gill, AM. 2013. Fire severity and landscape context effects on arboreal marsupials. Biological Conservation 167:137–148.

Lindenmayer, DB, Wood, JT, Macgregor, C, 2008. How predictable are reptile responses to wildfire? Oikos, 117, 1086-1097

Loeb, S. C., and Waldrop, T. A. (2008). Bat activity in relation to fire and fire surrogate treatments in southern pine stands. Forest Ecology and Management 255,1–8.

McDonald, PJ, Luck, GW, Pavey, CR, Wassens, S, 2012. Importance of fire in influencing the occurrence of snakes in an upland region of arid Australia. Austral Ecology. 37(7), p855-864

Newsome, A. E., McIlroy, J., Catling, P. (1975). The effects of an extensive wildfire on populations of twenty ground vertebrates in south-east Australia. In 'Managing terrestrial ecosystems'. (Eds J. Kikkawa and H. A. Nix.) pp. 107–123. (Ecological Society of Australia: Brisbane.)

Nimmo, DG, Kelly, LT, Farnsworth, LM, Watson, SJ, Bennett, AF. 2014. Why do some species have geographically varying responses to fire history? Ecography 37:805–813.

Potvin, DA, Parris, K, Smith Date, KL, Keely, CC, Bray, RD, Hale, J, Hunjan, S, Austin, J, Melville, J, 2017. Genetic erosion and escalating extinction risk in frogs with increasing wildfire frequency. Journal of Applied Ecology, 54(3), 945-954, DOI: 10.1111/1365-2664.12809

Robinson, NM, Leonard, SWJ, Bennett, AF, Clarke, MF. 2014. Refuges for birds in fire-prone landscapes: the influence of fire severity and fire history on the distribution of forest birds. Forest Ecology and Management 318:110–121. DOI: 10.1016/j.foreco.2014.01.008

Robinson, NM, Leonard, SWJ, Bennett, AF, Clarke, MF. 2016. Are forest gullies refuges for birds when burnt? The value of topographical heterogeneity to Bird diversity in a fire-prone landscape. Biological Conservation 200:1-7. DOI: 10.1016/j.biocon.2016.05.010

Robinson, NM, Leonard, SWJ, Ritchie, EG, Bassett, M, Chia, EK, Buckingham, S, Gibb, H, Bennett, AF, Clarke, MF. 2013. Refuges for fauna in fire-prone landscapes: their ecological function and importance. Journal of Applied Ecology 50:1321–1329.

Roman-Cuesta, RM, Gracia, M, Retana, J. 2009. Factors influencing the formation of unburned forest islands within the perimeter of a large forest fire. Forest Ecology and Management 258:71–80.

Sitters, H, Di Stefano, J, Christie, FJ, Sunnucks, P, York, A, 2015. Bird diversity increases after patchy prescribed fire: implications from a before—after control—impact study. International Journal of Wildland Fire, 24, 690–701. http://dx.doi.org/10.1071/WF14123

Swan, M, Galindez-Silva, C, Christie, FJ, York, A, Di Stefano, J, 2016. Contrasting responses of small mammals to fire and topographic refugia: SMALL MAMMAL RESPONSES TO PATCHY FIRE. Austral Ecology 41(4), 437-445

#### 15.3 POWERFUL OWL REFERENCES

Bain, D., Kavanagh, R., Hardy, K. and Parsons, H. (2014). The Powerful Owl Project: Conserving owls in Sydney's urban landscape. BirdLife Australia, Melbourne

Cooke R, Hogan F (2008) The more you learn, the less you know: using genetics to confirm breeding behaviour of Powerful Owls. Abstracts, p 17, Australasian Raptor Association conference, Coffs Harbour, August 2008. (Published in Boobook 27, 2009, p 27.)

Cooke R, Wallis R, Hogan F, White J, Webster A (2006) The diet of Powerful Owls (Ninox strenua) and prey

Garnett S, Crowley G (Eds) (2000) 'The Action Plan for Australian Birds 2000.' (Environment Australia: Canberra)

Higgins PJ (Ed.) (1999) 'Handbook of Australian, New Zealand and Antarctic birds, vol. 4.' (Oxford University Press: Melbourne)

Hogan F, Cooke R, Norman J (2008) Population genetic structure and dispersal of the Powerful Owls Ninox strenua in a fragmented landscape. Abstracts, p 18, Australasian Raptor Association conference, Coffs Harbour, August 2008. (Published in Boobook 27, 2009, p 27.)

Kavanagh RP (2002a) Comparative diets of the Powerful Owl (Ninox strenua), Sooty Owl (Tyto tenebricosa) and Masked Owl (Tyto novaehollandiae) in southeastern Australia. In 'Ecology and Conservation of Owls' (Eds I Newton, R Kavanagh, J Olsen, I Taylor) pp. 175-191. (CSIRO: Melbourne)

Kavanagh RP (2002b) Conservation and management of large forest owls in southeastern Australia. In 'Ecology and Conservation of Owls' (Eds I Newton, R Kavanagh, J Olsen, I Taylor) pp. 201-219. (CSIRO: Melbourne)

Kavanagh RP (2004) Conserving owls in Sydney's urban bushland: current status and requirements. In 'Urban wildlife: more than meets the eye' (Eds. D Lunney, S Burgin) pp. 93-108. (Royal Zoological Society of NSW: Sydney)

McNabb EG, Kavanagh RP, Craig SA (2007) Further observations on the breeding biology of the Powerful Owl Ninox strenua. Corella 31, 6-9

OEH (2014) Powerful Owl - profile

http://www.environment.nsw.gov.au/threatenedspeciesapp/profile.aspx?id=10562

# **APPENDICES**



#### **CONTENTS**

1	APPEN	IDIX A FAUNA RECORDS 2017 BY	CORRIDOR	258
2	APPEN	IDIX B FAUNA RECORDS 2006, 20	007, 2016 & 2017 BY CORRIDOR	264
3	APPEN	IDIX 3: FLORA SPECIES LISTS		269
4	APPEN	IDIX 4: GROUND TRUTHING OF V	EGETATION COMMUNITIES	352
	5	TERRYS CREEK CORRIDOR	353	
	6	KITTYS CREEK CORRIDOR	378	
	7	BUFFALO CREEK CORRIDOR	388	
8	WEAT	HER CONDITIONS FOR THE SURV	EY PERIOD	423
9	PROJE	CT SENIOR STAFF – ABOUT THE	AUTHORS	425



### 1 APPENDIX A FAUNA RECORDS 2017 BY CORRIDOR

			KITTYS CREEK	TERRYS CREEK NORTH	TERRYS CREEK SOUTH	BUFFALO TRIBS	FIELD OF MARS	# CORRIDORS WITH RECORDS
COMMON NAME	NAME	STATUS	2017	2017	2017	2017	2017	
Australian Brush-turkey	Alectura lathami		X	х	Х	Х	Х	5
Australian King-Parrot	Alisterus scapularis		X	-	х	х	х	4
Australian Magpie	Cracticus tibicen		х	х	х	Х	Х	5
Australian Owlet-nightjar	Aegotheles cristatus						х	1
Australian Raven	Corvus coronoides		x	Х	x	х	х	5
Australian White Ibis	Threskiornis molucca		x	-	-	х	-	2
Australian Wood Duck	Chenonetta jubata		x	-	-	-	х	2
Black-faced Cuckoo-shrike	Coracina novaehollandiae		-	Х	х	х	х	4
Black-faced Monarch	Monarcha melanopsis	bonn	-	-	-	-	х	1
Brown Gerygone	Gerygone mouki		x	Х	х	х	х	5
Brown Goshawk	Accipiter fasciatus		x	-	-	х	х	3
Brown Thornbill	Acanthiza pusilla		-	Х	х	х	х	4
Channel-billed Cuckoo	Scythrops novaehollandiae		x	-	х	х	х	4
Chestnut Teal	Anas castanea		-	-	-	-	х	1
Common Myna*	Sturnus tristis		x	х	-	х	-	3
Crested Pigeon	Ocyphaps lophotes		x	-	х	х	х	4
Crimson Rosella	Platycercus elegans		х	Х	Х	-	х	4
Dollar Bird	Eurystomus orientalis		-	Х	Х	-	-	2
Eastern Koel	Eudynamys orientalis		х	Х	Х	х	х	5
Eastern Rosella	Platycercus eximius		х	Х	-	х	х	4
Eastern Spinebill	Acanthorhynchus tenuirostris		-	Х	х	х	х	4

COMMON NAME	NAME		KITTYS CREEK	TERRYS CREEK NORTH	TERRYS CREEK SOUTH	BUFFALO TRIBS	FIELD OF MARS	# CORRIDORS WITH RECORDS
Eastern Whipbird	Psophodes olivaceus		х	x	х	Х	Х	5
Eastern Yellow Robin	Eopsaltria australis		х	х	х	Х	Х	5
Galah	Eolophus roseicapillus		-	-	-	-	Х	1
Golden Whistler	Pachycephala pectoralis		-	х	x	х	х	4
Grey Butcherbird	Cracticus torquatus		-	-	-	х	х	2
Grey Fantail	Rhipidura albiscapa		-	х	х	х	х	4
Grey Goshawk	Accipiter novaehollandiae		-	x	-	-	-	1
Laughing Kookaburra	Dacelo novaeguineae		x	x	х	Х	х	5
Leaden Flycatcher	Myiagra rubecula		-	-	х		х	2
Lewins Honeyeater	Meliphaga lewinii		-	x	х		х	3
Little Corella	Cacatua sanguinea		x	-	х	-	х	3
Little Pied Cormorant	Microcarbo melanoleucos		-	-	-	-	х	1
Little Wattlebird	Anthochaera chrysoptera		-	-	х	-	х	2
Magpie-lark	Grallina cyanoleuca		x	-	х	Х	х	4
Masked Lapwing	Vanellus miles		x	-	-	Х	х	3
Musk Lorikeet	Glossopsitta concinna		-	-	-	Х	х	2
New Holland Honeyeater	Phylidonyris novaehollandiae		-	-	-	-	х	1
Noisy Friarbird	Philemon corniculatus		-	-	-	Х	х	2
Noisy Miner	Manorina melanocephala		x	x	х	Х	х	5
Olive-backed Oriole	Oriolus sagittatus		-	-	х	-	-	1
Pacific Black Duck	Anas superciliosa		x	x	х	Х	х	5
Pied Currawong	Strepera graculina		х	х	х	х	х	5
Powerful Owl	Ninox strenua	NSW-V	х	x	х	-	х	4
Rainbow Lorikeet	Trichoglossus haematodus		x	x	х	Х	х	5
Red Wattlebird	Anthochaera carunculata		х	x	Х	Х	х	5

COMMON NAME	NAME		KITTYS CREEK	TERRYS CREEK NORTH	TERRYS CREEK SOUTH	BUFFALO TRIBS	FIELD OF MARS	# CORRIDORS WITH RECORDS
Red-browed Finch	Neochmia temporalis		-	Х	Х	Х	Х	4
Red-whiskered Bulbul	Pycnonotus jocosus		-	Х	х	X	Х	4
Rufous Fantail	Rhipidura rufifrons	BONN	х	-	-	-	-	1
Rufous Whistler	Pachycephala rufiventris		-	-	х	-	-	1
Sacred Kingfisher	Todiramphus sanctus		-	x	х	x	х	4
Satin Bowerbird	Ptilonorhynchus violaceus		x	-	х	x	х	4
Scarlet Honeyeater	Myzomela sanguinolenta		-	х	х	x	х	4
Silvereye	Zosterops lateralis westernensis/lateralis lateralis		-	x	x	-	x	3
Spotted Pardalote	Pardalotus punctatus		х	x	х	x	х	5
Spotted Turtle-Dove*	Streptopelia chinensis		x	-	Х	Х	х	4
Sulphur-crested Cockatoo	Cacatua galerita		x	х	х	x	х	5
Superb Fairy-wren	Malurus cyaneus		x	x	Х	Х	х	5
Superb Lyrebird	Menura novaehollandiae		-	х	х		-	2
Tawny Frogmouth	Podargus strigoides		x	-	-	Х	х	3
Variegated Fairy-wren	Malurus lamberti		-	х	х	х	х	4
Welcome Swallow	Hirundo neoxena		x	-	-	Х	х	3
White-browed Scrubwren	Sericornis frontalis		х	х	х	х	х	5
White-cheeked Honeyeater	Phylidonyris niger		-	-	х	-	х	2
White-faced Heron	Egretta novaehollandiae		-	-	-	х	х	2
White-headed Pigeon	Columba leucomela		-	х	-		-	1
White-throated Tree-creeper	Cormobates leucophaea		-	х	х		х	3
White-winged Triller	Lalage sueurii		-	-	-	-	х	1
Willie Wagtail	Rhipidura leucophrys		х	-	-	х	х	3

COMMON NAME	NAME	KITTYS CREEK	TERRYS CREEK NORTH	TERRYS CREEK SOUTH	BUFFALO TRIBS	FIELD OF MARS	# CORRIDORS WITH RECORDS
Yellow Thornbill	Acanthiza nana	-	х	х	Х	х	4
Yellow-faced Honeyeater	Lichenostomus chrysops chrysops	-	х	х	х	х	4
Yellow-tailed Black Cockatoo	Calyptorhynchus funereus	-	Х	-		х	2
CL	ASS SUB-TOTAL	35	41	48	47	63	
REPTILES							
Dark-flecked Garden Sunskink	Lampropholis delicata	x	x		x	x	4
Bar-sided Skink	Concinna tenuis					х	1
Broad-tailed gecko	Phyllurus platurus	х	Х	Х	х	х	5
Eastern Blue-tongue Lizard	Tiliqua scincoides	х					1
Eastern Long-necked Turtle	Chelodina longicollis			Х			1
Eastern Water Dragon	Intellagama lesueurii	х	Х	Х	х	х	5
Eastern Water-skink	Eulamprus quoyii	х	Х	Х	х	х	5
Elegant Snake-eyed Skink	Cryptoblepharus pulcher		Х	Х		х	3
Pale-flecked Garden Sunskink	Lampropholis guichenoti	x	x	x	x	x	5
Red-bellied Black Snake	Pseudechis porphyriacus		Х		Х		2
Three-toed Skink	Saiphos equalis					х	1
Weasel Skink	Saproscincus mustelinus		Х	Х		х	3
CL	ASS SUB-TOTAL	6	7	6	6	9	
AMPHIBIA							
Striped Marsh Frog	Limnodynastes peronii	х	Х	Х	х	х	5
Common Eastern Froglet	Crinia signifera	Х	Х	Х	х	х	5
Leaf-green Tree Frog	Litoria phyllochroa	х	х	х	Х	х	5

COMMON NAME	NAME		KITTYS CREEK	TERRYS CREEK NORTH	TERRYS CREEK SOUTH	BUFFALO TRIBS	FIELD OF MARS	# CORRIDORS WITH RECORDS
Perons Tree Frog	Litoria peronii		X	X	X	X	X	5
	ASS SUB-TOTAL		4	4	4	4	4	
MAMMALS								
Common Brushtail Possum	Trichosurus vulpecula		Х	Х	Х	Х	Х	5
Common Ringtail Possum	Pseudocheirus peregrinus		х	X	х	х	Х	5
Grey-headed Flying-fox	Pteropus poliocephalus	FED-V	х	х	х	х	х	5
Long-nosed Bandicoot	Perameles nasuta			x	x		х	3
Short-beaked echidna	Tachyglossus aculeatus			X	X		х	3
Sugar Glider	Petaurus breviceps				х		х	2
Swamp Wallaby	Wallabia bicolor		х	х	Х	х	х	5
White-striped Free-tailed Bat	Austronomus australis		х	x	x	x	x	5
Gould's Wattled Bat	Chalinolobus gouldii		х	х		х	х	4
Chocolate Wattled Bat	Chalinolobus morio		x			x	х	3
Eastern Bentwing-bat Ride's Free-tailed Bat	Miniopterus orianae oceanensis Mormopterus ridei	NSW-V	x x	x x	X	x x	x	4 5
Large-footed Myotis	Myotis macropus	NSW-V	X				x	2
a Long-eared Bat	Nyctophilus sp	14344-4	X	х	x	X	X	5
Yellow-bellied Sheath-tailed Bat	Saccolaimus flaviventris	NSW-V	х	х		x*	x	3
Large Forest Bat	Vespadelus darlingtoni		х					1
CLASS SUB-TOTAL		,	13	12	10	10	15	0
INTRODUCED MAMMALS								0
Black Rat	Rattus rattus		х	х	х	Х	х	5

COMMON NAME	NAME		KITTYS CREEK	TERRYS CREEK NORTH	TERRYS CREEK SOUTH	BUFFALO TRIBS	FIELD OF MARS	# CORRIDORS WITH RECORDS
Cat (sighted/cams)	Felis catus		x		х		х	3
Dog (spotlighting)	Canis lupus familiaris		x	Х	х			3
House Mouse	Mus musculus			Х	х			2
Rabbit	Oryctolagus cuniculus			Х	x	х		3
Red Fox	Vulpes vulpes		х	Х	х	Х		4
CI	LASS SUB-TOTAL		4	5	6	3	2	
C	CORRIDOR TOTAL			69	74	70	92	110
						*possible		

#### INTRODUCED

Records from ebird and the Bionet (the NSW Wildlife Atlas) were sourced for the same survey period. The only additional species to the above list was observed in the Terrys Creek corridor in October 2017 by Jenny Stiles – the Shining Bronze-Cuckoo (*Chrysococcyx lucidus*).

# 2 APPENDIX B FAUNA RECORDS 2006, 2007, 2016 & 2017 BY CORRIDOR

						S CREEK		S CREEK			BUFFA	LO CREEK			
			KITTY:	S CREEK	NO	RTH	SOL	UTH	TERRYS	CREEK ALL	TF	RIBS	1	IELD OF MAI	₹S
COMMON NAME	NAME	STATUS	2007	2017	2007	2017	2007	2017	2007	2017	2007	20	17 2006	2016	2017
	AVES														
Australasian Darter	Anhinga novaehollandiae			-		-		-			Х	-	X		-
Australian Brush-turkey	Alectura lathami			х		х		х		Х		х		X	х
Australian Hobby	Falco longipennis		Х												
Australian King-Parrot	Alisterus scapularis			х		-	Χ	х	Х	х		х		Х	х
Australian Magpie	Cracticus tibicen		Х	х	Х	х	Х	х	х	х	Х	х	X	Х	х
Australian Owlet-nightjar	Aegotheles cristatus				Х				х				X		х
Australian Pelican	Pelecanus conspicillatus		Х												
Australian Raven	Corvus coronoides			Х		х		х		х	Х	х	X	X	х
Australian White Ibis	Threskiornis molucca		Х	Х	Х	-	Х	-	х		Х	х	X	X	-
Australian Wood Duck	Chenonetta jubata			х		-		-				-		X	х
Black-faced Cuckoo-shrike	Coracina novaehollandiae		Х	-		х		х		х		х	Х	X	х
Black-faced Monarch	Monarcha melanopsis	Bonn	Х	-	Х	-	Х	-	х			-		X	х
Brown Cuckoo-Dove	Macropygia amboinensis			-		-		-			Х	-			-
Brown Gerygone	Gerygone mouki			х	Х	х		х	х	х		х		X	х
Brown Goshawk	Accipiter fasciatus			х		-		-				х		X	х
Brown Thornbill	Acanthiza pusilla		Х	-	Х	x	Χ	x	х	х		х		X	х
Channel-billed Cuckoo	Scythrops novaehollandiae		Х	х		-	Х	х	х	х		х	Х	X	Х
Chestnut Teal	Anas castanea			-		-		-			Х	-	X	X	х
Collared Sparrowhawk	Accipiter cirrocephalus				Х		Х		х						
Common Myna	Sturnus tristis			х	Х	х	Х	-	х	х		х	X		-
Common starling	Sturnus vulgaris			-	Х	-	Χ	-	х			-	X		-
Crested Pigeon	Ocyphaps lophotes		Х	х	Х	-	Х	х	х	х	Х	х		Х	х
Crested Shrike-tit	Falcunculus frontatus frontatus						Х		х						
Crimson Rosella	Platycercus elegans		Х	х	Х	x	Х	x	х	х	Х	-		X	х
Dollar Bird	Eurystomus orientalis			-		х		х		х		-			-
Dusky Moorhen	Gallinula tenebrosa			-		-		-			Х	-		Х	-
Dusky Woodswallow	Artamus cyanopterus										Х				
Eastern Koel	Eudynamys orientalis		Х	х	Х	х	Х	х	х	х	Х	х		Х	х
Eastern Rosella	Platycercus eximius		Х	х		х		-		х	Х	х			х
Eastern Spinebill	Acanthorhynchus tenuirostris		Х	-	Х	х	Х	х	х	х	Х	х	Х	Х	х
Eastern Whipbird	Psophodes olivaceus			х	Х	х	Х	х	х	х		х			х
Eastern Yellow Robin	Eopsaltria australis			х		х	Х	х	х	х	Х	х	Х	Х	х
Fan-tailed Cuckoo	Cacomantis flabelliformis		Х	-	Х	-	Х	-	х			-	Х	Х	-
Rock Dove	Columba livia				Х				Х						

			KITTY	S CREEK		S CREEK PRTH		S CREEK UTH	TERRYS	CREEK ALL	BUFFA	LO CRI RIBS	EEK	F	IELD OF MA	ARS
COMMON NAME	NAME	STATUS	2007	2017	2007	2017	2007	2017	2007	2017	2007		2017	2006	2016	
Galah	Eolophus roseicapillus		Х	-	Х	-	Х	-	х			-				х
Golden Whistler	Pachycephala pectoralis			-		х		х		х	Х	х			Х	х
Golden-headed Cisticola	Cisticola exilis				Х				х							
Great Egret	Ardea alba	Jamba, Camba	Х													
Grey Butcherbird	Cracticus torquatus		Х	-	Х	-	Х	-	х		Х	х	Х		Х	х
Grey Fantail	Rhipidura albiscapa		Х	-		х	Х	х	х	х	Х	х	Х		Х	х
Grey Goshawk	Accipiter novaehollandiae			-		х		-		Х		-				-
Grey Shrike-thrush	Colluricincla harmonica			-	Х	-	Х	-	х		Х	-				
Horsfield's bronze- cuckoo	Chalcites basalis						Х		х							
House Sparrow	Passer domesticus			-	Х	-		-	х			-				-
Intermediate egret	Ardea intermedia												Х			
Jacky winter	Microeca fascinans		Х		Х		Х		х		Х		Х			
Laughing Kookaburra	Dacelo novaeguineae		Х	Х	Х	Х	Х	х	х	х	Х	х	Х		Х	х
Leaden Flycatcher	Myiagra rubecula			-		-		х		Х					Х	Х
Lewins Honeyeater	Meliphaga lewinii			-	Х	х	Х	х	х	х						х
Little Black Cormorant	Phalacrocorax sulcirostris			-		-		-				-	Х			-
Little Corella	Cacatua sanguinea		Х	х		-		х		Х		-			Х	Х
Little Pied Cormorant	Microcarbo melanoleucos		Х	-		-		-				-	Х			х
Little Wattlebird	Anthochaera chrysoptera			-		-	Х	х	х	Х		-			Х	Х
Long-billed Corella	Cacatua tenuirostris		Х													
Magpie-lark	Grallina cyanoleuca		Х	х	Х	-	Х	х	х	Х	Х	х	Х		Х	х
Masked Lapwing	Vanellus miles			х	Х	-	Х	-	х		Х	х				Х
Mistletoebird	Dicaeum hirundinaceum			-		-		-				-				-
Musk Lorikeet	Glossopsitta concinna			-		-		-				х			Х	х
Nankeen night-heron	Nycticorax caledonicus												Х			
New Holland Honeyeater	Phylidonyris novaehollandiae		Х	-	Х	-	Х	-	х		Х	-	Х			х
Noisy Friarbird	Philemon corniculatus			-		-	Х	-	х			х	Х			Х
Noisy Miner	Manorina melanocephala		Х	х	Х	х	Х	х	х	Х	Х	х	Х		Х	Х
Olive-backed Oriole	Oriolus sagittatus		Х	-		-	Х	х	х	х		-			Х	-
Pacific baza	Aviceda subcristata														Х	
Pacific Black Duck	Anas superciliosa			х		х		х		х		х	Х		Х	х
Pied Cormorant	Phalacrocorax varius		Х													
Pied Currawong	Strepera graculina		Х	х	Х	х	Х	х	х	х	Х	х	Х		Х	х
Powerful Owl	Ninox strenua	NSW-V		x	X	x	X	х	x	x		-	X		Х	x
Rainbow Lorikeet	Trichoglossus haematodus		X	x	X	x	X	х	x	x	Х	х	Х		Х	X
Red Wattlebird	Anthochaera carunculata		X	X	X	x	X	x	x	X	X	x	X		Х	X
Red-browed Finch	Neochmia temporalis			_	X	X		x	x	X	Х	x	X		Х	X
Red-whiskered Bulbul	Pycnonotus jocosus				X	x	Х	X	x	X		x	X		X	X

			KITTY:	S CREEK		S CREEK RTH	TERRYS SOL		TERRYS	CREEK ALL	BUFFAI	LO CR	EEK	FIE	LD OF MAI	RS
COMMON NAME	NAME	STATUS	2007	2017	2007	2017	2007	2017	2007	2017	2007		2017	2006	2016	2017
Rufous Fantail	Rhipidura rufifrons	Bonn	Х	х	Х	-		-	х			-			X	-
Rufous Whistler	Pachycephala rufiventris		Х	-		-	Х	х	х	х		-	Х			-
Sacred Kingfisher	Todiramphus sanctus		Х	-	Х	х	Х	х	х	х	Х	х	Х		X	х
Satin Bowerbird	Ptilonorhynchus violaceus			х		-		х		х		х			X	х
Scarlet Honeyeater	Myzomela sanguinolenta			-	Х	х	Х	х	х	х	Х	х			X	х
Silver Gull	Chroicocephalus novaehollandiae		Х		Х		Х		х							
Silvereye	Zosterops lateralis westernensis/lateralis lateralis		Х	-		х	х	х	х	х	Х	-			x	х
Southern Boobook	Ninox novaehollandiae boobook			-	Х	-	Х	-	х			-	Х		X	-
Spotted Pardalote	Pardalotus punctatus		Х	х	Х	х	Х	х	х	х	Х	х			X	х
Spotted Turtle-Dove	Streptopelia chinensis			х	Х	-	X	х	х	х		х	Х			х
Striated Pardalote	Pardalotus striatus			-		-	Х	-	х			-				-
Striated thornbill	Acanthiza lineata										Х				Х	
Sulphur-crested Cockatoo	Cacatua galerita		Х	х	Х	х	Х	х	х	х	Х	х	Х		Х	х
Superb Fairy-wren	Malurus cyaneus		Х	х	Х	х	Х	х	х	х	Х	х	Х		Х	х
Superb Lyrebird	Menura novaehollandiae			-		х		х		х						-
Tawny Frogmouth	Podargus strigoides		Х	х	Х	-	Х	-	х		Х	х			Х	х
Topknot pigeon	Lopholaimus antarcticus														X	
Variegated Fairy-wren	Malurus lamberti			-	Х	х	Х	х	х	х		х			X	х
Welcome Swallow	Hirundo neoxena		Х	х	Х	-	Х	-	х		Х	х	Х		Х	х
White-browed Scrubwren	Sericornis frontalis			х		х		х		х	Х	х	Х		X	х
White-cheeked Honeyeater	Phylidonyris niger			-	Х	-		х	х	х		-			X	х
White-faced Heron	Egretta novaehollandiae			-		-		-			Х	х	Х			х
White-headed Pigeon	Columba leucomela			-		х		-		х						-
White-naped honeyeater	Melithreptus lunatus														X	
White-plumed Honeyeater	Lichenostomus penicillatus		Χ	-	Х	-	Х	-	х			-	Х			-
White-throated Tree-creeper	Cormobates leucophaea		Х	-		х		х		Х					X	х
White-throated Needletail	Hirundapus caudacutus	Jamba, Camba, Rokamba	X				X		x		X					
White-winged Triller	Lalage sueurii			-		-		-				-				х
Willie Wagtail	Rhipidura leucophrys		Х	х	Х	-	Х	-	х		Х	х	Х		X	х
Yellow Thornbill	Acanthiza nana		Х	-		х	Х	х	х	х		х			X	х
Yellow-faced Honeyeater	Lichenostomus chrysops chrysops		Х	-		х		х		х		х			X	х
Yellow-tailed Black Cockatoo	Calyptorhynchus funereus			-		х		-		х	Х				X	х
	CLASS SUB-TOTALS		47	36	49	41	55	48	63	53	42		47	43	61	63
	REPTILES															
Dark-flecked Garden Sunskink	Lampropholis delicata		Х	х	х	х	х		х	х	х	х	х		x	х
Bar-sided Skink	Eulamprus tenuis-Concinna tenuis						х		х							х
Black-bellied Marsh Snake	Hemiaspis signata		х				х		х		х		х			

			KITTY:	S CREEK	TERRYS	CREEK RTH	TERRYS SOL		TERRYS	CREEK ALL		O CREEK		FI	ELD OF MA	.RS
COMMON NAME	NAME	STATUS	2007	2017	2007	2017	2007	2017	2007	2017	2007	20:	17	2006	2016	2017
Broad-tailed gecko	Phyllurus platurus		Х	Х	х	х	Х	х	х	х		х	х		Х	х
Copper-tailed skink	Ctenotus taeniolatus				х		Х		Х							
Eastern Blue-tongue Lizard	Tiliqua scincoides			Х												
Eastern Long-necked Turtle	Chelodina longicollis							х		х					Х	
Eastern Water Dragon	Intellagama lesueurii		Х	Х	х	х	Х	х	х	х	х	х	х		Х	х
Eastern Water-skink	Eulamprus quoyii		Х	Х	х	х	Х	х	Х	х	х	х	х		Х	х
Elegant Snake-eyed Skink	Cryptoblepharus pulcher		Х			х	Х	х	х	Х			х		Х	Х
Golden-crowned Snake	Cacophis squammulosus												х			
Pale-flecked Garden Sunskink	Lampropholis guichenoti		Х	Х	х	х	Х	х	Х	х	х	х	х		Х	х
Red-bellied Black Snake	Pseudechis porphyriacus					х	Х		х	х		х	х		Х	
Three-toed Skink	Saiphos equalis														Х	х
Weasel Skink	Saproscincus mustelinus					х	Х	х	х	х			х		Х	х
	CLASS SUB-TOTALS		7	6	6	8	11	7	11	9	5	6		10	10	9
	AMPHIBIA															
Striped Marsh Frog	Limnodynastes peronii		х	Х	х	х	Х	х	х	х	х	х	х		Х	х
Eastern Banjo Frog	Limnodynastes dumerilli						Х		х							
Common Eastern Froglet	Crinia signifera		Х	Х	х	х	Х	х	х	х	х	х	х		Х	х
Leaf-green Tree Frog	Litoria phyllochroa		х	Х		х	Х	х	х	х	х	х	х		Х	х
Perons Tree Frog	Litoria peronii			Х	х	х	Х	х	х	х		х	х		Х	х
	CLASS SUB-TOTALS		3	4	3	4	5	4	5	4	3	4		4	4	4
MAMMALS																
Common Brushtail Possum	Trichosurus vulpecula		Х	Х	х	х	Х	х	х	х	х	х	х		Х	х
Common Ringtail Possum	Pseudocheirus peregrinus		Х	Х	х	х	Х	х	х	х	х	х	х		Х	х
Grey-headed Flying-fox	Pteropus poliocephalus		Х	Х	х	х	Х	х	х	Х	х	х	х		Х	Х
Long-nosed Bandicoot	Perameles nasuta					х		х		х					Х	х
Short-beaked echidna	Tachyglossus aculeatus					Х		Х		х			х			х
Sugar Glider	Petaurus breviceps				х		х	х	Х	х			х			х
Swamp Wallaby	Wallabia bicolor			Х		х		х		х		х			Х	х
White-striped Free-tailed Bat	Austronomus australis			Х	х	х	х	х	Х	х		х	х		Х	х
Gould's Wattled Bat	Chalinolobus gouldii		Х	Х	х	х	Х		х	х		х	х		Х	Х
Chocolate Wattled Bat	Chalinolobus morio			Х								х	х		Х	х
Eastern Bentwing-bat	Miniopterus orianae oceanensis	NSW-V		Х		х				Х		х				Х
East-coast Free-tailed Bat	Mormopterus norfolkensis	NSW-V													Х	
Ride's Free-tailed Bat	Mormopterus ridei			х		х		х		х		х				х
Large-footed Myotis	Myotis macropus	NSW-V		х									х			х
a Long-eared Bat	Nyctophilus sp			х		х		х		х		х				х
Yellow-bellied Sheath-tailed Bat	Saccolaimus flaviventris	NSW-V		х		х				х		x*				х
Large Forest Bat	Vespadelus darlingtoni			х												
Southern Forest bat	Vespadelus regulus														Х	
a Forest Bat	Vespadelus sp												х			
Little Forest Bat	Vespadelus vulturnus				х				х						Х	

			KITTYS CREEK		TERRYS CREEK NORTH				TERRYS CREEK ALL			O CREEK	FIELD OF MARS		
COMMON NAME	NAME	STATUS	2007	2017	2007	2017	2007	2017	2007	2017	2007	2017	2006	2016	2017
CLASS SUB-TOTALS			4	13	7	12	6	10	7	13	3	10	10	11	15
INTRODUCED MAMMALS															
Black Rat	Rattus rattus		Х	Х	х	х	Х	х	х	Х	Х	Х	Х	х	Х
Cat (sighted/cams)	Felis catus		Х	х	х		Х	Х	х	х	Х		Х	х	х
Dog (spotlighting/CAMS)	Canis lupus familiaris		х	х	х	х	Х	х	х	х	х				
House Mouse	Mus musculus				х	х	X	х	х	х	Х		Х		
Rabbit	Oryctolagus cuniculus					х	Х	х	х	х	х	Х	Х	х	
Red Fox	Vulpes vulpes			Х	х	х		х	х	х		Х	Х	х	
	CLASS SUB-TOTALS			4	5	5	5	6	6	6	5	3	5	4	2
	CORRIDOR SUB-TOTALS			63	70	70	82	75	92	85	58	70	72	90	93

INTRODUCED

\*possible

TOTAL SPECIES 149

### 3 APPENDIX 3: FLORA SPECIES LISTS

### 3.1 Terrys Creek flora observations, 2007 and 2017

### 3.1.1 Native flora

	FORRESTER / FORSYTH	PEMBROKE	SOMERSET/ LUCKNOW	IVANHOE	SOMERSET/ LUCKNOW	PEMBROKE	FORSYTH	FORRESTER	IVANHOE RESERVE	JIM WALSH	YARRAMAR
	2007	2007	2007	2007	2017	2017	2017	2017	May-17	May-17	
Acacia binervia		У				У					
Acacia brownei					У	У	У				
Acacia decurrens								У	У		
Acacia echinula						У	У				
Acacia fimbriata					У	У	У	У			
Acacia floribunda	у		У	У							
Acacia implexa		У									
Acacia linifolia		У	У		У	У		У			
Acacia longifolia	у	У	у	У	У	У	У	У	У		
Acacia melanoxylon											
Acacia parramattensis		У	У	У	У				У		
Acacia suaveolens		У	У		У	У	У				
Acacia terminalis		У	У		У	У	У				
Acacia ulicifolia		У	У		У	У					
Acianthus fornicatus		У									
Acmena smithii					У			У		У	
Acrotriche divaricata		У			У	У	У				
Actinotus helianthi			У		У						
Actinotus minor		У	У		У	У					
Adiantum aethiopicum		у	У		у	У	у		У		

	FORRESTER / FORSYTH	PEMBROKE	SOMERSET/ LUCKNOW	IVANHOE	SOMERSET/ LUCKNOW	PEMBROKE	FORSYTH	FORRESTER	IVANHOE RESERVE	JIM WALSH	YARRAMAR
	2007	2007	2007	2007	2017	2017	2017	2017	May-17	May-17	
Adiantum hispidulum			У		У	У	У	у	У		
Alectryon subcinereus											
Allocasuarina littoralis	у	у	у		У	У	У		У		
Allocasuarina torulosa						У					
Alocasia brisbanensis	у										
Alternanthera denticulata											
Amperea xiphoclada var papillata			У								
Aneilema acuminatum											
Angophora bakeri		у			У	У		У			
Angophora costata	у	у	У	У	у	у	У	У	У		
Angophora floribunda											
Angophora hispida			У	У	У	У			У		
Angophora subvelutina									У		
Anisopogon avenaceus		у	у	у	У	у					
Aotus ericoides			У		у						
Aphanopetalum resinosum											
Aristida ramosa var ramosa		У									
Aristida vagans		у				у					
Aristida warburgii											
Arthropodium milleflorum											
Asplenium australasicum	У	У	У		У	У	У				
Asplenium flabellifolium						У		_			_

	FORRESTER / FORSYTH	PEMBROKE	SOMERSET/ LUCKNOW	IVANHOE	SOMERSET/ LUCKNOW	PEMBROKE	FORSYTH	FORRESTER	IVANHOE RESERVE	JIM WALSH	YARRAMAR
	2007	2007	2007	2007	2017	2017	2017	2017	May-17	May-17	
Astrotricha floccosa											
Astrotricha longifolia		У	у		у	у					
Rytidosperma [=Austrodanthonia] fulva						У					
Rytidosperma [=Austrodanthonia] pilosa											
Rytidosperma [=Austrodanthonia] racemosa											
Austrostipa pubescens		у	У		у	у					
Austrostipa ramossissima	У										
Austrostipa rudis ssp nervosa											
Austrostipa verticillata						У		У			
Avicennia marina var australasica											
Backhousia myrtifolia										У	
Banksia ericifolia var ericifolia			У	У	У				У		
Banksia integrifolia				У					У		
Banksia marginata			У		У					У	
Banksia oblongifolia		У	У		У						
Banksia serrata		У	У		У	У	У			У	
Banksia spinulosa var spinulosa		У	У		У	У				У	

	FORRESTER	PEMBROKE	SOMERSET/	IVANHOE	SOMERSET/	PEMBROKE	FORSYTH	FORRESTER	IVANHOE	JIM	YARRAMAR
	/ FORSYTH		LUCKNOW	2007	LUCKNOW	2047	2047	2017	RESERVE	WALSH	
	2007	2007	2007	2007	2017	2017	2017	2017	May-17	May-17	
Bauera rubioides		У	У		У						
Billardiera scandens		У	У		У	У	У				
Blechnum ambiguum					У				У		
Boronia ledifolia			У		У						
Boronia pinnata			У		у	У					
Bossiaea heterophylla			У		У						
Bossiaea obcordata		у	У		У	У					
Bossiaea scolopendra						У					
Bothriochloa macra											
Brachychiton acerifolius										У	
Brachychiton populneus											
ssp populneus											
Breynia oblongifolia	У	У	У		У	У	У	У	У		
Bursaria spinosa		У	У			У					
Caladenia catenata		у									
Callicoma serratifolia	У	у	у		У	у	У	У			
Callistemon citrinus		у	у	У		У				У	
Callistemon salignus	У	у	у								
Calochilus campestris		у				У					
Calochlaena dubia	У	у	У	У	У	У	У	У	У		
Calystegia marginata								У			
Carex inversa							У		У	У	
Cassine australis var											
australis											
Cassinia aculeata					У	У	У				
Cassinia longifolia									У		
Cassytha glabella			У		У						

	FORRESTER / FORSYTH	PEMBROKE	SOMERSET/ LUCKNOW	IVANHOE	SOMERSET/ LUCKNOW	PEMBROKE	FORSYTH	FORRESTER	IVANHOE RESERVE	JIM WALSH	YARRAMAR
	2007	2007	2007	2007	2017	2017	2017	2017	May-17	May-17	
Cassytha pubescens		у			У	у	у				
Casuarina glauca											
Caustis flexuosa			У		у	У					
Cayratia clematidea	У				у	У		у	У		
Centella asiatica	У	у	у		у	у	У		У		
Ceratopetalum apetalum	У	У	У		У	У	У			У	
Ceratopetalum gummiferum		У	у		у	У	У		У		У
Cheilanthes sieberi					У	У					
Chloris truncata						У					
Chloris ventricosa						У					
Christella dentata		у	У						У		
Cissus antarctica			У		У					У	
Cissus hypoglauca			у		у				У		
Citriobatus pauciflorus											
Clematis aristata			у								
Clematis glycinoides	У				у	У	У				
Clerodendrum tomentosum									У		
Comesperma ericineium			У								
Commelina cyanea		У			У	У	У	У	У		
Convolvulus erubescens											
Coronidium scorpioides					у	у					
Corymbia gummifera			У			У	У				
Cryptocarya glaucescens											
Cryptocarya microneura											

	FORRESTER / FORSYTH	PEMBROKE	SOMERSET/ LUCKNOW	IVANHOE	SOMERSET/ LUCKNOW	PEMBROKE	FORSYTH	FORRESTER	IVANHOE RESERVE	JIM WALSH	YARRAMAR
	2007	2007	2007	2007	2017	2017	2017	2017	May-17	May-17	
Cryptostylis erecta		у	У		у						
Cryptostylis subulata		у	У								
Cyathea australis		у	У		у	у	у	у	у	У	
Cymbopogon refractus		у	У			У					
Cyperus gracilis											
Cyperus imbecillis			У								
Cyperus polystachyos		у									
Cyperus tetraphyllus											
Cyperus usitatus							У				
Dampiera stricta					у	У	У				
Desmodium								у			
brachypodum											
Desmodium						У					
rhytidophyllum											
Deyeuxia quadriseta											
Dianella caerulea	У	у	У	У	У	У	У	У	У		
Dianella prunina			У		у	У			У	У	
Dianella revoluta		у			у	У			У	У	
Dichelachne crinita		у									
Dichelachne micrantha						У	у				
Dichelachne rara			У								
Dichondra repens	У	У	У	у	У	У	У	У	У	У	
Digitaria parviflora	У		У								
Dillwynia floribunda						У					
Dillwynia retorta		У	У		У	У					
Dodonaea triquetra		у	У	у	у	У			у		
Doodia aspera	У		У						У		

	FORRESTER	PEMBROKE	SOMERSET/	IVANHOE	SOMERSET/	PEMBROKE	FORSYTH	FORRESTER	IVANHOE	JIM	YARRAMAR
	/ FORSYTH 2007	2007	LUCKNOW 2007	2007	LUCKNOW 2017	2017	2017	2017	RESERVE May-17	WALSH May-17	
- 1	2007			2007		2017	2017	2017	_	iviay-17	
Doodia caudata var		У	У		У				У		
caudata Doryanthes excelsior										.,	
· ·										У	
Drosera peltata											
Echinopogon caespitosus		У	У			У	У	У			
Echinopogon ovatus									У		
Einadia hastata	У										
Elaeocarpus reticulatus		У	У	У	У	У	У		У	У	
Entolasia marginata	У	У	У		У	У	У	У	У		
Entolasia stricta	у	У	у	У	у	У	У		У		
Epacris longifolia					У						
Epacris microphylla			у		У						
Epacris pulchella		У	У		У	У	У				
Eragrostis brownii		У	у		у						
Eragrostis lephostachya					У	У	У				
Eucalyptus acmenoides						У					
Eucalyptus haemastoma		У	У	У	У	У	У		У		
Eucalyptus paniculata											
Eucalyptus pilularis	У	У	у	У	У	У		У	У	У	
Eucalyptus piperita		У	У	У	у	У	У		У		
Eucalyptus punctata											
Eucalyptus racemosa			у	У		у			у		
Eucalyptus resinifera ssp resinifera					У	У	У			У	
Eucalyptus saligna	У			У	у	У	У	У	у	у	У
Eucalyptus sieberi						У					
Eucalyptus sparsifolia							у				

	FORRESTER	PEMBROKE	SOMERSET/	IVANHOE	SOMERSET/	PEMBROKE	FORSYTH	FORRESTER	IVANHOE	JIM	YARRAMAR
	/ FORSYTH	2007	LUCKNOW	2007	LUCKNOW 2017	2017	2017	2017	RESERVE	WALSH	
	2007	2007	2007	2007	2017	2017	2017	2017	May-17	May-17	
Euchiton involucratus									У		
Euchiton japonicus					У						
Eupomatia laurina											
Eustrephus latifolius	У	у	У		у	у	У	У			
Exocarpos cupressiformis			У		У						
Ficus coronata								У			
Ficus rubiginosa											
Fimbristylis dichotoma											
Gahnia clarkei		у	У	У	у	У	У				
Gahnia erythrocarpa		у	У		у				у		
Gahnia melanocarpa											
Gahnia sieberiana		у	У	У	У				У		
Geitonoplesium cymosum		У	У			У					
Geranium homeanum	у	У				у	У	У	У		У
Geranium solanderi						у		У			
Gleichenia dicarpa			У				У				
Glochidion ferdinandi		У	У	У	У	У		У			
Glycine clandestina						у			У		
Glycine microphylla	У	у	У		У	У			У		
Glycine tabacina						У					
Gonocarpus teucrioides			у		У						
Goodenia hederacea					У						
Goodenia ovata						У					
Grevillea buxifolia		у	У	У	У	у	У		у		
Grevillea linearifolia		у	У		у	у			У		

	FORRESTER	PEMBROKE	SOMERSET/	IVANHOE	SOMERSET/	PEMBROKE	FORSYTH	FORRESTER	IVANHOE	JIM	YARRAMAR
	/ FORSYTH	2007	LUCKNOW 2007	2007	LUCKNOW 2017	2017	2017	2017	RESERVE May-17	WALSH May-17	
	2007	2007		2007	2017	2017	2017	2017	iviay-17	iviay-17	
Grevillea mucronulata			У								
Grevillea sericea		У	У	У	У	У					
Grevillea speciosa			У								
Guioa semiglauca											
Hakea dactyloides			у		у						
Hakea salicifolia ssp salicifolia	У	У	У	У	У	У	У	У	У		
Hakea sericea	У	у	у	у	у	У	У		у		
Hardenbergia violacea	У	у	у			У		У		У	
Hibbertia aspera		У	У		у	У					
Hibbertia bracteata			у		у						
Hibbertia scandens										У	
Histiopteris incisa					у	У	У	У			
Homolanthus	У	у	У		у	У	У	У	У	У	
populifolius											
Hovea longifolia		у									
Hydrocotyle		у	У			У			у		
sibthorpioides											
[=peduncularis]											
Hymenophyllum			У		У		У				
cupressiforme											
Hypolepis muelleri	У	У	У		У	У	У	У			
Imperata cylindrica var		у	у		у	У					
major											
Indigofera australis											
Isolepis inundata											
Isopogon anemonifolius		У	У		у	У					

	FORRESTER	PEMBROKE	SOMERSET/	IVANHOE	SOMERSET/	PEMBROKE	FORSYTH	FORRESTER	IVANHOE	JIM	YARRAMAR
	/ FORSYTH	2007	LUCKNOW 2007	2007	LUCKNOW 2017	2017	2017	2017	RESERVE May-17	WALSH May-17	
	2007	2007		2007	2017	2017	2017	2017	ividy-17	IVIAY-17	
Isopogon anethifolius			У								
Juncus continuus		У									
Juncus usitatus		у	У			У		У	У	У	
Kennedia rubicunda	У	у	У	У							
Kunzea ambigua	у	у	У	у	у	у					
Lachnagrostis filiformis											
Lambertia formosa		у	У		у	У			У		
Lasiopetalum ferrugineum var. ferrugineum		У	У		У	У					
Lasiopetalum parviflorum		У				У					
Lepidosperma filiforme			У		у	У					
Lepidosperma gunni		у	у		у	У					
Lepidosperma laterale	у	у	У		у	У	У				
Leptocarpus tenax											
Leptomeria acida		у			у						
Leptospermum parvifolium			У		У				У		
Leptospermum polygalifolium ssp polygalifolium		У	У		У	У			У		
Leptospermum trinervium			У		У	У	У				
Lepyrodia muelleri			У								
Lepyrodia scariosa			У		у	у					
Leucopogon ericoides		У	У		У	У					
Leucopogon juniperinus		У	У		у	У					

	FORRESTER	PEMBROKE	SOMERSET/	IVANHOE	SOMERSET/ LUCKNOW	PEMBROKE	FORSYTH	FORRESTER	IVANHOE RESERVE	JIM WALSH	YARRAMAR
	/ FORSYTH	2007	LUCKNOW 2007	2007	2017	2017	2017	2017	May-17	May-17	
	2007			2007	2017	2017	2017	2017	IVIAY-17	IVIAY-17	
Leucopogon lanceolatus		У	У								
Leucopogon		У	У		У	У	У				
microphyllus var											
microphyllus											
Lindsaea linearis		У	У	У	У	У					
Lindsaea microphylla		У	У		У						
Lissanthe strigosa ssp					У	У			У		
strigosa											
Livistona australis	У	у					У	У	у		
Logania albiflora			У								
Lomandra cylindrica		У	У		У	У					
Lomandra filiformis ssp.			у		У						
correacea											
Lomandra filiformis ssp.					У	У				У	
filiformis											
Lomandra gracilis		у	У		У	У					
Lomandra longifolia	у	у	у	у	у	у	у	у	У	У	
Lomandra micrantha ssp		У	У		У	У					
tuberculata											
Lomandra obliqua		у	у		У	У	У				
Lomatia silaifolia		у	У		У	у			У		
Ludwigia peploides ssp								У			
montevidensis											
Marsdenia suaveolens		У						У			
Maytenis silvestris											
Melaleuca deanei			У								
Melaleuca lineariifolia		у				у	У		У	У	
Melaleuca nodosa										У	

	FORRESTER	PEMBROKE	SOMERSET/	IVANHOE	SOMERSET/	PEMBROKE	FORSYTH	FORRESTER	IVANHOE	JIM	YARRAMAR
	/ FORSYTH	2007	LUCKNOW 2007	2007	LUCKNOW 2017	2017	2017	2017	RESERVE	WALSH May-17	
	2007	2007	2007	2007	2017	2017	2017	2017	May-17		
Melaleuca					У					У	
quinquenervia											
Melaleuca stypheloides									У		
Melaleuca thymifolia			У		У						
Melia azedarach						у	У		У		
Melicope micrococca											
Micrantheum ericoides		У	У		У	у					
Microlaena stipoides	У	у	У	У	У	У	У	У	У		
var. stipoides											
Mirbelia rubiifolia					У						
Gynochthodes	У	У	У		У	У	у		у		
[=Morinda] jasminoides											
Muehlenbeckia											
gracillima											
Notelaea longifolia			У			У		У			
Olearia microphylla		У									
Opercularia aspera			у								
Oplismenus aemulus	У	У	У	У	У	У	У	У	У		
Oplismenus imbecillis	У	У	У	У	У	у	У		У		У
Oxalis perennens		У	У		У	У					
Ozothamnus	у	у	у	У	у	у	у				
diosmifolius											
Pandorea pandorana		у				у	у				
Panicum simile		У	У								
Parsonsia straminea			У								
Parsonsia straminea var		у									
straminea											
Paspalidium distans		У	У			у					

	FORRESTER	PEMBROKE	SOMERSET/	IVANHOE	SOMERSET/	PEMBROKE	FORSYTH	FORRESTER	IVANHOE	JIM	YARRAMAR
	/ FORSYTH		LUCKNOW		LUCKNOW				RESERVE	WALSH	
	2007	2007	2007	2007	2017	2017	2017	2017	May-17	May-17	
Paspalum distichum									У		
Passiflora herbertiana											
ssp herbertiana											
Patersonia glabrata		У	У		у	У					
Patersonia longifolia		У									
Patersonia sericea					у						
Pellaea falcata var		У	У		у						
falcata											
Persicaria hydropiper											
Persicaria lapathifolia			У		у		У	У		У	
Persoonia lanceolata			У		у						
Persoonia levis			У		у	У					
Persoonia linearis											
Persoonia pinifolia		У	У	У	У	У	У				
Petrophile pulchella					у		У				
Phebalium			У								
squamulosum ssp											
squamulosum											
Phragmites australis											
Phyllanthus gunnii								У			
Phyllanthus hirtellus		У	У		у	у			У		
Phyllota phylicoides			у		у						
Pimelea linifolia		У	У								
Pittosporum revolutum	У		У		у						
Pittosporum undulatum	У	У	У	У	у	У	У	У	У	У	У
Plantago debilis											
Platycerium bifurcatum					у	у	у				

	FORRESTER / FORSYTH	PEMBROKE	SOMERSET/ LUCKNOW	IVANHOE	SOMERSET/ LUCKNOW	PEMBROKE	FORSYTH	FORRESTER	IVANHOE RESERVE	JIM WALSH	YARRAMAR
	2007	2007	2007	2007	2017	2017	2017	2017	May-17	May-17	
Platylobium formosum		у	У			у					
ssp formosum		'	,			,					
Platysace lanceolata						У					
Platysace linearifolia			У		У	У					
Plectranthus parviflorus	У							У			
Poa affinis		У	У			У					
Podocarpus elatus					У						
Podocarpus spinulosus	У	У	У		У						
Polymeria calycina											
Polyscias sambucifolia Short leaflets	У	У	У	У	У	У			У		
Polyscias sambucifolia Long leaflets					У	У		У	У		
Pomaderris elliptica											
Pomax umbellata		У	У			У					
Poranthera microphylla	У										
Prasophyllum brevilabre											
Prasophyllum sp											
Pratia purpurascens	У	У	У		у	У	У		У		
Pseuderanthemum variabile		У	У		У	У		У			
Psilotum nudum		У									
Psychotria ioniceroides											
Pteridium esculentum	У	У	У	У	У	у	У	У			
Pteris tremula					У	У					
Pterostylis acuminata			У		У	У					
Pterostylis concinna											_

	FORRESTER	PEMBROKE	SOMERSET/	IVANHOE	SOMERSET/	PEMBROKE	FORSYTH	FORRESTER	IVANHOE	JIM	YARRAMAR
	/ FORSYTH		LUCKNOW		LUCKNOW				RESERVE	WALSH	
	2007	2007	2007	2007	2017	2017	2017	2017	May-17	May-17	
Pterostylis longifolia											
Pterostylis nutans		у									
Pultenaea daphnoides					У	у	У				
Pultenaea elliptica			У	У	У						
Pultenaea flexilis	у	У				у	У				
Pultenaea hispidula					У						
Pultenaea stipularis			У								
Ranunculus plebeius											
Rapanea variabilis											
Rhodamnia rubescens											
Rhytidosporum			У								
procumbens											
Ricinocarpos pinifolius		У	У								
Ripogonum album											
Rubus parvifolius						у					
Rubus rosifolius											
Rumex brownii						у	У		У		
Sarcopetalum harveyanum											
Schizomeria ovata											
Schoenus apogon											
Schoenus melanostachys	У	У	У	У							
Senecio diaschides					У	у					
Senecio hispidulus var.	У		У			У			У		
hispidulus											
Sigesbeckia orientalis	У	У	У		У	У	У	У	У		
ssp orientalis											

	FORRESTER / FORSYTH	PEMBROKE	SOMERSET/ LUCKNOW	IVANHOE	SOMERSET/ LUCKNOW	PEMBROKE	FORSYTH	FORRESTER	IVANHOE RESERVE	JIM WALSH	YARRAMAR
	2007	2007	2007	2007	2017	2017	2017	2017	May-17	May-17	
Smilax australis											
Smilax glyciphylla		У	У	У	У	У			У		
Solanum aviculare								у			
Solanum prinophyllum											
Sparganium subglobosum											
Sporobolis creber		у									
Sporobolus virginicus var virginicus											
Stephania japonica var discolor											
Sticherus flabellatus					У		У				
Stylidium graminifolium					У						
Stylidium productum			У								
Styphelia tubiflora			У								
Syncarpia glomulifera	У	У	У		У	У	У	У		У	
Syzygium australe										У	
Tetragonia tetragonoides								у			
Tetraria capillaris		У									
Tetrarrhena juncea						У					
Themeda australis	У	у	У			у					
Trema tomentosa var. aspera	У						У	У	У		
Tricoryne simplex		У									
Tristaniopsis laurina Trochocarpa laurina	У	у			У	У	У			У	

	FORRESTER / FORSYTH	PEMBROKE	SOMERSET/ LUCKNOW	IVANHOE	SOMERSET/ LUCKNOW	PEMBROKE	FORSYTH	FORRESTER	IVANHOE RESERVE	JIM WALSH	YARRAMAR
	2007	2007	2007	2007	2017	2017	2017	2017	May-17	May-17	
Tylophora barbata						у					
Typha orientalis										У	
Velleia lyrata					У						
Veronica plebeia		У	У			у	У		У		
Viola hederacea	У				у			У			
Wahlenbergia communis			У								
Wahlenbergia gracilis											
Woolsia pungens		У	У	У	У						
Xanthorrhoea arborea		У	У		У						
Xanthorrhoea media ssp. media					У						
Xanthorrhoea minor					У	у					
Xanthorrhoea resinifera											
Xanthosia pilosa			У	У	У	У					
Xanthosia tridentata			У		У	у					
Xylomelum pyriforme			У		У	У					
Xyris gracilis ssp gracilis											
Zieria pilosa			У		У	у					
Zieria smithii	У	У	У	У	У	У	У				
	60	153	185	45	178	174	85	54	79	34	5

#### 3.1.2 Introduced flora

	Forrester Forsyth	Pembroke	Somerset Lucknow	Jim Walsh Park	SOMERSET LUCKNOW	PEMBROKE	FORSYTH	IVANHOE	FORRESTER	JIM WALSH
	2007	2007	2007	2007	2017	2017	2017	2017	2017	2017
Acacia podalyriifolia										
Acer pseudoplanatus					У		У			У
Acetosa sagittata				У		У				
Agapanthus praecox							У			
Ageratina adenophora	У	У	У	У	У	У	У		У	У
Ageratina riparia	У	У	У		У	У	У		У	У
Ailanthus altissima						У				
Alstroemeria psittacina	у	У			У	У	У		У	
Amaranthus viridis				У						
Andropogon virginicus						У	У			
Anredera cordifolia		У	У	У	У		У	У	У	У
Araucaria heterophylla					У	У	У			
Araujia sericifera					У			У		
Asparagus aethipicus					У	У	У	У	У	
Asparagus asparagoides					У	У		У		
Asparagus plumosus					У					
Bidens pilosa	У	У	У	У	У	У	У	у	у	У
Brassica fruticulosa									У	
Briza maxima								У		
Bromus catharticus										У
Bromus mollis							У			
Cardamine hirsuta								У		
Cardiospermum grandiflorum		У			У	У	У		У	
Casuarina cunninghamiana						У		у		У

	Forrester Forsyth	Pembroke	Somerset Lucknow	Jim Walsh Park	SOMERSET LUCKNOW	PEMBROKE	FORSYTH	IVANHOE	FORRESTER	JIM WALSH
	2007	2007	2007	2007	2017	2017	2017	2017	2017	2017
Celtis occidentalis					у	У				
Cerastium glomeratum									У	У
Cestrum parqui	у	у	У	У	у	У		У	У	
Chenopodium album										
Chloris gayana										
Chlorophytum comosum					У		У		У	
Chrysanthemum sp										У
Cinnamomum camphora				У	У	У	У	У	У	У
Cirsium vulgare				У		У				
Colocasia esculenta										
Conyza sp	у	у	У		У	у	У	у	у	У
Cordyline petiolaris						У				
Cordyline stricta								У	У	
Cortaderia selloana						У				
Corymbia maculata						У			У	
Cotoneaster glaucophylla					у	У				
Crassocephalum crepidioides										
Crassula ovata						У				
Crocosmia x crocosmiiflora					у					
Cynodon dactylon						У	У			У
Cyperus alternifolius						У	У		У	
Cyperus brevifolius						У				
Cyperus congestus					У	У	У		У	У
Cyperus eragrostis							У		У	У
Cyperus rotundatus	У									

	Forrester Forsyth	Pembroke	Somerset Lucknow	Jim Walsh Park	SOMERSET LUCKNOW	PEMBROKE	FORSYTH	IVANHOE	FORRESTER	JIM WALSH
	2007	2007	2007	2007	2017	2017	2017	2017	2017	2017
Delairea odorata		у	у		у	У		у	У	
Digitaria ciliaris					у					
Digitaria didactyla						У				
Echinochloa crus-galli										У
Ehrharta erecta	У	У	У	У	У	У	У	У	У	У
Eleusine indica						У				
Erigeron karvinskianus									У	
Eriobotrya japonica						У	У			
Erythrina x sykesii	У		У	У			У	У	У	У
Eucalyptus scias										
Eucalyptus sideroxylon										У
Euphorbia peplus								У		
Ficus elastica					У					
Fumaria capreolata							У	У		
Galinsoga parviflora										У
Galium aparine									У	
Gamochaeta calviceps						У	У	у	У	
Genista monspessulana					У					
Grevillea robusta						У				У
Hedera helix	У		У		У	У	У		У	У
Hedychium gardnerianum		У			у	У	У			
Hirschfeldia incana										У
Holcus lanatus										У
Hypericum perforatum								У		
Hypochaeris radicata								У		

	Forrester Forsyth	Pembroke	Somerset Lucknow	Jim Walsh Park	SOMERSET LUCKNOW	PEMBROKE	FORSYTH	IVANHOE	FORRESTER	JIM WALSH
	2007	2007	2007	2007	2017	2017	2017	2017	2017	2017
llex aquifolium										
Ipomea indica						У				
Jacaranda mimosifolia					У	У	У		У	У
Jasminium polyanthum							У	У		
Lamium amplexicaule								У		
Lantana camara					у	У	У	У		
Ligustrum lucidum	У	У	У	У	У	У	У	У	У	
Ligustrum sinense	У	У	У	У	У	У	У	У	У	
Lonicera japonica					у	У			У	
Malva sylvestris				У						
Megathyrus maximus	у	У								
Modiola caroliniana				У		У	У	У	У	У
Monstera deliciosa		У			У		У	У	У	
Morus albus		У				У	У			
Musa sp						У				
Mysotus arvensis									У	
Rorippa nasturtium-aquaticum [	= Nasturtium	officinale]		У						У
Nandina domestica										У
Nephrolepis cordifolia					У	У	У			
Nothoscordum borbonicum						У				
Ochna serrulata		У			У	У	У		У	
Olea europaea ssp europaea					У	У	У	У		
Oxalis articulata							У	У		
Oxalis corniculata						У				
Oxalis pes-caprae							У	У	У	У

	Forrester Forsyth	Pembroke	Somerset Lucknow	Jim Walsh	SOMERSET LUCKNOW	PEMBROKE	FORSYTH	IVANHOE	FORRESTER	JIM WALSH
				Park						
	2007	2007	2007	2007	2017	2017	2017	2017	2017	2017
Parietaria judaica						У	У		У	
Paspalum dilatatum				у		У	У			
Paspalum scrobiculatum										
Paspalum urvillei					У		У		У	У
Passiflora edulis						У				
Passiflora subpeltata					у					
Pavonia hastata						У				
Cenchrus [=Pennisetum] clandestinus [=clandestinum]	У	У		У		У		У	У	У
Pellaea viridis var viridis								у		
Persicaria capitata									У	
Persicaria chinensis									У	
Phalaris aquatica										У
Phoenix canariensis					у	У	У			У
Phyllostachys sp					у	У				
Phytolucca octandra					у				у	
Pinus radiata						У				
Plantago lanceolata				У		у	У	У	У	У
Plantago major									У	У
Polycarpon tetraphyllum									У	
Populus nigra										
Portuluca oleracea										
Potentilla indica									у	У
Quercus sp										У
Rhaphiolepis indica						У				

	Forrester Forsyth	Pembroke	Somerset Lucknow	Jim Walsh	SOMERSET LUCKNOW	PEMBROKE	FORSYTH	IVANHOE	FORRESTER	JIM WALSH
				Park						
	2007	2007	2007	2007	2017	2017	2017	2017	2017	2017
Ricinus communis				У	У				У	
Rubus fruticosus species aggreg	gate			У	У			У		
Rumex conglomeratus										
Rumex obtusifolia				У					У	У
Salix babylonica				У		У	У			У
Sedum sp					У					
Senecio madagascariensis							У	У	У	
Senecio vulgaris							У			
Senna pendula var glabrata				У	у	У	У			У
Setaria geniculata						У		У		
Setaria palmifolia						У	У			
Sida rhombifolia				У	у	У	У	у	у	У
Solanum linnaeanum								У		
Solanum lycopersicum									У	У
Solanum mauritianum				У	У	У		У	У	
Solanum nigrum	У	У	У	У	У	У	У	У	У	У
Soliva sessilis								У	У	
Sonchus asper				У						
Sonchus oleraceus							У	У	У	У
Stachys arvensis								У		
Stellaria media						У	У	У	У	У
Stenotaphrum secundatum						У		у		
Strelitzia sp						У	У		у	
Taraxacum sp							У	у	у	У
Tecoma capensis										

	Forrester	Pembroke	Somerset	Jim	SOMERSET	PEMBROKE	FORSYTH	IVANHOE	FORRESTER	JIM
	Forsyth		Lucknow	Walsh	LUCKNOW					WALSH
				Park						
	2007	2007	2007	2007	2017	2017	2017	2017	2017	2017
Thunbergia alata									У	
Tradescantia albiflora	У	У	У	У	У	У	У	У	У	У
Tradescantia pallida										У
Trifolium repens						У	У		У	У
Tropaeolum majus						У			У	У
Ulmus sp										У
Verbena bonariensis	У	У	У	У	У	У	У	У	У	У
Viccia sp						У		У	У	
Viola sororia									У	
Westingia fruticosa										У
Wisteria sinensis										
	17	21	15	29	50	74	58	49	63	52

## 3.2 Kittys Creek flora observations

#### 3.2.1 Native flora

	PRYOR	PORTIUS/KITTYS	MARTIN	Pryor	Portius	Kittys	Martin
	PARK	CREEK	RESERVE	Park	Park	Creek	Reserve
						Reserve	
	2007	2007	2007	2017	2017	2017	2017
Acacia binervia		У			У		
Acacia brownei					У	У	
Acacia decurrens				у		У	

	PRYOR PARK	PORTIUS/KITTYS CREEK	MARTIN RESERVE	Pryor Park	Portius Park	Kittys Creek Reserve	Martin Reserve
	2007	2007	2007	2017	2017	2017	2017
Acacia echinula							
Acacia falcata		у	У		У		У
Acacia fimbriata							
Acacia floribunda			У				
Acacia implexa							
Acacia linifolia	У	у	У	У	У		
Acacia longifolia	У	у	У	У	У	У	У
Acacia melanoxylon							
Acacia parramattensis		у	У	У	У		У
Acacia suaveolens	У	у	У		У	У	
Acacia terminalis		у	У	У	У	У	У
Acacia ulicifolia		у			У		
Acianthus fornicatus							
Acmena smithii		у			У	У	У
Acrotriche divaricata							
Actinotus helianthi		у			У		
Actinotus minor							
Adiantum aethiopicum	У		У	У	У	У	У
Adiantum hispidulum							
Alectryon subcinereus							
Allocasuarina littoralis	У	у	У	У	У	У	У
Allocasuarina torulosa					У		
Alocasia brisbanensis							
Alternanthera denticulata							
Amperea xiphoclada var papili	lata				У		

	PRYOR PARK	PORTIUS/KITTYS CREEK	MARTIN RESERVE	Pryor Park	Portius Park	Kittys Creek Reserve	Martin Reserve
	2007	2007	2007	2017	2017	2017	2017
Aneilema acuminatum							
Angophora bakeri		У			У		
Angophora costata	У	У	У	У	У	У	У
Angophora floribunda						У	
Angophora hispida							
Angophora subvelutina							
Anisopogon avenaceus		У			У		
Aotus ericoides							
Aphanopetalum resinosum							
Aristida ramosa var ramosa							
Aristida vagans							
Aristida warburgii							
Arthropodium milleflorum							
Asplenium australasicum				У	У		
Asplenium flabellifolium		У			У		
Astroloma humifusum		У					
Astrotricha floccosa							
Astrotricha longifolia		У					
Rytidosperma [=Austrodanthoni	a] fulva						
Rytidosperma [=Austrodanthoni	ia] pilosa						
Rytidosperma [=Austrodanthoni	ia] racemos	a					
Rytidosperma [=Austrodanthoni	ia]	У					
tenuior	1						
Austrostipa pubescens		У					
Austrostipa ramossissima							

	PRYOR PARK	PORTIUS/KITTYS CREEK	MARTIN RESERVE	Pryor Park	Portius Park	Kittys Creek	Martin Reserve
						Reserve	
	2007	2007	2007	2017	2017	2017	2017
Austrostipa rudis ssp nervosa							
Austrostipa verticillata							
Avicennia marina var australasi	ca						
Backhousia myrtifolia				У			
Banksia ericifolia var ericifolia						У	
Banksia integrifolia			У				У
Banksia marginata					У		
Banksia oblongifolia							
Banksia serrata	У	У		У	У	У	
Banksia spinulosa var spinulosa	У	У			У	У	
Bauera rubioides		У			У		
Billardiera scandens	У	У			У	У	
Blechnum ambiguum				У	У		
Blechnum cartilagineum		У			У	У	
Boronia ledifolia							
Boronia pinnata							
Bossiaea heterophylla					У		
Bossiaea obcordata							
Bothriochloa macra			У				
Brachychiton acerifolius							
Brachychiton populneus ssp pop	oulneus						
Breynia oblongifolia			У				У
Bursaria spinosa		У	У			У	У
Caladenia catenata							

	PRYOR	PORTIUS/KITTYS	MARTIN	Pryor	Portius	Kittys	Martin
	PARK	CREEK	RESERVE	Park	Park	Creek	Reserve
						Reserve	
	2007	2007	2007	2017	2017	2017	2017
Callicoma serratifolia	У	У	У	У	У	У	У
Callistemon citrinus	У	У	У		У		У
Callistemon linearis	у	У		У	У		
Callistemon salignus							
Calochilus campestris							
Calochlaena dubia	у	у	у	у	У	у	у
Calystegia marginata				у			
Carex appressa				У			
Carex inversa							
Cassine australis var australis							
Cassinia aculeata					У		
Cassinia longifolia							
Cassytha glabella							
Cassytha pubescens		У			У		
Casuarina glauca		У			У		У
Caustis flexuosa	у	У			У		
Cayratia clematidea			У			У	У
Centella asiatica		У	У	У	У	У	У
Ceratopetalum apetalum		У			У		
Ceratopetalum gummiferum	у	У	У	У	У		У
Cheilanthes sieberi							
Chloris truncata							
Chloris ventricosa							
Christella dentata			У	У	У		У
Cissus antarctica							

	PRYOR PARK	PORTIUS/KITTYS CREEK	MARTIN RESERVE	Pryor Park	Portius Park	Kittys Creek Reserve	Martin Reserve
	2007	2007	2007	2017	2017	2017	2017
Cissus hypoglauca							
Citriobatus pauciflorus							
Clematis aristata			У				
Clematis glycinoides			У				У
Clerodendrum tomentosum				У	У		У
Comesperma ericineium							
Commelina cyanea		У	У	У	У		У
Convolvulus erubescens							
Cordyline stricta					У		
Coronidium scorpioides							
Corymbia gummifera		У			У	У	
Cryptocarya glaucescens							
Cryptocarya microneura							
Cryptostylis erecta		У					
Cryptostylis subulata							
Cyathea australis				У	У	У	У
Cymbopogon refractus							
Cyperus gracilis				У			
Cyperus imbecillis			У				
Cyperus polystachyos							
Cyperus tetraphyllus							
Cyperus usitatus							
Dampiera stricta							
Desmodium rhytidophyllum							
Desmodium varians			_		У	_	

	PRYOR PARK	PORTIUS/KITTYS CREEK	MARTIN RESERVE	Pryor Park	Portius Park	Kittys Creek Reserve	Martin Reserve
	2007	2007	2007	2017	2017	2017	2017
Deyeuxia quadriseta							
Dianella caerulea	У	У	У		У	У	У
Dianella prunina							
Dianella revoluta		У		У	У		
Dichelachne crinita							
Dichelachne micrantha							
Dichelachne rara							
Dichondra repens		У	У	У	У	У	У
Digitaria parviflora		У		У	У		
Dillwynia retorta		У			У		
Dodonaea triquetra	У	У	У	У	У	У	У
Doodia aspera	У			У			
Doodia caudata var caudata					У		
Drosera peltata							
Echinopogon caespitosus			У				
Echinopogon ovatus			У				У
Einadia hastata							
Elaeocarpus reticulatus	У	У	У	У	У	У	У
Entolasia marginata				У	У	У	У
Entolasia stricta				У	У	У	У
Epacris longifolia							
Epacris microphylla							
Epacris pulchella							
Eragrostis brownii							
Eragrostis lephostachya							

	PRYOR	PORTIUS/KITTYS	MARTIN	Pryor	Portius	Kittys	Martin
	PARK	CREEK	RESERVE	Park	Park	Creek	Reserve
						Reserve	
	2007	2007	2007	2017	2017	2017	2017
Eucalyptus acmenoides							
Eucalyptus haemastoma		У			У		
Eucalyptus paniculata	У			У			
Eucalyptus pilularis	У	У	У	У	У		У
Eucalyptus piperita		у		У	У	У	
Eucalyptus punctata							
Eucalyptus racemosa							
Eucalyptus resinifera ssp resinifera	У	У	У	У	У	У	У
Eucalyptus saligna	У		У	У	У		У
Eucalyptus sparsifolia					У		
Euchiton involucratus					У		
Euchiton japonicus							
Eupomatia laurina							
Eustrephus latifolius							
Exocarpos cupressiformis							
Ficus coronata				У			
Ficus macrophylla					У		
Ficus rubiginosa							
Fieldia australis				У		У	
Fimbristylis dichotoma							
Gahnia clarkei				У			
Gahnia erythrocarpa		У			У		
Gahnia melanocarpa							
Gahnia sieberiana					У		

	PRYOR	PORTIUS/KITTYS	MARTIN	Pryor	Portius	Kittys	Martin
	PARK	CREEK	RESERVE	Park	Park	Creek	Reserve
						Reserve	
	2007	2007	2007	2017	2017	2017	2017
Geitonoplesium cymosum							
Geranium homeanum		У	У	У	У		У
Geranium solanderi					У		
Gleichenia dicarpa			У				
Glochidion ferdinandi	у	у	У	У	у	У	у
Glycine clandestina		у			У		
Glycine microphylla		У			У		
Glycine tabacina							
Gompholobium latifolium		У					
Gonocarpus teucrioides		У	У		У		У
Goodenia ovata							
Grevillea buxifolia		У			У		
Grevillea linearifolia					У	У	
Grevillea mucronulata							
Grevillea sericea		У	У		У	У	
Grevillea speciosa							
Guioa semiglauca							
Hakea dactyloides					У		
Hakea salicifolia ssp salicifolia			У				У
Hakea sericea	у	У		У	У	У	
Hardenbergia violacea		У			У		
Hibbertia aspera							
Hibbertia bracteata							
Hibbertia linearis		У			У		
Hibbertia scandens							

	PRYOR	PORTIUS/KITTYS	MARTIN	Pryor	Portius	Kittys	Martin
	PARK	CREEK	RESERVE	Park	Park	Creek	Reserve
						Reserve	
	2007	2007	2007	2017	2017	2017	2017
Hibiscus heterophylla					У		
Histiopteris incisa					У	У	
Homolanthus populifolius	У	У	у	У	у	у	у
Hovea longifolia							
Hydrocotyle sibthorpioides [=peduncularis]		У	У			У	У
Hymenophyllum cupressiforme					у		
Hypolepis muelleri	У	У	у	У	У	У	У
Imperata cylindrica var major			у		У		У
Indigofera australis							
Isolepis inundata			У			У	
Isolepis nodosa		У			У		
Isopogon anemonifolius							
Isopogon anethifolius							
Juncus continuus					У		
Juncus subsecundatus					У		
Juncus usitatus		У			У		У
Kennedia rubicunda	У	У	У				
Kunzea ambigua	У		У		У	У	У
Lachnagrostis filiformis							
Lambertia formosa		У			У		
Lasiopetalum ferrugineum var. J	errugineun	า			У		
Lasiopetalum parviflorum							
Lepidosperma filiforme					У		
Lepidosperma gunni		У		У	У		

	PARK	CREEK	RESERVE				
			KESEKVE	Park	Park	Creek	Reserve
						Reserve	
	2007	2007	2007	2017	2017	2017	2017
Lepidosperma laterale	У			У	У		
Leptocarpus tenax							
Leptomeria acida							
Leptospermum parvifolium							
Leptospermum polygalifolium ss	p polygalif	olium			у	У	
Leptospermum trinervium		У			у		
Lepyrodia muelleri							
Lepyrodia scariosa			У	У			У
Leucopogon ericoides		У			У		
Leucopogon juniperinus	У				У		
Leucopogon lanceolatus							
Leucopogon microphyllus var mi	crophyllus						
Lindsaea linearis		У					
Lindsaea microphylla	У	у		У	У		
Lissanthe strigosa ssp strigosa							
Livistona australis				У	У		У
Lobelia gracilis		У					
Logania albiflora							
Lomandra cylindrica					У		
Lomandra filiformis ssp. correac	еа						
Lomandra filiformis ssp. filiformi	's	У			У		
Lomandra gracilis							
Lomandra longifolia	У	У	у	У	У	У	У
Lomandra micrantha ssp tubercu	ulata				У		
Lomandra multiflora					У		

	PRYOR PARK	PORTIUS/KITTYS CREEK	MARTIN RESERVE	Pryor Park	Portius Park	Kittys Creek Reserve	Martin Reserve
	2007	2007	2007	2017	2017	2017	2017
Lomandra obliqua	у	У		У			
Lomatia silaifolia	У	У		У	У		
Macadamia tetraphylla					У		
Marsdenia suaveolens					У	У	
Maytenis silvestris							
Melaleuca deanei							У
Melaleuca lineariifolia			У				
Melaleuca nodosa							У
Melaleuca quinquenervia			У				
Melaleuca stypheloides							
Melaleuca thymifolia				У			
Melia azedarach						У	
Melicope micrococca							
Micrantheum ericoides		У		У	У		У
Microlaena stipoides var. stipoides	У	У	У		У	У	
Mitrasacme polymorpha		У			У		
Morinda jasminoides							
Muehlenbeckia gracillima							
Notelaea longifolia					У		
Olearia microphylla		У					
Opercularia aspera	у	У		У			У
Oplismenus aemulus	У		У	У	У	У	У
Oplismenus imbecillis			У		У		У
Oxalis perennens			У	У	У		У

	PRYOR PARK	PORTIUS/KITTYS CREEK	MARTIN RESERVE	Pryor Park	Portius Park	Kittys Creek Reserve	Martin Reserve
	2007	2007	2007	2017	2017	2017	2017
Ozothamnus diosmifolius		У	У	У	У		
Pandorea pandorana		У				У	
Panicum simile							
Parsonsia straminea							
Parsonsia straminea var stramin	пеа						
Paspalidium distans	У						
Paspalum distichum							
Passiflora herbertiana ssp herbe	ertiana						
Patersonia glabrata							
Patersonia longifolia							У
Pellaea falcata var falcata			У	У			У
Persicaria hydropiper	у		У	У			
Persicaria lapathifolia	У						
Persoonia lanceolata							
Persoonia levis		у			У		
Persoonia linearis							
Persoonia pinifolia							
Petrophile pulchella		у			У		
Phebalium squamulosum ssp sq	uamulosun	1					
Phragmites australis							
Phyllanthus hirtellus							
Phyllota phylicoides							
Pimelea linifolia		У					
Pittosporum revolutum				У	У	У	У
Pittosporum undulatum	У	у	У		У	У	

	PRYOR	PORTIUS/KITTYS	MARTIN	Pryor	Portius	Kittys	Martin
	PARK	CREEK	RESERVE	Park	Park	Creek	Reserve
	2007	222	2007	2017	2017	Reserve	2017
	2007	2007	2007	2017	2017	2017	2017
Plantago debilis				У	У		
Platycerium bifurcatum		У		У	У	У	
Platylobium formosum ssp formosum	У						У
Platysace lanceolata					У		
Platysace linearifolia							
Plectranthus parviflorus							
Poa affinis	У	У					
Podocarpus elatus							
Podocarpus spinulosus							
Polymeria calycina				У			У
Polyscias sambucifolia Short leaflets	У	У	У	У	У	У	У
Polyscias sambucifolia Long leaflets	У	У	У		У	У	
Pomaderris discolor			У				
Pomaderris elliptica					У		У
Pomaderris ferruginea					У		
Pomaderris lanigera	У		У				
Pomax umbellata		у					
Poranthera microphylla			У				
Prasophyllum brevilabre							
Prasophyllum sp				У			У
Pratia purpurascens	У		У	У	У	У	
Pseuderanthemum variabile	У						
Psilotum nudum							

	PRYOR PARK	PORTIUS/KITTYS CREEK	MARTIN RESERVE	Pryor Park	Portius Park	Kittys Creek Reserve	Martin Reserve
	2007	2007	2007	2017	2017	2017	2017
Psychotria ioniceroides				У	У	У	У
Pteridium esculentum	У	у	у		у	у	
Pteris tremula			у				
Pterostylis acuminata							
Pterostylis concinna							
Pterostylis longifolia							
Pterostylis nutans					У		
Pultenaea daphnoides							
Pultenaea elliptica							
Pultenaea flexilis							
Pultenaea hispidula							
Pultenaea stipularis							
Pyrrosia rupestris					У		
Ranunculus plebeius							
Rapanea variabilis							
Rhodamnia rubescens							
Rhytidosporum procumbens							
Ricinocarpos pinifolius							
Ripogonum album							
Rubus parvifolius							
Rubus rosifolius				У			
Rumex brownii							
Sarcopetalum harveyanum							
Schizomeria ovata							
Schoenus apogon							

	PRYOR	PORTIUS/KITTYS	MARTIN	Pryor	Portius	Kittys	Martin
	PARK	CREEK	RESERVE	Park	Park	Creek	Reserve
						Reserve	
	2007	2007	2007	2017	2017	2017	2017
Schoenus melanostachys	У						
Senecio diaschides							
Senecio hispidulus var. hispidulu	IS			У			У
Sigesbeckia orientalis ssp	У		У		У		
orientalis							
Smilax australis				У	У		У
Smilax glyciphylla	У	У	У	У	У	У	У
Solanum aviculare	у		у				
Solanum prinophyllum							
Sparganium subglobosum							
Sporobolis creber							
Sporobolus virginicus var virgini	icus						
Stephania japonica var							
discolor							
Sticherus flabellatus							
Stylidium graminifolium							
Stylidium productum							
Styphelia tubiflora				У	У	У	У
Syncarpia glomulifera	У	У	У		У	у	у
Syzygium australe					У		
Tetragonia tetragonoides							
Tetraria capillaris	У						
Tetrarrhena juncea							
Themeda australis		У					
Trema tomentosa var. aspera							

	PRYOR	PORTIUS/KITTYS	MARTIN	Pryor	Portius	Kittys	Martin
	PARK	CREEK	RESERVE	Park	Park	Creek	Reserve
						Reserve	
	2007	2007	2007	2017	2017	2017	2017
Tricoryne simplex				У	У		У
Tristaniopsis laurina	У	У	У		У		
Trochocarpa laurina							
Typha orientalis			У				
Velleia lyrata							
Veronica plebeia		У		У			
Viola hederacea					У		
Wahlenbergia communis							
Wahlenbergia gracilis		У	У		У		
Woolsia pungens		У		У	У		
Xanthorrhoea arborea	У				У		
Xanthorrhoea media ssp. media							
Xanthorrhoea minor							
Xanthorrhoea resinifera				У	У	У	
Xanthosia pilosa	У	У			У		
Xanthosia tridentata							
Xylomelum pyriforme					У	У	
Xyris gracilis ssp gracilis							
Zieria pilosa		У					
Zieria smithii	у	у					
	60	105	74	78	93	61	68

## 3.2.2 Introduced flora

	PRYOR	PORTIUS/KITTYS	MARTIN	Pryor	Portius	Kittys	Martin
	PARK 2007	CREEK 2007	RESERVE 2007	Park	Park	Creek	Reserve
A acrain in a daily wiifalia	2007	2007	2007	May-17	May-17	May-17	May-17
Acacia podalyriifolia							
Acer pseudoplanatus				У			
Acetosa sagittata					У		У
Agapanthus praecox							
Ageratina adenophora						У	
Ageratina riparia						У	
Ailanthus altissima							
Alstroemeria psittacina					У		
Amaranthus viridis							
Andropogon virginicus							
Anredera cordifolia				У	У		У
Araucaria heterophylla					У		
Araujia sericifera							
Asparagus aethiopicus					У	У	У
Asparagus asparagoides							
Asparagus plumosus							
Bidens pilosa				У	У		
Bidens subalternans							
Brassica fruticulosa							
Briza maxima							
Bromus catharticus							
Bromus mollis							
Canna sp					У		
Cardamine hirsuta					У		
Cardiospermum grandiflorum				У	У	У	

	PRYOR PARK	PORTIUS/KITTYS CREEK	MARTIN RESERVE	Pryor Park	Portius Park	Kittys Creek	Martin Reserve
	2007	2007	2007	May-17	May-17	May-17	May-17
Casuarina cunninghamiana							
Celtis occidentalis							
Cerastium glomeratum							
Cestrum parqui							
Chenopodium album							
Chloris gayana							
Chlorophytum comosum				У	У	У	
Cinnamomum camphora						У	У
Cirsium vulgare							
Colocasia esculenta					у	У	
Conyza sp				У			
Cordyline petiolaris							
Cordyline stricta				У			У
Cortaderia selloana					У		
Corymbia maculata				У	У		
Cotoneaster glaucophylla					У		
Crassocephalum crepidioides							
Crassula ovata							
Crocosmia x crocosmiiflora							
Cynodon dactylon							
Cyperus alternifolius							У
Cyperus brevifolius							
Cyperus congestus							
Cyperus rotundatus							
Delairea odorata					У		
Digitaria ciliaris							

	PRYOR PARK	PORTIUS/KITTYS CREEK	MARTIN RESERVE	Pryor Park	Portius Park	Kittys Creek	Martin Reserve
	2007	2007	2007	May-17	May-17	May-17	May-17
Echinochloa crus-galli							
Ehrharta erecta				У			У
Eleusine indica							
Eriobotrya japonica							
Erythrina x sykesii							
Eucalyptus scias							
Euphorbia peplus							
Ficus elastica							
Fumaria capreolata				У			У
Gamochaeta calviceps					У		У
Genista monspessulana							
Grevillea robusta					У		У
Hedera helix					У		
Hedychium gardnerianum					У	У	
Hypericum perforatum							
Hypochaeris radicata					У		
Ilex aquifolium							
Ipomea indica					У	У	У
lxia polystachya					У		
Jacaranda mimosifolia					У		
Jasminium polyanthum					У		У
Lamium amplexicaule							
Lantana camara					У	У	У
Ligustrum lucidum				У	У	У	У
Ligustrum sinense				У	У	У	У
Lonicera japonica							У

	PRYOR PARK	PORTIUS/KITTYS CREEK	MARTIN RESERVE	Pryor Park	Portius Park	Kittys Creek	Martin Reserve
	2007	2007	2007	May-17	May-17	May-17	May-17
Malva sylvestris							
Megathyrus maximus							
Modiola caroliniana				У			
Monstera deliciosa						У	у
Morus albus							
Musa sp							
Nasturtium officinale							
Nephrolepis cordifolia				У	У	У	У
Nothoscordum borbonicum							
Ochna serrulata					У	У	
Olea europaea ssp europaea				У			
Oxalis articulata				У			
Oxalis pes-caprae							У
Parietaria judaica							У
Paspalum dilatatum							
Paspalum scrobiculatum							
Paspalum urvillei							У
Passiflora edulis							
Passiflora subpeltata							
Pavonia hastata							
Cenchrus [=Pennisetum] clandesti	nus [=cland	estinum]					У
Pellaea viridis var viridis							
Phoenix canariensis				У	У	У	У
Phyllostachys sp							
Phytolucca octandra							
Plantago lanceolata				у	у		

	PRYOR PARK	PORTIUS/KITTYS CREEK	MARTIN RESERVE	Pryor Park	Portius Park	Kittys Creek	Martin Reserve
	2007	2007	2007	May-17	May-17	May-17	May-17
Plantago major							
Populus nigra							
Portuluca oleracea							
Ricinus communis					У		
Rubus fruticosus species aggregate	?						У
Rumex conglomeratus							
Rumex obtusifolia							
Salix babylonica					У		
Sedum sp							
Senecio madagascariensis				У			
Senecio vulgaris							
Senna pendula var glabrata				У			У
Setaria geniculata				У			У
Setaria palmifolia							
Sida rhombifolia				У	У		У
Solanum linnaeanum							
Solanum mauritianum					У		
Solanum nigrum							У
Soliva sessilis							
Sonchus asper							
Sonchus oleraceus				У	У		
Sporobolus africanus					У		
Stachys arvensis				У			
Stellaria media				У			
Stenotaphrum secundatum							
Strelitzia sp					У	У	

	PRYOR	PORTIUS/KITTYS	MARTIN	Pryor	Portius	Kittys	Martin
	PARK	CREEK	RESERVE	Park	Park	Creek	Reserve
	2007	2007	2007	May-17	May-17	May-17	May-17
Taraxacum sp				У			У
Tecoma capensis							
Thunbergia alata							
Tradescantia albiflora				У		У	У
Trifolium album							
Tropaeolum majus					У		
Ulmus sp							
Verbena bonariensis					У		
Viccia sp							
Wisteria sinensis							
	0	0	0	27	40	17	30

## 3.3 Buffalo Creek flora observations 2007-2017

## 3.3.1 Native flora

	BURROWS	MINGA	BARTON	PIDDING	BURROWS	LAUREL	BARTON	AITCHANDER	MINGA	PIDDING	TYRELL
											PARK
	2007	2007	2007	2007	2017	2017	2017	2017	2017	2017	2017
Acacia binervia											
Acacia brownei											
Acacia decurrens					У	У	У	У			
Acacia echinula											
Acacia falcata	У	У	У	У	У	У	У				
Acacia fimbriata	У				У						
Acacia floribunda	У	У	У		У						
Acacia implexa	У				У						

	BURROWS	MINGA	BARTON	PIDDING	BURROWS	LAUREL	BARTON	AITCHANDER	MINGA	PIDDING	TYRELL PARK
	2007	2007	2007	2007	2017	2017	2017	2017	2017	2017	2017
Acacia linifolia			у								
Acacia longifolia	У	У	У	У	у		У		У	У	
Acacia maidenii										У	
Acacia melanoxylon											
Avacia myrtifolia										У	
Acacia parramattensis	У	У	У		У	У				У	
Acacia stricta			У								
Acacia suaveolens			У								
Acacia terminalis				У			У	У	У	У	
Acacia ulicifolia			У				У		У		
Acianthus fornicatus			У								
Acmena smithii	У	У	У		У	У		У	У		
Acrotriche divaricata											
Actinotus helianthi			У								
Actinotus minor			У								
Adiantum aethiopicum	У		У		У		У				
Adiantum hispidulum											
Alectryon subcinereus											
Allocasuarina littoralis		У	у	У	у	У	у	У	У	У	
Allocasuarina torulosa								У			
Alocasia brisbanensis							у				
Alternanthera denticulata											
Amperea xiphoclada var pa	pillata										
Aneilema acuminatum											
Angophora bakeri										У	
Angophora costata	У	У	У	У	У	У	У	У	У	У	У

	BURROWS	MINGA	BARTON	PIDDING	BURROWS	LAUREL	BARTON	AITCHANDER	MINGA	PIDDING	TYRELL PARK
	2007	2007	2007	2007	2017	2017	2017	2017	2017	2017	2017
Angophora floribunda	у				У	У	у	У		У	
Angophora hispida											
Angophora subvelutina											
Anisopogon avenaceus				У						У	
Aotus ericoides											
Aphanopetalum resinosum											
Aristida ramosa var ramosa	מ										
Aristida vagans											
Aristida warburgii											
Arthropodium milleflorum											
Asplenium australasicum	у				У		У	У	У		
Asplenium flabellifolium											
Astroloma humifusum											
Astrotricha floccosa											
Astrotricha longifolia											
Rytidosperma [=Austrodan	thonia] fulva										
Rytidosperma [=Austrodan	thonia] pilosa	1									
Rytidosperma [=Austrodan	thonia] racen	nosa									
Rytidosperma [=Austrodan	thonia] tenuid	or									
Austrostipa pubescens	у		У	У						У	
Austrostipa ramossissima			У								
Austrostipa rudis ssp nervo.	sa										
Austrostipa verticillata										у	
Avicennia marina var austr	alasica				_						
Backhousia myrtifolia					У	У		У			
Banksia ericifolia var ericifo	olia		У		_						

	BURROWS	MINGA	BARTON	PIDDING	BURROWS	LAUREL	BARTON	AITCHANDER	MINGA	PIDDING	TYRELL PARK
	2007	2007	2007	2007	2017	2017	2017	2017	2017	2017	2017
Banksia integrifolia											
Banksia marginata					У	У			У	у	
Banksia oblongifolia											
Banksia serrata					У						
Banksia spinulosa var spinu	ulosa		У	У						у	
Bauera rubioides										у	
Billardiera scandens	У		У	У	У					у	
Blechnum ambiguum			У		у					у	
Blechnum cartilagineum		У			У				У	у	
Boronia ledifolia											
Boronia pinnata											
Bossiaea heterophylla											
Bossiaea obcordata											
Bothriochloa macra									У		
Brachychiton acerifolius					У						
Brachychiton populneus ss	p populneus										
Breynia oblongifolia		У	У		У	У		У	У		
Bursaria spinosa	У		У		у		У	У	У	У	У
Caladenia catenata											
Callicoma serratifolia		У	У	У				У		У	
Callistemon citrinus			У	У	у	У				У	
Callistemon linearifolius	У		_	_	У	У		_			
Callistemon salignus	_		_	_		_		_			
Calochilus campestris											
Calochlaena dubia	У	У			У	У	У	У	У	у	
Calystegia marginata	У				У	У	У		У	У	

	BURROWS	MINGA	BARTON	PIDDING	BURROWS	LAUREL	BARTON	AITCHANDER	MINGA	PIDDING	TYRELL PARK
	2007	2007	2007	2007	2017	2017	2017	2017	2017	2017	2017
Carex appressa									У		
Carex inversa											
Cassine australis var austra	ılis										
Cassinia aculeata				У	У	У	У				
Cassinia longifolia										У	
Cassytha glabella			У	У			У			У	
Cassytha pubescens				У						У	
Casuarina glauca											
Caustis flexuosa											
Cayratia clematidea				У	У		У			У	
Centella asiatica	у		У	У	У	У	У			У	
Ceratopetalum apetalum		У	У		У	У		У			
Ceratopetalum gummiferui	m				У						
Cheilanthes sieberi	у									У	
Chloris truncata											
Chloris ventricosa											
Christella dentata			У	У	у		У	У	У		
Cissus antarctica											
Cissus hypoglauca											
Citriobatus pauciflorus											
Clematis aristata	У			У						У	
Clematis glycinoides	У		У	У	У	_		У		У	
Clerodendrum tomentosum	)		_		У	_	У		У		
Comesperma ericineium											
Commelina cyanea	у	У	У	У	У	У	У	У	У	У	
Convolvulus erubescens	У				У						

	BURROWS	MINGA	BARTON	PIDDING	BURROWS	LAUREL	BARTON	AITCHANDER	MINGA	PIDDING	TYRELL PARK
	2007	2007	2007	2007	2017	2017	2017	2017	2017	2017	2017
Coronidium scorpioides											
Corymbia gummifera		У		У		У					
Cryptocarya glaucescens											
Cryptocarya microneura											
Cryptostylis erecta				У							
Cryptostylis subulata											
Cyathea australis					У		У	У	У		
Cymbopogon refractus										у	
Cyperus gracilis											
Cyperus imbecillis	У										
Cyperus polystachyos			У								
Cyperus tetraphyllus											
Cyperus sanguinolentis							У				
Cyperus usitatus											
Dampiera stricta											
Desmodium rhytidophyllum	)								У		
Desmodium varians	У										
Deyeuxia quadriseta											
Dianella caerulea	У	у	у	У	у	У	У	У	У	у	
Dianella prunina			У	У			У		У	у	У
Dianella revoluta										У	
Dichelachne crinita											
Dichelachne micrantha				_		_					
Dichelachne rara			У								
Dichondra repens	У		У	У	У	У	У			у	У
Digitaria parviflora	У	У	У	У	У					У	

	BURROWS	MINGA	BARTON	PIDDING	BURROWS	LAUREL	BARTON	AITCHANDER	MINGA	PIDDING	TYRELL PARK
	2007	2007	2007	2007	2017	2017	2017	2017	2017	2017	2017
Dillwynia retorta											
Dodonaea triquetra	У	У	У	У	У		У	У	У	У	
Doodia aspera			У				У				
Doodia caudata var caudata	У				У						
Drosera peltata											
Echinopogon caespitosus	У		У		у					У	
Echinopogon ovatus											
Einadia hastata	У	У	У	у	у						
Elaeocarpus reticulatus		У	у	у	у	У	у	У		у	У
Entolasia marginata	У	У	У	у	у		у	У	У	у	У
Entolasia stricta	У		У	У	у		у			у	У
Epacris longifolia											
Epacris microphylla											
Epacris pulchella											
Eragrostis brownii											
Eragrostis lephostachya											
Eucalyptus acmenoides											
Eucalyptus haemastoma											
Eucalyptus paniculata	У				у					У	
Eucalyptus pilularis	У		у	у	у	У	У	У	у	У	
Eucalyptus piperita			У				у	У			
Eucalyptus punctata											У
Eucalyptus racemosa											
Eucalyptus resinifera ssp re	esinifera			У		У	У	У		У	У
Eucalyptus saligna	У				У	У		У		У	

	BURROWS	MINGA	BARTON	PIDDING	BURROWS	LAUREL	BARTON	AITCHANDER	MINGA	PIDDING	TYRELL PARK
	2007	2007	2007	2007	2017	2017	2017	2017	2017	2017	2017
Eucalyptus sparsifolia											
Euchiton involucratus											
Euchiton japonicus							У				
Eupomatia laurina											
Eustrephus latifolius	У	У	У		У		У		У	у	
Exocarpos cupressiformis							У				
Ficus coronata											
Ficus macrophylla									У		
Ficus rubiginosa	У				У			У			
Fieldia australis					У						
Fimbristylis dichotoma											
Gahnia clarkei				У						У	
Gahnia erythrocarpa											
Gahnia melanocarpa									У		
Gahnia sieberiana											
Geitonoplesium cymosum											
Geranium homeanum	у	У	У	У	у	У	У	У	У	у	
Geranium solanderi											
Gleichenia dicarpa											
Glochidion ferdinandi	у		У	У	у	У	У	У	У	у	
Glycine clandestina	У		У		У					У	У
Glycine microphylla	У		У	_	У	_				У	У
Glycine tabacina	_		_	_		_					
Gompholobium latifolium											
Gonocarpus teucrioides											
Goodenia hederacea				У							

	BURROWS	MINGA	BARTON	PIDDING	BURROWS	LAUREL	BARTON	AITCHANDER	MINGA	PIDDING	TYRELL PARK
	2007	2007	2007	2007	2017	2017	2017	2017	2017	2017	2017
Goodenia ovata											
Grammitis billardieri			У								
Grevillea buxifolia				У							
Grevillea linearifolia				У						у	
Grevillea mucronulata											
Grevillea sericea				У						у	
Grevillea speciosa											
Guioa semiglauca					y?				y?		
Hakea dactyloides			У		у						
Hakea salicifolia ssp salicifo	olia	у	У		у						
Hakea sericea			У	У	у		у			у	
Hardenbergia violacea	у		У		у				У	у	
Hibbertia aspera											
Hibbertia bracteata											
Hibbertia linearis											
Hibbertia obtusifolia				У						У	
Hibbertia scandens											
Histiopteris incisa					У			У		У	
Homolanthus populifolius	у	У	У	У	У	У		У	У	У	
Hovea longifolia											
Hydrocotyle sibthorpioides	[=peduncular	ris]		У	У						
Hymenophyllum cupressifo	rme										
Hypolepis muelleri	У		У		У			У			
Imperata cylindrica var major	У			у	у					У	
Indigofera australis					У						

	BURROWS	MINGA	BARTON	PIDDING	BURROWS	LAUREL	BARTON	AITCHANDER	MINGA	PIDDING	TYRELL PARK
	2007	2007	2007	2007	2017	2017	2017	2017	2017	2017	2017
Isolepis inundata											
Isolepis nodosa											
Isopogon anemonifolius				У							
Isopogon anethifolius											
Juncus bufonius										У	
Juncus continuus											
Juncus subsecundus					У			У		У	
Juncus usitatus	у		У		У	У	У				
Kennedia rubicunda	у	У	У		у						
Kunzea ambigua	у		У	У	У					У	
Lachnagrostis filiformis											
Lambertia formosa				У						У	
Lasiopetalum ferrugineum	var. ferrugine	eum		У						У	
Lasiopetalum parviflorum											
Lepidosperma filiforme											
Lepidosperma gunni										У	
Lepidosperma laterale				У	У					У	
Leptocarpus tenax											
Leptomeria acida											
Leptospermum juniperinum	1				у						
Leptospermum parvifolium											
Leptospermum polygalifolio	um ssp polygo	alifolium	У	У		_				У	
Leptospermum trinervium				У						У	
Lepyrodia muelleri											
Lepyrodia scariosa			_			_					
Leucopogon ericoides											

	BURROWS	MINGA	BARTON	PIDDING	BURROWS	LAUREL	BARTON	AITCHANDER	MINGA	PIDDING	TYRELL PARK
	2007	2007	2007	2007	2017	2017	2017	2017	2017	2017	2017
Leucopogon juniperinus	у			у						у	
Leucopogon lanceolatus											
Leucopogon microphyllus v	ar microphyll	us									
Lindsaea linearis	У										
Lindsaea microphylla											
Lissanthe strigosa ssp strig	osa										
Livistona australis					У		У		У		
Lobelia gracilis											
Logania albiflora											
Lomandra cylindrica				У						У	
Lomandra filiformis ssp. co	rreacea			У			У			У	
Lomandra filiformis ssp. filiformis	У				У					У	
Lomandra gracilis			У	У						У	
Lomandra longifolia	У	У	У	У	У	У	У	У	У	У	У
Lomandra micrantha ssp tu	iberculata										
Lomandra obliqua				У							
Lomatia silaifolia			У	У			У			У	
Macadamia tetraphylla					У	У					
Marsdenia rostrata										У	
Marsdenia suaveolens										У	
Maytenis silvestris			_		_	_					_
Melaleuca deanei											
Melaleuca decora					У						
Melaleuca lineariifolia	У		У		У	_					У
Melaleuca nodosa											

	BURROWS	MINGA	BARTON	PIDDING	BURROWS	LAUREL	BARTON	AITCHANDER	MINGA	PIDDING	TYRELL PARK
	2007	2007	2007	2007	2017	2017	2017	2017	2017	2017	2017
Melaleuca quinquenervia						У					
Melaleuca stypheloides						У		У			
Melaleuca thymifolia					У						
Melia azedarach					у			У	У	У	
Melicope micrococca											
Micrantheum ericoides				У	У					У	
Microlaena stipoides var. stipoides	У	У	У	У	у	У	У	У	У	У	У
Mitrasacme polymorpha											
Morinda jasminoides											
Muehlenbeckia gracillima											
Notelaea longifolia	У	У	У	У	У		У		У	У	
Olearia microphylla											
Opercularia aspera				У							
Opercularia varia	У										
Oplismenus aemulus		У	У	У	У	У	У	У			У
Oplismenus imbecillis	У			У	У			У	У	У	У
Oxalis perennens				У			У			У	
Ozothamnus diosmifolius	У		У	У	У		У			У	
Pandorea pandorana	У	У	У	У	У		У	У		У	
Panicum simile	У			У							
Parsonsia straminea											
Parsonsia straminea var sti	raminea										
Paspalidium distans		У	У								
Paspalum distichum											
Passiflora herbertiana ssp l	herbertiana										

	BURROWS	MINGA	BARTON	PIDDING	BURROWS	LAUREL	BARTON	AITCHANDER	MINGA	PIDDING	TYRELL PARK
	2007	2007	2007	2007	2017	2017	2017	2017	2017	2017	2017
Patersonia glabrata											
Patersonia longifolia											
Pellaea falcata var falcata	У		У		У						
Persicaria hydropiper		У	У								
Persicaria lapathifolia			У			У	У		У		
Persoonia lanceolata											
Persoonia levis				У							
Persoonia linearis			У	У						У	
Persoonia pinifolia			У							У	
Petrophile pulchella											
Phebalium squamulosum s	sp squamulos	um									
Phragmites australis											
Phyllanthus gunnii					у						
Phyllanthus hirtellus				У					У		
Phyllota phylicoides											
Pimelea linifolia				У							
Pittosporum revolutum		У					У				
Pittosporum undulatum	У	У	У	У	у	У	У	У	У	У	
Plantago debilis											
Platycerium bifurcatum					у						
Platylobium formosum ssp	formosum		У	У						У	
Platysace linearifolia				У							
Plectranthus parviflorus									У		
Poa affinis			У								
Podocarpus elatus											

	BURROWS	MINGA	BARTON	PIDDING	BURROWS	LAUREL	BARTON	AITCHANDER	MINGA	PIDDING	TYRELL PARK
	2007	2007	2007	2007	2017	2017	2017	2017	2017	2017	2017
Podocarpus spinulosus					у						
Polymeria calycina	у										
Polyscias sambucifolia Short leaflets	У		У	У	У		У	У		У	
Polyscias sambucifolia Long leaflets	У		У	у	У		У		У	У	
Pomaderris discolor	У			у							у
Pomaderris elliptica					у						
Pomaderris lanigera				У						У	
Pomax umbellata											
Poranthera microphylla	У		У								
Prasophyllum brevilabre											
Prasophyllum sp											
Pratia purpurascens	У		У	У	у					У	
Pseuderanthemum variabile	У	У	У		У		У		У	У	У
Psilotum nudum											
Psychotria ioniceroides											
Pteridium esculentum	У		У	У	У		У	У		У	
Pteris tremula											
Pteris vittata			У	У						У	
Pterostylis acuminata											
Pterostylis concinna											
Pterostylis longifolia											
Pterostylis nutans											
Pultenaea daphnoides					у						
Pultenaea elliptica											

	BURROWS	MINGA	BARTON	PIDDING	BURROWS	LAUREL	BARTON	AITCHANDER	MINGA	PIDDING	TYRELL PARK
	2007	2007	2007	2007	2017	2017	2017	2017	2017	2017	2017
Pultenaea flexilis	у		у		у						
Pultenaea hispidula											
Pultenaea stipularis											
Ranunculus plebeius											
Rapanea variabilis		У					У	У	У		
Rhodamnia rubescens											
Rhytidosporum procumben	S										
Ricinocarpos pinifolius											
Ripogonum album											
Rubus parvifolius											
Rubus rosifolius											
Rumex brownii					У	У				У	
Sarcopetalum harveyanum											
Schizomeria ovata											
Schoenus apogon											
Schoenus melanostachys			У								
Senecio diaschides											
Senecio hispidulus var. hispidulus	У		У	У	у						
Sigesbeckia orientalis ssp orientalis	У	У	У		У	У	У	У	У	У	
Smilax australis					у						
Smilax glyciphylla			У				У			У	
Solanum aviculare	У	У		У	У			У			
Solanum prinophyllum											
Sparganium subglobosum											

	BURROWS	MINGA	BARTON	PIDDING	BURROWS	LAUREL	BARTON	AITCHANDER	MINGA	PIDDING	TYRELL PARK
	2007	2007	2007	2007	2017	2017	2017	2017	2017	2017	2017
Sporobolis creber											
Sporobolus virginicus var vi	irginicus										
Stephania japonica var disc	color										
Sticherus flabellatus											
Stylidium graminifolium											
Stylidium productum											
Suaeda australis	У										
Styphelia tubiflora											
Syncarpia glomulifera	У	У	У	У	У	У	У	у	У	У	У
Syzygium australe					у						
Tetragonia tetragonoides								у			
Tetraria capillaris											
Tetrarrhena juncea											
Themeda australis	У			У						У	
Trema tomentosa var. aspera	У		У		У	У		У		У	
Tricoryne simplex				У							
Tristaniopsis laurina		У			У	У			У		У
Trochocarpa laurina											
Tylophora barbata	У				У					У	
Typha orientalis											
Velleia lyrata											
Veronica plebeia	У	У	У	У	У		У	У			
Viola hederacea									У		
Wahlenbergia communis					У						
Wahlenbergia gracilis	У		у				У				

	BURROWS	MINGA	BARTON	PIDDING	BURROWS	LAUREL	BARTON	AITCHANDER	MINGA	PIDDING	TYRELL PARK
	2007	2007	2007	2007	2017	2017	2017	2017	2017	2017	2017
Woolsia pungens											
Xanthorrhoea arborea			У				У				
Xanthorrhoea media ssp. m	nedia										
Xanthorrhoea minor				У						У	
Xanthorrhoea resinifera											
Xanthosia pilosa											
Xanthosia tridentata											
Xylomelum pyriforme					У		У			У	
Xyris gracilis ssp gracilis											
Zieria pilosa											
Zieria smithii	У	У	У	У	У		У		У	У	
	84	42	98	91	115	42	67	50	50	108	20

# 3.3.2 Introduced flora

	BURROWS	MINGA	BARTON	PIDDING	BURROWS	LAUREL	BARTON	AITCHANDER	MINGA	PIDDING
	2007	2007	2007	2007	2017	2017	2017	2017	2017	2017
Acacia baileyana					у					
Acacia podalyriifolia										
Acer pseudoplanatus					У				У	
Acetosa sagittata							У	У	У	У
Agapanthus praecox					у	У				У
Ageratina adenophora					у		У	У	У	У
Ageratina riparia										
Ailanthus altissima										
Alstroemeria psittacina					у				у	

	BURROWS	MINGA	BARTON	PIDDING	BURROWS	LAUREL	BARTON	AITCHANDER	MINGA	PIDDING
	2007	2007	2007	2007	2017	2017	2017	2017	2017	2017
Amaranthus viridis					У		У			
Anagalis arvensis							У			У
Andropogon virginicus										У
Anredera cordifolia					у	У	У	У	У	У
Araucaria heterophylla									У	
Araujia sericifera							У		У	
Arctotheca calendula							У			
Asparagus aethipicus						У	У		У	У
Asparagus asparagoides					У					У
Asparagus plumosus										
Axonopus fissifolius									У	
Bidens pilosa					У	У	У	У	У	У
Bidens subalternans										
Brassica fruticulosa										
Briza maxima										
Briza subaristata										у
Bromus catharticus					У	У	У	У		
Bromus mollis										
Canna sp					У	У		У		
Cardamine hirsuta					У		У	У		
Cardiospermum grandiflorui	m				У	У		У	У	у
Casuarina										
cunninghamiana										
Celtis occidentalis							У			
Centaurium sp										У
Cerastium glomeratum							У			
Cestrum parqui					У		У	У		У

	BURROWS	MINGA	BARTON	PIDDING	BURROWS	LAUREL	BARTON	AITCHANDER	MINGA	PIDDING
	2007	2007	2007	2007	2017	2017	2017	2017	2017	2017
Chenopodium album										
Chloris gayana										
Chlorophytum comosum							У	У	У	У
Chrysanthemum sp							У			
Cinnamomum camphora					у		У	У	У	У
Cirsium vulgare						У		У		У
Colocasia esculenta								У		
Conyza sp					У	У	У	У	У	У
Cordyline petiolaris										
Cordyline stricta									У	
Cortaderia selloana										
Corymbia maculata						У				У
Cotoneaster glaucophylla										У
Crassocephalum crepidioides	S						У	У	У	
Crassula ovata										
Crocosmia x crocosmiiflora										
Cupressus sempervirens						У				
Cynodon dactylon							У			У
Cyperus alternifolius							У			
Cyperus brevifolius							У			
Cyperus congestus					У	У		У		
Cyperus rotundatus										
Cytisus scoparius										У
Delairea odorata								У		
Digitaria ciliaris					У	У				
Echinochloa crus-galli										
Ehrharta erecta	_				У	У	У	У	У	У

	BURROWS	MINGA	BARTON	PIDDING	BURROWS	LAUREL	BARTON	AITCHANDER	MINGA	PIDDING
	2007	2007	2007	2007	2017	2017	2017	2017	2017	2017
Eleusine indica					У		У			
Eleusine tristachya						У				
Erigeron karvinskianus							У	У	У	
Eriobotrya japonica					у			У		у
Eragrostis curvula										у
Erythrina x sykesii								У		
Eucalyptus scias										
Euphorbia peplus					у	У		У	У	
Ficus elastica								у		
Freesia sp										у
Fumaria capreolata					у	У	У	У		у
Galinsolga parviflora						У		У		
Galium aparine					у	У		У	У	
Gamochaeta calviceps					у	У	У	У	У	у
Genista monspessulana										
Gomphocarus fruticosus							У			
Grevillea robusta					У			У	У	
Hedera helix					У	У	У	У	У	
Hedychium gardnerianum					У		У			
Hypericum perforatum										
Hypochaeris radicata						У	У		У	у
Ilex aquifolium										
Ipomea cairica						У				
Ipomea indica							У	У		у
Ixia polystachya										
Jacaranda mimosifolia								У	У	
Jasminium polyanthum					У	У				

	BURROWS	MINGA	BARTON	PIDDING	BURROWS	LAUREL	BARTON	AITCHANDER	MINGA	PIDDING
	2007	2007	2007	2007	2017	2017	2017	2017	2017	2017
Lagerstroemia sp								У		
Lamium amplexicaule								У		
Lantana camara					У	У	У	У	У	У
Ligustrum lucidum					у	У	У	У		У
Ligustrum sinense					у	У	У	У		У
Lonicera japonica							У			У
Lophostemon confertus										У
Malva sylvestris										
Megathyrus maximus						У				
Melia azedarach										У
Modiola caroliniana					у	У	У			
Monstera deliciosa					У	У		У	У	
Morus albus					у		У		У	
Musa sp							У	У	У	
Nandina domestica					у		у			У
Nasturtium officinale										
Nephrolepis cordifolia					у		У	У	У	У
Nothoscordum borbonicum					У					
Ochna serrulata					у		у		У	У
Olea europaea ssp europaea										
Oxalis articulata					у			У		
Oxalis pes-caprae								У	У	У
Parietaria judaica						У				
Paspalum dilatatum										У
Paspalum quadrifarium										у
Paspalum scrobiculatum										

	BURROWS	MINGA	BARTON	PIDDING	BURROWS	LAUREL	BARTON	AITCHANDER	MINGA	PIDDING
	2007	2007	2007	2007	2017	2017	2017	2017	2017	2017
Paspalum urvillei					У	У				
Passiflora edulis									У	
Passiflora suberosa					У					
Passiflora subpeltata					У					
Passiflora tarminiana					У					
Pavonia hastata										
Cenchrus [=Pennisetum] clai	ndestinus [=cl	landestinur	n]		У	У	У	У		у
Pellaea viridis var viridis					У					
Phoenix canariensis					У	У	У		У	у
Phyllostachys sp								У		
Phytolucca octandra										
Plantago lanceolata					у	У	У	У		у
Plantago major							У			
Platanus x acerifolia						У				
Poa annua					У					
Polycarpon tetraphyllum						У				
Populus nigra										
Portuluca oleracea										
Potentilla indica							У	У		
Ranunculus repens								У		
Ricinus communis							У			
Rubus fruticosus species agg	gregate					У				у
Rumex conglomeratus							У			
Rumex obtusifolia							У	У		
Salix babylonica										
Sedum sp										
Senecio madagascariensis							У			

	BURROWS	MINGA	BARTON	PIDDING	BURROWS	LAUREL	BARTON	AITCHANDER	MINGA	PIDDING
	2007	2007	2007	2007	2017	2017	2017	2017	2017	2017
Senecio vulgaris										
Senna pendula var					У	У	У		У	У
glabrata										
Setaria geniculata							У			У
Setaria palmifolia							У	У	У	
Sida rhombifolia					У	У	у	У	У	У
Solanum linnaeanum										
Solanum mauritianum					у	У	У	У		
Solanum nigrum					у		У	У	У	У
Soliva sessilis					У	У		У		
Sonchus asper							У			
Sonchus oleraceus					у	У		У		У
Sporobolus africanus						У	у		У	У
Stachys arvensis							у			
Stellaria media					у		у	У		У
Stenotaphrum					у					у
secundatum										
Strelitzia sp									У	
Syngonium podophyllum					у					
Tagestes minuta						У	У			
Taraxacum sp						У	У	У	У	У
Tecoma capensis										
Thunbergia alata										
Tradescantia albiflora					у	У	у	у	У	у
Trifolium repens					у	У	у			
Tropaeolum majus					у	У				
Ulmus parvifolia						У			У	

	BURROWS	MINGA	BARTON	PIDDING	BURROWS	LAUREL	BARTON	AITCHANDER	MINGA	PIDDING
	2007	2007	2007	2007	2017	2017	2017	2017	2017	2017
Verbena bonariensis					у		У			У
Verbena officinalis										У
Viccia sp					у	У				
Vinca major					У					
Wisteria sinensis									У	
					64	51	66	56	44	57

# 3.4 Field of Mars Reserve flora observations

#### 3.4.1 Native flora

3.4.1 Native flora	FON4 2000	FON4 2047
A	FOM 2006	FOM 2017
Acacia binervia		
Acacia brownii	У	
Acacia decurrens		У
Acacia echinula		У
Acacia falcata	У	У
Acacia fimbriata		У
Acacia floribunda	У	У
Acacia implexa		
Acacia linifolia	У	У
Acacia longifolia	У	У
Acacia melanoxylon		
Acacia myrtifolia	У	У
Acacia parramattensis	У	У
Acacia stricta	У	
Acacia suaveolens	У	у
Acacia terminalis	У	у
Acacia ulicifolia	У	у
Acianthus fornicatus	У	у
Acmena smithii	У	У
Acrotriche divaricata		
Actinotus helianthi	У	У
Actinotus minor	У	У
Adiantum aethiopicum	У	У
Adiantum hispidulum		
Aegiceras corniculatum	У	У
Alectryon subcinereus		
Allocasuarina littoralis	У	У
Allocasuarina torulosa	У	У
Alocasia brisbanensis	У	У
Alocasia brisbanensis		
Alternanthera denticulata	У	у
Amperea xiphoclada var papillata	У	у
Aneilema acuminatum		
Angophora bakeri	У	у
Angophora costata	у	У
Angophora floribunda		у
Angophora hispida		
Anisopogon avenaceus	у	у
Aotus ericoides		-
Aphanopetalum resinosum		
		1

	FOM 2006	FOM 2017
Aristida ramosa var ramosa	у	У
Aristida vagans	у	у
Aristida warburgii		-
Arthropodium milleflorum		
Asplenium australasicum	у	у
Asplenium flabellifolium	у	у
Astrotricha floccosa		
Astrotricha longifolia		
Austrodanthonia fulva		
Austrodanthonia pilosa	У	у
Austrodanthonia racemosa		
Austromyrtus tenuifolia	У	У
Austrostipa pubescens	У	У
Austrostipa ramossissima	У	
Austrostipa rudis ssp nervosa		
Avicennia marina var australasica	У	У
Backhousia myrtifolia		
Baeckea linifolia	У	У
Banksia ericifolia var ericifolia	у	У
Banksia integrifolia		
Banksia marginata	у	У
Banksia oblongifolia	у	У
Banksia serrata	У	У
Banksia spinulosa var spinulosa	У	У
Bauera rubioides	У	У
Baumea juncea	У	У
Billardiera scandens	У	У
Blechnum ambiguum		У
Blechnum cartilagineum	У	У
Boronia ledifolia	У	
Boronia pinnata		
Bossiaea heterophylla	У	
Bossiaea obcordata	У	У
Bossiaea scolopendria	У	У
Bothriochloa macra	У	У
Brachychiton acerifolius		У
Brachychiton populneus ssp populneus		
Brachyloma daphnoides		У
Breynia oblongifolia	у	У
Breynia oblongifolia		У
Brunoniella pumilio		У
Burchardia umbellata	У	У
Bursaria spinosa	У	У

	FOM 2006	FOM 2017
Caesia sp		у
Caladenia catenata	у	
Callicoma serratifolia	у	у
Callistemon citrinus	у	У
Callistemon linearis	у	У
Callistemon salignus	у	У
Calochilus campestris	?	
Calochlaena dubia	у	У
Calystegia marginata		У
Carex breviculmis		У
Carex inversa	у	У
Cassine australis var australis		
Cassinia aculeata	у	У
Cassinia longifolia		
Cassytha glabella	у	У
Cassytha pubescens	у	У
Casuarina glauca	У	У
Caustis flexuosa	У	У
Cayratia clematidea	У	У
Centella asiatica	У	У
Ceratopetalum apetalum	у	У
Ceratopetalum gummiferum	У	У
Cheilanthes distans	У	
Cheilanthes sieberi	у	У
Christella dentata	у	У
Cissus antarctica		
Cissus hypoglauca		
Citriobatus pauciflorus		
Clematis aristata	У	
Clematis glycinoides	у	У
Clerodendrum tomentosum		У
Comesperma ericineium		
Commelina cyanea	У	У
Convolvulus erubescens		
Correa reflexa var reflexa	у	У
Corymbia gummifera	у	У
Cryptocarya glaucescens		
Cryptocarya microneura		
Cryptostylis erecta	у	У
Cryptostylis subulata	у	У
Cyathea australis	у	У
Cyathochaeta diandra		У
Cymbopogon refractus		У

	FOM 2006	FOM 2017
Cyperus gracilis	У	у
Cyperus imbecillis	У	
Cyperus polystachyos	У	у
Cyperus sphaeroides		
Cyperus tetraphyllus		
Dampiera stricta	У	у
Daviesia ulicifolia	У	у
Desmodium rhytidophyllum		у
Deyeuxia quadriseta	У	
Dianella caerulea	У	у
Dianella prunina		
Dianella revoluta	У	У
Dichelachne crinita		
Dichelachne micrantha	У	У
Dichelachne rara	У	У
Dichondra repens	У	У
Digitaria parviflora	У	У
Dillwynia retorta	У	У
Dipodium variegatum	?	
Dodonaea triquetra	У	У
Doodia aspera		
Doodia caudata var caudata	У	У
Drosera auriculata	У	
Drosera peltata		
Echinopogon caespitosus	У	У
Echinopogon ovata	У	У
Einadia hastata	У	У
Elaeocarpus reticulatus	У	У
Entolasia marginata	У	У
Entolasia stricta	У	У
Epacris microphylla	У	
Epacris pulchella	У	У
Epacris purpurascens var purpurascens	У	У
Epaltes australis	У	у
Eragrostis brownii	у	У
Eragrostis lephostachya		у
Eucalyptus acmenoides	у	У
Eucalyptus globoidea		у
Eucalyptus haemastoma	у	У
Eucalyptus oblonga	у	У
Eucalyptus paniculata		
Eucalyptus pilularis	у	У
Eucalyptus piperita	У	У

	FOM 2006	FOM 2017
Eucalyptus punctata	у	У
Eucalyptus racemosa	У	У
Eucalyptus resinifera ssp resinifera	У	У
Eucalyptus saligna	У	У
Eucalyptus sclerophylla		У
Eucalyptus sieberi		У
Euchiton involucratus		У
Eupomatia laurina		
Eustrephus latifolius	У	У
Exocarpos cupressiformis	У	У
Ficus coronata		У
Ficus macrophylla	У	У
Ficus rubiginosa		У
Fimbristylis dichotoma		
Gahnia clarkei	У	У
Gahnia erythrocarpa	у	
Gahnia melanocarpa		
Gahnia sieberiana	У	У
Geitonoplesium cymosum		
Geranium homeanum	У	У
Geranium solanderi		
Gleichenia dicarpa	У	У
Gleichenia microphylla	У	
Glochidion ferdinandi	У	У
Glycine clandestina	У	У
Glycine microphylla	У	У
Glycine tabacina		У
Gompholobium glabratum	У	
Gompholobium latifolium	У	
Gompholobium pinnatum	У	У
Gonocarpus tetragynus		У
Gonocarpus teucrioides	У	У
Goodenia bellidifolia		У
Goodenia hederacea ssp hederacea	У	У
Goodenia heterophylla ssp heterophylla	у	
Grevillea buxifolia	у	У
Grevillea linearifolia		
Grevillea mucronulata	у	
Grevillea sericea	У	У
Grevillea speciosa		
Guioa semiglauca		
Haemodorum planifolium	У	
Hakea dactyloides		

	FOM 2006	FOM 2017
Hakea salicifolia ssp salicifolia	у	У
Hakea sericea	у	У
Hardenbergia violacea	у	У
Hibbertia aspera	у	У
Hibbertia bracteata		
Hibbertia dentata	у	У
Hibbertia empetrifolia		У
Hibbertia fasciculata	У	
Hibbertia linearis	У	
Hibbertia nitida		У
Hibbertia riparia	У	У
Hibbertia scandens		
Histiopteris incisa	у	У
Homolanthus populifolius		у
Hovea linearis	у	у
Hovea longifolia		
Hydrocotyle peduncularis	У	У
Hydrocotyle tripartita	У	У
Hymenophyllum cupressiforme		
Hypolepis muelleri	У	У
Imperata cylindrica var major	У	У
Indigofera australis		У
Isolepis cernua	У	
Isolepis inundata	У	У
Isopogon anemonifolius	У	У
Isopogon anethifolius		
Juncus continuus	У	У
Juncus kraussii	У	У
Juncus subsecundus		У
Juncus usitatus	У	У
Kennedia prostrata		У
Kennedia rubicunda	У	У
Kunzea ambigua	У	У
Lachnagrostis filiformis	У	
Lambertia formosa	у	У
Lasiopetalum ferrugineum var.	у	у
ferrugineum		
Lasiopetalum parviflorum		
Lastreopsis decomposita	У	
Laxmannia gracilis	У	
Lepidosperma elatius		У
Lepidosperma filiforme		У
Lepidosperma gunni	У	У
Lepidosperma laterale	У	У

	FOM 2006	FOM 2017
Leptocarpus tenax	у	
Leptomeria acida	-	
Leptospermum arachnoides	у	у
Leptospermum parvifolium	У	У
Leptospermum polygalifolium ssp	у	У
polygalifolium		
Leptospermum trinervium	у	У
Lepyrodia muelleri		
Lepyrodia scariosa	у	У
Leucopogon ericoides	У	У
Leucopogon juniperinus	У	У
Leucopogon lanceolatus		У
Leucopogon microphyllus var microphy	llus	
Lindsaea linearis		У
Lindsaea microphylla	У	У
Livistona australis	У	У
Lobelia alata	У	
Lobelia dentata	у	
Lobelia gracilis	у	
Logania albiflora	у	у
Lomandra cylindrica	у	
Lomandra filiformis ssp. correacea	у	у
Lomandra filiformis ssp. filiformis	у	у
Lomandra gracilis	У	У
Lomandra longifolia	у	У
Lomandra micrantha ssp tuberculata		
Lomandra multiflora ssp multiflora	у	у
Lomandra obliqua	У	У
Lomatia silaifolia	У	У
Marsdenia suaveolens	У	У
Maytenis silvestris	,	
Melaleuca deanei		
Melaleuca decora	у	у
Melaleuca ericifolia	У	у
Melaleuca lineariifolia	У	у
Melaleuca nodosa	У	У
Melaleuca quinquenervia	,	у
Melaleuca stypheloides	у	у
Melaleuca thymifolia	-	
Melia azedarach		у
Melicope micrococca		-
Micrantheum ericoides	у	у
Microlaena stipoides var. stipoides	у	у
Mirbelia rubiifolia	У	У

	FOM 2006	FOM 2017
Mitrasacme polymorpha	у	
Gynochthodes [=Morinda] jasminoides		у
Monotoca scoparia		у
Muehlenbeckia gracillima		
Notelaea longifolia	У	у
Olearia microphylla	У	у
Omalanthus nutans	У	
Opercularia aspera	У	У
Opercularia varia	У	У
Oplismenus aemulus	У	у
Oplismenus imbecillis	У	у
Oxalis exilis		у
Oxalis perennens		у
Ozothamnus diosmifolius	у	У
Pandorea pandorana	У	у
Panicum simile	у	у
Parsonsia straminea		
Parsonsia straminea var straminea		
Paspalidium distans		у
Passiflora herbertiana ssp herbertiana		
Patersonia glabrata		
Patersonia longifolia		
Patersonia sericea	У	
Pellaea falcata var falcata	У	У
Persicaria decipiens	У	У
Persicaria hydropiper	У	
Persicaria lapathifolia	У	У
Persicaria strigosa	У	У
Persoonia lanceolata	У	У
Persoonia levis	У	У
Persoonia linearis	У	У
Persoonia mollis		У
Persoonia pinifolia	у	У
Petrophile pulchella		у
Phebalium squamulosum ssp squamulos	sum	
Phragmites australis	у	У
Phyllanthus hirtellus	у	У
Phyllota phylicoides	у	
Pimelea curviflora var curviflora	у	
Pimelea linifolia ssp linifolia	у	У
Pittosporum revolutum		У
Pittosporum undulatum	у	У
Plantago debilis		

	FOM 2006	FOM 2017
Platycerium bifurcatum ssp bifurcatum	у	у
Platylobium formosum ssp formosum	у	у
Platysace lanceolata	у	у
Platysace linearifolia	у	у
Plectranthus parviflorus	у	у
Poa affinis	у	у
Poa labillardieri	у	
Poa sieberiana		у
Podocarpus elatus		у
Podocarpus spinulosus		
Polymeria calycina		
Polyscias sambucifolia	У	У
Pomaderris discolor	у	у
Pomaderris elliptica	У	У
Pomaderris lanigera	У	У
Pomax umbellata	У	У
Poranthera microphylla		
Prasophyllum brevilabre		
Prasophyllum sp	?	
Pratia purpurascens	У	У
Pseuderanthemum variabile	У	У
Psilotum nudum		
Psychotria ioniceroides		
Pteridium esculentum	У	У
Pteris tremula		У
Pteris umbrosa	У	У
Pterostylis acuminata		
Pterostylis concinna	У	
Pterostylis longifolia		
Pterostylis nutans		
Pultenaea daphnoides	У	У
Pultenaea elliptica [= P. tuberculata]		
Pultenaea flexilis	У	У
Pultenaea microphylla		У
Pultenaea paleacea	У	
Pultenaea retusa	У	У
Pultenaea stipularis		
Pultenaea tuberculata		у
Pultenaea villosa	У	у
Pyrrosia rupestris	У	
Ranunculus plebeius		у
Rapanea variabilis		
Rhodamnia rubescens		

	FOM 2006	FOM 2017
Rhytidosporum procumbens		
Ricinocarpos pinifolius	У	
Ripogonum album		
Rubus parvifolius		У
Rubus rosifolius		
Rumex brownii	У	У
Samolus repens	у	У
Sarcopetalum harveyanum		У
Schizomeria ovata		
Schoenus apogon	у	У
Schoenus melanostachys	у	У
Senecio diaschides		У
Senecio hispidulus var. hispidulus	у	у
Sigesbeckia orientalis ssp orientalis	У	У
Smilax australis		
Smilax glyciphylla	у	У
Solanum aviculare		У
Solanum prinophyllum		
Sparganium subglobosum	У	У
Sphaerolobium vimineum	У	
Sporobolis creber		У
Sporobolus virginicus var virginicus	У	У
Stephania japonica var discolor		
Sticherus flabellatus	У	У
Stylidium graminifolium	У	У
Stylidium productum		
Styphelia longifolia	У	У
Styphelia triflora	У	У
Styphelia tubiflora		
Syncarpia glomulifera	У	У
Syzygium australe		
Telopea speciosissima	У	У
Tetragonia tetragonoides	У	У
Tetraria capillaris	У	
Tetrarrhena juncea	У	
Themeda australis	у	У
Trachymene incisa ssp incisa		
Trema tomentosa var. aspera		
Tricoryne simplex	у	У
Tristaniopsis laurina	у	У
Trococarpa laurina		
Tylophora barbata	у	
Typha orientalis	у	У

	FOM 2006	FOM 2017
Veronica plebeia	У	У
Viola betonicifolia		У
Viola hederacea		У
Wahlenbergia communis		
Wahlenbergia gracilis	У	У
Woolsia pungens	У	У
Xanthorrhoea arborea	У	У
Xanthorrhoea media ssp. media	У	У
Xanthorrhoea minor	У	У
Xanthorrhoea resinifera		
Xanthosia pilosa	У	У
Xanthosia tridentata	У	У
Xylomelum pyriforme	У	У
Xyris gracilis ssp gracilis		
Zieria laevigata	У	
Zieria pilosa	У	У
Zieria smithii	У	У
	285	298

# 3.4.2 Introduced flora

	FOM 2007	FOM 2017
Acacia podalyriifolia		
Acer pseudoplanatus		
Acetosa sagittata		У
Agapanthus praecox		У
Ageratina adenophora		у
Ageratina riparia		
Ailanthus altissima		
Alstroemeria psittacina		у
Amaranthus viridis		
Anagalis arvensis		у
Andropogon virginicus		у
Anredera cordifolia		У
Araucaria heterophylla		
Araujia sericifera		у
Asparagus aethipicus		У
Asparagus asparagoides		
Asparagus plumosus		
Bidens pilosa		У
Bidens subalternans		У
Brassica fruticulosa		
Briza maxima		
Bromus catharticus		
Bromus mollis		

	FOM 2007	FOM 2017
Cardamine hirsuta		у
Cardiospermum grandiflorum		У
Casuarina cunninghamiana		
Celtis occidentalis		
Cerastium glomeratum		У
Cestrum parqui		У
Chenopodium album		
Chloris gayana		у
Chlorophytum comosum		У
Cinnamomum camphora		у
Cirsium vulgare		у
Colocasia esculenta		У
Conyza sp		у
Cordyline petiolaris		
Cordyline stricta		
Cortaderia selloana		
Corymbia maculata		
Cotoneaster glaucophylla		
Crassocephalum crepidioides		
Crassula ovata		
Crocosmia x crocosmiiflora		
Cynodon dactylon		у
Cyperus alternifolius		
Cyperus brevifolius		
Cyperus congestus		
Cyperus eragrostis		У
Cyperus rotundatus		
Delairea odorata		у
Digitaria ciliaris		
Echinochloa crus-galli		
Ehrharta erecta		У
Eleusine indica		
Eragrostis curvula		у
Eriobotrya japonica		
Erythrina x sykesii		У
Eucalyptus scias		
Euphorbia peplus		У
Ficus elastica		
Freesia sp		У
Fumaria capreolata		у
Galinsolga parviflora		у
Galium aparine		у
Gamochaeta calviceps		У

	FOM 2007	FOM 2017
Genista monspessulana		
Grevillea robusta		
Hedera helix		
Hedychium gardnerianum		У
Hirschfeldia incana		У
Hypericum perforatum		
Hypochaeris radicata		У
Ilex aquifolium		
Ipomea cairica		У
Ipomea indica		У
Jacaranda mimosifolia		
Jasminium polyanthum		
Lamium amplexicaule		
Lantana camara		у
Ligustrum lucidum		у
Ligustrum sinense		у
Lonicera japonica		У
Malva sylvestris		
Megathyrus maximus		
Melinus repens		У
Modiola caroliniana		У
Monstera deliciosa		
Morus albus		У
Musa sp		
Nandina domestica		У
Narcissus jonquilla		У
Nasturtium officinale		
Nephrolepis cordifolia		У
Nothoscordum borbonicum		У
Ochna serrulata		У
Olea europaea ssp europaea		У
Oxalis articulata		
Oxalis pes-caprae		У
Parietaria judaica		У
Paspalum dilatatum		У
Paspalum scrobiculatum		
Paspalum urvillei		У
Passiflora edulis		у
Passiflora subpeltata		
Pavonia hastata		у
Cenchrus [=Pennisetum] clandestinus [=clandestinum]		у
Pellaea viridis var viridis		У
Phoenix canariensis		У

	FOM 2007	FOM 2017
Phyllostachys aureus		
Phytolucca octandra		
Plantago lanceolata		у
Plantago major		У
Populus nigra		
Portuluca oleracea		
Prunella vulgaris		у
Ricinus communis		
Rubus fruticosus species aggregate		У
Rumex conglomeratus		
Rumex obtusifolia		
Salix babylonica		
Sedum sp		
Senecio madagascariensis		у
Senecio vulgaris		
Senna pendula var glabrata		у
Setaria geniculata		У
Setaria palmifolia		У
Sida rhombifolia		у
Solanum linnaeanum		-
Solanum mauritianum		у
Solanum nigrum		у
Soliva sessilis		У
Sonchus asper		
Sonchus oleraceus		У
Sporobolus africanus		У
Stachys arvensis		У
Stellaria media		У
Stenotaphrum secundatum		
Strelitzia sp		
Tagetes sp		У
Taraxacum sp		У
Tecoma capensis		
Thunbergia alata		
Tradescantia albiflora		У
Trifolium album		
Tropaeolum majus		
Ulmus sp		
Verbena bonariensis		у
Verbena officinalis		у
Viccia sp		
Wisteria sinensis		
		81

# 4 APPENDIX 4: GROUND TRUTHING OF VEGETATION COMMUNITIES

# 4.1 CHANGES IN NOMENCLATURE FOR VEGETATION COMMUNITIES

CODE	SYDNEY METRO CMA	SYDNEY	OEH STATEWIDE VEGETATION
	VEGETATION MAP	METROPOLITAN	MAPPING
	UNITS	UPDATED MAP UNITS	PLANT COMMUNITY TYPES
S_DSF04	2007: S_DSF04 Coastal	2013: Coastal Enriched	2017: PCT#1776 Smooth-barked
	Enriched Sandstone	Sandstone Dry Forest	Apple - Red Bloodwood open
	Sheltered Forest		forest on enriched sandstone
			slopes around Sydney and the
			Central Coast
S_DSF09	2007: S_DSF09 Coastal	2013: Coastal Sandstone	2017: PCT#1250 Sydney
	Sandstone Sheltered	Gully Forest	Peppermint-Smooth-barked
	Peppermint-Apple		Apple-Red Bloodwood shrubby
	Forest		open forest on slopes of moist
			sandstone gullies, eastern Sydney
			Basin
S_DSF10	2007: S_DSF10	2013: unchanged	2017: PCT#1782 Dwarf Apple -
	Hornsby Enriched		Broad-leaved Scribbly Gum -
	Sandstone Exposed		Sydney Peppermint low open
	Woodland		woodland on sandstone ridges
			with subtle enrichement in
0.5500		2040	northern Sydney
S_RF02	2007: S_RF02 Coastal	2013: unchanged	2017: PCT#1828 Coastal
	Sandstone Gallery		Sandstone Gallery Rainforest
C 14/CF04	Rainforest	2042	2047 PCT#4227 C. dec. Pl
S_WSF01	2007: S_WSF01 Blue	2013: unchanged	2017: PCT#1237 Sydney Blue
	Gum High Forest		Gum-Blackbutt-Smooth-barked
			Apple moist shrubby open forest
			on shale ridges of the Hornsby
C MCEO3	2007. C WCF02	2012:	Plateau, Sydney Basin 2017: PCT#1841 Smooth-barked
S_WSF02	2007: S_WSF02 Coastal Enriched	2013: unchanged	
	Sandstone Moist		Apple-Blackbutt-Peppermint moist
			shrubby forest in sandstone gulies
	Forest		forests on coastal plateaux of the
S_WSF06	2007: S_WSF06	2013: unchanged	Sydney Basin 2017: PCT# 1845 Coastal Shale
3_003500	Coastal Shale	ZOIS. UIICHANGEU	Sandstone Forest
	Sandstone Forest		Sanustone Forest
S WSF09	2007: S WSF09	2013: unchanged	2017: PCT#1281 Turpentine-Grey
3_VV3FU9	Sydney Turpentine	ZOIS. UIICHANGEU	Ironbark open forest on shale in
	Ironbark Forest		the Sydney Basin
	HOHDAIK FOIESL		the syuney basin

### 5 TERRYS CREEK CORRIDOR

# 5.1 LUCKNOW/SOMERSET (DETAILED SURVEY QUADRAT)

### S\_DSF04

- 2007: S\_DSF04 Coastal Enriched Sandstone Sheltered Forest
- 2013: Coastal Enriched Sandstone Dry Forest
- 2017: PCT#1776 Smooth-barked Apple Red Bloodwood open forest on enriched sandstone slopes around Sydney and the Central Coast

SOMERSET/LUCKNOW (TERRYS)		2007	2017	S_DSF04
Acacia fimbriata	small shrub	0	1	
Acacia longifolia	tall shrub	3	3	uninformative
Acacia ulicifolia	small shrub	1	2	diagnostic
Actinotus minor	forb	3	0	
Angophora hispida	tree	2	2	
Anisopogon avenaceus	graminoid	3	2	
Aotus ericoides	small shrub	1	0	
Astrotricha longifolia	small shrub	3	3	
Banksia ericifolia	small shrub	2	0	
Banksia marginata	tall shrub	1	1	
Banksia oblongifolia	tall shrub	1	1	
Banksia spinulosa var spinulosa	small shrub	3	2	constant
Billardiera scandens	scrambler/vine	1	2	diagnostic
Boronia ledifolia	forb	3	3	
Boronia pinnata	forb	1	1	
Bossiaea heterophylla	small shrub	3	1	
Bossiaea obcordata	small shrub	3	2	diagnostic
Cassytha glabella	scrambler/vine	3	3	uninformative
Cryptostylis erecta	forb	3	2	
Dampiera stricta	forb	1	0	
Dianella caerulea var producta	graminoid	2	3	diagnostic
Dianella prunina	graminoid	1	1	
Dillwynia retorta	small shrub	3	2	uninformative
Dodonaea triquetra	small shrub	3	3	diagnostic
Elaeocarpus reticulatus	tall shrub	1	2	diagnostic
Entolasia stricta	graminoid	5	6	diagnostic
Epacris microphylla	small shrub	0	1	
Epacris pulchella	small shrub	1	1	diagnostic
Eucalyptus piperita	tree	1	2	diagnostic
Gahnia erythrocarpa	graminoid	1	1	
Glochidion ferdinandi	tall shrub	1	0	
Glycine microphylla	scrambler/vine	0	1	
Goodenia sp	forb	1	1	diagnostic
Grevillea buxifolia	small shrub	3	2	uninformative

Grevillea linearifolia	small shrub	2	2	diagnostic
Hakea dactyloides	small shrub	1	1	uninformative
Hakea sericea	small shrub	3	3	diagnostic
Hibbertia aspera	forb	1	2	uninformative
Hibbertia bracteata	forb	1	1	
Isopogon anemonifolius	small shrub	1	0	
Kunzea ambigua	small shrub	3	3	uninformative
Lambertia formosa	small shrub	1	2	uninformative
Lasiopetalum ferrugineum var. ferrugineum	small shrub	1	2	uninformative
Lepidosperma gunni	graminoid	1	1	diagnostic
Lepidosperma laterale	graminoid	1	1	diagnostic
Leptospermum trinervium	small shrub	1	3	diagnostic
Leptospermum polygalifolium	small shrub	4	3	uninformative
Lepyrodia scariosa	graminoid	5	5	uninformative
Leucopogon ericoides	small shrub	1	2	uninformative
Leucopogon microphyllus var microphyllus	small shrub	1	1	
Lindsaea microphylla	fern	1	2	
Lomandra filiformis ssp coriacea	graminoid	1	0	
Lomandra cylindrica	graminoid	3	2	uninformative
Lomandra gracilis	graminoid	3	2	diagnostic
Lomandra longifolia	graminoid	3	3	diagnostic
Lomandra obliqua	graminoid	1	2	diagnostic
Lomatia silaifolia	small shrub	1	1	diagnostic
Micrantheum ericoides	forb	2	2	
Microlaena stipoides var stipoides	graminoid	3	3	diagnostic
Patersonia glabrata	graminoid	3	2	uninformative
Persoonia lanceolata	small shrub	1	0	
Persoonia levis	small shrub	3	3	diagnostic
Persoonia pinifolia	small shrub	3	3	uninformative
Phyllanthus hirtellus	small shrub	2	1	diagnostic
Pittosporum undulatum	tall shrub	0	1	diagnostic
Pultenaea elliptica	small shrub	2	0	
Phyllota phylicoides	small shrub	3	2	
Platysace linearifolia	small shrub	1	1	
Pterostylis acuminata	forb	1	1	
Smilax glyciphylla	scrambler/vine	1	1	diagnostic
Styphelia tubiflora	forb	3	3	
Xanthorrhoea sp	graminoid	3	3	
Xanthosia tridentata	forb	4	3	diagnostic
			64	25

# 5.2 PEMBROKE SOUTH (DETAILED SURVEY QUADRAT)

• 2007: S\_DSF04 Coastal Enriched Sandstone Sheltered Forest

- 2013: Coastal Enriched Sandstone Dry Forest
- 2017: PCT#1776 Smooth-barked Apple Red Bloodwood open forest on enriched sandstone slopes around Sydney and the Central Coast

PEMBROKE CENTRE TC		2007	2017	S_DSF04
Acacia linifolia	small shrub	1	1	diagnostic
Acacia longifolia	tall shrub	3	2	uninformative
Acacia suaveolens	small shrub	1	2	constant
Acrotriche divaricata	small shrub	1	3	
Actinotus minor	forb	1	0	
Allocasuarina torulosa	tree	0	2	diagnostic
Anisopogon avenaceus	graminoid	1	2	uninformative
Angophora bakeri	tree	2	3	
Aristida vagans	graminoid	1	1	uninformative
Banksia serrata	tall shrub	1	2	constant
Banksia spinulosa var spinulosa	small shrub	2	2	constant
Billardiera scandens	scrambler/vine	1	2	diagnostic
Calochilus campestris	forb	1	0	
Cassytha pubescens	scrambler/vine	0	3	diagnostic
Dianella caerulea	graminoid	3	2	diagnostic
Dichondra repens	forb	1	0	
Dillwynia floribunda	small shrub	0	1	
Elaeocarpus reticulatus	tall shrub	2	3	diagnostic
Entolasia stricta	graminoid	4	4	diagnostic
Eucalyptus racemosa	tree	1	2	
Eucalyptus piperita	tree	1	1	diagnostic
Glochidion ferdinandi	tall shrub	1	0	
Grevillea sericea	small shrub	2	2	uninformative
Hakea sericea	small shrub	2	2	diagnostic
Imperata cylindrica	graminoid	5	5	diagnostic
Isopogon anemonifolius	small shrub	1	1	uninformative
Kunzea ambigua	small shrub	4	0	
Leucopogon ericoides	small shrub	1	0	
Leucopogon juniperinus	small shrub	4	4	diagnostic
Lomandra gracilis	graminoid	3	2	diagnostic
Lomandra longifolia	graminoid	3	4	diagnostic
Lomandra obliqua	graminoid	3	3	diagnostic
Lomatia silaifolia	small shrub	1	0	
Melaleuca linearifolia	small shrub	3	2	
Micrantheum ericoides	forb	3	2	diagnostic
Microlaena stipoides var stipoides	graminoid	3	3	diagnostic
Notolaea longifolia	small shrub	0	1	diagnostic
Ozothamnus diosmifolius	tall shrub	1	0	
Paspalidium distans	graminoid	1	0	
Patersonia glabrata	graminoid	1	2	uninformative

Persoonia pinifolia	small shrub	2	2	uninformative
Phyllanthus hirtellus	small shrub	2	1	diagnostic
Pittosporum undulatum	tall shrub	2	4	diagnostic
Platysace linariifolia	small shrub	0	1	uninformative
Polyscias sambucifolia	small shrub	3	3	diagnostic
Pomax umbellata	forb	2	1	diagnostic
Pratia purpurascens	forb	3	1	diagnostic
Smilax glyciphylla	scrambler/vine	1	2	diagnostic
Veronica plebeia	forb	3	0	
			39	23
Ageratina adenophora	forb	1	3	
Asparagus aethiopicus	scrambler/vine	0	3	
Asparagus asparagoides	scrambler/vine	3	2	
Digitaria didactyla	graminoid	2	0	
Ehrharta erecta	graminoid	1	0	
Ligustrum lucidum	tree	0	3	
Ligustrum sinense	tall shrub	2	4	
Ochna serrulata	small shrub	1	2	
Stellaria media	forb	2	0	

### 5.3 PEMBROKE TERRYS CREEK (DETAILED SURVEY QUADRAT)

#### S\_RF02

• 2007: S\_RF02 Coastal Sandstone Gallery Rainforest

• 2013: As above

• 2017: PCT#1828 Coastal Sandstone Gallery Rainforest

#### S\_DSF09

• 2007: S\_DSF09 Coastal Sandstone Sheltered Peppermint-Apple Forest

• 2013: Coastal Sandstone Gully Forest

• 2017: PCT#1250 Sydney Peppermint-Smooth-barked Apple-Red Bloodwood shrubby open forest on slopes of moist sandstone gullies, eastern Sydney Basin

PEMBROKE TERRYS CREEK		200	201	S_RF02	S_DSF09	S_DSF09
		7	7		2007	2017
Acacia binervia	tall shrub	3	3			
Acacia longifolia	tall shrub	2	2	uninformat	uninformat	uninformat
				ive	ive	ive
Acacia terminalis	tall shrub	1	0		diagnostic	
Acrotriche divaricata	small shrub	1	3			
Angophora costata	tree	1	1		diagnostic	diagnostic
Anisopogon avenaceous	graminoid	4	3		uninformat	uninformat
					ive	ive
Astrotricha longifolia	small shrub	3	4	uninformat	diagnostic	diagnostic
				ive		
Billardiera scandens	scrambler/v	1	2	uninformat	diagnostic	diagnostic
	ine			ive		

Bossiaea obcordata	small shrub	1	0			
Breynia oblongifolia	small shrub	0	1			
Bursaria spinosa	small shrub	2	0			
Cassytha pubescens	scrambler/v ine	3	3	uninformat ive	diagnostic	diagnostic
Dianella caerulea	graminoid	3	3		diagnostic	diagnostic
Dodonaea triquetra	small shrub	1	2	uninformat ive	diagnostic	diagnostic
Elaeocarpus reticulatus	tall shrub	3	4	uninformat ive	diagnostic	diagnostic
Entolasia marginata	graminoid	0	2	uninformat ive		uninformat ive
Entolasia stricta	graminoid	3	4		diagnostic	diagnostic
Eucalyptus piperita	tree	1	2	uninformat ive	diagnostic	diagnostic
Eustrephus latifolius	scrambler/v ine	0	1	uninformat ive		
Glochidion ferdinandi	tall shrub	1	0	uninformat ive		
Glycine clandestina	scrambler/v ine	0	1	uninformat ive		
Grevillea buxifolia	small shrub	2	2		diagnostic	diagnostic
Grevillea linearifolia	small shrub	3	3		diagnostic	diagnostic
Hakea salicifolia ssp salicifolia	small shrub	0	1			diagnostic
Hakea sericea	small shrub	1	1		diagnostic	diagnostic
Hibbertia aspera	forb	3	2			
Lasiopetalum ferrugineum ssp ferrugineum	small shrub	3	2		diagnostic	diagnostic
Lasiopetalum parviflorum	small shrub	1	2			
Leucopogon juniperinus	small shrub	1	2			
Lepidosperma gunni	graminoid	3	2			
Lepidosperma laterale	graminoid	1	2		diagnostic	diagnostic
Leptospermum polygalifolium ssp polygalifolium	small shrub	1	3	uninformat ive	diagnostic	diagnostic
Lindsaea linearis	fern	3	2		uninformat ive	uninformat ive
Lomandra longifolia	graminoid	6	6	diagnostic	diagnostic	diagnostic
Lomandra micrantha ssp tuberculata	graminoid	2	2			
Lomandra obliqua	graminoid	3	3		diagnostic	diagnostic
Lomatia silaifolia	small shrub	2	1		diagnostic	diagnostic
Micrantheum ericoides	forb	3	3		diagnostic	diagnostic
Microlaena stipoides var stipoides	graminoid	4	4			
Morinda jasminoides	scrambler/v ine	3	3	diagnostic		
Notelaea longifolia	small shrub	1	0	uninformat ive		
Oplismenus aemulus	small shrub	2	1	diagnostic		
Pandorea pandorana	scrambler/v ine	0	3	uninformat ive		
Persoonia pinifolia	small shrub	2	2		diagnostic	diagnostic

Phyllanthus hirtellus	small shrub	0	2			diagnostic
Pittosporum undulatum	tall shrub	4	4	diagnostic	uninformat ive	uninformat ive
Poa affinis	graminoid	1	1	uninformat ive		
Polyscias sambucifolia	small shrub	2	3		uninformat ive	uninformat ive
Pratia purpurascens	forb	3	2			
Pseuderanthemum variabile	forb	2	3	uninformat ive		
Pultenaea flexilis	small shrub	3	3	uninformat ive		
Smilax glyciphylla	scrambler/v ine	3	3	uninformat ive	diagnostic	diagnostic
Syncarpia glomulifera	tree	1	1	uninformat ive		
Tylophora barbata	scrambler/v ine	0	2			
Xanthosia tridentata	forb	1	0		diagnostic	
Zieria smithii	small shrub	1	2			
Unknown sedge (no inflorescence)	graminoid	2	3			
Unknown blue-green grass (no inflorescence)	graminoid	2	0			
Unknown orchid (no inflorescence)	forb		2			
		50	52	4	23	23
Lantana camara	small shrub	2	1			
Ligustrum sinense	tall shrub	2	2			
Ochna serrulata	small shrub	2	3			
Pinus radiata	tree	1	1			

### 5.4 PEMBROKE NORTH (DETAILED SURVEY QUADRAT)

# S\_RF02

- 2007: S\_RF02 Coastal Sandstone Gallery Rainforest
- 2013: As above
- 2017: PCT#1828 Coastal Sandstone Gallery Rainforest

#### S\_DSF09

- 2007: S\_DSF09 Coastal Sandstone Sheltered Peppermint-Apple Forest
- 2013: Coastal Sandstone Gully Forest
- 2017: PCT#1250 Sydney Peppermint-Smooth-barked Apple-Red Bloodwood shrubby open forest on slopes of moist sandstone gullies, eastern Sydney Basin

PEMBROKE NORTH		2007	2017	S_RF02	S_DSF09
Acrotriche divaricata	small shrub	3	2		
Allocasuarina littoralis	tree	1	1		diagnostic
Anisopogon avenaceus	graminoid	0	2		uninformative
Angophora costata	tree	1	2		diagnostic
Breynia oblongifolia	small shrub	3	3		

Callicoma serratifolia	tall shrub	2	0	diagnostic	
Ceratopetalum apetalum	tree	4	5	diagnostic	
Ceratopetalum gummiferum	tall shrub	4	4	uninformative	diagnostic
Cryptostylis erecta	forb	2	0		
Cryptostylis subulata	forb	2	0		
Dianella caerulea	graminoid	1	3		diagnostic
Dodonaea triquetra	small shrub	1	1	uninformative	diagnostic
Elaeocarpus reticulatus	tall shrub	3	3	uninformative	diagnostic
Entolasia marginata	graminoid	2	2	uninformative	uninformative
Entolasia stricta	graminoid	2	3		diagnostic
Eucalyptus piperita	tree	1	1	uninformative	diagnostic
Eustrephus latifolius	scrambler/vine	3	4	uninformative	
Geitonoplesium cymosum	scrambler/vine	0	2		
Glycine clandestina	scrambler/vine	1	0	uninformative	
Imperata cylindrica	graminoid	3	2		
Lambertia formosa	small shrub	1	1		diagnostic
Lepidosperma laterale	graminoid	3	2		diagnostic
Leucopogon juniperinus	small shrub	2	1		
Leucopogon lanceolatus var lanceolatus	small shrub	1	2	uninformative	uninformative
Lomandra cylindrica	graminoid	1	0		
Lomandra gracilis	graminoid	2	2		diagnostic
Lomandra longifolia	graminoid	1	3	diagnostic	diagnostic
Lomandra obliqua	graminoid	1	0		
Lomatia silaifolia	small shrub	3	1		diagnostic
Microlaena stipoides var stipoides	graminoid	0	2		
Morinda jasminoides	scrambler/vine	3	4	diagnostic	
Notelaea longifolia	small shrub	1	1	uninformative	
Oplismenus aemulus	graminoid	3	0	diagnostic	
Pandorea pandorana	scrambler/vine	3	3	uninformative	
Paspalidium distans	graminoid	1	0		
Pittosporum undulatum	tall shrub	5	4	diagnostic	uninformative
Platylobium formosum	small shrub	0	1		diagnostic
Poa affinis	graminoid	1	2	uninformative	
Polyscias sambucifolia	small shrub	2	0		
Pratia purpurascens	forb	2	0		
Pseuderanthemum variabile	forb	2	3	uninformative	
Pteridium esculentum	fern	1	2		diagnostic
Pterostylis nutans	forb	2	0		
Pultenaea flexilis	small shrub	1	1	uninformative	
Smilax glyciphylla	scrambler/vine	3	4	uninformative	diagnostic
Xanthosia tridentata	forb	1	0		
Zieria smithii	small shrub	1	0		
			34	6	16
Asparagus asparagoides	scrambler/vine	0	1		

Cinnamomum camphora	tree	3	2	
Lantana camara	small shrub	3	2	
Ligustrum lucidum	tree	1	3	
Ligustrum sinense	tall shrub	4	3	
Ochna serratifolia	small shrub	5	4	
Oxalis corniculata	forb	1	0	
Rhaphiolepis indica	tree	1	0	

# 5.5 JIM WALSH PARK, YARRAMAR RESERVE (RANDOM MEANDER)

# S\_WSF01

- 2007: S\_WSF01 Blue Gum High Forest
- 2013: As above
- 2017: PCT#1237 Sydney Blue Gum-Blackbutt-Smooth-barked Apple moist shrubby open forest on shale ridges of the Hornsby Plateau, Sydney Basin

SPECIES NAME	JIM WALSH PARK	YARRAMAR RESERVE
Acmena smithii		
Backhousia myrtifolia		
Banksia marginata		
Banksia serrata		
Banksia spinulosa var spinulosa		
Brachychiton acerifolius		
Callistemon citrinus		
Carex inversa		
Ceratopetalum apetalum		
Cissus antarctica		
Cyathea australis		
Dianella prunina		
Dianella revoluta		
Dichondra repens	diagnostic	
Doryanthes excelsior		
Elaeocarpus reticulatus	diagnostic	
Eucalyptus pilularis	diagnostic	
Eucalyptus resinifera ssp resinifera		
Eucalyptus saligna	diagnostic	diagnostic
Hardenbergia violacea		
Hibbertia scandens		
Homolanthus populifolius		
Juncus usitatus		
Lomandra filiformis ssp. filiformis		
Lomandra longifolia	diagnostic	
Melaleuca lineariifolia		
Melaleuca nodosa		

Melaleuca quinquenervia		
Persicaria lapathifolia		
Pittosporum undulatum	diagnostic	
Syncarpia glomulifera	diagnostic	
Syzygium australe		
Tristaniopsis laurina		
Typha orientalis		
NUMBER OF NATIVE SPECIES	34	1
NUMBER OF DIAGNOSTIC SPECIES	7	1

### 5.6 FORSYTH PARK, FORRESTER PARK (RANDOM MEANDERS)

### S\_DSF04

- 2007: S\_DSF04 Coastal Enriched Sandstone Sheltered Forest
- 2013: Coastal Enriched Sandstone Dry Forest
- 2017: PCT#1776 Smooth-barked Apple Red Bloodwood open forest on enriched sandstone slopes around Sydney and the Central Coast

#### S\_WSF09

- 2007: S\_WSF09 Sydney Turpentine Ironbark Forest
- 2013: As above
- 2017: PCT#1281 Turpentine-Grey Ironbark open forest on shale in the Sydney Basin

	FORSYTH	S_DSF04	FORRESTER	S_WSF09
Acacia brownei	У			
Acacia decurrens			У	uninformative
Acacia echinula	У			
Acacia fimbriata	У		У	
Acacia linifolia			У	uninformative
Acacia longifolia	У		У	uninformative
Acacia suaveolens	У	diagnostic		
Acacia terminalis	У	uninformative		
Acmena smithii			У	
Acrotriche divaricata	У			
Adiantum aethiopicum	У			
Adiantum hispidulum	У		У	
Allocasuarina littoralis	У	diagnostic		
Angophora bakeri			У	
Angophora costata	У	diagnostic	У	constant
Asplenium australasicum	У			
Austrostipa verticillata			У	
Banksia serrata	У	diagnostic		
Billardiera scandens	У	diagnostic		
Breynia oblongifolia	У	uninformative	У	diagnostic
Callicoma serratifolia	У		У	
Calochlaena dubia	У	uninformative	У	

Calystegia marginata			у	
Carex inversa	У		,	
Cassinia aculeata	У			
Cassytha pubescens	У	diagnostic		
Cayratia clematidea	<del>  '</del>		у	
Centella asiatica	У		,	
Ceratopetalum apetalum	У			
Ceratopetalum gummiferum	У	diagnostic		
Clematis glycinoides	У			
Commelina cyanea	У		у	
Corymbia gummifera	У	diagnostic	,	
Cyathea australis	У	and give and	у	
Cyperus usitatus	У		,	
Dampiera stricta	У			
Desmodium brachypodum	<u> </u>		У	
Dianella caerulea	у	diagnostic	У	diagnostic
Dichelachne micrantha	У		,	3
Dichondra repens	У		у	diagnostic
Echinopogon caespitosus	У	uninformative	У	diagnostic
Elaeocarpus reticulatus	У	diagnostic	,	10 1111
Entolasia marginata	У	diagnostic	у	diagnostic
Entolasia stricta	у	diagnostic	,	3
Epacris pulchella	У	diagnostic		
Eragrostis leptostachya	У			
Eucalyptus haemastoma	У	uninformative		
Eucalyptus pilularis	<u> </u>		у	diagnostic
Eucalyptus piperita	У	diagnostic	,	5
Eucalyptus resinifera ssp	у	diagnostic		
resinifera				
Eucalyptus saligna	У		У	diagnostic
Eucalyptus sparsifolia	У			
Eustrephus latifolius	У	uninformative	У	diagnostic
Ficus coronata			У	
Gahnia clarkei	У			
Geranium homeanum	У		У	
Geranium solanderi			У	
Gleichenia dicarpa	У			
Glochidion ferdinandi			У	uninformative
Grevillea buxifolia	У	uninformative		
Hakea salicifolia ssp salicifolia	У		У	
Hakea sericea	У	diagnostic		
Hardenbergia violacea			У	diagnostic
Histiopteris incisa	У		У	
Homolanthus populifolius	У		У	
Hymenophyllum cupressiforme	У			

Hypolepis muelleri	у		у	
Juncus usitatus	1		У	
Lepidosperma laterale	у	diagnostic		
Leptospermum trinervium	у	diagnostic		
Leucopogon microphyllus var	У	-		
microphyllus				
Livistona australis	У		У	
Lomandra longifolia	У	diagnostic	У	diagnostic
Lomandra obliqua	У	diagnostic		
Ludwigia peploides ssp			У	
montevidensis				
Marsdenia suaveolens			У	
Melaleuca lineariifolia	У			
Melia azedarach	У			
Microlaena stipoides var. stipoides	У	diagnostic	У	diagnostic
Morinda jasminoides	у			
Notelaea longifolia	, y		У	diagnostic
Oplismenus aemulus	У	uninformative	У	diagnostic
Oplismenus imbecillis	У	difficulties	7	alagnostic
Ozothamnus diosmifolius	У	diagnostic		
Pandorea pandorana	У	alagnostic		
Persicaria lapathifolia	У		У	
Persoonia pinifolia	У	uninformative	,	
Petrophile pulchella	У	diminormative		
Phyllanthus gunnii	,		У	
Pittosporum undulatum	у	diagnostic	У	diagnostic
Platycerium bifurcatum	У	1 10 1111	,	13
Plectranthus parviflorus			У	
Polyscias sambucifolia Long			У	diagnostic
leaflets			′	
Pratia purpurascens	У	diagnostic		
Pseuderanthemum variabile			У	diagnostic
Pteridium esculentum	У	diagnostic	У	
Pultenaea daphnoides	У	diagnostic		
Pultenaea flexilis	У	diagnostic		
Rumex brownii	У			
Sigesbeckia orientalis ssp	У		У	
orientalis				
Solanum aviculare			У	
Sticherus flabellatus	У			
Syncarpia glomulifera	У	diagnostic	У	diagnostic
Tetragonia tetragonoides			У	
Trema tomentosa var. aspera	У		У	
Tristaniopsis laurina	У			
Veronica plebeia	У			

Viola hederacea			У	
Zieria smithii	У	diagnostic		
	85	29	54	154

# 5.7 PEMBROKE PARK CESSF north (SPOT MEANDER)

#### S\_DSF04

- 2007: S\_DSF04 Coastal Enriched Sandstone Sheltered Forest
- 2013: Coastal Enriched Sandstone Dry Forest
- 2017: PCT#1776 Smooth-barked Apple Red Bloodwood open forest on enriched sandstone slopes around Sydney and the Central Coast

PEMBROKE	CESSF (nort	h)
Acacia brownei	У	
Acacia linifolia	У	diagnostic
Acacia suaveolens	У	diagnostic
Actinotus minor	У	uninformative
Angophora bakeri	У	
Angophora costata	У	diagnostic
Anisopogon avenaceus	У	uninformative
Banksia serrata	У	diagnostic
Banksia spinulosa var spinulosa	У	diagnostic
Billardiera scandens	У	diagnostic
Boronia pinnata	У	
Bossiaea obcordata	у	diagnostic
Bossiaea scolopendria	У	
Caustis flexuosa	У	uninformative
Dianella caerulea	у	diagnostic
Dianella prunina	У	
Elaeocarpus reticulatus	У	diagnostic
Entolasia marginata	У	diagnostic
Entolasia stricta	У	diagnostic
Epacris pulchella	У	diagnostic
Eucalyptus haemastoma	У	uninformative
Eucalyptus piperita	У	diagnostic
Eucalyptus sieberi	У	
Glycine microphylla	у	
Grevillea buxifolia	У	uninformative
Grevillea linearifolia	У	diagnostic
Hakea sericea	У	diagnostic
Imperata cylindrica var major	У	diagnostic
Isopogon anemonifolius	У	uninformative
Lambertia formosa	У	uninformative
Lepidosperma filiforme	У	

Lepidosperma laterale	у	diagnostic
Leptospermum polygalifolium ssp polygalifolium	У	uninformative
Leptospermum trinervium	У	diagnostic
Lepyrodia scariosa	у	uninformative
Leucopogon juniperinus	У	diagnostic
Lomandra filiformis ssp. filiformis	У	uninformative
Lomandra longifolia	У	diagnostic
Lomandra obliqua	У	diagnostic
Micrantheum ericoides	У	diagnostic
Microlaena stipoides var. stipoides	У	diagnostic
Patersonia glabrata	У	uninformative
Persoonia levis	У	diagnostic
Persoonia pinifolia	У	uninformative
Platysace lanceolata	У	diagnostic
Platysace linearifolia	У	uninformative
Polyscias sambucifolia	У	diagnostic
Pteridium esculentum	У	diagnostic
Pultenaea daphnoides	У	diagnostic
Rytidosperma [=Austrodanthonia] fulva	У	
Smilax glyciphylla	У	diagnostic
Xanthorrhoea minor	У	
Xanthosia tridentata	У	diagnostic
		30

## 5.8 LUCKNOW PARK CSSPAF (SPOT MEANDER)

- 2007: S\_DSF09 Coastal Sandstone Sheltered Peppermint-Apple Forest
- 2013: Coastal Sandstone Gully Forest
- 2017: PCT#1250 Sydney Peppermint-Smooth-barked Apple-Red Bloodwood shrubby open forest on slopes of moist sandstone gullies, eastern Sydney Basin

LUCKNOW	CSSPAF	
Acacia brownei	У	
Acacia linifolia	У	diagnostic
Acacia longifolia	У	uninformative
Acrotriche divaricata	У	
Actinotus minor	У	diagnostic
Allocasuarina littoralis	У	diagnostic
Angophora bakeri	У	
Angophora costata	У	diagnostic
Anisopogon avenaceus	У	uninformative
Banksia ericifolia var ericifolia	У	diagnostic
Banksia serrata	У	diagnostic

Banksia spinulosa var spinulosa	у	diagnostic
Bossiaea obcordata	у	
Cassytha glabella	У	diagnostic
Ceratopetalum gummiferum	У	diagnostic
Cissus hypoglauca	У	-
Dianella caerulea	У	diagnostic
Dillwynia retorta	у	diagnostic
Elaeocarpus reticulatus	У	diagnostic
Entolasia marginata	У	uninformative
Entolasia stricta	У	diagnostic
Eucalyptus piperita	У	diagnostic
Eustrephus latifolius	У	
Exocarpos cupressiformis	У	
Gahnia sieberiana	У	diagnostic
Glochidion ferdinandi	У	
Grevillea buxifolia	У	diagnostic
Grevillea linearifolia	У	diagnostic
Hakea salicifolia ssp salicifolia	У	diagnostic
Hakea sericea	У	diagnostic
Lambertia formosa	У	diagnostic
Lepidosperma filiforme	У	diagnostic
Lepidosperma gunni	У	
Lepidosperma laterale	У	diagnostic
Leptospermum trinervium	У	diagnostic
Leucopogon ericoides	У	diagnostic
Leucopogon juniperinus	У	
Lindsaea microphylla	У	diagnostic
Lomandra filiformis ssp. filiformis	У	uninformative
Lomandra gracilis	У	diagnostic
Lomandra longifolia	У	diagnostic
Lomandra obliqua	У	diagnostic
Micrantheum ericoides	У	diagnostic
Microlaena stipoides var. stipoides	У	
Patersonia sericea	У	uninformative
Persoonia pinifolia	У	diagnostic
Petrophile pulchella	У	diagnostic
Pittosporum revolutum	У	
Pittosporum undulatum	У	uninformative
Polyscias sambucifolia	У	uninformative
Pteridium esculentum	У	diagnostic
Pultenaea daphnoides	У	diagnostic
Smilax glyciphylla	У	diagnostic
Xanthorrhoea minor	У	diagnostic
Xanthosia tridentata	У	diagnostic

Zieria smithii	у	
		36

### 5.9 SOMERSET PARK CSSPAF (SPOT MEANDER)

- 2007: S\_DSF09 Coastal Sandstone Sheltered Peppermint-Apple Forest
- 2013: Coastal Sandstone Gully Forest
- 2017: PCT#1250 Sydney Peppermint-Smooth-barked Apple-Red Bloodwood shrubby open forest on slopes of moist sandstone gullies, eastern Sydney Basin

SOMERSET	CSSPAF	
Acacia linifolia	У	diagnostic
Acacia terminalis	У	diagnostic
Actinotus helianthi	У	diagnostic
Actinotus minor	У	diagnostic
Angophora costata	У	diagnostic
Astrotricha longifolia	У	diagnostic
Banksia serrata	У	diagnostic
Bauera rubioides	У	diagnostic
Boronia pinnata	У	diagnostic
Callicoma serratifolia	У	diagnostic
Cassinia aculeata	У	
Cassytha glabella	У	diagnostic
Caustis flexuosa	у	diagnostic
Ceratopetalum gummiferum	У	diagnostic
Coronidium scorpioides	У	
Dianella caerulea	У	diagnostic
Dillwynia retorta	У	diagnostic
Dodonaea triquetra	У	diagnostic
Elaeocarpus reticulatus	У	diagnostic
Entolasia stricta	У	diagnostic
Eucalyptus piperita	У	diagnostic
Gahnia sieberiana	У	diagnostic
Glochidion ferdinandi	У	
Gonocarpus teucrioides	У	diagnostic
Grevillea linearifolia	У	diagnostic
Grevillea sericea	У	uninformative
Kunzea ambigua	У	
Lambertia formosa	у	diagnostic
Lepidosperma laterale	у	diagnostic
Leptospermum trinervium	у	diagnostic
Lomandra longifolia	у	diagnostic
Lomandra obliqua	у	diagnostic
Microlaena stipoides var. stipoides	у	

Mirbelia rubiifolia	У	
not identified	У	
Oplismenus imbecillis	У	
Ozothamnus diosmifolius	У	uninformative
Persoonia levis	У	diagnostic
Pittosporum undulatum	У	uninformative
Podocarpus spinulosa	У	diagnostic
Polyscias sambucifolia	У	uninformative
Pteridium esculentum	У	diagnostic
Smilax glyciphylla	У	diagnostic
Woolsia pungens	У	diagnostic
Xanthorrhoea media ssp. media	У	diagnostic
Xanthosia tridentata	У	diagnostic
		34

### 5.10 PEMBROKE PARK CSSPAF (SPOT MEANDER)

- 2007: S\_DSF09 Coastal Sandstone Sheltered Peppermint-Apple Forest
- 2013: Coastal Sandstone Gully Forest
- 2017: PCT#1250 Sydney Peppermint-Smooth-barked Apple-Red Bloodwood shrubby open forest on slopes of moist sandstone gullies, eastern Sydney Basin

PEMBROKE	CSSPAF	
Acacia binervia	У	
Acacia longifolia	У	uninformative
Acacia suaveolens	У	diagnostic
Acacia terminalis	У	diagnostic
Acrotriche divaricata	У	
Actinotus minor	У	diagnostic
Allocasuarina littoralis	У	diagnostic
Angophora costata	У	diagnostic
Astrotricha longifolia	У	diagnostic
Austrostipa pubescens	У	uninformative
Banksia serrata	У	diagnostic
Banksia spinulosa var spinulosa	У	diagnostic
Billardiera scandens	У	diagnostic
Boronia pinnata	У	diagnostic
Bossiaea obcordata	У	
Breynia oblongifolia	У	
Bursaria spinosa	У	
Callicoma serratifolia	У	diagnostic
Cassytha pubescens	У	diagnostic
Caustis flexuosa	У	diagnostic
Dianella caerulea	У	diagnostic

Dillwynia retorta	у	diagnostic
Dodonaea triquetra	у	diagnostic
Elaeocarpus reticulatus	у	diagnostic
Entolasia marginata	у	uninformative
Entolasia stricta	у	diagnostic
Eragrostis lephostachya	у	and green
Eucalyptus piperita	у	diagnostic
Eustrephus latifolius	у	and green
Glochidion ferdinandi	у	
Glycine microphylla	у	
Grevillea buxifolia	у	diagnostic
Grevillea linearifolia	у	diagnostic
Gynochthodes [=Morinda] jasminoides	у	and green
Hakea salicifolia ssp salicifolia	у	diagnostic
Hakea sericea	у	diagnostic
Hibbertia aspera	у	1 10 22312
Lasiopetalum ferrugineum var.	У	diagnostic
ferrugineum	'	
Lasiopetalum parviflorum	у	
Lepidosperma filiforme	У	diagnostic
Lepidosperma laterale	У	diagnostic
Leptospermum polygalifolium ssp	У	diagnostic
polygalifolium		
Leucopogon juniperinus	У	
Lomandra cylindrica	У	uninformative
Lomandra gracilis	У	diagnostic
Lomandra longifolia	У	diagnostic
Lomandra micrantha ssp tuberculata	У	
Lomandra obliqua	У	diagnostic
Lomatia silaifolia	У	diagnostic
Micrantheum ericoides	У	diagnostic
Microlaena stipoides var. stipoides	У	
Notelaea longifolia	У	
Oplismenus aemulus	У	
Pandorea pandorana	У	
Persoonia pinifolia	У	diagnostic
Phyllanthus hirtellus	У	diagnostic
Pittosporum undulatum	У	uninformative
Poa affinis	У	
Polyscias sambucifolia	У	uninformative
Pratia purpurascens	У	
Pseuderanthemum variabile	У	
Pultenaea daphnoides	У	diagnostic
Smilax glyciphylla	У	diagnostic
Syncarpia glomulifera	У	

Tylophora barbata	У	
Xanthosia tridentata	У	diagnostic
Zieria smithii	У	
		37

## 5.11 LUCKNOW PARK CSGR (SPOT MEANDER)

## S\_RF02

• 2007: S\_RF02 Coastal Sandstone Gallery Rainforest

• 2013: As above

• 2017: PCT#1828 Coastal Sandstone Gallery Rainforest

LUCKNOW	CSGR	
Acacia longifolia	У	uninformative
Acacia suaveolens	У	
Acmena smithii	У	
Adiantum aethiopicum	У	diagnostic
Adiantum hispidulum	У	
Angophora costata	У	
Asplenium australasicum	У	uninformative
Blechnum ambiguum	У	
Callicoma serratifolia	У	diagnostic
Centella asiatica	У	
Ceratopetalum apetalum	У	diagnostic
Ceratopetalum gummiferum	У	uninformative
Dianella caerulea	У	
Doodia caudata var caudata	У	diagnostic
Elaeocarpus reticulatus	У	uninformative
Entolasia marginata	У	uninformative
Eucalyptus piperita	У	uninformative
Euchiton japonicus	У	
Eustrephus latifolius	У	uninformative
Glochidion ferdinandi	У	uninformative
Gynochthodes [=Morinda] jasminoides	У	diagnostic
Lomandra longifolia	У	diagnostic
Lomandra micrantha ssp tuberculata	У	
Microlaena stipoides var. stipoides	У	
Oplismenus aemulus	У	diagnostic
Pittosporum revolutum	У	diagnostic
Pittosporum undulatum	У	
Platycerium bifurcatum	У	uninformative
Podocarpus elatus	У	
Syncarpia glomulifera	У	uninformative
Tristaniopsis laurina	У	diagnostic
		9

### 5.12 SOMERSET PARK HESEW (SPOT MEANDER)

- 2007: S\_DSF10 Hornsby Enriched Sandstone Exposed Woodland
- 2013: As above
- 2017: PCT#1782 Dwarf Apple Broad-leaved Scribbly Gum Sydney Peppermint low open woodland on sandstone ridges with subtle enrichement in northern Sydney

SOMERSET	HESEW	
Acacia longifolia	У	diagnostic
Acacia parramattensis	У	
Acacia terminalis	У	diagnostic
Allocasuarina littoralis	У	diagnostic
Angophora costata	У	
Angophora hispida	У	diagnostic
Banksia ericifolia var ericifolia	У	diagnostic
Breynia oblongifolia	У	
Centella asiatica	У	
Dianella caerulea	У	diagnostic
Dichondra repens	У	
Dodonaea triquetra	У	uninformative
Elaeocarpus reticulatus	У	
Entolasia marginata	У	uninformative
Entolasia stricta	У	diagnostic
Eucalyptus haemastoma	У	diagnostic
Eucalyptus piperita	У	diagnostic
Eucalyptus saligna	У	
Grevillea buxifolia	У	diagnostic
Hakea dactyloides	У	diagnostic
Hakea salicifolia ssp salicifolia	У	
Imperata cylindrica var major	У	
Lepidosperma laterale	У	diagnostic
Leptospermum polygalifolium ssp polygalifolium	У	
Leptospermum trinervium	У	diagnostic
Leucopogon juniperinus	У	
Lomandra cylindrica	у	diagnostic
Lomandra filiformis ssp. filiformis	У	uninformative
Lomandra gracilis	у	uninformative
Lomandra obliqua	У	diagnostic
Microlaena stipoides var. stipoides	У	
Oplismenus aemulus	у	
Ozothamnus diosmifolius	у	
Pittosporum undulatum	У	

Polyscias sambucifolia	У	uninformative
Pteridium esculentum	У	
Smilax glyciphylla	У	uninformative
		15

#### 5.13 YARRAMAR PARK (RANDOM MEANDER)

#### S\_WSF01

- 2007: S\_WSF01 Blue Gum High Forest
- 2013: As above
- 2017: PCT#1237 Sydney Blue Gum-Blackbutt-Smooth-barked Apple moist shrubby open forest on shale ridges of the Hornsby Plateau, Sydney Basin

YARRAMAR	BGHF	
Ceratopetalum gummiferum	У	
Eucalyptus saligna	У	diagnostic
Geranium homeanum	У	diagnostic
Oplismenus imbecillis	У	diagnostic
Pittosporum undulatum	У	diagnostic

#### 5.14 IVANHOE RESERVE (RANDOM MEANDER)

#### S\_DSF09

- 2007: S\_DSF09 Coastal Sandstone Sheltered Peppermint-Apple Forest
- 2013: Coastal Sandstone Gully Forest
- 2017: PCT#1250 Sydney Peppermint-Smooth-barked Apple-Red Bloodwood shrubby open forest on slopes of moist sandstone gullies, eastern Sydney Basin

### S\_DSF10

- 2007: S\_DSF10 Hornsby Enriched Sandstone Exposed Woodland
- 2013: As above
- 2017: PCT#1782 Dwarf Apple Broad-leaved Scribbly Gum Sydney Peppermint low open woodland on sandstone ridges with subtle enrichement in northern Sydney

#### S DSF04

- 2007: S\_DSF04 Coastal Enriched Sandstone Sheltered Forest
- 2013: Coastal Enriched Sandstone Dry Forest
- 2017: PCT#1776 Smooth-barked Apple Red Bloodwood open forest on enriched sandstone slopes around Sydney and the Central Coast

IVANHOE RESERVE	CSGF	HESEW	CESDF
Acacia decurrens			
Acacia longifolia		diagnostic	
Acacia parramattensis			

Adiantum aethiopicum			
Adiantum detinopicum  Adiantum hispidulum			
Allocasuarina littoralis	diagnostic		diagnostic
Angophora costata	diagnostic	+	diagnostic
Angophora hispida	diagnostic	diagnostic	ulagilostic
		ulagilostic	
Angophora subvelutina  Banksia ericifolia var ericifolia	diagnostic	diagnostic	
	diagnostic	diagnostic	
Banksia marginata	diagnostic		
Blechnum ambiguum			
Breynia oblongifolia			
Calochlaena dubia			
Carex inversa			
Cassinia longifolia			
Cayratia clematidea			
Centella asiatica			
Ceratopetalum gummiferum	diagnostic		diagnostic
Christella dentata			
Cissus hypoglauca			
Glochidion ferdinandi			diagnostic
Commelina cyanea			
Cyathea australis			
Dianella caerulea	diagnostic	diagnostic	diagnostic
Dianella prunina	diagnostic	diagnostic	
Dianella revoluta			
Dichondra repens			
Dodonaea triquetra	diagnostic		diagnostic
Doodia aspera			
Doodia caudata var caudata			
Echinopogon ovatus			
Elaeocarpus reticulatus	diagnostic		diagnostic
Entolasia marginata			diagnostic
Entolasia stricta	diagnostic	diagnostic	diagnostic
Eucalyptus haemastoma		diagnostic	
Eucalyptus pilularis			diagnostic
Eucalyptus piperita	diagnostic	diagnostic	diagnostic
Eucalyptus racemosa			
Eucalyptus saligna			
Euchiton involucratus			
Gahnia erythrocarpa	diagnostic		
Gahnia sieberiana	diagnostic		
Geranium homeanum			
Glycine clandestina			
Glycine microphylla			
Grevillea buxifolia	diagnostic	diagnostic	

Grevillea linearifolia	diagnostic		diagnostic
Hakea salicifolia ssp salicifolia	diagnostic		
Hakea sericea	diagnostic		diagnostic
Homolanthus populifolius			
Hydrocotyle sibthorpioides			
[=peduncularis]			
Juncus usitatus			
Lambertia formosa	diagnostic	diagnostic	
Leptospermum parvifolium			
Leptospermum polygalifolium ssp polygalifolium	diagnostic		
Lissanthe strigosa ssp strigosa			
Livistona australis			
Lomandra longifolia	diagnostic		diagnostic
Lomatia silaifolia	diagnostic		diagnostic
Melaleuca lineariifolia			
Melaleuca stypheloides			
Melia azedarach			
Microlaena stipoides var. stipoides			diagnostic
Morinda jasminoides			
Oplismenus aemulus			
Oplismenus imbecillis			
Paspalum distichum			
Phyllanthus hirtellus	diagnostic		diagnostic
Pittosporum undulatum			diagnostic
Polyscias sambucifolia Short leaflets			
Polyscias sambucifolia Long leaflets			diagnostic
Pratia purpurascens			diagnostic
Rumex brownii			
Senecio hispidulus var. hispidulus			
Sigesbeckia orientalis ssp orientalis			
Smilax glyciphylla	diagnostic		
Trema tomentosa var. aspera			
Veronica plebeia			
	23	10	20

### 5.15 SOMERSET PARK (RANDOM MEANDER)

## S\_RF02

- 2007: S\_RF02 Coastal Sandstone Gallery Rainforest
- 2013: As above
- 2017: PCT#1828 Coastal Sandstone Gallery Rainforest

## S\_DSF09

• 2007: S\_DSF09 Coastal Sandstone Sheltered Peppermint-Apple Forest

- 2013: Coastal Sandstone Gully Forest
- 2017: PCT#1250 Sydney Peppermint-Smooth-barked Apple-Red Bloodwood shrubby open forest on slopes of moist sandstone gullies, eastern Sydney Basin

	SOMERSET/LUCKNOW	S_RF02	S_DSF09
Acacia fimbriata	У		
Acacia linifolia	У		diagnostic
Acacia longifolia	У	uninformative	uninformative
Acacia parramattensis	У	diagnostic	
Acacia suaveolens	У		diagnostic
Acrotriche divaricata	У		
Actinotus helianthi	У		diagnostic
Actinotus minor	У		diagnostic
Adiantum aethiopicum	У	diagnostic	
Adiantum hispidulum	у		
Angophora costata	У		diagnostic
Angophora hispida	У		
Asplenium australasicum	У		
Austrostipa pubescens	У		uninformative
Banksia ericifolia var ericifolia	У		diagnostic
Banksia oblongifolia	у		uninformative
Banksia serrata	У		diagnostic
Banksia spinulosa var spinulosa	у		diagnostic
Bauera rubioides	У		diagnostic
Billardiera scandens	У	uninformative	diagnostic
Breynia oblongifolia	у		
Callicoma serratifolia	У	diagnostic	diagnostic
Calochlaena dubia	У	diagnostic	uninformative
Cassytha pubescens	у	uninformative	diagnostic
Caustis flexuosa	У		diagnostic
Cayratia clematidea	У		
Centella asiatica	у		
Ceratopetalum apetalum	У	diagnostic	
Ceratopetalum gummiferum	У	uninformative	diagnostic
Cheilanthes sieberi	У		
Cissus antarctica	У		
Cissus hypoglauca	У		
Clematis glycinoides	У		
Commelina cyanea	у	uninformative	
Cyathea australis	У		
Dianella prunina	у		diagnostic
Dianella revoluta	У		
Dillwynia retorta	у		diagnostic
Dodonaea triquetra	у	uninformative	diagnostic
Elaeocarpus reticulatus	У	uninformative	diagnostic

Entolasia marginata	у	uninformative	uninformative
Entolasia stricta	У		diagnostic
Epacris longifolia	у		diagnostic
Eragrostis brownii	у		
Eragrostis lephostachya	у		
Eucalyptus pilularis	у	uninformative	
Eucalyptus piperita	у	uninformative	diagnostic
Eucalyptus resinifera ssp	у		
resinifera	,		
Eucalyptus saligna	У		
Euchiton japonicus	У		
Eustrephus latifolius	У	uninformative	
Gahnia sieberiana	У	uninformative	diagnostic
Grevillea buxifolia	У		diagnostic
Hakea sericea	У		diagnostic
Hibbertia aspera	У		
Histiopteris incisa	У		
Homolanthus populifolius	У		
Hymenophyllum cupressiforme	У	uninformative	1
Hypolepis muelleri	У	uninformative	
Kunzea ambigua	У		
Lambertia formosa	У		diagnostic
Lepidosperma gunni	У		
Lepidosperma laterale	У		diagnostic
Leptomeria acida	У		
Leptospermum parvifolium	У		
Leptospermum polygalifolium	У	uninformative	diagnostic
ssp polygalifolium			
Leptospermum trinervium	У		diagnostic
Leucopogon microphyllus var microphyllus	У		
Lindsaea linearis	У		uninformative
Lindsaea microphylla	У		diagnostic
Lissanthe strigosa ssp strigosa	у		
Lomandra longifolia	У	diagnostic	diagnostic
Lomandra micrantha ssp tuberculata	У		
Lomandra obliqua	у		diagnostic
Lomatia silaifolia	У		diagnostic
Melaleuca quinquenervia	У		
Melaleuca thymifolia	У		
Microlaena stipoides var. stipoides	У		
Morinda jasminoides	у	diagnostic	l .
Oplismenus aemulus	у	diagnostic	
Oplismenus imbecillis	у	uninformative	

Oxalis perennens	У		
Pellaea falcata var falcata	У		
Persicaria lapathifolia	У		
Persoonia levis	У		diagnostic
Persoonia pinifolia	У		diagnostic
Petrophile pulchella	У		diagnostic
Phyllanthus hirtellus	У		diagnostic
Pittosporum undulatum	У	diagnostic	uninformative
Polyscias sambucifolia Short leaflets	У		uninformative
Polyscias sambucifolia Long leaflets	У		uninformative
Pratia purpurascens	У		
Pseuderanthemum variabile	У	uninformative	
Pteridium esculentum	У		diagnostic
Pteris tremula	У	uninformative	
Pterostylis acuminata	У		
Pultenaea hispidula	У		
Senecio diaschides	У		
Sigesbeckia orientalis ssp orientalis	У		
Sticherus flabellatus	У	diagnostic	diagnostic
Stylidium graminifolium	У		diagnostic
Tristaniopsis laurina	У	diagnostic	
Velleia lyrata	У		
Viola hederacea	У	uninformative	
Woolsia pungens	У		diagnostic
Xanthorrhoea arborea	У	uninformative	diagnostic
Xanthorrhoea minor	У		diagnostic
Xanthosia pilosa	У		diagnostic
Xylomelum pyriforme	У		
Zieria pilosa	У		diagnostic
		11	44

#### 6 KITTYS CREEK CORRIDOR

### 6.1 KITTYS CREEK – WOLFE RD (DETAILED SURVEY QUADRAT)

- 2007: S\_DSF09 Coastal Sandstone Sheltered Peppermint-Apple Forest
- 2013: Coastal Sandstone Gully Forest
- 2017: PCT#1250 Sydney Peppermint-Smooth-barked Apple-Red Bloodwood shrubby open forest on slopes of moist sandstone gullies, eastern Sydney Basin

WOLFE RD (KITTYS CREEK)		2007	2017	S_DSF09
Acacia linifolia	small shrub	2	1	diagnostic
Acacia longifolia	tall shrub	1	1	uninformative
Acacia suaveolens	small shrub	1	1	diagnostic
Acacia terminalis	tall shrub	1	2	diagnostic
Acacia ulicifolia	small shrub	3	1	diagnostic
Actinotus helianthi	forb	2	0	diagnostic
Allocasuarina littoralis	tree	1	0	diagnostic
Amperea xiphoclada	small shrub	1	1	diagnostic
Angophora costata	tree	1	2	diagnostic
Astroloma humifisum	forb	1	0	
Astrotricha longifolia	small shrub	3	0	diagnostic
Banksia serrata	tall shrub	3	2	diagnostic
Banksia spinulosa var spinulosa	small shrub	2	2	diagnostic
Billardiera scandens	scrambler/vine	2	3	diagnostic
Bossiaea heterophylla	small shrub	1	0	diagnostic
Caustis flexuosa	graminoid	2	3	diagnostic
Cassytha pubescens	scrambler/vine	3	1	diagnostic
Corymbia gummifera	tree	1	1	diagnostic
Cryptostylis erecta	forb	2	0	
Dianella caerulea	graminoid	3	3	diagnostic
Dichondra repens	forb	1	0	
Dillwynia retorta	small shrub	3	2	diagnostic
Dodonaea triquetra	small shrub	2	3	diagnostic
Elaeocarpus reticulatus	tall shrub	3	3	diagnostic
Entolasia stricta	graminoid	3	3	diagnostic
Eucalyptus piperita	tree	3	2	diagnostic
Gahnia erythrocarpa	graminoid	1	1	
Glochidion ferdinandi	tall shrub	1	2	
Gonocarpus teucrioides	forb	3	3	diagnostic
Grevillea buxifolia	small shrub	1	0	diagnostic
Hakea sericea	small shrub	1	2	diagnostic
Hibbertia linearis	forb	2	0	diagnostic
Lasiopetalum ferrugineum var ferrugineum	small shrub	0	2	
Lepidosperma gunnii	graminoid	1	2	

Leptospermum trinervium	small shrub	1	2	diagnostic
Leucopogon ericoides	small shrub	3	2	diagnostic
Lobelia gracilis	forb	1	0	
Lomandra cylindrica	graminoid	1	1	uninformative
Lomandra filiformis ssp filiformis	graminoid	1	2	
Lomandra longifolia	graminoid	5	5	diagnostic
Lomandra obliqua	graminoid	1	1	diagnostic
Lomatia silaifolia	small shrub	3	2	diagnostic
Micrantheum ericoides	forb	2	2	diagnostic
Microlaena stipoides var stipoides	graminoid	2	1	
Mitrasacme polymorpha	forb	1	0	diagnostic
Notolaea longifolia	small shrub	0	1	
Olearia microphylla	small shrub	1	0	
Omalanthus nutans	small shrub	1	0	
Opercularia aspera	forb	1	0	diagnostic
Ozothamnus diosmifolius	small shrub	2	0	uninformative
Persoonia levis	small shrub	1	2	diagnostic
Petrophile pulchella	small shrub	3	3	diagnostic
Pimelia linifolia	forb	4	0	diagnostic
Pittosporum undulatum	tall shrub	1	2	uninformative
Platysace lanceolata	small shrub	1	2	diagnostic
Polyscias sambucifolia	small shrub	1	1	uninformative
Pomax umbellata	forb	3	0	uninformative
Pteridium esculentum	fern	3	3	diagnostic
Smilax glyciphylla	scrambler/vine	3	4	diagnostic
Woolsia pungens	small shrub	3	3	diagnostic
Xanthorrhoea arborea	graminoid	4	4	diagnostic
Xanthosia pilosa	forb	3	3	diagnostic
		60	45	43
Asparagus aethiopicus	scrambler/vine	1	2	
Ligustrum sinense	tall shrub	0	1	
Ochna serrulata	small shrub	0	1	
Phoenix canariensis	palm	0	1	

## 6.2 PORTIUS PARK

## S\_RF02

• 2007: S\_RF02 Coastal Sandstone Gallery Rainforest

• 2013: As above

• 2017: PCT#1828 Coastal Sandstone Gallery Rainforest

	Portius Park	S_RF02
Acacia binervia	У	
Acacia falcata	у	

374

Acacia linifolia	у	
Acacia longifolia	У	uninformative
Acacia parramattensis	у	diagnostic
Acacia suaveolens	У	diagnostic
Acacia terminalis	У	
Acacia ulicifolia	У	
Acmena smithii	У	uninformative
Actinotus helianthi	у	diminormative
Adiantum aethiopicum	У	diagnostic
Allocasuarina littoralis	У	diagnostic
Angophora bakeri	У	
Angophora costata	у	
Asplenium flabellifolium	у	uninformative
Banksia marginata	у	
Banksia serrata	у	
Banksia spinulosa var spinulosa	у	
Bauera rubioides	у	
Billardiera scandens	у	uninformative
Blechnum cartilagineum	у	uninformative
Callicoma serratifolia	у	diagnostic
Callistemon citrinus	у	
Callistemon linearifolia	у	uninformative
Calochlaena dubia	У	diagnostic
Cassinia aculeata	у	
Cassytha pubescens	У	uninformative
Casuarina glauca	У	
Centella asiatica	У	
Ceratopetalum apetalum	У	diagnostic
Ceratopetalum gummiferum	У	uninformative
Commelina cyanea	У	uninformative
Corymbia gummifera	У	
Dianella caerulea	У	
Dianella revoluta	У	
Dichondra repens	У	
Digitaria parviflora	У	
Dodonaea triquetra	У	uninformative
Elaeocarpus reticulatus	У	uninformative
Eucalyptus haemastoma	У	
Eucalyptus pilularis	У	uninformative
Eucalyptus piperita	У	uninformative
Eucalyptus resinifera ssp resinifera	У	
Eucalyptus sparsifolia	У	
Ficus macrophylla	У	
Gahnia erythrocarpa	У	

Geranium homeanum	у	uninformative
Geranium solanderi	у	
Glochidion ferdinandi	у	uninformative
Glycine clandestina	у	uninformative
Glycine microphylla	у	
Gonocarpus teucrioides	у	
Grevillea buxifolia	у	
Grevillea linearifolia	у	
Grevillea sericea	у	
Hakea dactyloides	У	
Hardenbergia violacea	у	
Homolanthus populifolius	У	uninformative
Hymenophyllum cupressiforme	У	uninformative
Hypolepis muelleri	у	uninformative
Isolepis nodosa	у	difficilitative
Juncus subsecundatus	У	
Juncus usitatus	у	diagnostic
Lambertia formosa		diagnostic
Lasiopetalum ferrugineum var.	У	
ferrugineum	y	
Lepidosperma laterale	у	
Leptospermum trinervium	у	
Leucopogon ericoides	у	
Lindsaea microphylla	у	
Lomandra filiformis ssp. filiformis	у	
Lomandra longifolia	у	diagnostic
Lomatia silaifolia	у	
Macadamia tetraphylla	у	
Mitrasacme polymorpha	у	
Oplismenus imbecillis	у	uninformative
Oxalis perennens	у	
Ozothamnus diosmifolius	у	
Pittosporum revolutum	у	uninformative
Plantago debilis	у	
Polyscias sambucifolia Long leaflets	у	
Polyscias sambucifolia Short leaflets	у	
Pomaderris elliptica	У	
Psychotria ioniceroides	У	
Pterostylis nutans	у	
Smilax australis	У	
Smilax glyciphylla	У	uninformative
Styphelia tubiflora	у у	
Syzygium australe	у	
Tricoryne simplex	у	
Wahlenbergia gracilis		
wanichbergia graenis	У	

Woolsia pungens	У	
Xanthorrhoea resinifera	У	
Xylomelum pyriforme	У	
		7

### 6.3 PRYOR PARK

## S\_WSF09

• 2007: S\_WSF09 Sydney Turpentine Ironbark Forest

• 2013: As above

• 2017: PCT#1281 Turpentine-Grey Ironbark open forest on shale in the Sydney Basin

	Pryor Park	S_WSF09
Acacia decurrens	у	
Acacia linifolia	у	uninformative
Acacia longifolia	у	uninformative
Acacia parramattensis	у	diagnostic
Acacia terminalis	у	
Adiantum aethiopicum	у	uninformative
Allocasuarina littoralis	У	uninformative
Angophora costata	У	diagnostic
Asplenium australasicum	У	
Backhousia myrtifolia	У	
Banksia serrata	У	
Blechnum ambiguum	У	
Callicoma serratifolia	У	
Callistemon linearis	У	
Calochlaena dubia	У	uninformative
Calystegia marginata	У	
Carex appressa	У	
Centella asiatica	У	diagnostic
Ceratopetalum gummiferum	У	
Christella dentata	У	
Clerodendrum tomentosum	У	uninformative
Commelina cyanea	У	uninformative
Cyathea australis	У	
Cyperus gracilis	У	
Dianella revoluta	У	uninformative
Dichondra repens	У	diagnostic
Digitaria parviflora	У	diagnostic
Dodonaea triquetra	У	diagnostic
Doodia aspera	У	
Elaeocarpus reticulatus	У	uninformative
Entolasia marginata	У	diagnostic

Entolasia stricta	у	diagnostic
Eucalyptus paniculata	У	diagnostic
Eucalyptus pilularis	У	diagnostic
Eucalyptus piperita	У	diagnostic
Eucalyptus resinifera ssp resinifera	У	diagnostic
Eucalyptus saligna		diagnostic
Ficus coronata	у	diagnostic
Fieldia australis	У	
Gahnia clarkei		
Geranium homeanum	У	
Glochidion ferdinandi	У	uninformative
Hakea sericea	У	uninformative
	У	
Homolanthus populifolius	У	diagnostic
Hypolepis muelleri	У	
Lepidosperma gunni	У	diagnostic
Lepidosperma laterale	У	diagnostic
Lepyrodia scariosa	У	
Lindsaea microphylla	У	
Livistona australis	У	1
Lomandra longifolia	У	diagnostic
Lomandra obliqua	У	
Lomatia silaifolia	У	uninformative
Melaleuca thymifolia	У	uninformative
Micrantheum ericoides	У	
Opercularia aspera	У	
Oplismenus aemulus	У	diagnostic
Oxalis perennens	У	diagnostic
Ozothamnus diosmifolius	У	diagnostic
Pellaea falcata var falcata	У	
Persicaria hydropiper	У	
Pittosporum revolutum	У	diagnostic
Plantago debilis	У	
Platycerium bifurcatum	У	
Polymeria calycina	У	
Polyscias sambucifolia Short leaflets	у	diagnostic
Prasophyllum sp	У	
Pratia purpurascens	У	diagnostic
Psychotria ioniceroides	У	
Rubus rosifolius	У	
Senecio hispidulus var. hispidulus	У	
Smilax australis	У	
Smilax glyciphylla	У	uninformative
Styphelia tubiflora	У	
Tricoryne simplex	У	

Veronica plebeia	У	diagnostic
Woolsia pungens	У	
Xanthorrhoea resinifera	У	
		22

#### 6.4 MARTIN RESERVE

- 2007: S\_DSF04 Coastal Enriched Sandstone Sheltered Forest
- 2013: Coastal Enriched Sandstone Dry Forest
- 2017: PCT#1776 Smooth-barked Apple Red Bloodwood open forest on enriched sandstone slopes around Sydney and the Central Coast

	Martin Reserve	S_DSF04
Acacia falcata	У	
Acacia longifolia	У	uninformative
Acacia parramattensis	У	
Acacia terminalis	У	uninformative
Acmena smithii	У	
Adiantum aethiopicum	У	
Allocasuarina littoralis	У	diagnostic
Angophora costata	У	diagnostic
Banksia integrifolia	У	uninformative
Breynia oblongifolia	У	uninformative
Bursaria spinosa	У	
Callicoma serratifolia	У	
Callistemon citrinus	У	
Calochlaena dubia	У	uninformative
Casuarina glauca	У	
Cayratia clematidea	У	
Centella asiatica	У	
Ceratopetalum gummiferum	У	diagnostic
Christella dentata	У	
Clematis glycinoides	У	
Clerodendrum tomentosum	У	
Commelina cyanea	У	
Cyathea australis	У	
Dianella caerulea	У	diagnostic
Dichondra repens	У	
Dodonaea triquetra	У	diagnostic
Echinopogon ovatus	У	
Elaeocarpus reticulatus	У	diagnostic
Entolasia marginata	У	diagnostic
Entolasia stricta	У	diagnostic
Eucalyptus pilularis	У	diagnostic

Eucalyptus resinifera ssp	У	diagnostic
resinifera Eucalyptus saligna	V	
Geranium homeanum	У	
	У	diagnostic
Glochidion ferdinandi	У	diagnostic
Gonocarpus teucrioides	У	diagnostic
Hakea salicifolia ssp salicifolia	У	
Homolanthus populifolius	У	uninformative
Hydrocotyle sibthorpioides	У	
[=peduncularis] Hypolepis muelleri	V	
	У	diagnostic
Imperata cylindrica var major	У	diagnostic
Juncus usitatus	У	
Kunzea ambigua	У	uninformative
Lepyrodia scariosa	У	uninformative
Livistona australis	У	
Lomandra longifolia	У	diagnostic
Melaleuca deanei	У	
Melaleuca nodosa	У	
Micrantheum ericoides	У	diagnostic
Opercularia aspera	у	uninformative
Oplismenus aemulus	у	uninformative
Oplismenus imbecillis	У	
Oxalis perennens	у	
Patersonia longifolia	У	
Pellaea falcata var falcata	у	
Pittosporum revolutum	у	
Platylobium formosum ssp	у	diagnostic
formosum		
Polymeria calycina	у	
Polyscias sambucifolia Short	У	diagnostic
leaflets		
Pomaderris elliptica	У	diagnostic
Prasophyllum sp	У	
Psychotria ioniceroides	у	
Senecio hispidulus var.	У	
hispidulus		
Smilax australis	У	
Smilax glyciphylla	У	diagnostic
Styphelia tubiflora	У	
Syncarpia glomulifera	у	diagnostic
Tricoryne simplex	у	
		20

#### 6.5 KITTYS CREEK RESERVE

#### S\_DSF04

- 2007: S\_DSF04 Coastal Enriched Sandstone Sheltered Forest
- 2013: Coastal Enriched Sandstone Dry Forest
- 2017: PCT#1776 Smooth-barked Apple Red Bloodwood open forest on enriched sandstone slopes around Sydney and the Central Coast

- 2007: S\_DSF09 Coastal Sandstone Sheltered Peppermint-Apple Forest
- 2013: Coastal Sandstone Gully Forest
- 2017: PCT#1250 Sydney Peppermint-Smooth-barked Apple-Red Bloodwood shrubby open forest on slopes of moist sandstone gullies, eastern Sydney Basin

	Kittys Creek Reserve	S_DSF04	S_DSF09
Acacia brownei	У		
Acacia decurrens	У		
Acacia longifolia	У	uninformative	uninformative
Acacia suaveolens	У	diagnostic	diagnostic
Acacia terminalis	У	uninformative	diagnostic
Acmena smithii	У		
Adiantum aethiopicum	У		
Allocasuarina littoralis	У	diagnostic	diagnostic
Angophora costata	У	diagnostic	diagnostic
Angophora floribunda	У		
Banksia ericifolia var ericifolia	У	uninformative	diagnostic
Banksia serrata	У	diagnostic	diagnostic
Banksia spinulosa var spinulosa	У	diagnostic	diagnostic
Billardiera scandens	У	diagnostic	diagnostic
Blechnum cartilagineum	У		
Bursaria spinosa	У		
Callicoma serratifolia	У		diagnostic
Calochlaena dubia	У	uninformative	uninformative
Cayratia clematidea	У		
Centella asiatica	У		
Corymbia gummifera	У	diagnostic	diagnostic
Cyathea australis	У		
Dianella caerulea	У	diagnostic	
Dichondra repens	У		
Dodonaea triquetra	У	diagnostic	diagnostic
Elaeocarpus reticulatus	У	diagnostic	diagnostic
Entolasia marginata	У	diagnostic	uninformative
Entolasia stricta	у	diagnostic	diagnostic

Eucalyptus piperita	у	diagnostic	diagnostic
Eucalyptus resinifera ssp	у	diagnostic	
resinifera			
Fieldia australis	У		
Glochidion ferdinandi	У	diagnostic	
Grevillea linearifolia	У	diagnostic	
Grevillea sericea	У	uninformative	uninformative
Hakea sericea	У	diagnostic	diagnostic
Histiopteris incisa	У		
Homolanthus populifolius	У	uninformative	
Hydrocotyle sibthorpioides [=peduncularis]	У		
Hypolepis muelleri	У		
Isolepis inundata	У		
Kunzea ambigua	У	uninformative	
Leptospermum	У	uninformative	diagnostic
polygalifolium ssp			
polygalifolium			
Lomandra longifolia	У	diagnostic	diagnostic
Marsdenia suaveolens	У		diagnostic
Melia azedarach	У		
Microlaena stipoides var. stipoides	У	diagnostic	
Oplismenus aemulus	У	uninformative	
Pandorea pandorana	У	diagnostic	
Pittosporum revolutum	У		
Pittosporum undulatum	У	diagnostic	uninformative
Platycerium bifurcatum	У		
Polyscias sambucifolia Short leaflets	У	diagnostic	uninformative
Polyscias sambucifolia Long leaflets	У		uninformative
Pratia purpurascens	у	diagnostic	
Psychotria ioniceroides	У		
Pteridium esculentum	У	diagnostic	diagnostic
Smilax glyciphylla	У	diagnostic	diagnostic
Styphelia tubiflora	У	-	diagnostic
Syncarpia glomulifera	У	diagnostic	-
Xanthorrhoea resinifera	У	-	
Xylomelum pyriforme	у	uninformative	
	-	26	21

### 7 BUFFALO CREEK CORRIDOR

### 7.1 PIDDING PARK (DETAILED SURVEY QUADRAT)

- 2007: S\_DSF04 Coastal Enriched Sandstone Sheltered Forest
- 2013: Coastal Enriched Sandstone Dry Forest
- 2017: PCT#1776 Smooth-barked Apple Red Bloodwood open forest on enriched sandstone slopes around Sydney and the Central Coast

PIDDING PARK		2007	2017	S_DSF04
Acacia terminalis	tall shrub	1	2	uninformative
Allocasuarina littoralis	tree	3	3	diagnostic
Anisopogon avenaceus	graminoid	1	1	
Banksia spinulosa ssp spinulosa	small shrub	1	1	constant
Billardiera scandens	scrambler/vine	1	1	diagnostic
Blechnum ambiguum	fern	0	1	
Cassytha glabella	scrambler/vine	3	3	uninformative
Cassytha pubescens	scrambler/vine	1	3	diagnostic
Cayratia clematidea	scrambler/vine	2	0	
Clematis aristata	scrambler/vine	1	2	
Clematis glycinoides var glycinoides	scrambler/vine	3	3	
Cryptostylis erecta	forb	2	0	
Dianella caerulea	graminoid	3	3	diagnostic
Dianella revoluta var revoluta	graminoid	2	1	
Dichondra repens	forb	1	2	
Dodonaea triquetra	small shrub	3	2	diagnostic
Elaeocarpus reticulatus	tall shrub	1	1	diagnostic
Entolasia stricta	graminoid	3	4	diagnostic
Eucalyptus pilularis	tree	1	1	diagnostic
Eucalyptus resinifera ssp resinifera	tree	1	1	diagnostic
Gahnia clarkei	graminoid	4	4	
Glochidion ferdinandi	tall shrub	3	3	diagnostic
Goodenia hederacea ssp hederacea	forb	1	0	diagnostic
Grevillea sericea	small shrub	1	0	
Hakea sericea	small shrub	3	2	diagnostic
Hibbertia obtusifolia	forb	1	1	
Hydrocotyle peduncularis	forb	1	0	
Kunzea ambigua	small shrub	1	1	
Lambertia formosa	small shrub	1	2	uninformative
Lasiopetalum ferrugineum var ferrugineum	small shrub	1	1	
Lepidosperma laterale	graminoid	4	4	diagnostic
Leptospermum trinervum	small shrub	1	0	diagnostic
Leucopogon juniperinus	small shrub	1	2	diagnostic
Lomandra cylindrica	graminoid	1	1	uninformative

Lomandra filiformis ssp coriacea	graminoid	1	1	
Lomandra gracilis	graminoid	1	2	diagnostic
Lomandra longifolia	graminoid	graminoid 4 4 d		diagnostic
Lomandra obliqua	graminoid	1	0	diagnostic
Lomatia silaifolia	small shrub	1	1	diagnostic
Micrantheum ericoides	forb	3	3	diagnostic
Microlaena stipoides var stipoides	graminoid	3	3	diagnostic
Notelaea longifolia	tree	2	2	diagnostic
Homalanthus nutans	tall shrub	1	0	
Oplismenus imbecillis	graminoid	3	2	
Ozothamnus diosmifolius	small shrub	1	0	diagnostic
Pandorea pandorana	scrambler/vine	1	2	
Persoonia linearis	small shrub	1	1	diagnostic
Phyllanthus hirtellus	small shrub	1	0	diagnostic
Pimelia linifolia	small shrub	1	0	
Pittosporum undulatum	tall shrub	1	3	diagnostic
Platylobium formosum ssp formosum	small shrub	1	1	diagnostic
Platysace lanceolata	small shrub	1	1	diagnostic
Polyscias sambucifolia	small shrub	3	3	diagnostic
Pomaderris lanigera	small shrub	1	0	
Pratia purpurascens	forb	3	2	diagnostic
Pteridium esculentum	fern	3	3	diagnostic
Pteris vittata	fern	1	3	
Senecio hispidulus var hispidulus	forb	1	0	
Smilax glyciphylla	scrambler/vine	0	2	diagnostic
Veronica plebeia	forb	1	0	
Zieria smithii	small shrub	3	0	diagnostic
Xanthorrhoea sp (minor?)	graminoid	1	0	
TOTAL SPECIES			46	33
Asparagus aethiopicus	scrambler/vine	0	3	
Centaurium sp	forb	3	2	
Cinnamomum camphora	tree	0	2	
Conyza sp	forb	3	0	
Ehrharta erecta	graminoid	3	3	
Gnaphalium sp	forb	3	0	
Lantana camara	small shrub	1	1	
Ligustrum lucidum	tree	3	4	
Ligustrum sinense	tall shrub	1	3	
Lonicera japonica	scrambler/vine	1	0	
Lonicera juponica			2	
Ochna serrulata	small shrub	1		
	small shrub forb	3	0	
Ochna serrulata				
Ochna serrulata Oxalis sp	forb	3	0	

Phoenix canariensis	tree	1	2	
Senna pendula	small shrub	0	2	

#### 7.2 STRANGERS CREEK (DETAILED SURVEY QUADRAT)

#### S\_WSF06

• 2007: S\_WSF06 Coastal Shale Sandstone Forest

• 2013: As above

• 2017: PCT# 1845 Coastal Shale Sandstone Forest

### S\_DSF04

• 2007: S\_DSF04 Coastal Enriched Sandstone Sheltered Forest

• 2013: Coastal Enriched Sandstone Dry Forest

• 2017: PCT#1776 Smooth-barked Apple - Red Bloodwood open forest on enriched sandstone slopes around Sydney and the Central Coast

UPPER STRANGERS CREEK		2007	2017	S_SWF06	S_DSF04
Acacia brownii	small shrub	1	0		
Acacia falcata	small shrub	3	1		
Acacia linifolia	small shrub	4	2	diagnostic	diagnostic
Acacia myrtifolia	small shrub	2	0		
Acacia suaveolens	small shrub	3	0		
Acacia terminalis	tall shrub	1	0		
Allocasuarina littoralis	tree	1	2	diagnostic	diagnostic
Angophora costata	tree	3	3	diagnostic	diagnostic
Aristida ramosa	graminoid	1	0		
Aristida vagans	graminoid	3	2	diagnostic	uninformativ e
Austrostipa pubescens	graminoid	4	3	diagnostic	diagnostic
Banksia spinulosa var spinulosa	small shrub	0	1	diagnostic	constant
Billardiera scandens	scrambler/vin e	2	3	diagnostic	diagnostic
Bossiaea obcordata	small shrub	2	2	diagnostic	diagnostic
Brunoniella pumilio	forb	2	1	diagnostic	
Bursaria spinosa	small shrub	1	0		
Caesia sp ?	forb	1	2		diagnostic
Cassinia aculeata	small shrub	3	2		
Cassytha pubescens	scrambler/vin e	2	3	diagnostic	diagnostic
Cheilanthes sieberi ssp sieberi	fern	2	0		
Clematis glycinoides	scrambler/vin e	1	2		
Daviesia ulicifolia	small shrub	1	0		
Dianella caerulea	graminoid	2	2	diagnostic	diagnostic
Dillwynia retorta	small shrub	2	0		
Dodonaea triquetra	small shrub	4	3	diagnostic	diagnostic
Echinopogon caespitosus	graminoid	1	1	diagnostic	uninformativ

					е
Elaeocarpus reticularis	tall shrub	1	1	uninformativ e	diagnostic
Entolasia stricta	graminoid	2	4	diagnostic	diagnostic
Eucalyptus resinifera	tree	2	2	diagnostic	diagnostic
Glochidion ferdinandi	tall shrub	0	1	uninformativ e	diagnostic
Glycine clandestina	scrambler/vin e	1	1	diagnostic	uninformativ e
Glycine microphylla	scrambler/vin e	2	2	uninformativ e	
Gonocarpus teucrioides	forb	1	0		
Goodenia hederacea ssp hederacea	forb	2	2	diagnostic	diagnostic
Grevillea sericea	small shrub	3	2	diagnostic	uninformativ e
Hakea dactyloides	small shrub	1	0		
Hakea sericea	small shrub	1	1	diagnostic	diagnostic
Hardenbergia violacea	scrambler/vin e	1	1	uninformativ e	uninformativ e
Hibbertia empetrifolia	forb	3	3	diagnostic	
Imperata cylindrica	graminoid	1	2	diagnostic	diagnostic
Lasiopetalum ferrugineum var ferrugineum	small shrub	0	2	diagnostic	uninformativ e
Lepidosperma laterale	graminoid	3	3	diagnostic	diagnostic
Leptospermum trinervium	small shrub	1	2		diagnostic
Leucopogon juniperinus	small shrub	2	4	diagnostic	diagnostic
Lindsaea linearis	fern	2	2	uninformativ e	uninformativ e
Lomandra filiformis ssp filiformis	graminoid	3	3	uninformativ e	uninformativ e
Lomandra gracilis	graminoid	1	1	uninformativ e	diagnostic
Lomandra longifolia	graminoid	4	4	diagnostic	diagnostic
Lomandra multiflora	graminoid	1	1	diagnostic	uninformativ e
Lomandra obliqua	graminoid	1	0		
Lomatia silaifolia	small shrub	1	2	diagnostic	diagnostic
Microlaena stipoides ssp stipoides	graminoid	5	4	diagnostic	diagnostic
Olearia microphylla	small shrub	1	0		
Oxalis perennans	forb	2	1		
Persoonia levis	small shrub	1	1	diagnostic	diagnostic
Phyllanthus hirtellus	small shrub	3	3	diagnostic	diagnostic
Pimelea linifolia ssp linifolia	small shrub	3	0		
Pittosporum undulatum	tall shrub	0	1	diagnostic	diagnostic
Platylobium formosum ssp formosum	small shrub	1	2	diagnostic	diagnostic
Platysace lanceolata	small shrub	3	3	uninformativ e	diagnostic
Polyscias sambucifolia	small shrub	2	3	diagnostic	diagnostic
Pomax umbellata	forb	1	0		

Pratia purpurascens	forb	3	3	diagnostic	diagnostic
Pseuderanthemum variabile	forb	1	2	uninformativ	uninformativ
				е	е
Pteridium esculentum	fern	1	3	diagnostic	diagnostic
Pultenaea elliptica	small shrub	1	0		
Pultenaea retusa	small shrub	1	0		
Pultenaea villosa	small shrub	2	2	uninformativ e	
Smilax glyciphylla	scrambler/vin e	0	2	diagnostic	diagnostic
Stylidium graminifolium	forb	1	0		
Syncarpia glomulifera	tree	0	3	diagnostic	diagnostic
Themeda australis	graminoid	4	4	diagnostic	diagnostic
Xanthorrhoea minor	graminoid	3	3		
Xanthosia tridentata	forb	2	0		
Zieria smithii	small shrub	3	3		diagnostic
Unknown grass	graminoid	0	2		
			57	38	36
Asparagus aethiopicus	scrambler/vin	1	0		
	е				
Freesia sp	graminoid	2	2		
Lantana camara	small shrub	1	1		
Ligustrum sinense	tall shrub	1	3		
Pavonia hastata	small shrub	3	2		
Ochna serrulata	small shrub	1	2		
Setaria sp	graminoid	1	0		

## 7.3 PIMELEA CURVIFLORA (DETAILED SURVEY QUADRAT)

## S\_WSF06

• 2007: S\_WSF06 Coastal Shale Sandstone Forest

• 2013: As above

• 2017: PCT# 1845 Coastal Shale Sandstone Forest

PIMELEA CURVIFLORA FOM		2007	2017	S_WSF06
Acacia brownii	small shrub	1	0	
*Acacia fimbriata (non-local native)	small shrub	1	1	
Acacia linifolia	small shrub	1	1	diagnostic
Acacia myrtifolia	small shrub	4	0	
Acacia terminalis	tall shrub	1	1	
Allocasuarina littoralis	tree	3	4	diagnostic
Angophora costata	tree	1	1	diagnostic
Anisopogon avenaceus	graminoid	2	2	uninformative
Aristida vagans	graminoid	2	3	diagnostic
Austrostipa pubescens	graminoid	6	4	diagnostic
Banksia spinulosa var spinulosa	small shrub	2	3	diagnostic

Billardiera scandens	scrambler/vine	2	3	diagnostic
Bossiaea obcordata	small shrub	3	3	diagnostic
Cassytha pubescens	scrambler/vine	4	3	constant
Corymbia gummifera	tree	3	2	diagnostic
Dianella caerulea	graminoid	3	3	diagnostic
Dianella revoluta var revoluta	graminoid	2	2	diagnostic
Dichelachne micrantha	graminoid	1	0	
Dillwynia retorta	small shrub	1	0	
Elaeocarpus reticulatus	tall shrub	0	1	uninformative
Entolasia marginata	graminoid	0	2	uninformative
Entolasia stricta	graminoid	4	5	diagnostic
Epacris microphylla	small shrub	2	0	
Epacris pulchella	small shrub	0	2	diagnostic
Eucalyptus resinifera	tree	2	2	diagnostic
Eucalyptus sclerophylla	tree	0	1	
Glochidion ferdinandi	tree	1	2	uninformative
Glycine clandestina	scrambler/vine	2	3	diagnostic
Gompholobium pinnatum	small shrub	1	1	
Gonocarpus teucrioides	forb	3	2	uninformative
Goodenia hederacea ssp hederacea	forb	2	2	diagnostic
Grevillea sericea	small shrub	3	2	diagnostic
Hardenbergia violacea	scrambler/vine	2	2	uninformative
Hibbertia sp aff riparia	forb	3	3	
Hovea linearis	small shrub	2	2	uninformative
Lepidosperma laterale	graminoid	2	3	diagnostic
Leptospermum trinervium	small shrub	1	1	
Lomandra filiformis ssp coriacea	graminoid	1	1	uninformative
Lomandra multiflora	graminoid	1	1	diagnostic
Lomandra obliqua	graminoid	1	2	diagnostic
Lomatia silaifolia	small shrub	2	3	diagnostic
Micrantheum ericoides	forb	3	2	diagnostic
Microlaena stipoides var stipoides	graminoid	1	3	diagnostic
Mirbelia rubiifolia	small shrub	2	2	
Notelaea longifolia	small shrub	1	1	uninformative
Opercularia aspera	forb	3	2	
Persoonia lanceolata	small shrub	1	1	
Persoonia laurina	small shrub	3	3	diagnostic
Persoonia mollis	small shrub	0	1	
Petrophile pulchella	small shrub	1	2	uninformative
Phyllanthus hirtellus	small shrub	4	4	diagnostic
Pimelia curviflora ssp curviflora	forb	3	0	
Pimelia linifolia ssp linifolia	forb	4	1	uninformative
Pittosporum undulatum	tall shrub	0	2	diagnostic
Polyscias sambuccifolia	small shrub	0	3	diagnostic

Pomax umbellata	forb	1	0	
Pultenaea paleacea	small shrub	2	0	
Smilax glyciphylla	scrambler/vine	0	1	diagnostic
Themeda australis	graminoid	4	3	diagnostic
Xanthorrhoea minor	graminoid	3	3	
Xylomelum pyriforme	tall shrub	2	3	
				29
Asparagus aethiopicus	scrambler/vine	0	1	
Cinnamomum camphora	tree	0	1	
Ochna serrulata	small shrub	0	3	

## 7.4 BURROWS PARK (DETAILED SURVEY QUADRAT)

# S\_WSF09

• 2007: S\_WSF09 Sydney Turpentine Ironbark Forest

• 2013: As above

• 2017: PCT#1281 Turpentine-Grey Ironbark open forest on shale in the Sydney Basin

BURROWS PARK		2007	2017	S_WSF09	S_WSF09
Acacia maidenii	tall shrub	0	1	2017	2007
Acacia parramattensis	tall shrub	3	3	diagnostic	diagnostic
Angophora floribunda	tree	3	3	diagnostic	diagnostic
Bursaria spinosa	small shrub	4	4	diagnostic	diagnostic
Cheilanthes sieberi ssp sieberi	fern	2	0		diagnostic
Clematis aristata	scrambler/vin e	1	0		uninformativ e
Clematis glycinoides var glycinoides	scrambler/vin e	4	4	diagnostic	diagnostic
Dianella caerulea	graminoid	3	3	diagnostic	diagnostic
Dichondra repens	forb	2	0		diagnostic
Digitaria parviflora	graminoid	4	2	diagnostic	diagnostic
Dodonaea triquetra	small shrub	4	2	diagnostic	diagnostic
Echinopogon caespitosus	graminoid	1	1	diagnostic	diagnostic
Einadia hastata	forb	3	0		diagnostic
Elaeocarpus reticulatus	tree	0	1	uninformative	
Entolasia marginata	graminoid	2	3	diagnostic	diagnostic
Entolasia stricta	graminoid	2	2	diagnostic	diagnostic
Eucalyptus pilularis	tree	1	1	diagnostic	diagnostic
Eucalyptus saligna	tree	1	1	diagnostic	diagnostic
Eustrephus latifolius	scrambler/vin e	2	4	diagnostic	diagnostic
Glochidion ferdinandi	tree	0	2	uninformative	
Glycine clandestina	scrambler/vin e	1	2	diagnostic	diagnostic
Glycine microphylla	scrambler/vin e	1	1	diagnostic	diagnostic
Imperata cylindrica var major	graminoid	2	2	diagnostic	diagnostic

Kennedia rubicunda	scrambler/vin	1	0		uninformativ e
Leucopogon juniperinus	small shrub	3	1	diagnostic	diagnostic
Lomandra filiformis ssp filiformis	graminoid	1	1	uninformativ e	uninformativ e
Lomandra longifolia	graminoid	4	4	diagnostic	diagnostic
Microlaena stipoides var stipoides	graminoid	4	3	diagnostic	diagnostic
Notelaea longifolia	small shrub	0	1	diagnostic	
Oplismenus imbecillis	graminoid	1	1	diagnostic	diagnostic
Oxalis perennans	forb	1	0		diagnostic
Ozothamnus diosmifolius	small shrub	1	0		diagnostic
Pandorea pandorana	scrambler/vin e	2	3	diagnostic	diagnostic
Pittosporum undulatum	small shrub	1	2	diagnostic	diagnostic
Poa affinis	graminoid	1	0		diagnostic
Polyscias sambucifolia	small shrub	2	3	diagnostic	diagnostic
Poranthera microphylla	forb	1	0		diagnostic
Pratia purpurascens	forb	2	1	diagnostic	diagnostic
Pseuderanthemum variabile	forb	4	3	diagnostic	diagnostic
Sigesbeckia orientalis	small shrub	3	0		
Themeda australis	graminoid	4	0		diagnostic
Trema tomentosa	small shrub	0	1		
Tylophora barbata	scrambler/vin e	3	3	diagnostic	diagnostic
Veronica plebeia	forb	3	0		diagnostic
Wahlenbergia gracilis	forb	1	0		
Zieria smithii	small shrub	4	4	diagnostic	diagnostic
		41	33	28	36
Asparagus aethiopicus	scrambler/vin e	1	3		
Asparagus asparagoides	scrambler/vin e	1	0		
Bidens pilosa	forb	1	3		
Cardiospermum grandiflorum	scrambler/vin e	1	0		
Cinnamomum camphora	tree	1	3		
Conyza sp.	forb	2	0		
Ehrharta erecta	graminoid	3	6		
Eriobotrya japonica	tree	0	1		
Freesia sp	graminoid	1	0		
Fumaria sp	forb	1	0		
Gnaphalium sp	forb	1	0		
Ligustrum lucidum	tall shrub	1	2		
Ligustrum sinense	tall shrub	0	3		
Lonicera japonica	scrambler/vin e	0	3		
Melia azedarach	tall shrub	0	1		
Ochna serrulata	small shrub	1	2		

Olea europaea ssp africana	tall shrub	1	2	
Oxalis sp	forb	1	0	
Phoenix canariensis	palm	1	3	
Senna pendula	small shrub	0	2	
Sida rhombifolia	forb	1	2	
Sonchus sp.	forb	1	0	
Tradescantia fluminensis	scrambler/vin	2	5	
	е			

#### 7.5 LAUREL PARK

### S\_WSF02

- 2007: S\_WSF02 Coastal Enriched Sandstone Moist Forest
- 2013: As above
- 2017: PCT#1841 Smooth-barked Apple-Blackbutt-Peppermint moist shrubby forest in sandstone gulies forests on coastal plateaux of the Sydney Basin

	LAUREL	S_WSF02
Acacia decurrens	У	
Acacia falcata	У	
Acacia parramattensis	У	
Acmena smithii	У	diagnostic
Allocasuarina littoralis	У	diagnostic
Angophora costata	У	diagnostic
Angophora floribunda	У	
Backhousia myrtifolia	У	diagnostic
Banksia marginata	У	
Breynia oblongifolia	У	diagnostic
Callistemon citrinus	У	
Callistemon linearifolius	У	
Calochlaena dubia	У	diagnostic
Calystegia marginata	У	
Cassinia aculeata	У	
Centella asiatica	У	
Ceratopetalum apetalum	У	diagnostic
Commelina cyanea	У	
Corymbia gummifera	У	
Dianella caerulea	У	diagnostic
Dichondra repens	У	uninformative
Elaeocarpus reticulatus	У	diagnostic
Eucalyptus pilularis	У	diagnostic
Eucalyptus resinifera ssp resinifera	У	
Eucalyptus saligna	У	
Geranium homeanum	У	
Glochidion ferdinandi	У	diagnostic

Homolanthus populifolius	У	uninformative
Juncus usitatus	У	
Lomandra longifolia	У	diagnostic
Macadamia tetraphylla	У	
Melaleuca quinquenervia	У	
Melaleuca stypheloides	У	
Microlaena stipoides var. stipoides	У	diagnostic
Oplismenus aemulus	У	uninformative
Persicaria lapathifolia	у	
Pittosporum undulatum	У	diagnostic
Rumex brownii	у	
Sigesbeckia orientalis ssp orientalis	У	
Syncarpia glomulifera	У	diagnostic
Trema tomentosa var. aspera	У	diagnostic
Tristaniopsis laurina	У	
		16

### 7.6 BURROWS PARK

## S\_WSF02

- 2007: S\_WSF02 Coastal Enriched Sandstone Moist Forest
- 2013: As above
- 2017: PCT#1841 Smooth-barked Apple-Blackbutt-Peppermint moist shrubby forest in sandstone gulies forests on coastal plateaux of the Sydney Basin

	BURROWS	S_WSF02
Acacia decurrens	У	
Acacia falcata	У	
Acacia fimbriata	У	
Acacia floribunda	У	
Acacia implexa	У	
Acacia longifolia	У	
Acacia parramattensis	У	
Acmena smithii	У	diagnostic
Adiantum aethiopicum	У	diagnostic
Allocasuarina littoralis	У	diagnostic
Angophora costata	У	diagnostic
Angophora floribunda	У	
Asplenium australasicum	У	
Backhousia myrtifolia	У	diagnostic
Banksia marginata	У	
Banksia serrata	У	uninformative
Billardiera scandens	У	diagnostic
Blechnum ambiguum	У	diagnostic
Blechnum cartilagineum	У	diagnostic

	1	1
Breynia oblongifolia	У	diagnostic
Bursaria spinosa	У	
Callistemon citrinus	У	
Callistemon linearifolius	У	
Calochlaena dubia	У	diagnostic
Calystegia marginata	У	
Cassinia aculeata	У	
Cayratia clematidea	У	
Centella asiatica	У	
Ceratopetalum	У	diagnostic
gummiferum		
Christella dentata	У	
Clematis glycinoides	У	diagnostic
Clerodendrum	У	diagnostic
tomentosum		
Commelina cyanea	У	
Convolvulus erubescens	У	
Cyathea australis	У	
Dianella caerulea	У	diagnostic
Dichondra repens	У	uninformative
Digitaria parviflora	У	
Dodonaea triquetra	У	diagnostic
Doodia caudata var	У	
caudata		
Echinopogon caespitosus	У	
Einadia hastata	У	
Elaeocarpus reticulatus	У	diagnostic
Entolasia marginata	У	uninformative
Entolasia stricta	У	
Eucalyptus paniculata	У	
Eucalyptus pilularis	У	diagnostic
Eucalyptus saligna	У	
Eustrephus latifolius	У	diagnostic
Ficus rubiginosa	У	
Fieldia australis	У	
Geranium homeanum	У	
Glochidion ferdinandi	У	diagnostic
Glycine clandestina	У	uninformative
Glycine microphylla	У	
Hakea dactyloides	У	
Hakea sericea	У	
Hardenbergia violacea	У	uninformative
Histiopteris incisa	У	
Homolanthus populifolius	У	uninformative
Hydrocotyle sibthorpioides	У	

[=peduncularis]		
Hypolepis muelleri	У	
Imperata cylindrica var	У	uninformative
major		
Indigofera australis	У	
Juncus subsecundus	У	
Juncus usitatus	У	
Kennedia rubicunda	У	diagnostic
Kunzea ambigua	у	
Lepidosperma laterale	у	diagnostic
Leptospermum	у	
juniperinum		
Livistona australis	У	diagnostic
Lomandra filiformis ssp.	у	uninformative
filiformis		
Lomandra longifolia	У	diagnostic
Macadamia tetraphylla	У	
Melaleuca decora	У	
Melaleuca lineariifolia	у	
Melaleuca thymifolia	у	
Melia azedarach	у	
Micrantheum ericoides	У	
Microlaena stipoides var.	У	diagnostic
stipoides	*	
Notelaea longifolia	У	diagnostic
Oplismenus aemulus	У	uninformative
Oplismenus imbecillis	у	diagnostic
Ozothamnus diosmifolius	у	uninformative
Pandorea pandorana	У	diagnostic
Pellaea falcata var falcata	У	
Phyllanthus gunnii	У	
Pittosporum undulatum	У	diagnostic
Platycerium bifurcatum	У	3
Polyscias sambucifolia	У	uninformative
Long leaflets	'	
Polyscias sambucifolia	у	
Short leaflets		
Pomaderris elliptica	У	
Pratia purpurascens	У	uninformative
Pseuderanthemum	У	diagnostic
variabile		
Pteridium esculentum	У	diagnostic
Pultenaea daphnoides	У	diagnostic
Pultenaea flexilis	У	diagnostic
Rumex brownii	У	
Senecio hispidulus var.	У	

hispidulus		
Sigesbeckia orientalis ssp	У	
orientalis		
Solanum aviculare	У	
Syncarpia glomulifera	У	diagnostic
Trema tomentosa var.	У	diagnostic
aspera		
Veronica plebeia	У	
Wahlenbergia communis	У	
Xylomelum pyriforme	У	
Zieria smithii	У	diagnostic
Guioa semiglauca	y?	
		35

#### 7.7 BARTON PARK

### S\_WSF09

• 2007: S\_WSF09 Sydney Turpentine Ironbark Forest

• 2013: As above

• 2017: PCT#1281 Turpentine-Grey Ironbark open forest on shale in the Sydney Basin

#### S\_WSF02

• 2007: S\_WSF02 Coastal Enriched Sandstone Moist Forest

• 2013: As above

• 2017: PCT#1841 Smooth-barked Apple-Blackbutt-Peppermint moist shrubby forest in sandstone gulies forests on coastal plateaux of the Sydney Basin

	BARTON	S_WSF09	S_WSF02
Acacia decurrens	У	uninformative	
Acacia falcata	У	diagnostic	
Acacia longifolia	у	uninformative	
Acacia terminalis	у		uninformative
Acacia ulicifolia	У	uninformative	uninformative
Adiantum aethiopicum	У	uninformative	diagnostic
Allocasuarina littoralis	У	uninformative	uninformative
Alocasia brisbanensis	У		
Angophora costata	У	diagnostic	diagnostic
Angophora floribunda	у	diagnostic	
Asplenium australasicum	У		
Bursaria spinosa	У	diagnostic	
Calochlaena dubia	У	uninformative	diagnostic
Calystegia marginata	У		
Cassinia aculeata	У		
Cassytha glabella	У		
Cayratia clematidea	У		
Centella asiatica	У	diagnostic	

Christella dentata	у		
Clerodendrum tomentosum	У	uninformative	diagnostic
Commelina cyanea	У	uninformative	
Cyathea australis	У		
Cyperus sanguinolentis	У		
Dianella caerulea	у	diagnostic	diagnostic
Dianella prunina	У		
Dichondra repens	У	diagnostic	uninformative
Dodonaea triquetra	у	diagnostic	diagnostic
Doodia aspera	У		
Elaeocarpus reticulatus	У	uninformative	diagnostic
Entolasia marginata	У	diagnostic	uninformative
Entolasia stricta	У	diagnostic	diagnostic
Eucalyptus pilularis	У	diagnostic	diagnostic
Eucalyptus piperita	У		diagnostic
Eucalyptus resinifera ssp	У	diagnostic	
resinifera	'	anagara ana	
Euchiton japonicus	У		
Eustrephus latifolius	У	diagnostic	diagnostic
Exocarpos cupressiformis	У	diagnostic	1
Geranium homeanum	У		
Glochidion ferdinandi	У	uninformative	diagnostic
Hakea sericea	У	uninformative	
Juncus usitatus	У		
Livistona australis	У		diagnostic
Lomandra filiformis ssp.	У	uninformative	uninformative
correacea			
Lomandra longifolia	У	diagnostic	diagnostic
Lomatia silaifolia	У	uninformative	uninformative
Microlaena stipoides var. stipoides	У	diagnostic	diagnostic
Notelaea longifolia	У	diagnostic	diagnostic
Oplismenus aemulus	У	diagnostic	uninformative
Oxalis perennens	У	diagnostic	
Ozothamnus diosmifolius	У	diagnostic	uninformative
Pandorea pandorana	У	diagnostic	diagnostic
Persicaria lapathifolia	У	2.05.10300	2.05.10000
Pittosporum revolutum	У	diagnostic	diagnostic
Pittosporum undulatum	У	diagnostic	diagnostic
Polyscias sambucifolia Long	У	diagnostic	uninformative
leaflets	,	3.05.10366	3ormative
Polyscias sambucifolia Short leaflets	У		
Pseuderanthemum variabile	У	diagnostic	diagnostic
Pteridium esculentum	У		diagnostic
Rapanea variabilis	У		

Sigesbeckia orientalis ssp	У			
orientalis				
Smilax glyciphylla	У	uninformative	diagnostic	
Syncarpia glomulifera	У	diagnostic	diagnostic	
Veronica plebeia	У	diagnostic		
Wahlenbergia gracilis	У			
Xanthorrhoea arborea	У		diagnostic	
Xylomelum pyriforme	У			
Zieria smithii	У	diagnostic	diagnostic	
		28		25

### 7.8 AITCHANDER PARK

### S\_WSF09

• 2007: S\_WSF09 Sydney Turpentine Ironbark Forest

• 2013: As above

• 2017: PCT#1281 Turpentine-Grey Ironbark open forest on shale in the Sydney Basin

	AITCHANDER	S_WSF09
Acacia decurrens	У	uninformative
Acacia terminalis	У	
Acmena smithii	У	
Allocasuarina littoralis	У	uninformative
Allocasuarina torulosa	У	diagnostic
Angophora costata	У	diagnostic
Angophora floribunda	У	diagnostic
Asplenium australasicum	У	
Backhousia myrtifolia	У	
Breynia oblongifolia	У	diagnostic
Bursaria spinosa	У	diagnostic
Callicoma serratifolia	У	
Calochlaena dubia	У	uninformative
Ceratopetalum apetalum	У	
Christella dentata	У	
Clematis glycinoides	У	diagnostic
Commelina cyanea	У	uninformative
Cyathea australis	У	
Dianella caerulea	У	diagnostic
Dodonaea triquetra	У	diagnostic
Elaeocarpus reticulatus	У	uninformative
Entolasia marginata	У	diagnostic
Eucalyptus pilularis	У	diagnostic
Eucalyptus piperita	У	
Eucalyptus resinifera ssp resinifera	У	diagnostic
Eucalyptus saligna	У	diagnostic

Ficus rubiginosa	у	
Geranium homeanum	У	
Glochidion ferdinandi	У	uninformative
Histiopteris incisa	У	
Homolanthus populifolius	У	diagnostic
Hypolepis muelleri	У	
Juncus subsecundus	У	
Lomandra longifolia	У	diagnostic
Melaleuca stypheloides	У	
Melia azedarach	У	diagnostic
Microlaena stipoides var. stipoides	У	diagnostic
Oplismenus aemulus	У	diagnostic
Oplismenus imbecillis	У	diagnostic
Pandorea pandorana	У	diagnostic
Pittosporum undulatum	У	diagnostic
Polyscias sambucifolia Short leaflets	У	diagnostic
Pteridium esculentum	У	
Rapanea variabilis	У	
Sigesbeckia orientalis ssp orientalis	У	
Solanum aviculare	У	
Syncarpia glomulifera	У	diagnostic
Tetragonia tetragonoides	У	
Trema tomentosa var. aspera	У	
Veronica plebeia	У	diagnostic
		23

### 7.9 MINGA RESERVE

### S\_WSF09

• 2007: S\_WSF09 Sydney Turpentine Ironbark Forest

• 2013: As above

• 2017: PCT#1281 Turpentine-Grey Ironbark open forest on shale in the Sydney Basin

	MINGA	S_WSF09
Acacia longifolia	У	uninformative
Acacia terminalis	у	
Acacia ulicifolia	У	uninformative
Acmena smithii	У	
Allocasuarina littoralis	у	uninformative
Angophora costata	у	diagnostic
Asplenium australasicum	у	
Banksia marginata	у	
Blechnum cartilagineum	у	
Bothriochloa macra	У	
Breynia oblongifolia	У	diagnostic

Bursaria spinosa	у	diagnostic
Calochlaena dubia	у	uninformative
Calystegia marginata	у	
Carex appressa	у	
Christella dentata	у	
Clerodendrum tomentosum	У	uninformative
Commelina cyanea	у	uninformative
Cyathea australis	у	
Desmodium rhytidophyllum	у	
Dianella caerulea	У	diagnostic
Dianella prunina	у	-
Dodonaea triquetra	у	diagnostic
Entolasia marginata	У	diagnostic
Eucalyptus pilularis	у	diagnostic
Eustrephus latifolius	у	diagnostic
Ficus macrophylla	у	
Gahnia melanocarpa	у	
Geranium homeanum	у	
Glochidion ferdinandi	у	uninformative
Hardenbergia violacea	у	diagnostic
Homolanthus populifolius	У	diagnostic
Livistona australis	у	
Lomandra longifolia	У	diagnostic
Melia azedarach	У	diagnostic
Microlaena stipoides var. stipoides	У	diagnostic
Notelaea longifolia	У	diagnostic
Oplismenus imbecillis	У	diagnostic
Persicaria lapathifolia	У	
Phyllanthus hirtellus	У	uninformative
Pittosporum undulatum	У	diagnostic
Plectranthus parviflorus	У	
Polyscias sambucifolia Long leaflets	У	diagnostic
Pseuderanthemum variabile	У	diagnostic
Rapanea variabilis	У	
Sigesbeckia orientalis ssp orientalis	У	
Syncarpia glomulifera	У	diagnostic
Tristaniopsis laurina	У	
Viola hederacea	У	diagnostic
Zieria smithii	У	diagnostic
Guioa semiglauca	y?	
		21

# 7.10 FIELD OF MARS RESERVE FOM#2 (ACA, 2016)

S\_WSF06

- 2007: S\_WSF06 Coastal Shale Sandstone Forest
- 2013: As above
- 2017: PCT# 1845 Coastal Shale Sandstone Forest

	FOM#2	S_WSF06
Allocasuarina littoralis	У	diagnostic
Breynia oblongifolia	У	
Clematis glycinoides	У	
Cymbopogon refractus	У	
Dianella caerulea	У	diagnostic
Dichondra repens	У	
Dodonaea triquetra	У	diagnostic
Echinopogon ovatus	У	
Elaeocarpus reticulatus	У	uninformative
Entolasia stricta	У	diagnostic
Eucalyptus punctata	У	
Eucalyptus resinifera ssp resinifera	У	diagnostic
Eustrephus latifolius	У	
Glochidion ferdinandi	У	uninformative
Glycine clandestina	У	diagnostic
Hibbertia aspera	У	diagnostic
Lepidosperma laterale	У	diagnostic
Leucopogon juniperinus	У	diagnostic
Lomandra longifolia	У	diagnostic
Lomandra multiflora	У	diagnostic
Lomatia silaifolia	У	diagnostic
Melia azedarach	У	
Microlaena stipoides var. stipoides	У	diagnostic
Oplismenus aemulus	У	
Pandorea pandorana	У	
Pittosporum undulatum	У	diagnostic
Polyscias sambucifolia	У	diagnostic
Pseuderanthemum variabile	У	uninformative
Smilax glyciphylla	У	diagnostic
Syncarpia glomulifera	У	diagnostic
Themeda australis	У	diagnostic
		18

### 7.11 FIELD OF MARS RESERVE FOM #3 (ACA, 2016)

### S\_WSF02

- 2007: S\_WSF02 Coastal Enriched Sandstone Moist Forest
- 2013: As above
- 2017: PCT#1841 Smooth-barked Apple-Blackbutt-Peppermint moist shrubby forest in sandstone gulies forests on coastal plateaux of the Sydney Basin

	FOM#3	S_WSF02
Asplenium australasicum	У	
Asplenium flabellifolium	У	diagnostic
Austromyrtus tenuifolia	У	
Callicoma serratifolia	У	diagnostic
Calochlaena dubia	У	diagnostic
Ceratopetalum apetalum	У	diagnostic
Cryptostylis subulata	У	
Dianella caerulea	У	diagnostic
Doodia caudata var caudata	У	
Entolasia marginata	У	uninformative
Entolasia stricta	У	diagnostic
Gahnia clarkei	У	
Hibbertia dentata	У	diagnostic
Lambertia formosa	У	
Lepidosperma elatius	У	diagnostic
Lomandra longifolia	У	diagnostic
Lomatia silaifolia	У	uninformative
Oplismenus imbecillis	У	diagnostic
Pandorea pandorana	У	diagnostic
Pellaea nana	У	
Pittosporum undulatum	У	diagnostic
Poa affinis	У	diagnostic
Pteridium esculentum	У	diagnostic
Smilax glyciphylla	У	diagnostic
Tristaniopsis laurina	У	
Xanthosia pilosa	У	uninformative
Zieria smithii	У	diagnostic
		16

### 7.12 FIELD OF MARS RESERVE FOM #5 (ACA, 2016)

- 2007: S\_DSF04 Coastal Enriched Sandstone Sheltered Forest
- 2013: Coastal Enriched Sandstone Dry Forest
- 2017: PCT#1776 Smooth-barked Apple Red Bloodwood open forest on enriched sandstone slopes around Sydney and the Central Coast

	FOM#5	S_DSF04
Acacia linifolia	У	diagnostic
Acacia longifolia	У	uninformative
Acacia suaveolens	У	diagnostic
Acacia terminalis	У	uninformative
Allocasuarina littoralis	У	diagnostic
Angophora costata	У	diagnostic

A continuation much account	T	dia au antin
Austrostipa pubescens	У	diagnostic
Billardiera scandens	У	diagnostic
Breynia oblongifolia	У	uninformative
Cassytha pubescens	У	diagnostic
Correa reflexa	У	diagnostic
Dianella caerulea	У	diagnostic
Digitaria parviflora	У	
Dodonaea triquetra	У	diagnostic
Echinopogon caespitosus	У	uninformative
Elaeocarpus reticulatus	У	diagnostic
Entolasia stricta	У	diagnostic
Epacris pulchella	У	diagnostic
Eragrostis brownii	У	uninformative
Eucalyptus piperita	У	diagnostic
Eucalyptus resinifera ssp resinifera	У	diagnostic
Glycine clandestina	У	uninformative
Gonocarpus teucrioides	У	diagnostic
Goodenia hederacea	У	diagnostic
Grevillea sericea	У	uninformative
Hakea salicifolia ssp salicifolia	У	
Juncus continuus	У	
Kennedia rubicunda	У	uninformative
Kunzea ambigua	У	uninformative
Lepidosperma laterale	У	diagnostic
Leucopogon ericoides	У	uninformative
Leucopogon juniperinus	У	diagnostic
Leucopogon lanceolatus	у	uninformative
Lindsaea linearis	у	uninformative
Lomandra longifolia	у	diagnostic
Lomandra obliqua	у	diagnostic
Lomatia silaifolia	у	diagnostic
Melaleuca lineariifolia	у	
Micrantheum ericoides	у	diagnostic
Microlaena stipoides var. stipoides	У	diagnostic
Oplismenus aemulus	У	uninformative
Ozothamnus diosmifolius	у	diagnostic
Pandorea pandorana	у	diagnostic
Persoonia levis	у	diagnostic
Phyllanthus hirtellus	у	diagnostic
Pimelea linifolia	у	uninformative
Pittosporum undulatum	у	diagnostic
Platylobium formosum ssp formosum	у	diagnostic
Platysace linearifolia	у	uninformative
Poa affinis	у	diagnostic
. oa ajjiino	7	alagilostic

Polyscias sambucifolia	У	diagnostic
Pratia purpurascens	У	diagnostic
Pteridium esculentum	У	diagnostic
Pultenaea tuberculata	У	
Schoenus melanostachys	У	diagnostic
Smilax glyciphylla	У	diagnostic
Xanthosia tridentata	У	diagnostic
		37

# 7.13 FIELD OF MARS RESERVE GT QA (ACA, 2016)

### S\_WSF06

• 2007: S\_WSF06 Coastal Shale Sandstone Forest

• 2013: As above

• 2017: PCT# 1845 Coastal Shale Sandstone Forest

	GT QA	S_WSF06
Acacia longifolia	У	uninformative
Allocasuarina littoralis	У	diagnostic
Angophora costata	У	diagnostic
Banksia spinulosa var spinulosa	У	diagnostic
Bossiaea obcordata	У	diagnostic
Breynia oblongifolia	У	
Carex breviculmis	У	
Centella asiatica	У	
Clematis glycinoides	У	
Dianella caerulea	У	diagnostic
Dianella revoluta	У	diagnostic
Elaeocarpus reticulatus	У	uninformative
Entolasia stricta	У	diagnostic
Eucalyptus resinifera ssp resinifera	У	diagnostic
Gahnia clarkei	У	
Glochidion ferdinandi	У	uninformative
Gonocarpus tetragynus	У	uninformative
Homolanthus populifolius	У	uninformative
Hypolepis muelleri	У	
Imperata cylindrica var major	У	diagnostic
Lepidosperma laterale	У	diagnostic
Leptospermum polygalifolium ssp polygalifolium	У	uninformative
Lomandra filiformis ssp. filiformis	У	uninformative
Lomandra gracilis	У	uninformative
Lomandra longifolia	У	diagnostic
Lomandra multiflora	У	diagnostic
Lomatia silaifolia	у	diagnostic

Melaleuca lineariifolia	У	
Microlaena stipoides var. stipoides	У	diagnostic
Notelaea longifolia	У	uninformative
Oplismenus aemulus	У	
Oplismenus imbecillis	У	
Pandorea pandorana	У	
Pittosporum undulatum	У	diagnostic
Platylobium formosum ssp formosum	У	diagnostic
Polyscias sambucifolia	У	diagnostic
Pratia purpurascens	У	diagnostic
Pteridium esculentum	У	diagnostic
Schoenus apogon	У	
Smilax glyciphylla	У	diagnostic
Themeda australis	У	diagnostic
Xanthorrhoea media ssp. media	У	uninformative
		21

### 7.14 FIELD OF MARS RESERVE GT QC (ACA, 2016)

- 2007: S\_DSF04 Coastal Enriched Sandstone Sheltered Forest
- 2013: Coastal Enriched Sandstone Dry Forest
- 2017: PCT#1776 Smooth-barked Apple Red Bloodwood open forest on enriched sandstone slopes around Sydney and the Central Coast

	GT QC	S_DSF04
Acacia linifolia	У	diagnostic
Acianthus fornicatus	У	
Allocasuarina littoralis	У	diagnostic
Angophora costata	У	diagnostic
Austrostipa pubescens	У	diagnostic
Banksia spinulosa var spinulosa	У	diagnostic
Billardiera scandens	У	diagnostic
Bossiaea obcordata	У	diagnostic
Calochlaena dubia	У	
Cassytha pubescens	У	diagnostic
Clematis glycinoides	У	
Cryptostylis erecta	У	
Cyathochaeta diandra	У	diagnostic
Dianella caerulea	У	diagnostic
Dianella revoluta	У	uninformative
Dodonaea triquetra	У	diagnostic
Elaeocarpus reticulatus	У	diagnostic
Entolasia stricta	У	diagnostic
Gonocarpus teucrioides	у	diagnostic

Homolanthus populifolius	У	uninformative
Imperata cylindrica var major	У	diagnostic
Lepidosperma laterale	У	diagnostic
Leptospermum trinervium	У	diagnostic
Leucopogon lanceolatus	У	uninformative
Lomandra filiformis ssp. filiformis	У	uninformative
Lomandra gracilis	У	diagnostic
Lomandra longifolia	У	diagnostic
Lomandra multiflora	У	uninformative
Lomatia silaifolia	У	diagnostic
Micrantheum ericoides	У	diagnostic
Microlaena stipoides var. stipoides	У	diagnostic
Monotoca scoparia	У	
Ozothamnus diosmifolius	У	diagnostic
Pandorea pandorana	У	diagnostic
Panicum simile	У	uninformative
Persoonia levis	У	diagnostic
Persoonia linearis	У	diagnostic
Phyllanthus hirtellus	У	diagnostic
Pittosporum undulatum	У	diagnostic
Platylobium formosum ssp formosum	У	diagnostic
Platysace lanceolata	У	diagnostic
Polyscias sambucifolia	У	diagnostic
Pteridium esculentum	У	diagnostic
Smilax glyciphylla	У	diagnostic
Themeda australis	У	diagnostic
Woolsia pungens	У	
Xanthorrhoea arborea	У	uninformative
Xanthosia pilosa	У	diagnostic
Xylomelum pyriforme	У	uninformative
		35

### 7.15 FIELD OF MARS RESERVE GT QD (ACA, 2016)

## S\_WSF09

• 2007: S\_WSF09 Sydney Turpentine Ironbark Forest

• 2013: As above

• 2017: PCT#1281 Turpentine-Grey Ironbark open forest on shale in the Sydney Basin

	GT QD	S_WSF09
Acacia linifolia	У	uninformative
Acacia terminalis	У	
Allocasuarina littoralis	У	uninformative
Allocasuarina torulosa	У	diagnostic
Angophora costata	У	diagnostic

405

A		:
Austrostipa pubescens	У	uninformative
Banksia spinulosa var spinulosa	У	dia ana asti a
Billardiera scandens	У	diagnostic
Breynia oblongifolia Burchardia umbellata	У	diagnostic
	У	
Cassytha pubescens Cheilanthes sieberi	У	uninformative
	У	diagnostic
Clematis glycinoides	У	diagnostic
Cyathochaeta diandra	У	d'anna d'a
Dianella caerulea	У	diagnostic
Dianella revoluta	У	uninformative
Dodonaea triquetra	У	diagnostic
Elaeocarpus reticulatus	У	uninformative
Entolasia stricta	У	diagnostic
Eucalyptus globoidea	У	diagnostic
Eucalyptus resinifera ssp resinifera	У	diagnostic
Glochidion ferdinandi	У	uninformative
Goodenia bellidifolia	У	
Goodenia hederacea	У	
Hibbertia aspera	У	diagnostic
Homolanthus populifolius	У	diagnostic
Imperata cylindrica var major	У	diagnostic
Lepidosperma laterale	У	diagnostic
Leucopogon juniperinus	У	diagnostic
Lomandra filiformis ssp. filiformis	У	uninformative
Lomandra longifolia	У	diagnostic
Lomandra multiflora	У	diagnostic
Lomatia silaifolia	У	uninformative
Microlaena stipoides var. stipoides	У	diagnostic
Notelaea longifolia	У	diagnostic
Oplismenus imbecillis	У	diagnostic
Oxalis exilis	У	diagnostic
Pandorea pandorana	У	diagnostic
Paspalidium distans	У	
Phyllanthus hirtellus	У	uninformative
Pittosporum revolutum	У	diagnostic
Platylobium formosum ssp formosum	У	diagnostic
Poa sieberiana	У	
Polyscias sambucifolia	У	diagnostic
Pomaderris lanigera	У	
Pratia purpurascens	У	diagnostic
Pseuderanthemum variabile	У	diagnostic
Pteridium esculentum	У	
Smilax glyciphylla	у	uninformative

Syncarpia glomulifera	У	diagnostic
Themeda australis	У	diagnostic
Tricoryne simplex	У	
Xanthorrhoea media ssp. media	У	
		30

### 7.16 FIELD OF MARS RESERVE GTb (ACA, 2016)

### S\_WSF09

• 2007: S\_WSF09 Sydney Turpentine Ironbark Forest

• 2013: As above

• 2017: PCT#1281 Turpentine-Grey Ironbark open forest on shale in the Sydney Basin

	GTb	S_WSF09
Acacia longifolia	У	uninformative
Breynia oblongifolia	У	diagnostic
Callistemon linearis	У	
Calystegia marginata	У	
Eucalyptus pilularis	У	diagnostic
Eucalyptus punctata	У	uninformative
Geranium homeanum	У	
Imperata cylindrica var	У	diagnostic
major		
Juncus usitatus	У	
Microlaena stipoides var.	У	diagnostic
stipoides		
Pittosporum undulatum	У	diagnostic
Pteris tremula	У	
Syncarpia glomulifera	У	diagnostic
		6

#### 7.17 TYRELL PARK

#### S\_WSF09

• 2007: S\_WSF09 Sydney Turpentine Ironbark Forest

• 2013: As above

• 2017: PCT#1281 Turpentine-Grey Ironbark open forest on shale in the Sydney Basin

TYRELL	STIF	
Angophora costata	У	diagnostic
Bursaria spinosa	У	diagnostic
Dianella prunina	У	
Dichondra repens	У	diagnostic
Elaeocarpus reticulatus	У	uninformative
Entolasia marginata	У	diagnostic
Entolasia stricta	У	diagnostic

Eucalyptus punctata	У		uninforma	tive
Eucalyptus resinifera ssp resinifera	У		diagnostic	
Glycine clandestina	У		diagnostic	
Glycine microphylla	У		diagnostic	
Lomandra longifolia	У		diagnostic	
Melaleuca lineariifolia	У			
Microlaena stipoides var. stipoides	У		diagnostic	
Oplismenus aemulus	У		diagnostic	
Oplismenus imbecillis	У		diagnostic	
Pomaderris discolor	У			
Pseuderanthemum variabile	У		diagnostic	
Syncarpia glomulifera	У		diagnostic	
Tristaniopsis laurina	У		_	
		20		14

### 7.18 FIELD OF MARS RESERVE STIF south

## S\_WSF09

• 2007: S\_WSF09 Sydney Turpentine Ironbark Forest

• 2013: As above

• 2017: PCT#1281 Turpentine-Grey Ironbark open forest on shale in the Sydney Basin

FIELD OF MARS	STIF (south)	
Acacia longifolia	У	uninformative
Angophora costata	У	diagnostic
Austrostipa pubescens	У	uninformative
Blechnum ambiguum	У	
Breynia oblongifolia	У	diagnostic
Clematis glycinoides	у	diagnostic
Commelina cyanea	у	uninformative
Dianella caerulea	у	diagnostic
Dichelachne micrantha	у	diagnostic
Dichondra repens	У	diagnostic
Epilobium billardierianum	у	
Eucalyptus pilularis	у	diagnostic
Ficus coronata	у	
Glycine microphylla	у	diagnostic
Homolanthus populifolius	у	
Juncus usitatus	У	
Leptospermum polygalifolium ssp polygalifolium	У	
Lomandra longifolia	у	diagnostic
Melaleuca lineariifolia	У	
Microlaena stipoides var. stipoides	У	diagnostic
Oplismenus aemulus	У	diagnostic

Podocarpus elatus	У			
Pteridium esculentum	У			
Pultenaea microphylla	У			
Senecio diaschides	У			
Sigesbeckia orientalis ssp orientalis	У			
Syncarpia glomulifera	У		diagnostic	
Themeda australis	У		diagnostic	
Viola betonicifolia	У			
		29		13

## 7.19 FIELD OF MARS RESERVE CSSF south

## S\_WSF06

• 2007: S\_WSF06 Coastal Shale Sandstone Forest

• 2013: As above

• 2017: PCT# 1845 Coastal Shale Sandstone Forest

FIELD OF MARS	CSSF (south)	
Acacia longifolia	У	uninformative
Acacia suaveolens	У	uninformative
Acacia terminalis	У	
Angophora costata	У	diagnostic
Angophora floribunda	У	
Banksia serrata	У	uninformative
Billardiera scandens	У	diagnostic
Breynia oblongifolia	У	
Calochlaena dubia	У	
Cassytha glabella	У	uninformative
Caustis flexuosa	У	uninformative
Commelina cyanea	У	
Desmodium rhytidophyllum	У	
Dianella caerulea	У	diagnostic
Elaeocarpus reticulatus	У	uninformative
Entolasia marginata	У	uninformative
Entolasia stricta	У	diagnostic
Eucalyptus piperita	У	uninformative
Eucalyptus resinifera ssp resinifera	У	diagnostic
Eustrephus latifolius	У	
Imperata cylindrica var major	У	diagnostic
Kennedia prostrata	У	
Kunzea ambigua	У	uninformative
Lepidosperma filiforme	У	
Lepidosperma laterale	У	diagnostic
Leucopogon juniperinus	У	diagnostic
Lomandra longifolia	У	diagnostic

Marsdenia suaveolens	У	
Microlaena stipoides var. stipoides	У	diagnostic
not identified	У	
Notelaea longifolia	У	uninformative
Oplismenus imbecillis	У	
Ozothamnus diosmifolius	У	diagnostic
Persoonia levis	У	diagnostic
Persoonia mollis	У	
Phyllanthus hirtellus	У	diagnostic
Pittosporum undulatum	У	diagnostic
Platylobium formosum ssp formosum	У	diagnostic
Polyscias sambucifolia	У	diagnostic
Pratia purpurascens	У	diagnostic
Pteridium esculentum	У	diagnostic
Smilax glyciphylla	У	diagnostic
Xanthosia tridentata	У	diagnostic
Zieria smithii	У	
		20

### 7.20 FIELD OF MARS RESERVE CSSF west

### S\_WSF06

• 2007: S\_WSF06 Coastal Shale Sandstone Forest

• 2013: As above

• 2017: PCT# 1845 Coastal Shale Sandstone Forest

FIELD OF MARS	1CSSF (wes	st)
Acacia parramattensis	У	
Allocasuarina littoralis	У	diagnostic
Angophora costata	У	diagnostic
Angophora floribunda	У	
Austrostipa pubescens	У	diagnostic
Blechnum ambiguum	У	
Breynia oblongifolia	У	
Bursaria spinosa	У	uninformative
Callicoma serratifolia	У	
Cayratia clematidea	У	
Ceratopetalum apetalum	У	
Cheilanthes sieberi	У	
Christella dentata	У	
Clematis glycinoides	У	
Commelina cyanea	У	
Cyathochaeta diandra	У	diagnostic
Dianella caerulea	У	diagnostic
Dichondra repens	У	

Dodonaea triquetra	у	diagnostic
Entolasia marginata	У	uninformative
Entolasia stricta	у	diagnostic
Eucalyptus piperita	У	uninformative
Eucalyptus resinifera ssp resinifera	У	diagnostic
Eustrephus latifolius	У	
Geranium homeanum	у	
Glochidion ferdinandi	у	uninformative
Glycine microphylla	у	uninformative
Gynochthodes [=Morinda] jasminoides	У	
Hakea sericea	у	diagnostic
Hibbertia aspera	у	diagnostic
Homolanthus populifolius	У	uninformative
Imperata cylindrica var major	У	diagnostic
Lepidosperma laterale	у	diagnostic
Leucopogon juniperinus	У	diagnostic
Lomandra longifolia	у	diagnostic
Melaleuca lineariifolia	у	
Microlaena stipoides var. stipoides	у	diagnostic
Oplismenus aemulus	у	
Pandorea pandorana	у	
Paspalidium distans	У	
Pittosporum undulatum	у	diagnostic
Polyscias sambucifolia	У	diagnostic
Pseuderanthemum variabile	У	uninformative
Pteridium esculentum	У	diagnostic
Rubus parvifolius	у	
Sigesbeckia orientalis ssp orientalis	у	
Syncarpia glomulifera	у	diagnostic
Themeda australis	у	diagnostic
		20

### 7.21 FIELD OF MARS RESERVE CESMF west

### S\_WSF02

- 2007: S\_WSF02 Coastal Enriched Sandstone Moist Forest
- 2013: As above
- 2017: PCT#1841 Smooth-barked Apple-Blackbutt-Peppermint moist shrubby forest in sandstone gulies forests on coastal plateaux of the Sydney Basin

FIELD OF MARS	CESMF (west)	
Acacia falcata	У	
Acacia parramattensis	У	
Acacia terminalis	У	uninformative

411

Allocasuarina littoralis	у	uninformative
Angophora costata	у	diagnostic
Billardiera scandens	у	diagnostic
Blechnum ambiguum	у	diagnostic
Bursaria spinosa	у	
Cassytha glabella	у	
Cayratia clematidea	у	
Centella asiatica	у	
Clematis glycinoides	у	diagnostic
Clerodendrum tomentosum	у	diagnostic
Commelina cyanea	у	Ü
Dianella caerulea	у	diagnostic
Dodonaea triquetra	у	diagnostic
Entolasia marginata	у	uninformative
Entolasia stricta	у	diagnostic
Eucalyptus piperita	у	diagnostic
Eucalyptus resinifera ssp resinifera	у	
Eustrephus latifolius	у	diagnostic
Glochidion ferdinandi	У	diagnostic
Glycine tabacina	У	_
Gonocarpus teucrioides	У	uninformative
Hibbertia dentata	у	diagnostic
Homolanthus populifolius	у	uninformative
Juncus usitatus	у	
Leucopogon juniperinus	у	uninformative
Lomandra longifolia	У	diagnostic
Micrantheum ericoides	У	
Microlaena stipoides var. stipoides	У	diagnostic
Notelaea longifolia	У	diagnostic
Oplismenus aemulus	У	uninformative
Ozothamnus diosmifolius	У	uninformative
Pandorea pandorana	У	diagnostic
Persoonia pinifolia	У	uninformative
Pittosporum undulatum	У	diagnostic
Platylobium formosum ssp formosum	У	diagnostic
Polyscias sambucifolia	У	uninformative
Pseuderanthemum variabile	У	diagnostic
Pteridium esculentum	У	diagnostic
Sigesbeckia orientalis ssp orientalis	У	
Themeda australis	у	
Xanthorrhoea media ssp. media	У	
Xanthosia tridentata	У	
Zieria smithii	У	diagnostic
		21

### 7.22 FIELD OF MARS RESERVE CESMF east

### S\_WSF02

- 2007: S\_WSF02 Coastal Enriched Sandstone Moist Forest
- 2013: As above
- 2017: PCT#1841 Smooth-barked Apple-Blackbutt-Peppermint moist shrubby forest in sandstone gulies forests on coastal plateaux of the Sydney Basin

FIFLD OF MADE	CECNAE	
FIELD OF MARS	CESMF (east)	
Acacia suaveolens	у	
Allocasuarina littoralis	У	uninformative
Angophora costata	У	diagnostic
Banksia serrata		uninformative
Banksia spinulosa var spinulosa	У	uninformative
Billardiera scandens	У	diagnostic
	У	
Callicoma serratifolia	У	diagnostic
Calochlaena dubia	У	diagnostic
Cassytha glabella	У	
Corymbia gummifera	У	
Cyathea australis	У	
Dianella caerulea	У	diagnostic
Dillwynia retorta	У	
Dodonaea triquetra	У	diagnostic
Elaeocarpus reticulatus	У	diagnostic
Entolasia stricta	У	diagnostic
Eucalyptus piperita	У	diagnostic
Eucalyptus resinifera ssp resinifera	У	
Exocarpos cupressiformis	У	
Glochidion ferdinandi	у	diagnostic
Hakea salicifolia ssp salicifolia	у	
Kunzea ambigua	у	
Lambertia formosa	у	
Lepidosperma laterale	у	diagnostic
Leptospermum trinervium	у	
Leucopogon juniperinus	у	uninformative
Lomandra longifolia	у	diagnostic
Lomatia silaifolia	у	uninformative
Marsdenia suaveolens	у	diagnostic
Microlaena stipoides var. stipoides	у	diagnostic
Pittosporum undulatum	у	diagnostic
Polyscias sambucifolia	у	uninformative
Pomaderris discolor	у	
Pseuderanthemum variabile	У	diagnostic
Pteridium esculentum	У	diagnostic
Pultenaea daphnoides	у	diagnostic
r arteriaca aapiiriolacs	У	alugillostic

Smilax glyciphylla	У	diagnostic
Woolsia pungens	У	
Xanthorrhoea media ssp. media	У	
Xanthosia tridentata	У	
		19

#### 7.23 FIELD OF MARS RESERVE CESSF west

- 2007: S\_DSF04 Coastal Enriched Sandstone Sheltered Forest
- 2013: Coastal Enriched Sandstone Dry Forest
- 2017: PCT#1776 Smooth-barked Apple Red Bloodwood open forest on enriched sandstone slopes around Sydney and the Central Coast

FIELD OF MARS	CESSF	
	(west)	
Acacia decurrens	У	
Acacia longifolia	У	uninformative
Acacia parramattensis	У	
Acacia terminalis	У	uninformative
Angophora costata	У	diagnostic
Billardiera scandens	У	diagnostic
Blechnum ambiguum	У	
Cayratia clematidea	У	
Clematis glycinoides	У	
Commelina cyanea	У	
Dianella caerulea	У	diagnostic
Dodonaea triquetra	У	diagnostic
Elaeocarpus reticulatus	У	diagnostic
Entolasia marginata	У	diagnostic
Entolasia stricta	У	diagnostic
Eucalyptus pilularis	У	diagnostic
Glycine tabacina	У	
Imperata cylindrica var major	У	diagnostic
Kunzea ambigua	У	uninformative
Lepidosperma laterale	У	diagnostic
Leucopogon juniperinus	У	diagnostic
Lomandra filiformis ssp. correacea	У	
Lomatia silaifolia	У	diagnostic
Microlaena stipoides var. stipoides	У	diagnostic
Notelaea longifolia	У	diagnostic
Oplismenus aemulus	У	uninformative
Ozothamnus diosmifolius	У	diagnostic
Persoonia pinifolia	У	uninformative
Pittosporum undulatum	У	diagnostic

Polyscias sambucifolia	У	diagnostic
Pratia purpurascens	У	diagnostic
Pteridium esculentum	У	diagnostic
Sigesbeckia orientalis ssp orientalis	У	
Syncarpia glomulifera	У	diagnostic
Themeda australis	У	diagnostic
		21

#### 7.24 FIELD OF MARS RESERVE CESSF east

- 2007: S\_DSF04 Coastal Enriched Sandstone Sheltered Forest
- 2013: Coastal Enriched Sandstone Dry Forest
- 2017: PCT#1776 Smooth-barked Apple Red Bloodwood open forest on enriched sandstone slopes around Sydney and the Central Coast

FIELD OF MARS	CESSF	
	(east)	
Acacia parramattensis	У	
Acacia terminalis	У	uninformative
Allocasuarina littoralis	У	diagnostic
Alternanthera denticulata	У	
Asplenium australasicum	У	
Banksia serrata	У	diagnostic
Banksia spinulosa var spinulosa	У	diagnostic
Bauera rubioides	У	
Callicoma serratifolia	У	
Centella asiatica	У	
Cyathea australis	У	
Dichondra repens	У	
Dillwynia retorta	У	uninformative
Dodonaea triquetra	У	diagnostic
Elaeocarpus reticulatus	У	diagnostic
Entolasia marginata	У	diagnostic
Eucalyptus piperita	У	diagnostic
Eucalyptus sieberi	У	
Euchiton involucratus	У	
Exocarpos cupressiformis	У	
Gahnia sieberiana	У	
Geranium homeanum	У	
Glochidion ferdinandi	У	diagnostic
Hemarthria uncinata	У	
Homolanthus populifolius	У	uninformative
Juncus subsecundus	У	
Kunzea ambigua	У	uninformative

Lepidosperma gunnii	У	diagnostic
Leptospermum polygalifolium ssp	У	uninformative
polygalifolium		
Lomandra longifolia	У	diagnostic
Microlaena stipoides var. stipoides	У	diagnostic
Oplismenus aemulus	У	uninformative
Persicaria lapathifolia	У	
Pittosporum undulatum	У	diagnostic
Polyscias sambucifolia	У	diagnostic
Pteridium esculentum	У	diagnostic
Ranunculus plebeius	У	
Rumex brownii	У	
Sigesbeckia orientalis ssp orientalis	У	
Smilax glyciphylla	У	diagnostic
Syncarpia glomulifera	У	diagnostic
Xanthorrhoea media ssp. media	У	uninformative
Zieria smithii	У	diagnostic
		17

#### 7.25 FIELD OF MARS RESERVE CESSF centre

- 2007: S\_DSF04 Coastal Enriched Sandstone Sheltered Forest
- 2013: Coastal Enriched Sandstone Dry Forest
- 2017: PCT#1776 Smooth-barked Apple Red Bloodwood open forest on enriched sandstone slopes around Sydney and the Central Coast

FIELD OF MARS	CESSF	
	(centre)	
Acacia echinula	У	
Acacia suaveolens	У	diagnostic
Acacia terminalis	у	uninformative
Acacia ulicifolia	у	diagnostic
Actinotus minor	у	uninformative
Allocasuarina littoralis	У	diagnostic
Angophora costata	У	diagnostic
Anisopogon avenaceus	у	uninformative
Banksia serrata	У	diagnostic
Banksia spinulosa var spinulosa	У	diagnostic
Bauera rubioides	У	
Billardiera scandens	У	diagnostic
Brachyloma daphnoides	У	
Cassytha pubescens	У	diagnostic
Caustis flexuosa	У	uninformative
Dianella caerulea	У	diagnostic

Dillwynia retorta	у	uninformative
Dodonaea triquetra	У	diagnostic
Entolasia marginata	у	diagnostic
Entolasia stricta	У	diagnostic
Eucalyptus haemastoma	У	uninformative
Eucalyptus piperita	У	diagnostic
Exocarpos cupressiformis	У	
Gonocarpus teucrioides	У	diagnostic
Grevillea buxifolia	У	uninformative
Grevillea sericea	У	uninformative
Hibbertia nitida	У	
Kunzea ambigua	У	uninformative
Lambertia formosa	У	uninformative
Lepidosperma filiforme	У	
Leptospermum polygalifolium ssp	У	uninformative
polygalifolium		
Lepyrodia scariosa	У	uninformative
Leucopogon ericoides	У	uninformative
Lomandra filiformis ssp. correacea	У	uninformative
Lomandra longifolia	У	diagnostic
Lomandra obliqua	У	diagnostic
Lomatia silaifolia	У	diagnostic
Melaleuca nodosa	У	
Micrantheum ericoides	У	diagnostic
Mirbelia rubiifolia	У	
Persoonia levis	у	diagnostic
Persoonia linearis	У	diagnostic
Pittosporum undulatum	У	diagnostic
Platysace lanceolata	У	diagnostic
Polyscias sambucifolia	У	diagnostic
Pteridium esculentum	У	diagnostic
Pultenaea daphnoides	У	diagnostic
Smilax glyciphylla	У	diagnostic
Woolsia pungens	У	
Xanthorrhoea media ssp. media	У	uninformative
Xanthosia pilosa	У	diagnostic
Xanthosia tridentata	У	diagnostic
Zieria pilosa	У	diagnostic
		29

### 7.26 PORTIUS PARK CESSF northwest

- 2007: S\_DSF04 Coastal Enriched Sandstone Sheltered Forest
- 2013: Coastal Enriched Sandstone Dry Forest

• 2017: PCT#1776 Smooth-barked Apple - Red Bloodwood open forest on enriched sandstone slopes around Sydney and the Central Coast

PORTIUS	CESSF (northwe	est)
Acacia brownei	У	
Acacia falcata	у	
Acacia longifolia	у	uinformative
Acacia parramattensis	у	
Acacia suaveolens	у	diagnostic
Acacia terminalis	у	uinformative
Allocasuarina littoralis	у	diagnostic
Allocasuarina torulosa	у	uinformative
Angophora costata	у	diagnostic
Asplenium australasicum	у	
Blechnum ambiguum	у	
Centella asiatica	у	
Ceratopetalum gummiferum	у	
Commelina cyanea	у	
Desmodium varians	у	
Dianella caerulea	у	diagnostic
Dichondra repens	у	
Elaeocarpus reticulatus	у	diagnostic
Entolasia marginata	у	diagnostic
Entolasia stricta	у	diagnostic
Eucalyptus pilularis	у	diagnostic
Eucalyptus piperita	у	diagnostic
Eucalyptus resinifera ssp resinifera	У	diagnostic
Eucalyptus saligna	у	
Gahnia sieberiana	У	
Geranium homeanum	У	
Glochidion ferdinandi	У	diagnostic
Grevillea linearifolia	У	diagnostic
Hakea sericea	У	diagnostic
Hibiscus heterophylla	У	
Homolanthus populifolius	У	uinformative
Juncus usitatus	У	
Kunzea ambigua	У	uinformative
Lepidosperma laterale	У	diagnostic
Leptospermum polygalifolium ssp	У	uinformative
polygalifolium		
Lomandra confertifolia	У	
Lomandra longifolia	У	diagnostic
Microlaena stipoides var. stipoides	У	diagnostic
Oplismenus aemulus	У	uinformative
Pittosporum undulatum	У	diagnostic

Polyscias sambucifolia	У	diagnostic
Pomaderris ferruginea	У	
Pteridium esculentum	У	diagnostic
Sigesbeckia orientalis ssp orientalis	У	
Syncarpia glomulifera	У	diagnostic
Tristaniopsis laurina	У	
		20

#### 7.27 PORTIUS PARK CESSF southeast

- 2007: S\_DSF04 Coastal Enriched Sandstone Sheltered Forest
- 2013: Coastal Enriched Sandstone Dry Forest
- 2017: PCT#1776 Smooth-barked Apple Red Bloodwood open forest on enriched sandstone slopes around Sydney and the Central Coast

PORTIUS	CESSF	
	(southeast)	
Acacia longifolia	У	uninformative
Acacia parramattensis	У	
Acacia suaveolens	У	diagnostic
Acacia terminalis	У	uninformative
Acacia ulicifolia	У	diagnostic
Angophora costata	У	diagnostic
Anisopogon avenaceus	У	uninformative
Asplenium australasicum	У	
Asplenium flabellifolium	У	
Billardiera scandens	У	diagnostic
Callicoma serratifolia	У	
Calochlaena dubia	У	uninformative
Centella asiatica	У	
Christella dentata	У	
Clerodendrum tomentosum	У	
Commelina cyanea	У	
Cyathea australis	У	
Dianella caerulea	У	diagnostic
Dodonaea triquetra	У	diagnostic
Elaeocarpus reticulatus	У	diagnostic
Entolasia marginata	У	diagnostic
Entolasia stricta	У	diagnostic
Eucalyptus pilularis	У	diagnostic
Eucalyptus resinifera ssp resinifera	У	diagnostic
Glochidion ferdinandi	У	diagnostic
Grevillea linearifolia	У	diagnostic
Homolanthus populifolius	У	uninformative

Imperata cylindrica var major	У	diagnostic
Juncus continuus	У	
Juncus usitatus	У	
Lepidosperma laterale	У	diagnostic
Leucopogon juniperinus	У	diagnostic
Livistona australis	У	
Lomandra longifolia	У	diagnostic
Lomandra micrantha ssp tuberculata	У	
Microlaena stipoides var. stipoides	У	diagnostic
Notelaea longifolia	У	diagnostic
Oplismenus aemulus	У	uninformative
Pittosporum undulatum	У	diagnostic
Platycerium bifurcatum	У	
Polyscias sambucifolia	У	diagnostic
Pratia purpurascens	У	diagnostic
Pteridium esculentum	У	diagnostic
Sigesbeckia orientalis ssp orientalis	У	
Smilax glyciphylla	У	diagnostic
Syncarpia glomulifera	У	diagnostic
Viola hederacea	У	
		25

## 7.28 PORTIUS PARK CSGR

## S\_RF02

• 2007: S\_RF02 Coastal Sandstone Gallery Rainforest

• 2013: As above

• 2017: PCT#1828 Coastal Sandstone Gallery Rainforest

PORTIUS	CSGR	
Acmena smithii	У	uninformative
Adiantum aethiopicum	У	diagnostic
Angophora costata	У	
Anisopogon avenaceus	У	
Banksia serrata	У	
Blechnum ambiguum	У	
Blechnum cartilagineum	У	uninformative
Callicoma serratifolia	У	diagnostic
Calochlaena dubia	У	diagnostic
Ceratopetalum apetalum	У	diagnostic
Ceratopetalum gummiferum	У	uninformative
Christella dentata	У	diagnostic
Cordyline stricta	У	
Cyathea australis	У	
Dianella caerulea	У	

420

Dichondra repens	У	
Dodonaea triquetra	У	uninformative
Doodia caudata var caudata	У	diagnostic
Elaeocarpus reticulatus	У	uninformative
Entolasia marginata	У	uninformative
Entolasia stricta	У	
Eucalyptus pilularis	У	uninformative
Eucalyptus resinifera ssp resinifera	У	
Euchiton involucratus	У	
Ficus macrophylla	У	
Gahnia sieberiana	У	uninformative
Geranium homeanum	У	uninformative
Glochidion ferdinandi	У	uninformative
Histiopteris incisa	У	
Homolanthus populifolius	У	uninformative
Lepidosperma filiforme	У	
Lepidosperma laterale	У	
Lomandra longifolia	У	diagnostic
Lomandra multiflora	У	
Lomatia silaifolia	У	
Marsdenia suaveolens	У	
Oplismenus aemulus	У	diagnostic
Pittosporum undulatum	У	diagnostic
Polyscias sambucifolia	У	
Pteridium esculentum	У	
Pyrrosia rupestris	У	
Smilax glyciphylla	У	uninformative
Tristaniopsis laurina	У	diagnostic
		10

### 7.29 BURROWS PARK CESMF

### S\_WSF02

- 2007: S\_WSF02 Coastal Enriched Sandstone Moist Forest
- 2013: As above
- 2017: PCT#1841 Smooth-barked Apple-Blackbutt-Peppermint moist shrubby forest in sandstone gulies forests on coastal plateaux of the Sydney Basin

BURROWS	CESMF	
Acacia longifolia	У	
Acacia parramattensis	у	
Adiantum aethiopicum	У	diagnostic
Allocasuarina littoralis	У	uninformative
Angophora costata	У	diagnostic
Backhousia myrtifolia	У	diagnostic

421

Banksia marginata	у	
Blechnum ambiguum	У	diagnostic
Brachychiton acerifolius	У	
Calochlaena dubia	У	diagnostic
Calystegia marginata	У	
Ceratopetalum apetalum	У	diagnostic
Clematis glycinoides	У	diagnostic
Clerodendrum tomentosum	У	diagnostic
Commelina cyanea	У	
Cyathea australis	У	
Dianella caerulea	У	diagnostic
Doodia caudata var caudata	У	
Elaeocarpus reticulatus	У	diagnostic
Entolasia marginata	У	uninformative
Eucalyptus pilularis	У	diagnostic
Eucalyptus saligna	У	
Eustrephus latifolius	У	diagnostic
Geranium homeanum	У	
Glochidion ferdinandi	У	diagnostic
Glycine microphylla	У	
Hakea salicifolia ssp salicifolia	У	
Homolanthus populifolius	У	uninformative
Juncus usitatus	У	
Livistona australis	У	diagnostic
Lomandra longifolia	У	diagnostic
Melaleuca lineariifolia	У	
Microlaena stipoides var. stipoides	У	diagnostic
Oplismenus aemulus	у	uninformative
Pittosporum undulatum	У	diagnostic
Podocarpus spinulosa	У	diagnostic
Pteridium esculentum	У	diagnostic
Sigesbeckia orientalis ssp orientalis	У	
Smilax australis	У	diagnostic
Syncarpia glomulifera	У	diagnostic
Syzygium australe	У	
Tristaniopsis laurina	у	
Tylophora barbata	У	diagnostic
Zieria smithii	У	diagnostic
		23

#### 8 WEATHER CONDITIONS FOR THE SURVEY PERIOD

Weather conditions were generally poor due to low rainfall – both during the survey and in the preceding summer. It is worth noting that in Figure 1 below that rain was very patchy across the LGA. For example 42 mm was recorded on 27/10/2017 at Ryde Golf course. In subsequent surveys at the end of the month by Applied Ecology there was no evidence of good rainfall with subsoils remaining very dry.

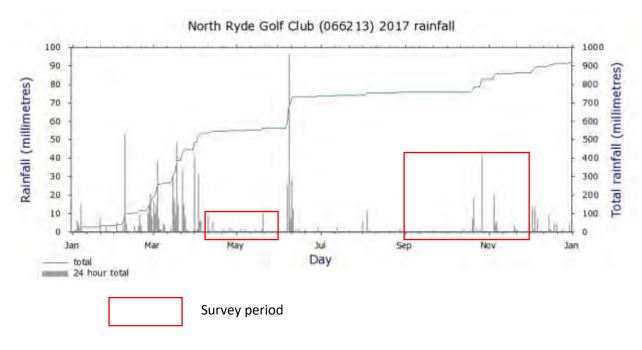


Figure 1 Rainfall during 2017 with survey periods - <a href="http://www.bom.gov.au/isp/ncc/cdio/weatherData/av?p\_display\_type=dailyDataFile&p\_nccObsCode=136&p\_stn\_num=0">http://www.bom.gov.au/isp/ncc/cdio/weatherData/av?p\_display\_type=dailyDataFile&p\_nccObsCode=136&p\_stn\_num=0</a> 66213&p\_c=-876834206&p\_startYear=2017 data from Ryde Golf course.

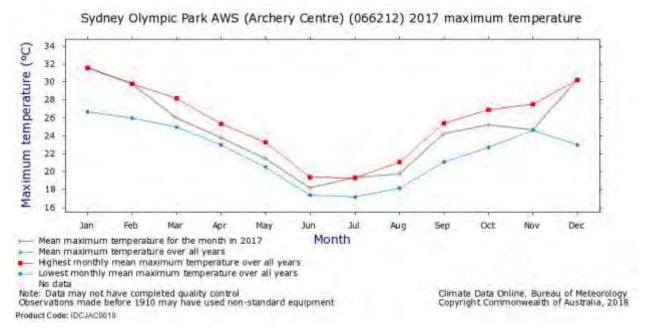


Figure 2 Temperatureduring survey period http://www.bom.gov.au/jsp/ncc/cdio/weatherData/av?p\_display\_type=dataSGraph&p\_stn\_num=066212&p\_nccObsCode =122&p\_month=13&p\_startYear=2017

Australia-wide maps of soil moisture and rainfull illustrate the prevailing condions in the study area, and the Sydney basin generally, during 2017.

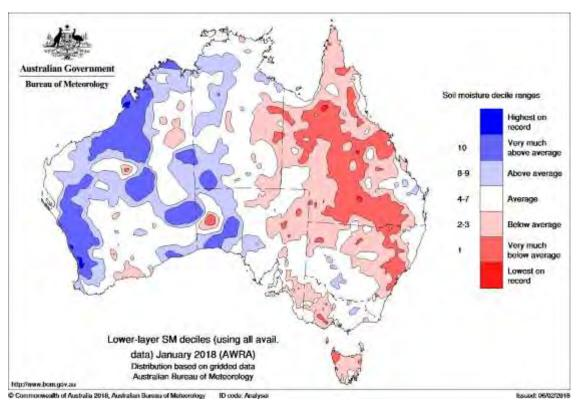


Figure 3 Soil moisture levels <a href="http://www.bom.gov.au/climate/drought/#tabs2=Soil-moisture">http://www.bom.gov.au/climate/drought/#tabs2=Soil-moisture</a>

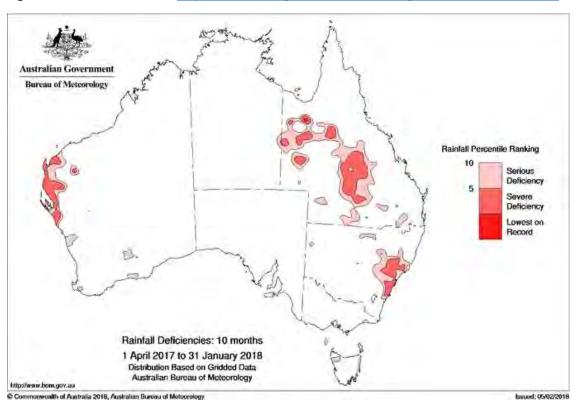


Figure 4 Rainfall deficiencies <a href="http://www.bom.gov.au/climate/drought/#tabs2=Soil-moisture&tabs=Rainfall-tracker">http://www.bom.gov.au/climate/drought/#tabs2=Soil-moisture&tabs=Rainfall-tracker</a>

### 9 Project Senior Staff – about the authors

#### Project Manager- Dr. Meredith Brainwood

Dr. Meredith Brainwood carried out field work and report writing. Meredith holds a Bachelor of Applied Science (Environmental Science), a Master of Science (Honours) and completed a PhD in Ecohydromorphology.

Meredith has extensive experience in preparing plans of management, aquatic and terrestrial flora and fauna surveys, and the development of rigorous scientific methodologies. She held contract roles with companies such as A&S Bushcare Services, National Trust Bushland Management Services, Good Bush People and NSW National Parks and Wildlife Service. Meredith worked as a senior environmental scientist with Australian Wetlands before joining Applied Ecology Pty Ltd.



#### **Senior Consultant- Anne Carey**



Anne carried out field work and report writing. Anne has a Degree in Science (Conservation Biology) and a Masters Degree in Wildlife Management and post graduate qualifications in GIS and has over 25 years industry experience. Prior to Applied Ecology, Anne worked as the Operations Manager at Australian Wetlands (Sydney Design group), as an Environmental Manager for PSP- an alliance of private companies delivering infrastructure projects for Sydney Water, as field ecologist, undertaking fauna and flora assessments and vegetation mapping, for various companies including NSW National Parks and Wildlife Service.