

## City of Ryde Local Ryde Environmental

## Land Zoning Map - Sheet LZN\_004

## ZONE

B1 Neighbourhood Centre

Commercial Core

Mixed Use

Business Development

Enterprise Corridor

B7 Business Park

National Parks and Nature Reserves

E2 Environmental Conservation
IN2 Light Industrial
Working Waterfront

R1 General Residential

R2 Low Density Residential

Medium Density Residential

High Density Residential

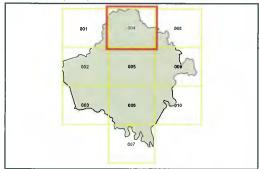
Public Recreation RE2 Private Recreation


SP1 Special Activities

SP2 Infrastructure

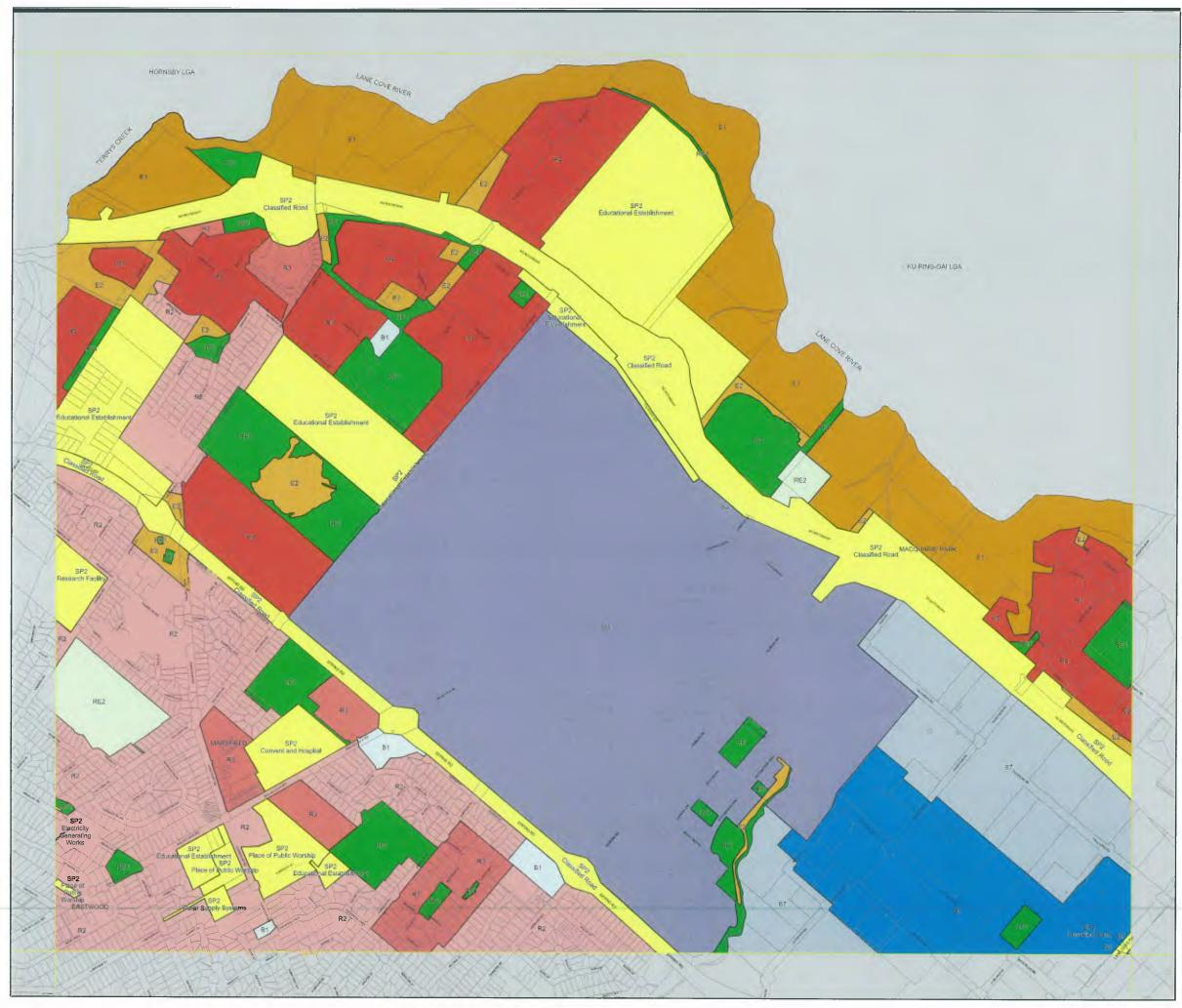
DM Deferred Matter

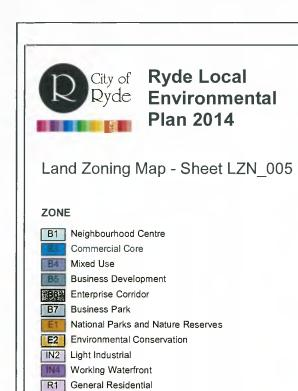
Base data 01/01/1999. © Land and Property Information (LPI) Addendum data 21/11/2016. City of Ryde.





Map identification number: 6700\_COM\_LZN\_004\_010\_20170418



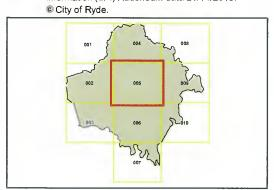



R2 Low Density Residential
R3 Medium Density Residential
R4 High Density Residential
R5 Public Recreation

RE2 Private Recreation
SP1 Special Activities
SP2 Infrastructure

DM Deferred Matter

Base data 01/01/1999. © Land and Property information (LPI) Addendum data 21/11/2016.





Map identification number: 6700\_COM\_LZN\_005\_010\_20161121

