SHEPHERDS BAY - Blocks 8 + 9

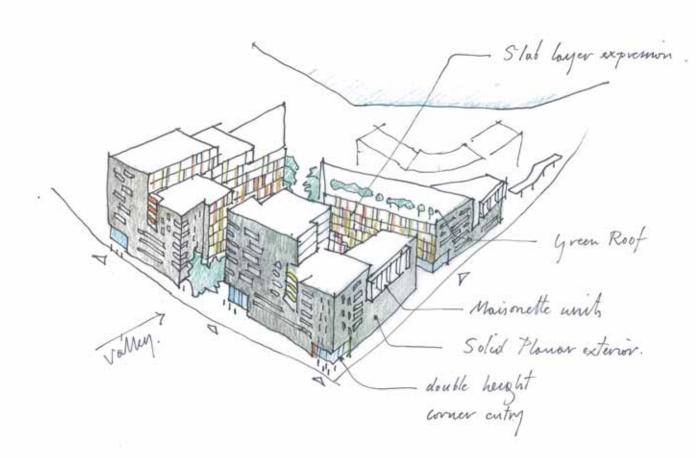
DEVELOPMENT APPLICATION

DRAWING LIST

SERIES

OLITIES		
CONTEXT	Cover Sheet & Drawing List Site Plan - Context / Location Plan Site Plan - Precinct Development Site Plan - Site Analysis Site Plan - Building Heights & Setbacks	DA-000-001 DA-100-001 DA-100-002 DA-100-003 DA-100-004
OVERALL SITE	Site Plan - Resement Level R5	DA_110_003
OVERALL SITE PLANS	Site Plan - Basement Level B5 Site Plan - Basement Level B4 Site Plan - Basement Level B3 Site Plan - Basement Level B2 Site Plan - Basement Level B1 Site Plan - Level 01 Site Plan - Level 02 Site Plan - Level 03 Site Plan - Level 04 Site Plan - Level 05 Site Plan - Level 05 Site Plan - Level 07 Site Plan - Level 07 Site Plan - Level 08 Site Plan - Level 09 Site Plan - Level 10 Site Plan - Level 10	DA-110-003 DA-110-004 DA-110-005 DA-110-006 DA-110-010 DA-110-010 DA-110-030 DA-110-040 DA-110-050 DA-110-060 DA-110-070 DA-110-070 DA-110-090 DA-110-110 DA-110-110
	Site Plan - Level 12 Roof	DA-110-120
GA DETAIL PLANS	GA Plan (Building 8) - Basement Level B5 GA Plan (Building 8) - Basement Level B4 GA Plan (Building 8) - Basement Level B3 GA Plan (Building 8) - Basement Level B2 GA Plan (Building 8) - Basement Level B1 GA Plan (Building 8) - Level 01 GA Plan (Building 8) - Level 02 GA Plan (Building 8) - Level 03 GA Plan (Building 8) - Level 04 GA Plan (Building 8) - Level 05 GA Plan (Building 8) - Level 06 GA Plan (Building 8) - Level 07 GA Plan (Building 8) - Level 07 GA Plan (Building 8) - Level 09 GA Plan (Building 8) - Level 09 GA Plan (Building 8) - Level 10 GA Plan (Building 8) - Level 11 GA Plan (Building 8) - Level 11 GA Plan (Building 8) - Level 12 Roof	DA-111-003 DA-111-004 DA-111-005 DA-111-006 DA-111-010 DA-111-020 DA-111-030 DA-111-040 DA-111-050 DA-111-050 DA-111-070 DA-111-080 DA-111-090 DA-111-100 DA-111-110 DA-111-110
	GA Plan (Building 9) - Basement Levels B3 GA Plan (Building 9) - Basement Levels B3 GA Plan (Building 9) - Basement Level B2 GA Plan (Building 9) - Basement Level B2 GA Plan (Building 9) - Basement Level B1 GA Plan (Building 9A) - Level 01 GA Plan (Building 9A) - Level 02 GA Plan (Building 9A) - Typical Levels 03-05 GA Plan (Building 9A) - Level 06 GA Plan (Building 9A) - Level 07 GA Plan (Building 9A) - Typical Levels 08-09 GA Plan (Building 9A) - Level 10 GA Plan (Building 9A) - Level 11 GA Plan (Building 9A) - Level 11 GA Plan (Building 9A) - Level 12 Roof	DA-112-003 DA-112-004 DA-112-005 DA-112-006 DA-112-010 DA-112-010 DA-112-020 DA-112-030 DA-112-060 DA-112-070 DA-112-080 DA-112-110 DA-112-110 DA-112-120
	GA Plan (Building 9B) - Level 01 GA Plan (Building 9B) - Level 02 GA Plan (Building 9B) - Typical Levels 03-05 GA Plan (Building 9B) - Level 06 GA Plan (Building 9B) - Level 07 GA Plan (Building 9B) - Level 08 Roof	DA-113-010 DA-113-020 DA-113-030 DA-113-060 DA-113-070 DA-113-080

SERIES		
GA DETAIL PLANS	GA Plan (Building 9 Commercial) - Level 01 GA Plan (Building 9 Commercial) - Level 02 Roof	DA-114-010 DA-114-020
ELEVATIONS	Building 8 - North Elevation Building 8 - East Elevation Building 8 - South Elevation Building 8 - West Elevation Building 9A - North Elevation Building 9A - East Elevation Building 9A - South Elevation Building 9A - West Elevation Building 9B - North Elevation Building 9B - East Elevation Building 9B - South Elevation Building 9B - South Elevation Building 9B - West Elevation Building 9B - West Elevation	DA-250-001 DA-250-002 DA-250-003 DA-250-004 DA-250-005 DA-250-006 DA-250-007 DA-250-009 DA-250-010 DA-250-011 DA-250-012
SECTIONS	Sections AA Sections BB Sections CC	DA-350-001 DA-350-002 DA-350-003
ANALYSIS	Shadow Diagrams 01 Apartment Amenity Diagrams 01 Apartment Amenity Diagrams 02	DA-700-001 DA-840-001 DA-840-002
PERSPECTIVES	Perspectives 01 Perspectives 02	DA-900-001 DA-900-002





ROTHESAY AVENUE DEVELOPMENTS



SHEPHERDS BAY - BUILDINGS 8 & 9







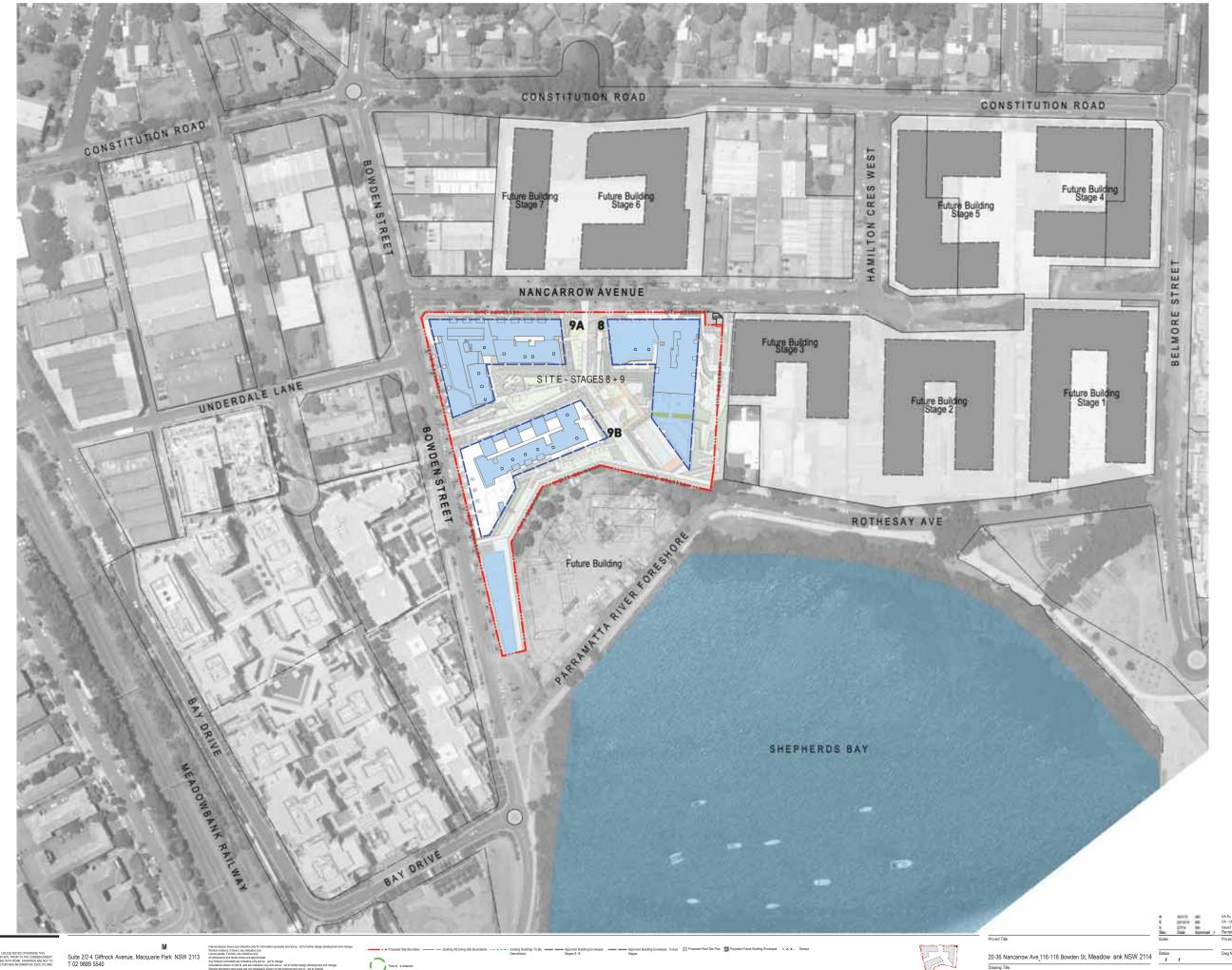


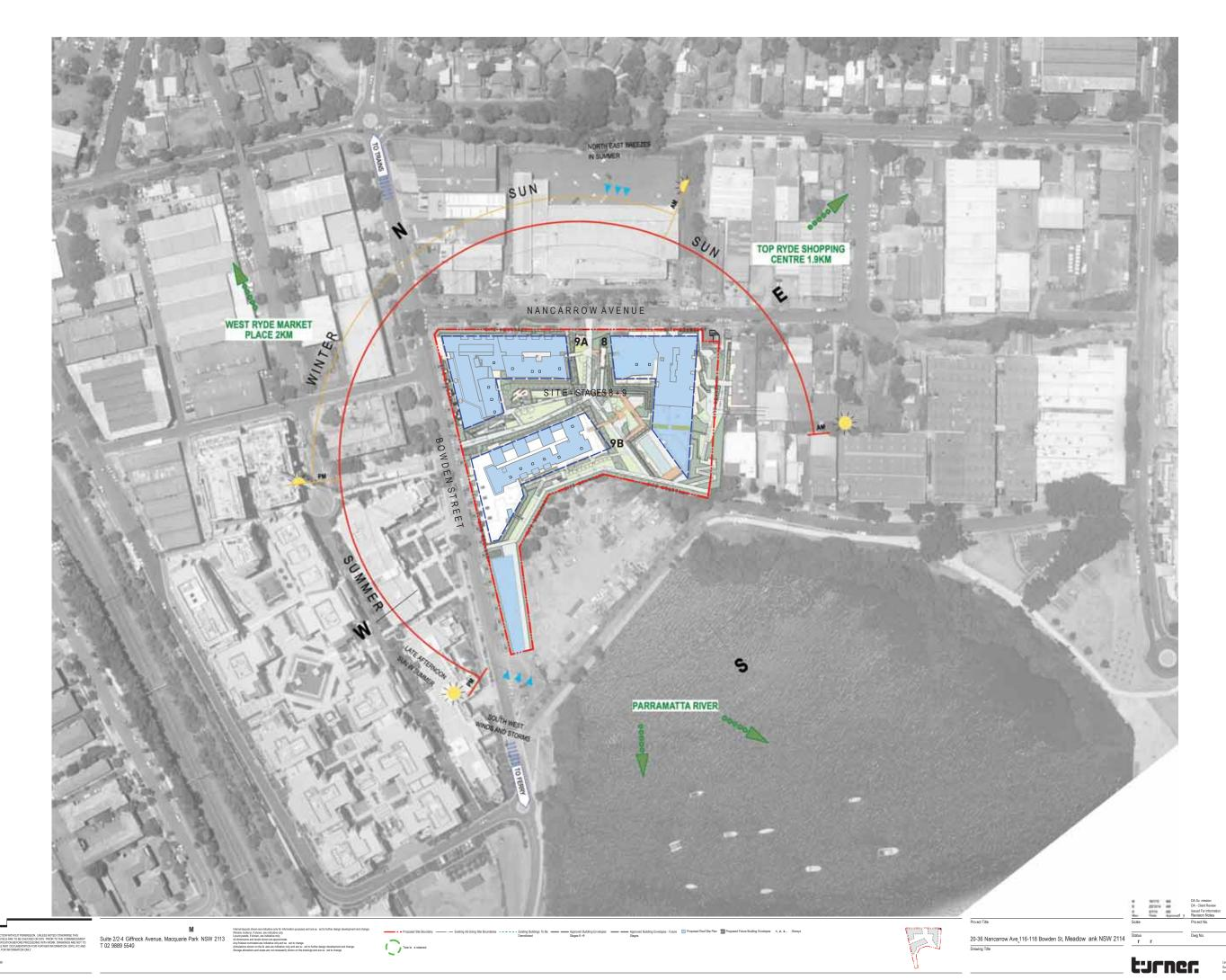


Pro ect Title	
20-36 Nancarrow Ave	116-118 Bowden St, Meadow ank NSW 211
Drawing Title	

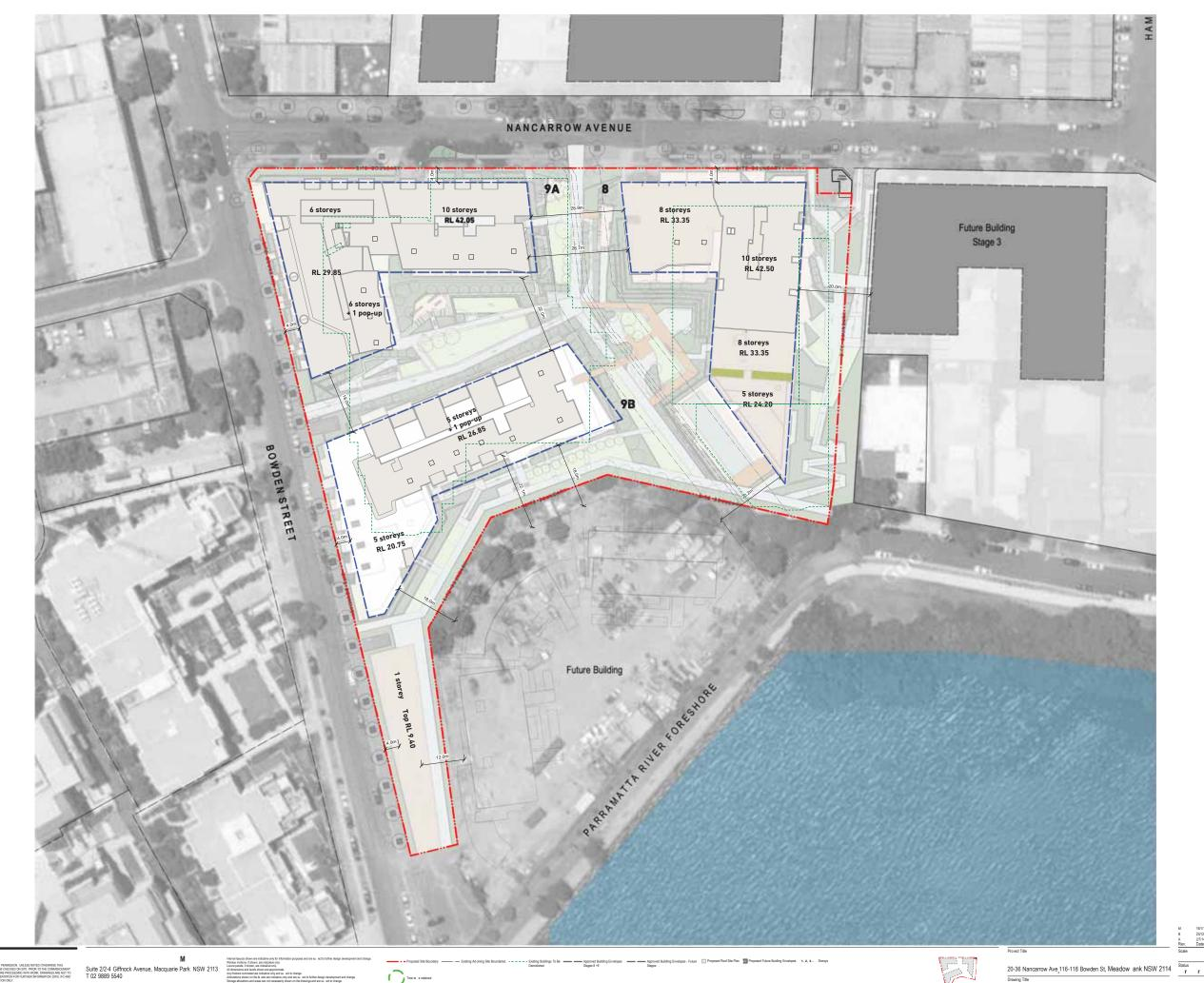








DLCS uality Endorsed Company ISO 9001:2008, Licence Num er 416





DA-110_003 turner

Level 1_410 Crown Street Surry Hills NSW 2010 Australia



DA-110_004 turner

Level 1_410 Crown Street Surry Hills NSW 2010 Australia



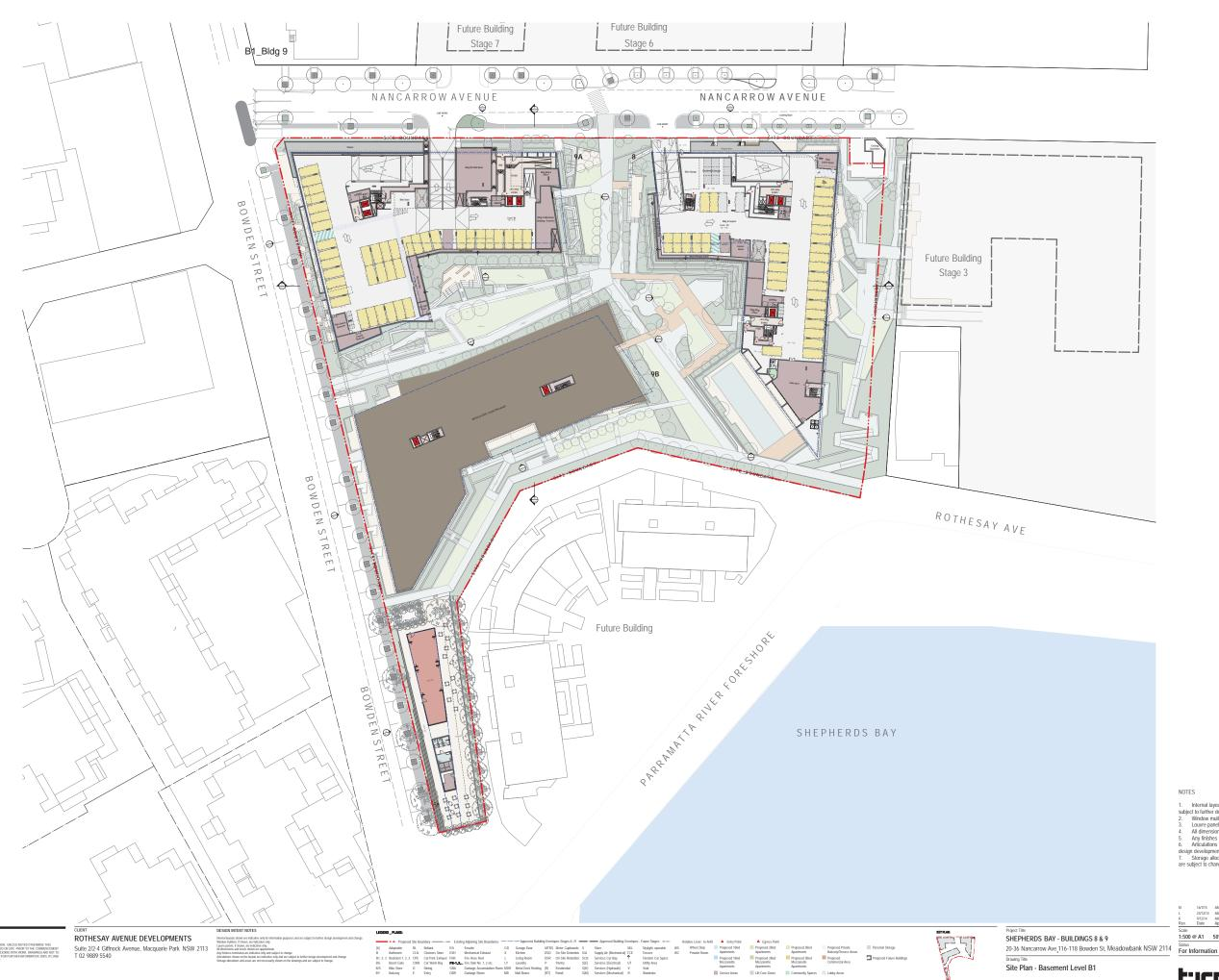
Level 1_410 Crown Street Surry Hills NSW 2010 Australia

13067 DA-110_005



Level 1_410 Crown Street Surry Hills NSW 2010 Australia

13067 DA-110_006



- Internal layouts shown are indicative only for information purposes and are subject to further design development and change
 Window mullions, if shown, are indicative only
 Louve panels, if shown, are indicative only
 Ald idmensions and levels shown are approximate
 Any finishes nominated are indicative only and subject to change

Scale 1:500 @ A1 50%@A3 13067 DA-110_007

turner

Site Plan - Basement Level B1



DA-110_010 turner



DA-110_020 turner



13067

DA-110_030

turner







DA-110_060 turner



DA-110_070



DA-110_080 turner



DA-110_090 turner



DA-110_100 turner



13067

Level 1_410 Crown Street Surry Hills NSW 2010 Australia

DA-110_110



DA-110_120

Level 1_410 Crown Street Surry Hills NSW 2010 Australia