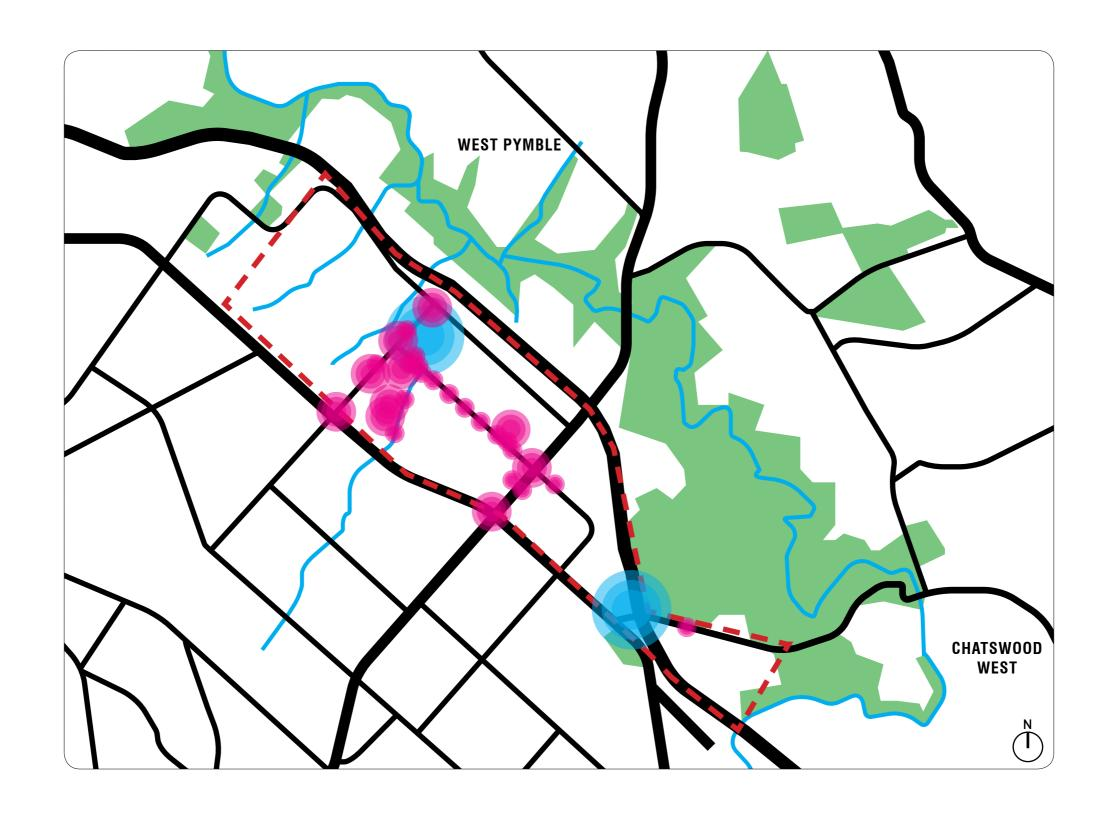
MACQUARIE

PARK CORRIDOR

PUBLIC ART PLAN











P City of Ryde

EXPERIMENTATION



TESTING

BOUNDARIES



2 COLLABORATION




5 DATA ART




5 LEGACY



INTERPRETIVE INNOVATION



EXPERIENCE
LEADING PRACTICE
PUBLIC ART



DEVELOP NEW
APPROACHES TO
PUBLIC ART



INSPIRE THE WORLD



CELEBRATE
THE CREATIVE

PROCESS



ENGAGE THE INNOVATION COMMUNITY



MACQUARIE PARK CORRIDOR PUBLIC ART PLAN - DATA SHEETS

ARTSCAPE®

4 EXERCISE CORNER

Exercise your mind and body...

PROJECT INTENT

Today, outdoor exercise spaces encourages both active and passive activities for all ages. Outdoor exercise spaces are free to the public and encourage incidental exercise. Just as important are its visual attributes. These spaces not only encourage physical fitness but are visually exciting. They are works of art and assist with reinforcing the identify of that place. This project is intent on creating a unique exercise destination that will be identifiable with Shrimptons Creek and the Macquarie Park Corridor.

LOCATION

Cottonwood Park - located off Cottonwood Crescent.

SUB-THEMES

Testing Boundaries

Questioning the nature of exercise and exploring different methods for physical exercise and passive activities.

Collaboration

The cooperation of artists and fitness practitioners to help build a healthier and more creative community.

TYPOLOGY

Functional

SPATIAL TYPOLOGY

KEY OBJECTIVES

- · Provide exercise equipment that is unique to Macquarie Park
- · Create elements that are both artworks and exercise equipment.
- · Providing exercise equipment that is suitable for a variety of age groups.

BUDGET

\$200,000

POTENTIAL PARTNERS/COLLABORATORS

EXTERNAL

- Educational Institutions
- Local Businesses and Property Owners
- · Artists and Creative Industries
- · Community Organisation

- Landscape Department
- Maintenance
- Assets

FUNDING OPPORTUNITIES

- Local Council Funding
- Fundraising and / or Crowd Funding
- Community Grants
- · Health and Wellbeing Grants

PROCUREMENT RECOMMENDATION

- · Collaborative Process











Top: Exercise Alley by ARTSCAPE

Middle left: Google Street View Image showing possible location and scale

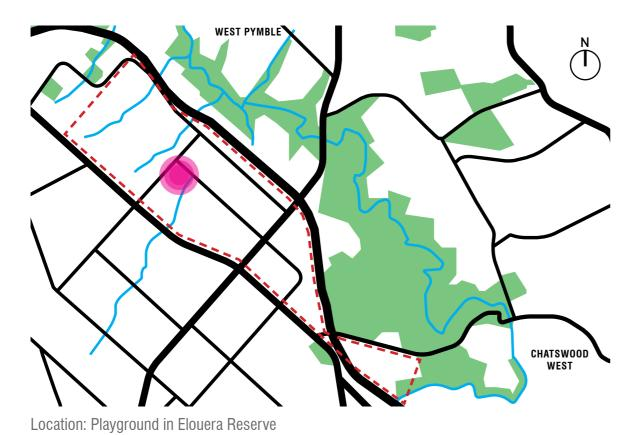
Middle right: Leopard Tree by Vito Di Bari for My

Bottom left: Playa Vista Central Park by Michael Maltzan Architecture











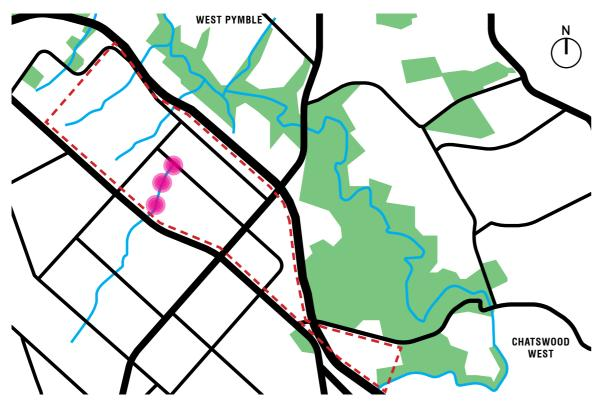




NAME: PLAY ESC ART TYPOLOGY: INTERACTIVE / FUNCTIONAL SPATIAL TYPOLOGY: PARK / OPEN SPACE




ARTSCAPE_®



Location: Along Shrimptons Creek pedestrian path at key entry / egress points



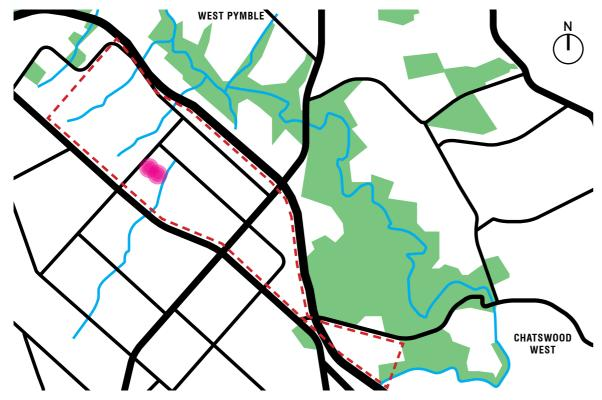




NAME: TWEETERS
ART TYPOLOGY: WAYFINDERS

SPATIAL TYPOLOGY: PEDESTRIAN LINK







Location: Entrances into Quandong Reserve





NAME: THE BOUNDARIES OF PLAY ART TYPOLOGY: WAYFINDER SPATIAL TYPOLOGY: PARK / OPEN SPACE







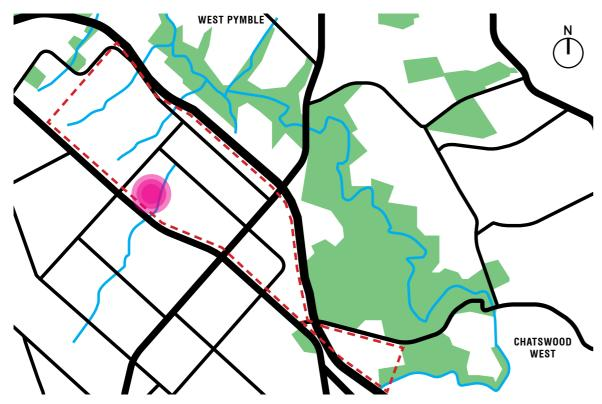


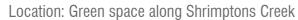


NAME: EXERCISE CORNER ART TYPOLOGY: FUNCTIONAL SPATIAL TYPOLOGY: PARK



ARTSCAPE_®





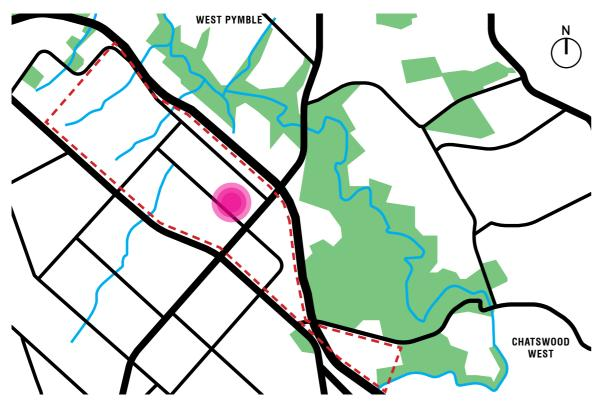






NAME: TOUCH ME ART TYPOLOGY: INTERACTIVE / FUNCTIONAL SPATIAL TYPOLOGY: PARK





Location: Shelter / cafe structure in Macquarie Green (New Urban Park)

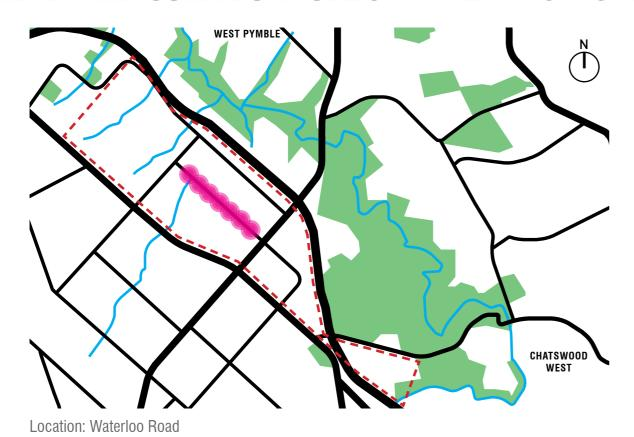







NAME: BIO MIME ART TYPOLOGY: LANDMARK / FUNCTIONAL SPATIAL TYPOLOGY: PARK











NAME: LIGHT CARPET ART TYPOLOGY: WAYFINDER SPATIAL TYPOLOGY: STREET

