

Lifestyle and opportunity @ your doorstep



Macquarie Park Forum

3 August 2017

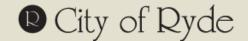
Agenda

- Welcome
- Macquarie Park Public Art Plan
- Development Approvals Update Macquarie Park
- Sydney Metro Macquarie Park Transport Access Plan
- Strategic Review Macquarie Park
- MPSL Projects
- Connect Macquarie Park +North Ryde
- Marketing Activities
- General Business



ARTSCAPE

MACQUARIE PARK CORRIDOR PUBLIC ART PLAN



Macquarie Park

Macquarie University

<u>Precinct</u> Mixed Use -residential, retail, community in expanded podium and four towers

120-126 Herring Road -

Approved 23 storey mixed use development with 198 apartments & 107m² of retail space Value: \$61.4M



Macquarie Shopping Centre – Stage 1 Approved by Sydney Planning Panel Mixed Use -residential, retail, community in expanded podium and four towers Value: \$941M

> Macquarie University "Incubator" – Approved Biological Science building Value: \$14M

<u>137-143 Herring Road</u> <u>Under Assessment</u> 2 residential buildings with 297 apartments proposed Value: \$110M

Macquarie Park

80 Waterloo Road – Under <u>Assessment</u> 16 to 20 storey mixed use developmen with 409 apartments & 307m² of retail space

Value: \$154M

82-84 Waterloo Road – Under Assessment

2 x 20 storey mixed use towers with 357 apartments & 167m² of retail space Value: **\$122M**

45-61 Waterloo Rd – New public park




Lachlan's Line – Infrastructure under construction Upgrade of Waterloo/Wicks Intersection underway

<u>101-107 Waterloo Road –</u> <u>Under Assessment</u> 4 x 23 storey mixed use towers with 680 apartments & 1,744m² of retail space Value: \$207M


25-27 Epping Road – Under Assessment

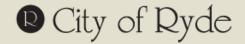
Staged mixed use development; 8 x 3 to 17 storey mixed use towers with 885 apartments, a retail podium & a 2,500m² community facility











Macquarie University

Macquarie Centre

HER LIGHT HER

101

Macquarie University Train Station

> 2,4,6,8 & 10 Cottonwood Cres, Macquarie Park

2-10 Cottonwood Crescent




66 Talavera Rd – Planning Proposal

記述

Planning for the Future

Macquarie Park Strategic Review & Draft North District Plan






Macquarie Park Strategic Review



City of Ryde

Macquarie Park Transport Access Plan

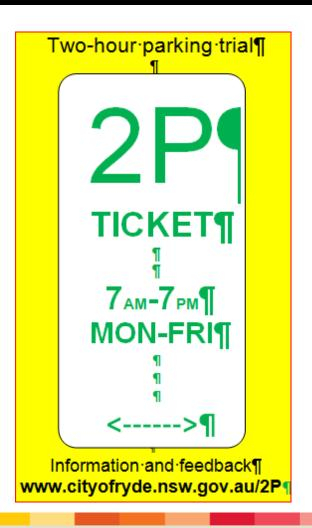




Short Term Car Parking Trial

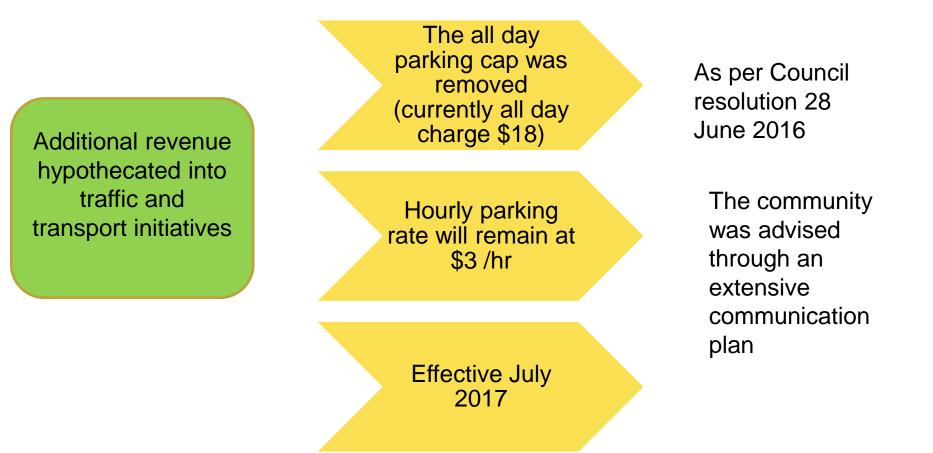
Bitizios consulting has been engaged undertake behavioural surveys and to study traffic and parking movements

Around 40 sites across Lyon Park, Byfield, Giffnock and Eden Park Drive 6 months trial – March to September 2017 Report to Council late 2017





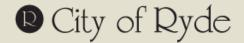
Parking Fees and Charges – 2017-18



City of Ryde

Byfield St Upgrade





Shrimptons Creek Project





Connect Update



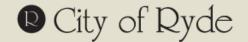


Marketing of Macquarie Park

Smart Cities and Suburbs Program – joint application was submitted MQU, MPID and City of Ryde

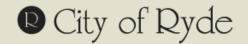
Application proposed to deliver and support:

- Public (Free WiFi) ... Shrimptons Creek Corridor
- Internet of Things open data sharing (traffic, air quality...)
- Hackathons to explore real world problems
 - Traffic congestion
 - Rail closure
 - How to benefit from The Internet of Things



Marketing cont'd

- STEM Career for Women Event
- Get Connected Business Event
- Chinese Delegation Update
- Community of Practice Manufacturing- update
- Think Space Optus Shrimptons Creek Corridor.



General Business

- Taxis in Macquarie Park (Penny Dillon)
- Next Meeting date to be confirmed

